141

03-06-2020 LETTING ITEM 141

STATE OF ILLINOIS

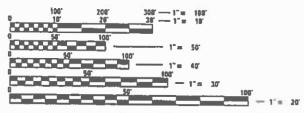
SECTION COUNTY
2019-135 LS VARIOUS

D-91-282-20

DEPARTMENT OF TRANSPORTATION

FOR INDEX OF SHEETS, SEE SHEET NO. 2

IMPROVEMENTS ARE AT VARIOUS LOCATIONS WITHIN DISTRICT ONE



FULL SIZE PLANS HAVE BEEN PREPARED USING STANDARD ENGINEERING SCALES. REDUCED SIZED PLANS WILL NOT CONFORM TO STANDARD SCALES. IN MAKING MEASUREMENTS ON REDUCED PLANS, THE ABOVE SCALES MAY BE USED.

J.U.L.I.E.
JOINT UTILITY LOCATION INFORMATION FOR EXCAVATORS
1-800-892-0123
OR 811

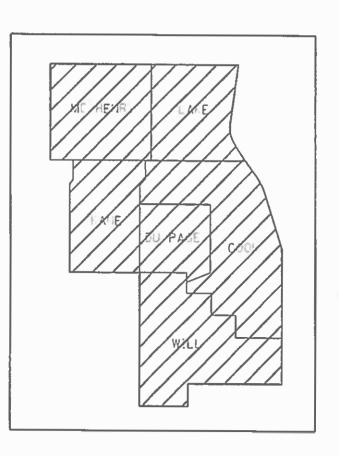
PROJECT ENGINEER JAMES STUMPNER
PROJECT MANAGER GIOVANNA ZAFFINA (847) 705–4171

CONTRACT NO. 62K09

PROPOSED HIGHWAY PLANS


ROUTE: VARIOUS
SECTION 2019–135–LS
PROJECT: N/A
VEGETATION CONTROL (WEED SPRAYING)
VARIOUS COUNTIES

C-91-065-20



GROSS LENGTH = x.xx FT. = x.xxx MILE

NET LENGTH = x.xx FT. = x.xxx MILE



PRINTED BY THE AUTHORITY OF THE STATE OF ILLINOIS

INDEX OF SHEETS

- 1) COVER SHEET
- 2) INDEX OF SHEETS, HIGHWAY STANDARDS
- 3) GENERAL NOTES
- 4) SUMMARY OF QUANTITIES
- 5) SAMPLE WORK ORDER
- 6) SPRAY SCHEDULE AND LOCATIONS
- 7) TC-10 TRAFFIC CONTROL AND PROTECTION FOR SIDE ROADS, INTERSECTIONS, AND DRIVEWAYS
- 8) TC-17 TRAFFIC CONTROL DETAIL FOR FREEWAY SHOULDER CLOSURES AND PARTIAL RAMP CLOSURES

HIGHWAY STANDARDS

701001-02	OFF ROAD OPERATIONS, 2L, 2W, MORE THAN 15' AWAY	

701006-05 OFF-ROAD OPERATIONS, 2L,2W, 15' TO 24' FROM PAVEMENT EDGE

701011-04 OFF-ROAD MOVING OPERATIONS, 2L, 2W, DAY ONLY

701106-02 OFF ROAD OPERATIONS, MULTILANE, MORE THAN 15' AWAY

701426-09 LANE CLOSURE, MULTI-LANE, INTERMITTANT OR MOVING OPERATION, FOR SPEEDS > 45 MPH

701901-08 TRAFFIC CONTROL DEVICES

USER NAME =	DESIGNED -	REVISED -			VEGETATION CONTROL (WEED SPRAYING)	F.A.	SECTION	COUNTY	TOTAL S	SHEET
	DRAWN -	REVISED -	STATE OF ILLINOIS		,	IXIL.	2019-135 LS	VARIOUS	8	2
PLOT SCALE =	CHECKED -	REVISED -	DEPARTMENT OF TRANSPORTATION		INDEX OF SHEETS, HIGHWAY STANDARDS			CONTRACT	1O. 62K09	
PLOT DATE =	DATE -	REVISED -		SCALE.	SHEET OF SHEETS STA TO STA		ILLINOIS			

GENERAL NOTES

- 1. SPRAY WORK WILL BE LABOR ONLY. ALL HERBICIDES SHALL BE PROVIDED BY IDOT. THE CONTRACTOR WILL PROVIDE WATER AND MIXING AGENTS.
- 2. ADDITIONAL HERBICIDES MAY BE USED TO TANK MIX WITH EXISTING HERBICIDES AS DETERMINED BY THE ENGINEER.
- 3. RANDOM SPOT CHECK INSPECTION BY THE ENGINEER WILL OCCUR TO VERIFY WEED CONTROL CALIBRATION RATES
- 4. SCHEDULE MAY VARY AS DIRECTED BY THE ENGINEER.
- 5. THE CONTRACTOR SHALL NOT START WORK BEFORE THE DATES SCHEDULED WITHOUT WRITTEN AUTHORIZATION FROM THE ENGINEER.
- 6. NO WORK WILL BE ALLOWED DURING ANY LEGAL HOLIDAY.
- 7. SCHEDULES OF ANTICIPATED START DATES SHOWN ARE TENTATIVE AS DETERMINED BY THE DEPARTMENT'S OPERATIONAL NEEDS.
- 8. ALL LANE AND SHOULDER CLOSURE REQUESTS SHALL BE SUBMITTED TO THE TRAFFIC OPERATIONS ENGINEER 24 HOURS IN ADVANCE OF REQUESTED CLOSURES PRIOR TO WORKING.
- 9. THE CONTRACTOR SHALL TAKE ALL NECESSARY SAFETY PRECAUTIONS TO PROTECT AND PROVIDE ACCESS TO ABUTTING PROPERTY, UTILITIES, PEDESTRIANS, AND VEHICULAR TRAFFIC.
- 10. ALL TRAFFIC SIGNS SHALL HAVE RETROREFLECTIVE SHEETING.
- 11. ALL VEHICLES INCLUDING PASSENGER CARS, WHETHER OWNED BY THE CONTRACTOR OR ANYONE REPRESENTING THEM, SHALL BE EQUIPPED WITH A YELLOW FLASHING LIGHT MOUNTED EITHER ON TOP OR IN THE REAR WINDOW OF THE VEHICLE AND VISIBLE FOR AT LEAST 500 FEET TO THE REAR OF THE VEHICLE. IN ADDITION, A SIGN MUST BE DISPLAYED ON EACH SIDE OF THE VEHICLE AND WITH LETTERS AT LEAST 3 INCHES IN HEIGHT AND WITH A SUITABLE FONT, SHOWING THE COMPANY NAME. MAGNETIC SIGNS ARE ACCEPTABLE.
- 12. THE CONTRACTOR SHALL REQUEST AND GAIN THE APPROVAL FROM THE ILLINOIS DEPARTMENT OF TRANSPORTATION'S EXPRESSWAY TRAFFIC OPERATIONS ENGINEER AT www.idotlcs.com
 TWENTY-FOUR (24) HOURS IN ADVANCE OF ALL DAILY LANE, RAMP AND SHOULDER CLOSURES. THIS ADVANCE NOTIFICATION IS CALCULATED BASED ON WORKWEEK OF MONDAY THROUGH FRIDAY AND SHALL NOT INCLUDE WEEKENDS OR HOLIDAYS.
- 13. DAY TIME, ONE LANE MOVING AND PARTIAL RAMP CLOSURE OPERATIONS SHALL ONLY BE PERMITTED WITH THE DEPLOYMENT OF ILLINOIS HIGHWAY STANDARD FOR TRAFFIC CONTROL STANDARD 701426-09, DETAIL B. DETAIL A OF STANDARD 701426-09 SHALL BE USED AS A MOVING SHOULDER CLOSURES WHERE SHOULDERS ARE WIDE ENOUGH TO ACCOMMODATE FOLLOW VEHICLES WITHOUT ENCROACHING INTO LIVE LANES OF TRAFFIC, ALL BETWEEN 9:00 AM AND 1:00 PM FOR ALL OUTBOUND TRAFFIC AND 10:00 AM AND 2:00 PM FOR ALL INBOUND TRAFFIC ON MONDAY THROUGH FRIDAY, AND BETWEEN 5:00 AM AND 2:30 PM ON SATURDAY AND SUNDAY ON THE FOLLOWING EXPRESSWAYS:
 - I-57, Entire Limits, except Halsted St. to Dan Ryan northbound and southbound left hand side only.
 - I-80 eastbound and westbound, Kendall County Line to Lincoln Hwy (US-30) left hand side only.
 - Stevenson (I-55) northbound and southbound, Reed Rd to I-80 left hand side only

USER NAME =	DESIGNED -	REVISED -
	DRAWN -	REVISED -
PLOT SCALE =	CHECKED -	REVISED -
PLOT DATE =	DATE -	REVISED -

		F.A. RTE	SECTION	COUNTY	TOTAL SHEETS	SHEET NO.				
GENERAL NOTES					2019-135 LS	VARIOUS	8	3		
		ULIV	LIIAL NO	ILU				CONTRACT	IO. 62K09	
	SHEET	OF	SHEETS	STA.	TO STA.		ILLINOIS	•		

SUMMARY OF QUANTITIES				0031	CONSTRUCTION TYPE CODE				1
CODE NO	ІТЕМ	UNIT	TOTAL QUANTITIES	URBAN 100% STATE					
K0029614	WEED CONTROL, AQUATIC	GALLON	300	300					
K0029618	WEED CONTROL, BROADLEAF IN TURF	GALLON	300	300					
	WELD CONTROL, DRONDLEN IN TORK	GALLON	300	300					
K0029624	WEED CONTROL, TEASEL	GALLON	400	400					
K0029632	WEED CONTROL, NON-SELECTIVE AND NON-RESIDUAL	GALLON	600	600					

	SUMMARY OF QUANTITIES			CONSTRUCTION TYPE CODE					
CODE NO	ITEM	UNIT	TOTAL QUANTITIES						

SCALE:



Contract Number:	
Weed Control Work Orde	r #:
Route:	

Standard 30-day application	Specialized 10-day spot spray					
Cook DuPage Kane Lake McHenry Will	Work Order Prepared By	Team Section				
Location:						
Refer to attached Weed Control maps, which are hereby made a part of this work order (sheets)						

Item WO	PRK INCLUDED IN THIS Est. Map Qty.	S WORK ORDER Priority Multiplier	Est. Work Order Qty.
Weed Control, Aquatic	acres		acres
K0029614	gallons		gallons
Weed Control, Broadleaf in Turf	acres		acres
K0029618	gallons		gallons
Weed Control, Teasel	acres		acres
K0029624	gallons		gallons
Weed Control, Non-Selective Non-Residual K0029632	acres gallons		acres gallons

AUTHORIZATION OF WORK O	RDER
Resident Engineer/Technician Signature	Date/Time
Contractor Signature (to acknowledge receipt)	Date/Time

APPROVED PERSONNEL (RE USE ONLY)				
Name	License Number			

CERTIFICATION OF COM	PLETION
Contractor Signature	Date/Time

ACCEPTANCE OF COMPLETI	ED WORK
Resident Engineer/Technician Signature	Date/Time

USER NAME =	DESIGNED -	REVISED -
	DRAWN -	REVISED -
PLOT SCALE =	CHECKED -	REVISED -
PLOT DATE =	DATE -	REVISED -

Weed Spray Schedule

INTERVAL OF TASK	TASK	HERBICIDE		
March 15 – June 30	Teasel/ Broadleaf in Turf (Cycle 1)	Weed Control, Teasel or Weed Control, Broadleaf in Turf		
April 1 – June 30	Guardrail/ Paved Median	Weed Control, Non-Selective Non-residual or Weed Control, Selective		
March 15-June 30	Tree grove maintenance	Weed Control, Broadleaf in Turf		
July 1 – September 30	Phragmites Control	Weed Control Aquatic		
September 1 –November 15	Teasel/ Broadleaf in Turf (Cycle 2)	Weed Control, Teasel or Weed Control, Broadleaf in Turf		
As Directed by Engineer	Various Invasive Species	As Directed by Engineer		

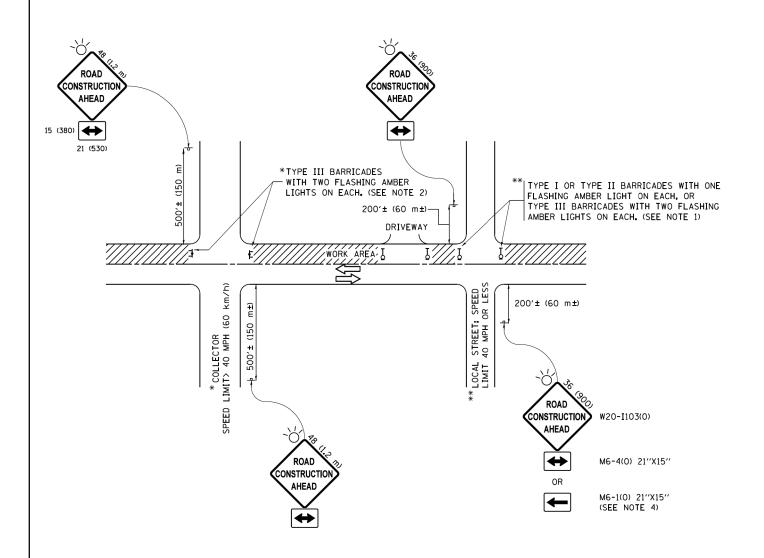
STATE OF ILLINOIS
DEPARTMENT OF TRANSPORTATION

Weed Spray Locations:

I-55- Grundy County Line to Lake Shore Drive I-57- Kankakee County Line to I-90/94 Dan Ryan Expressway I-80- Kendall County Line to I-294 Tri-State Tollway

USER NAME =	DESIGNED -	REVISED -
	DRAWN -	REVISED -
PLOT SCALE =	CHECKED -	REVISED -
PLOT DATE =	DATE -	REVISED -

VEGETATION CONTROL (WEED SPRAYING) SPRAY SCHEDULE & LOCATIONS								
	SHEET	OF	SHEETS	STA.	TO STA.			



NOTES:

- 1. SIDE ROAD WITH A SPEED LIMIT OF 40 MPH (60 km/h) OR LESS AS SHOWN ON THE DRAWING AND AS DIRECTED BY THE ENGINEER:
 - d) ONE "ROAD CONSTRUCTION AHEAD" SIGN 36 x 36 (900x900) WITH A FLASHER MOUNTED ON IT APPROXIMATELY 200" (60 m) IN ADVANCE OF THE MAIN ROUTE.
 - b) THE CLOSED PORTION OF THE MAIN ROUTE SHALL BE PROTECTED BY BLOCKING WITH TYPE I, TYPE II OR TYPE III BARRICADES, 1/3 OF THE CROSS SECTION OF THE CLOSED PORTION.
- 2. SIDE ROAD WITH A SPEED LIMIT GREATER THAN 40 MPH (60 km/h) AS SHOWN ON THE DRAWING AND AS DIRECTED BY THE ENGINEER:
 - a) ONE "ROAD CONSTRUCTION AHEAD" SIGN 48 \times 48 (1.2 m \times 1.2 m) WITH A FLASHER MOUNTED ON IT APPROXIMATELY 500' (150 m) IN ADVANCE OF THE MAIN ROUTE.
 - b) THE CLOSED PORTION OF THE MAIN ROUTE SHALL BE PROTECTED BY BLOCKING WITH TYPE III BARRICADES, 1/2 OF THE CROSS SECTION OF THE CLOSED PORTION.
- 3. CONES MAY BE SUBSTITUTED FOR BARRICADES OR DRUMS AT HALF THE SPACING DURING DAY OPERATIONS. CONES SHALL BE A MINIMUM OF 28 (710)
- 4. WHEN THE SIDE ROAD LIES BETWEEN THE BEGINNING OF THE MAINLINE SIGNING AND THE WORK ZONE, A SINGLE HEADED ARROW (M6-1) SHALL BE USED IN LIEU OF THE DOUBLE HEADED ARROW (M6-4).

- 5. WHEN WORK IS BEING PERFORMED ON A SIDE ROAD OR DRIVEWAY, FOLLOW THE APPLICABLE STANDARD(S). THE DIRECTIONAL ARROW (MG-1 OR MG-4) SHALL BE COVERED OR REMOVED WHEN NO LONGER CONSISTENT WITH THE TRAFFIC CONTROL SET-UP.
- 6. ADVANCE WARNING SIGNS ARE TO BE OMITTED ON DRIVEWAYS UNLESS OTHERWISE SPECIFIED IN THE PLANS OR BY THE
- 7. THE TRAFFIC CONTROL AND PROTECTION FOR SIDE ROADS, INTERSECTIONS, AND DRIVEWAYS SHALL BE INCLUDED IN THE COST OF SPECIFIED TRAFFIC CONTROL STANDARDS OR ITEMS.

All dimensions are in inches (millimeters) unless otherwise shown.

8 7

USER NAME =	DESIGNED -	REVISED -		
	DRAWN -	REVISED -		
PLOT SCALE =	CHECKED -	REVISED -		
PLOT DATE =	DATE -	REVISED -		

VEGETATION CONTROL (WEED SPRAYING)		F.A. RTE	SECTION	COUNTY	TOTAL SHEETS					
TC-10 TRAFFIC CONTROL & PROTECTION FOR SIDE ROADS, INTERSECTIONS, & DRIVEWAYS						2019-135 LS	VARIOUS	8	Г	
TO TO THAT TO CONTINUE & THOSE CHOICE TO THE HOADS, INTERIOR CHOICE, & DRIVETTATO						CONTRACT	10.62K09			
SCALE:	SHEET	OF	SHEETS	STA.	TO STA.		ILLINOIS	•		

