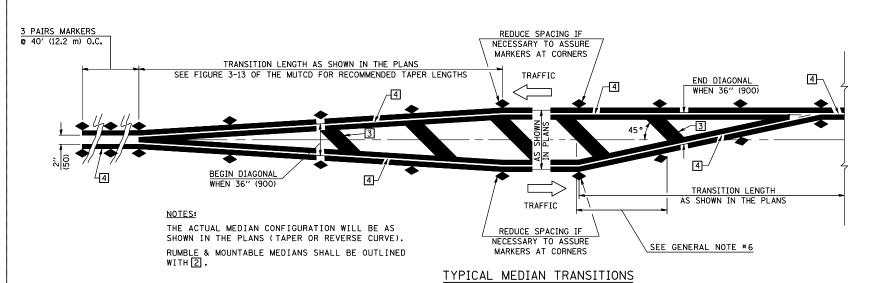
CONTRACT
 NO. 70389

 SECTION
 COUNTY
 TOTAL SHEETS
 SHEETS NO.

 (9BR)BR
 EDGAR
 31
 22

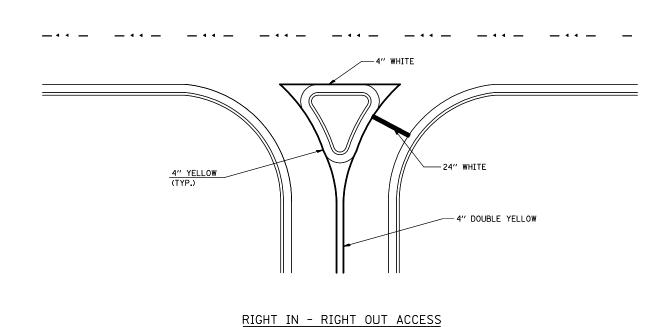
STA. TO STA.

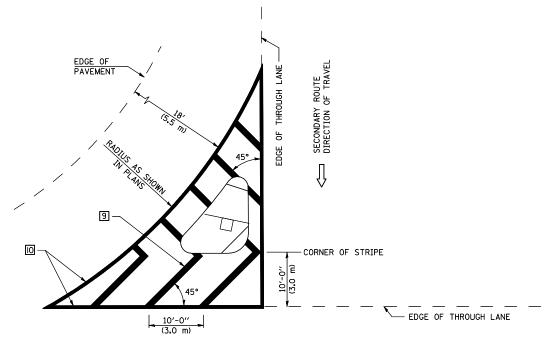
FED. ROAD DIST. NO. | ILLINOIS | FED. AID | PROJECT



GENERAL NOTES

- 1. WHEN MEDIANS ARE PRESENT, PAVEMENT MARKINGS ARE TO BE PLACED ADJACENT TO MEDIANS.
- SOME OF THE INFORMATION INCLUDED WITH THIS DETAIL MAY NOT BE APPLICABLE TO THIS IMPROVEMENT.
- PAVEMENT MARKINGS ARE TO BE EXTENDED THROUGH OMISSIONS WHEN APPLICABLE.
- 4. A STRIPING KEY IS AVAILABLE ELSEWHERE AND SHALL BE SHOWN WHERE THE QUANTITIES ARE LISTED.
- 5. FINAL PAVEMENT MARKINGS SHALL BE IN PLACE PRIOR TO PLACING ANY RAISED REFLECTIVE PAVEMENT MARKERS.
- 6. THE FOLLOWING CRITERIA SHALL BE USED FOR SELECTING THE DIAGONAL PAVEMENT MARKING SPACING, <30 MPH USE 15' (<50 km/h USE 4.5 m) 30-45 MPH USE 20' (50-75 km/h USE 6.0 m) >45 MPH USE 30' (>75 km/h USE 9.0 m)





PRIMARY ROUTE DIRECTION OF TRAVEL

<u>ISLAND</u>

	REVISIONS		ILLINOIS DEPARTMENT OF TRANSPORTATION	
	NAME	DATE	ILLINOIS DEI AIN	TIMENT OF TRANSFORTATION
			DAVEMENT	MARKING DETAILS
			SHEET 3 OF 4	
			SCALE: VERT.	DDAWN DV
			HORIZ.	DRAWN BY
			DATE	CHECKED BY
EDCAD COLINTY				

PLOT DATE = 8/29/2007 FILE NAME = P-N/3340301.1Hthkory Grove Ck\Drowings\de' PLOT SCALE = 42.3529 '/ IN. USER NAME = rocok