

INDEX OF SHEETS

507

= 12/19/2007 = c:\projects\d50! = 42.3529 ' / IN.

DATE NAME SCALE NAME

PLOT PLOT PLOT

LIST OF HIGHWAY STANDARDS

DESCRIPTION	STANDARD NO.	DESCRIPTION
	001006	DECIMAL OF AN INCH AND
	280001-04	TEMPORARY EROSION CO
INDEX OF SHEETS /LIST OF HIGHWAY STANDARDS	482001-02	HMA SHOULDER ADJACEN
GENERAL NOTES		STEEL PLATE BEAM GUAR
SUMMARY OF QUANTITIES		
EXISTING TYPICAL SECTION		REFLECTOR AND TERMIN
PROPOSED TYPICAL SECTION	635011-01	REFLECTOR MARKER AND
PLAN SHEET	701001-01	OFF-ROAD OPERATIONS,
	701006-02	OFF-ROAD OPERATIONS,
	701201-02	LANE CLOSURE, 2L, 2W, D
DETAIL- REINFORCED STEEPENED SLOPE	701901	TRAFFIC CONTROL DEVIC
DETAIL-TEMPORARY SHEET PILES	704001-04	TEMPORARY CONCRETE
DETAIL-STONE RIPRAP DITCH CHECKS		
DETAIL - TYPICAL APPLICATIONS OF PAVEMENT MARKINGS & MARKERS (URBAN AND RURAL		TYPICAL PAVEMENT MARI
CROSS SECTIONS	/81001-02	TYPICAL APPLICATIONS F
	COVER SHEET INDEX OF SHEETS /LIST OF HIGHWAY STANDARDS GENERAL NOTES SUMMARY OF QUANTITIES EXISTING TYPICAL SECTION PROPOSED TYPICAL SECTION PLAN SHEET TRAFFIC & EROSION CONTROL PLAN DETAIL- REINFORCED STEEPENED SLOPE DETAIL-TEMPORARY SHEET PILES DETAIL-STONE RIPRAP DITCH CHECKS DETAIL - TYPICAL APPLICATIONS OF PAVEMENT MARKINGS & MARKERS (URBAN AND RURAL	COVER SHEET 001006 INDEX OF SHEETS /LIST OF HIGHWAY STANDARDS 28001-04 GENERAL NOTES 482001-02 GENERAL NOTES 630001-07 SUMMARY OF QUANTITIES 635006-02 EXISTING TYPICAL SECTION 635011-01 PROPOSED TYPICAL SECTION 635011-01 PROPOSED TYPICAL SECTION 701001-01 PLAN SHEET 701006-02 TRAFFIC & EROSION CONTROL PLAN 701201-02 DETAIL- REINFORCED STEEPENED SLOPE 701910-01 DETAIL- REINFORCED STEEPENED SLOPE 701910-01 DETAIL- REINFORCED STEEPENED SLOPE 704001-04 DETAIL-STONE RIPRAP DITCH CHECKS 704001-04 DETAIL- TYPICAL APPLICATIONS OF PAVEMENT MARKINGS & MARKERS (URBAN AND RURAL 780001-01

FED, ROA	D DIST, NO.	ILLINOIS FED.	AID PROJEC	г
STA, TO STA.				
71	151	DEWITT	20	2
F.A.P. RTE.	SECTION	COUN	TY TOTAL SHEETS	SHEET
		CONT	FRACT NO.	

ND A FOOT

CONTROL SYSTEMS

ENT TO FLEXIBLE PAVEMENT

ARDRAIL

IINAL MARKER PLACEMENT

ND MOUNTING DETAILS

S, 2L, 2W, MORE THAN 4.5 m (15') AWAY

S, 2L, 2W, 4.5 m (15') to 600 mm (24") From Pavement Edge

, DAY ONLY, FOR SPEEDS >/= 45 MPH

VICES

E BARRIER

ARKINGS

S RAISED REFLECTIVE PAVEMENT MARKERS

ILLINOIS DEPARTMENT OF TRANSPORTATION HIGHWAY STANDARDS F.A.P. 71 (IL 54) SECTION DEWITT COUNTY DRAWN BY: R.C. SCALE: N/A DATE: 08/23/07 CHECKED BY: M.L.

GENERAL NOTES

G.N.-100

ENGLISH UNITS OF MEASUREMENT SHALL GOVERN OVER AND SUPERSEDE ANY METRIC UNITS SHOWN IN THIS CONTRACT. WHERE INCLUDED, METRIC UNITS ARE FOR INFORMATION ONLY.

G.N.-105.09A

ALL ELEVATIONS SHOWN IN THE PLANS ARE BASED ON NORTH AMERICAN VERTICAL DATUM OF 1988. (NAVD 88)

G.N.-107.31

UTILITY LINES WERE PLOTTED FROM INFORMATION FURNISHED BY THE VARIOUS UTILITY COMPANIES INVOLVED (QUALITY LEVEL C &/OR QUALITY LEVEL D) AND THE ACCURACY SHOULD BE CONSIDERED APPROXIMATE ONLY.

UTLILITY COMPANIES MAY BE ADJUSTING THEIR FACILITIES DURING CONSTRUCTION. THE CONTRACTOR SHALL COOPERATE WITH THESE ORGANIZATIONS WHILE THESE ADJUSTMENTS ARE BEING PERFORMED. J.U.L.I.E. - JOINT UTILITY LOCATION INFORMATION FOR EXCAVATORS SYSTEM (800)892-0123 OR 811.

G.N.-201

DATE JAME SCAL

TREES THAT INTERFERE WITH THE CONSTRUCTION OPERATIONS SHALL BE REMOVED AS DIRECTED BY THE ENGINEER. ANY TREE DUE TO ITS LOCATION AND DEEMED SUITABLE FOR SAVING BY THE ENGINEER SHALL BE PROTECTED DURING CLEARING AND SUBSEQUENT CONSTRUCTION OPERATIONS.

G.N. -406H

Location(s):	
Mixture Use(s):	
AC/PG:	
RAP %: (Max)**	
Design Air Voids:	
Mixture	
Composition:	
(Gradation Mixture)	
Friction Aggregate:	

G.N.-482

ALL MATERIAL PLACED AS HOT-MIX ASPHALT SHOULDERS SHALL BE COMPACTED TO 94.0 - 98.4 PERCENT OF THE MAXIMUM THEORETICAL DENSITY. THIS REQUIREMENT SHALL APPLY TO IL 9.5L GRADATION SHOULDER MIXES AND OTHER MIXES (BOTTOM LIFT OF SHOULDERS). THIS MAXIMUM DENSITY SHALL BE DETERMINED FROM THE MOVING AVERAGE OF FOUR TESTS AS IN OTHER QC/QA TESTING. A NUCLEAR GAUGE DENSITY/CORE CORRELATION SHALL BE PERFORMED FOR THE IL 9.5L MIXES AND OTHER MIXES USING STANDARD CORRELATION PROCEDURES.

NO COMMITMENTS

			CONTRA	CT NO.	70675
F.A.P. RTE.	SECTION		COUNTY	TOTAL	SHEET NO.
71	15[DE	WITT	20	3
STA. TO STA.					
FED, ROA	FED. ROAD DIST. NO. ILLINOIS FED. AID PROJECT				

The following mixture requirements are applicable for this project:

HMA Shldr
PG 58-22
30
2.0% @ Ndes=30
Other
N.A.

ILLINOIS DEPARTMENT OF TRANSPORTATION

GENERAL NOTES

F.A.P. 71 (IL 54) SECTION DEWITT COUNTY

SCALE: N/A DATE: 08/23/07 DRAWN BY: R.C. CHECKED BY: M.L.

SUMMARY OF QUANTITIES

LOCATION:

<u></u>.

= 12/19/2007 = 0.\projects\d505507 = 42.3529 ' / 1N. - 0.0405550

PLOT DATE FILE NAME PLOT SCALE USER NAME

CONSTRUCTION CODE:

PAY	ITEM CODE	PAY ITEM	UNIT	Q
	~~~~~~~~~~~~~~~~~~~~~~~~~~~~~~~~~~~~~~~			
	20100110	TREE REMOVAL (6 TO 15 UNITS DIAMETER)	UNIT	
	20101700	SUPPLEMENTAL WATERING	UNIT	_
	20201200	REMOVAL AND DISPOSAL OF UNSUITABLE MATERIAL	CUYD	
	20400800	FURNISHED EXCAVATION	CUYD	_
	25000300	SEEDING, CLASS 3	ACRE	
	25000400	NITROGEN FERTILIZER NUTRIENT	POUND	
	25000500	PHOSPHORUS FERTILIZER NUTRIENT	POUND	
	25000600	POTASSIUM FERTILIZER NUTRIENT	POUND	
	25100630	EROSION CONTROL BLANKET	SQYD	
	28000255	TEMPORARY EROSION CONTROL SEEDING	ACRE	
	28000300	TEMPORARY DITCH CHECKS	EACH	
	28000310	AGGREGATE DITCH CHECKS	EACH	
	28000400	PERIMETER EROSION BARRIER	FOOT	
	28100807	STONE DUMPED RIPRAP, CLASS A4	TON	
	28200200	FILTER FABRIC	SQ YD	
	44004000	PAVED DITCH REMOVAL	FOOT	
	51205200	TEMPORARY SHEET PILING	SQ FT	
	60100076	SHOULDER REMOVAL AND REPLACEMENT 11"	FOOT	
	63000000	STEEL PLATE BEAM GUARD RAIL, TYPE A	FOOT	
	63100167	TRAFFIC BARRIER TERMINAL, TYPE 1 (SPECIAL) TANGENT	EACH	
	63200710	STEEL PLATE BEAM GUARD RAIL REMOVAL, TYPE A	FOOT	
	66101150	HOT-MIX ASPHALT SHOULDER CURB	FOOT	
	67000400	ENGINEER'S FIELD OFFICE, TYPE A	CAL MO	
	67100100	MOBILIZATION	LSUM	
	70100450	TRAFFIC CONTROL AND PROTECTION, STANDARD 701201	LSUM	
	70400100	TEMPORARY CONCRETE BARRIER	FOOT	
	78001110	PAINT PAVEMENT MARKING - LINE 4"	FOOT	
	78200400	GUARRDRAIL REFLECTORS	EACH	
	78201000	TERMINAL MARKER-DIRECT APPLIED	EACH	
	X0325608	GEOSYNTHETIC REINFORCEMENT	SQYD	
	Z0030250	IMPACT ATTENUATORS, TEMPORARY (NON-REDIRECTIVE), TEST LEVEL 3	EACH	

* SPECIALTY ITEM

		CONTRA	CT NO.	7067
F.A.P. RTE,	SECTION	COUNTY	TOTAL	SHEET NO.
71	151	DEWITT	20	4
STA.		TO STA.		
FED. ROAD	0151. NO. 8L	LINGIS FED. AID	PROJECT	•

### FAP 71 (IL 54) DEWITT COUNTY

STA. 2304+25 TO 2507+15

RURAL 100% STATE SFTY-2A

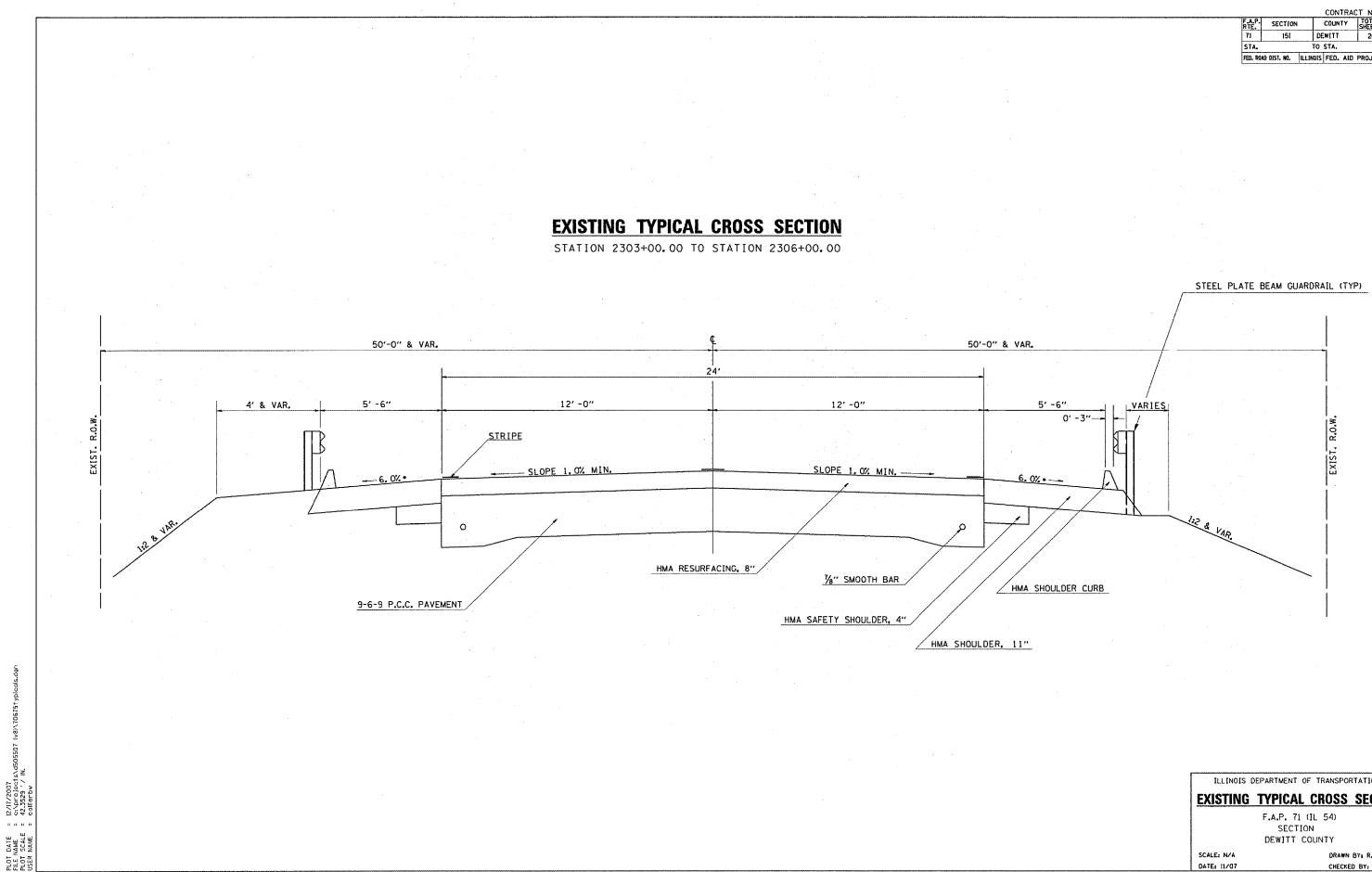
ΩΤΥ
78.0
28.0
1101.0
1386.0
0.2
18.0
18.0
18.0
786.0
0.2
27.0
3.0
250.0
96.0
190.0
160.0
2520.0
84.0
175.0
2.0
275.0
84.0
3.0
1.0
1.0
90.0
94.0
4.0
2.0
504.0
2.0

ILLINDIS DEPARTMENT OF TRANSPORTATION

SUMMARY OF QUANTITIES

F.A.P. 71 (IL 54) SECTION DEWITT COUNTY

SCALE: N/A DATE: 08/23/07 DRAWN BY: R.C. CHECKED BY: M.L.



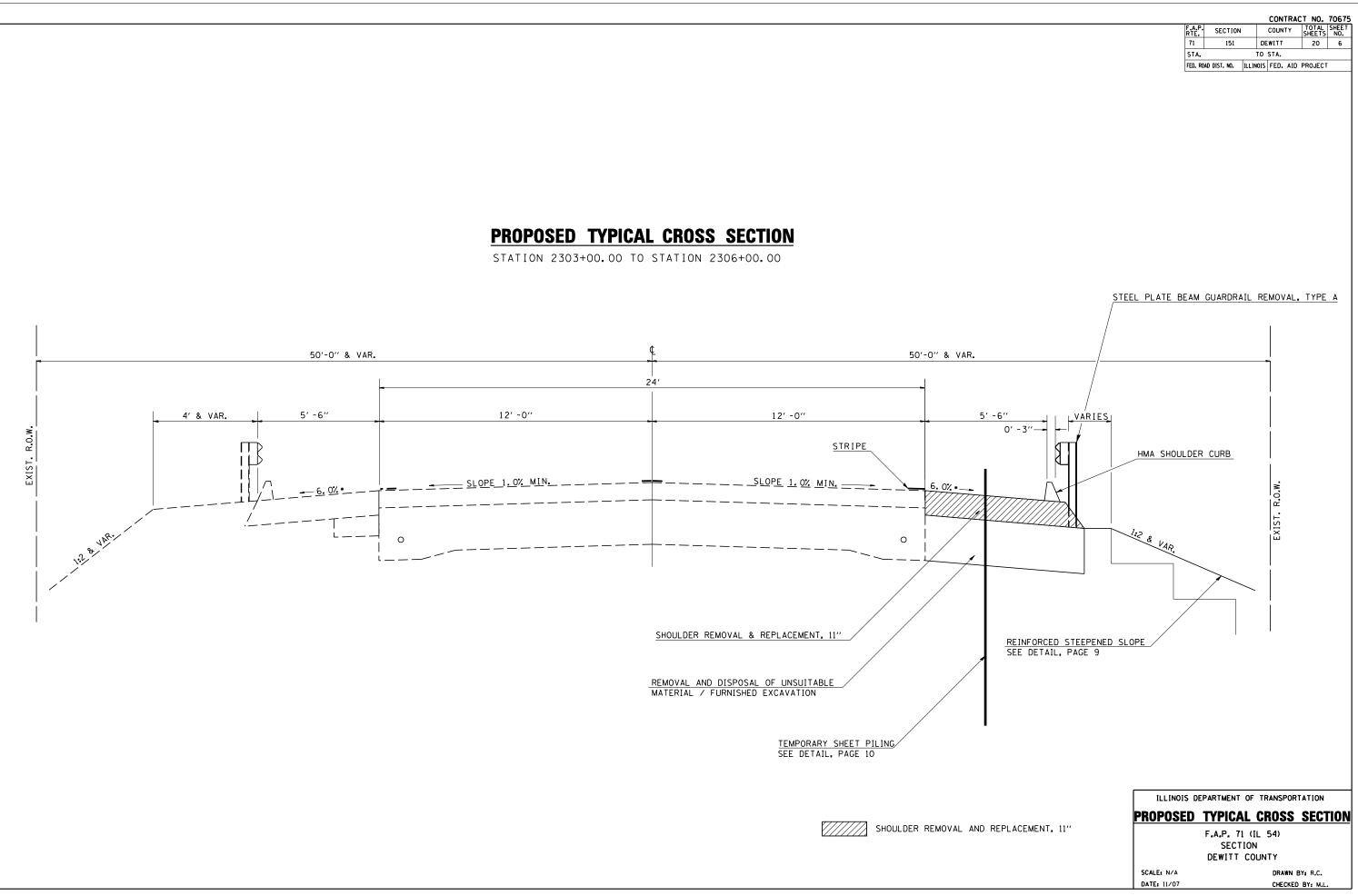
ι.

			CONT	RACT	NO.	70675
F.A.P. RTE,	SECTION		COUNT	Y T	OTAL	SHEET NO.
71	151	DE	WITT		20	5
STA. TO STA.						
FED. RO	AD DIST. NO.	ILLINOIS	FED.	ND PR	OJECT	•

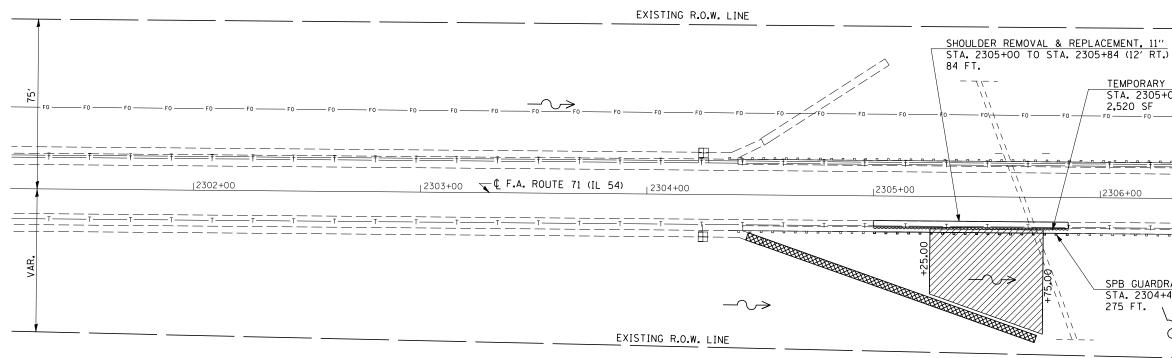
ILLINOIS	DEPARTMENT	OF TRANSPOR	RTATION
EXISTING	TYPICAL	CROSS	SECTION
	F.A.P. 71 SECTI		
	DEWITT	COUNTY	
SCALE: N/A		DRAWN	BY: R.C.

DATE: 11/07

CHECKED BY: M.L.



5507 12/19/2007 c:\projects\d505 42.3529 ' / IN. . . . NAME NAME SCALE NAME PLOT FILE N PLOT



	EAR	THWORK SCHEDULE	
STATION	EARTH EX.	SUITABLE EXCAVATION	FURNISHED EX.
	CU YDS	CUYDS	CUYDS
2304+25			
	0.9	0.0	0.0
2304+50			
	11.7	0.0	0.0
2304+75			
	11.6	0.0	7.8
2305+00			
	138.8	0.0	203.9
2305+25			
	308.9	0.0	444.1
2305+50			
	384.6	0.0	488.7
2305+75			
	213.9	0.0	240.7
2306+00			
TOTAL	1070.5		1385.3

EARTHWORK	SCHEDULE
-----------	----------

PAVED DITCH REMOVAL (44004000)	STEEL PLATE BEAI
 STA. 2304+25 TO STA. 2305+75 RT.	STA. 2305+20 TO S
160 FT.	175 FT
REMOVAL AND DISPOSAL OF UNSUITABLE MATERIAL (20201200)	TRAFFIC BARRIER
 STA. 2305+25 TO STA. 2305+75 RT	STA. 2305+00 (19' R
1,101 CU YD.	STA. 2307+15 (19' R
	2 EACH

PLOT DATE = 12/19/2007 FILE NAME = 12/19/2007 DID SCALE = 42:3529 / N. USER NAME = 4011.045 ____

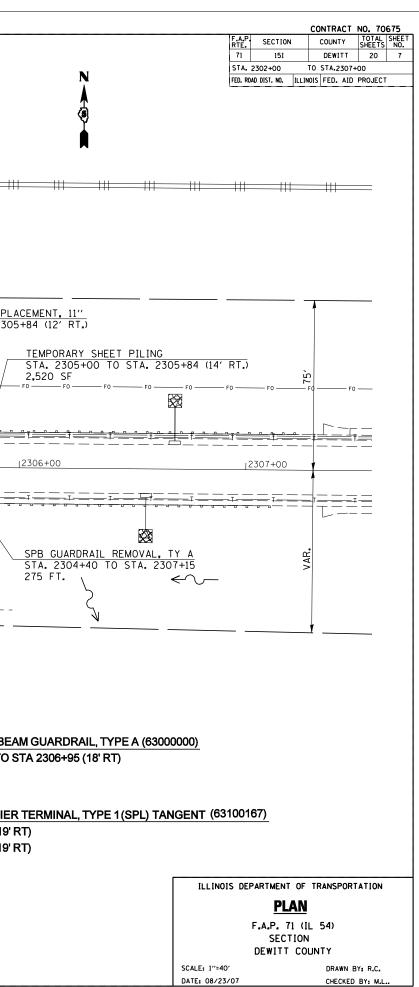
------

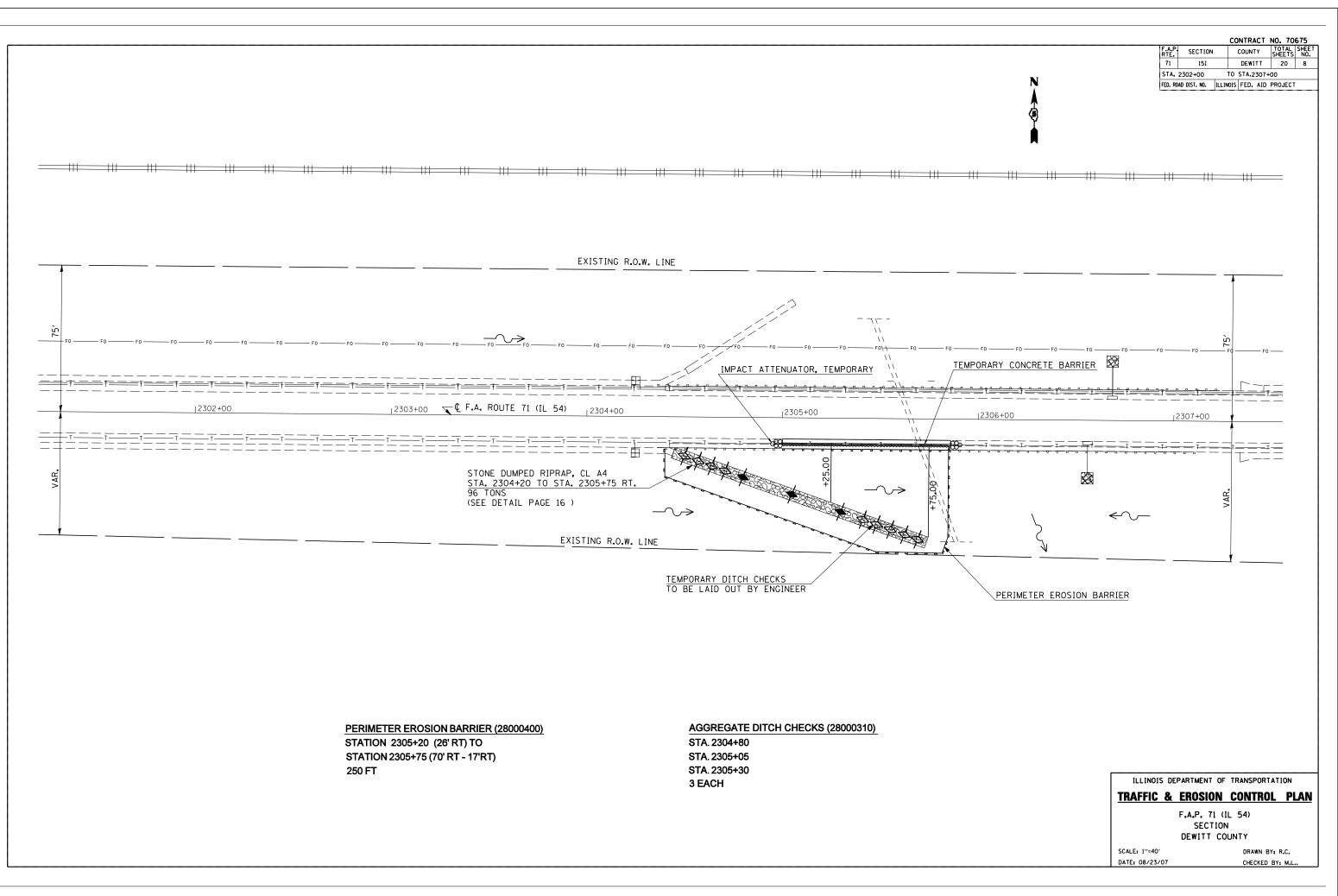
_____

111

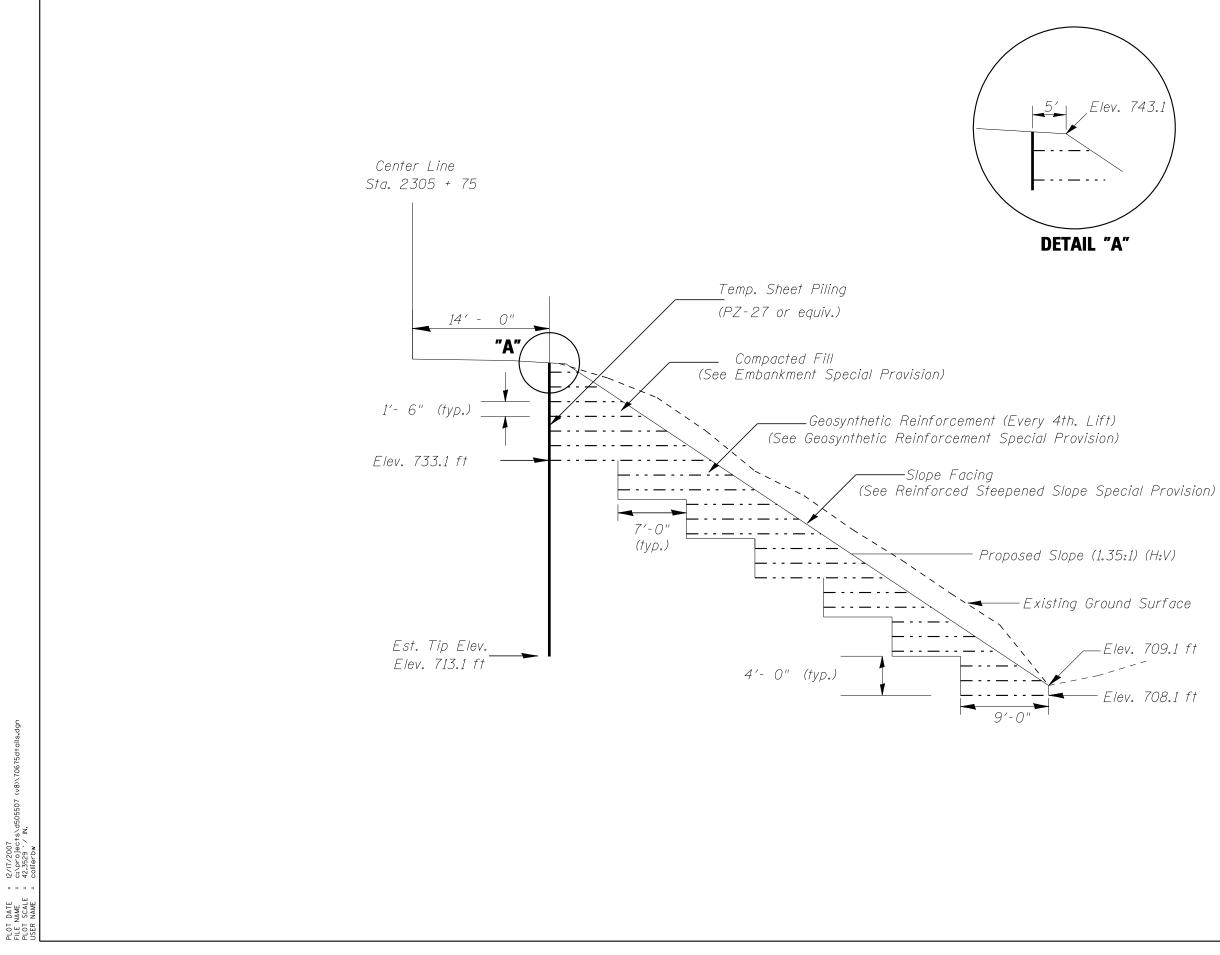
------

-+++-



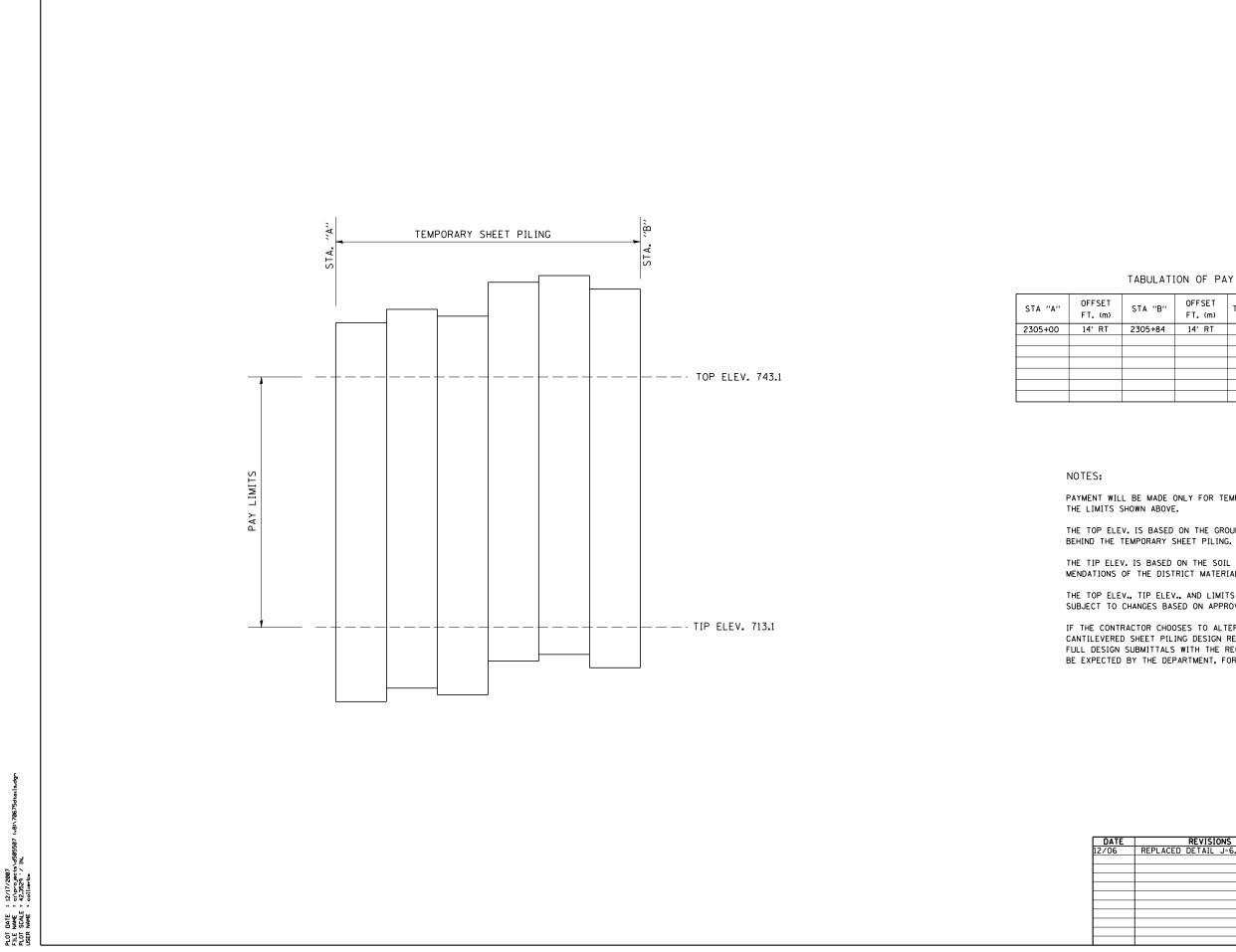


H.OT DATE = 12/17/2007 FLE NAME = 12/17/2007 FLE NAME = charojecta/d505507 (v8)/706/75plandgn GER NAME = colliorbi USER NAME = colliorbi



			CONTRA	CT NO.	70675
F.A.P. RTE.	SECTION		COUNTY	TOTAL SHEETS	SHEET NO.
71	151	DE	EWITT	20	9
STA.		то	STA.		
FED. RO	AD DIST. NO.	ILLINOIS	FED. AID	PROJECT	

ILLINOIS DEPARTMENT OF TRANSPORTATION **DETAIL** REINFORCED STEEPENED SLOPE F.A.P. 71 (IL 54) SECTION DEWITT COUNTY DRAWN BY: R.C. SCALE: 1"=40' DATE: 08/23/07 CHECKED BY: M.L.



	CONTRACT	NO. 70	675
F.A.P. SECTION	COUNTY	TOTAL SHEETS	SHEET NO.
71 151	DEWITT	20	10

TABULATION OF PAY LIMITS

а "В"	OFFSET FT.(m)	TOP ELEV.	TIP ELEV.	OUANTITY SO.FT. (m ² )
05+84	14' RT	743.1	713.1	2,520.0

PAYMENT WILL BE MADE ONLY FOR TEMPORARY SHEET PILING WITHIN

THE TOP ELEV. IS BASED ON THE GROUND LEVEL TO BE MAINTAINED

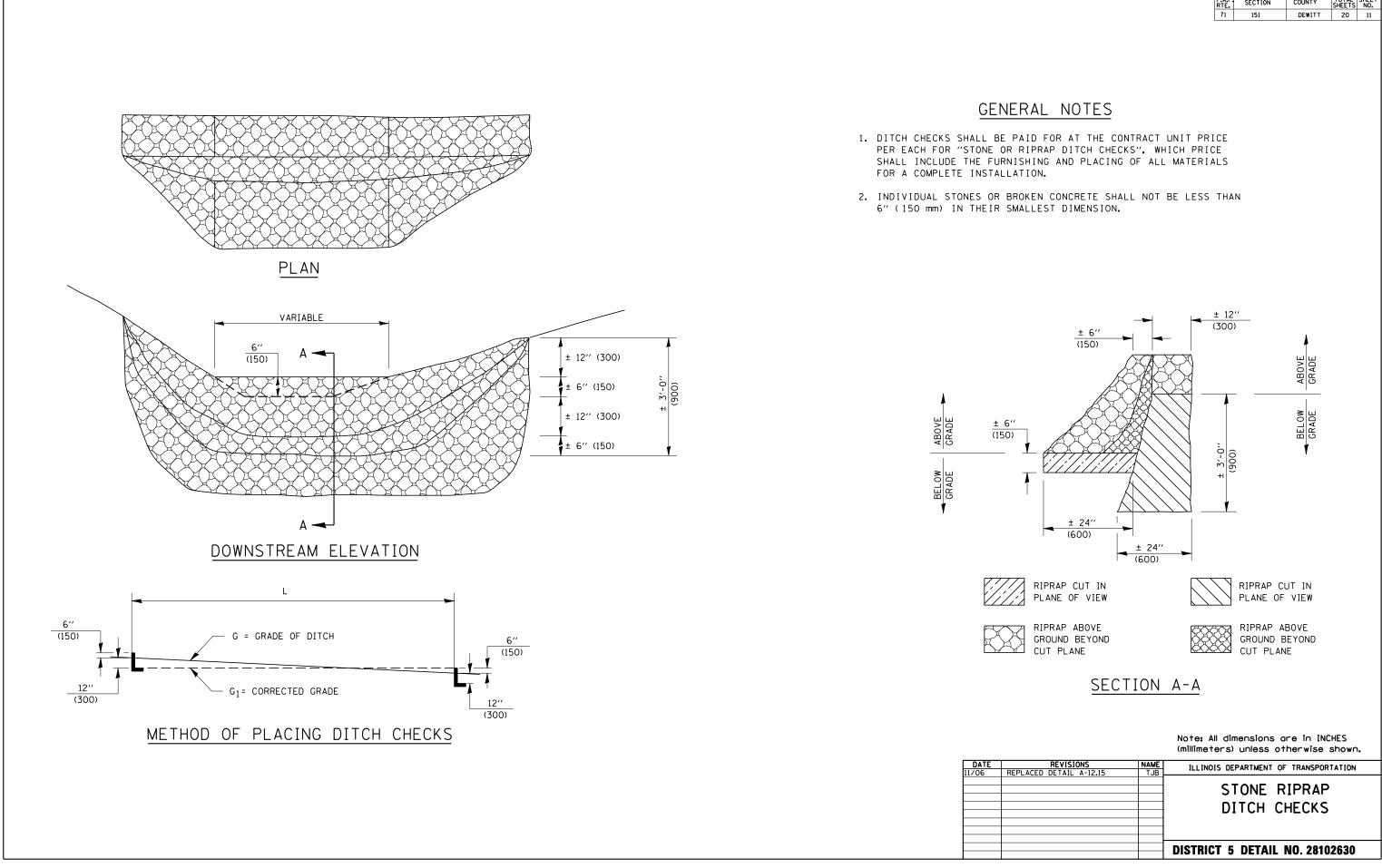
THE TIP ELEV. IS BASED ON THE SOIL BORINGS AND THE RECOM-MENDATIONS OF THE DISTRICT MATERIALS ENGINEER.

THE TOP ELEV., TIP ELEV., AND LIMITS OF SHEET PILING ARE SUBJECT TO CHANGES BASED ON APPROVED SHOP DRAWINGS.

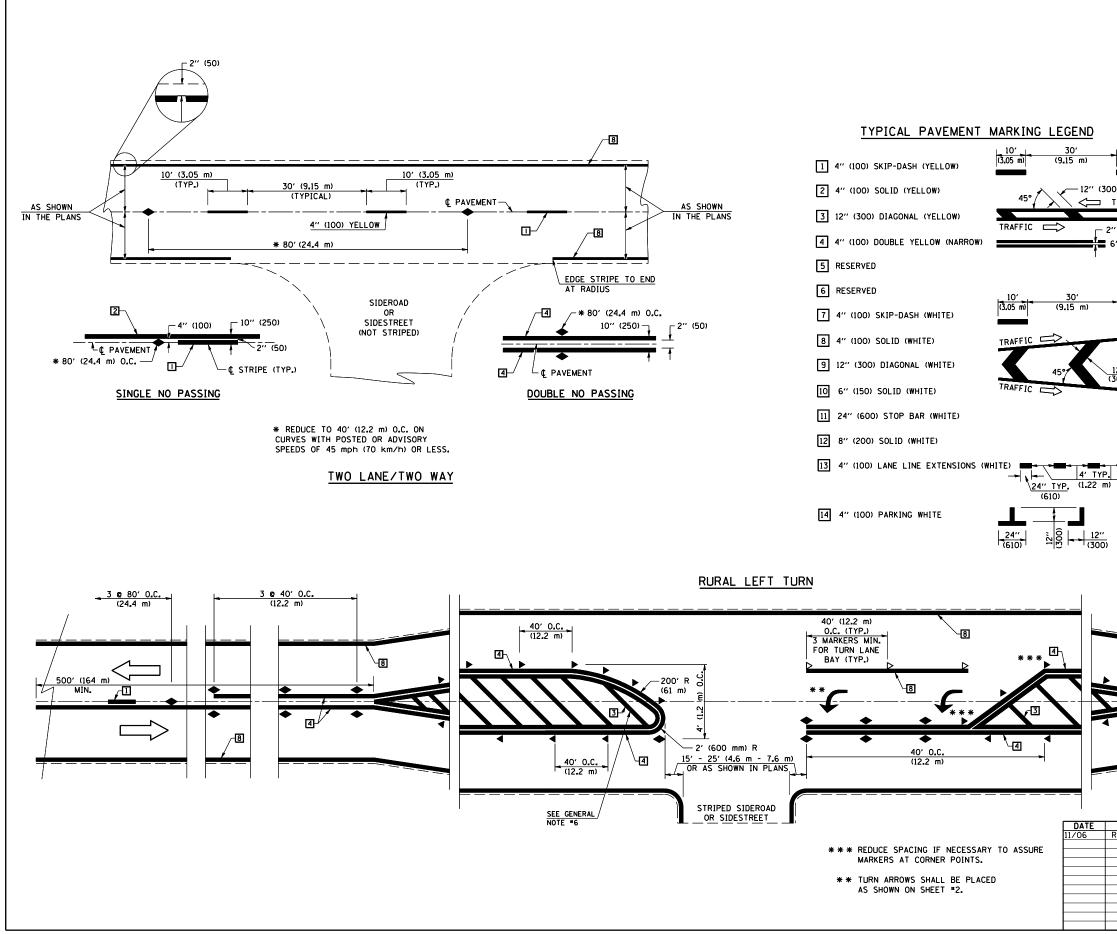
IF THE CONTRACTOR CHOOSES TO ALTER THE TEMPORARY CANTILEVERED SHEET PILING DESIGN REQUIREMENTS, THEN FULL DESIGN SUBMITTALS WITH THE REQUIRED SEALS WILL BE EXPECTED BY THE DEPARTMENT, FOR REVIEW AND APPROVAL.

> Note: All dimensions are in INCHES (millimeters) unless otherwise shown.

REVISIONS	NAME	ILLINOIS DEPARTMENT OF TRANSPORTATION
REPLACED DETAIL J-6.00	TJB	TELEVIS DECAMPENT OF THEMS ON TATION
		TELIDODADY CUEET DI INO
		TEMPORARY SHEET PILING
		DISTRICT 5 DETAIL NO. 51205200
		DISTRICT S DETAIL NO. ST205200



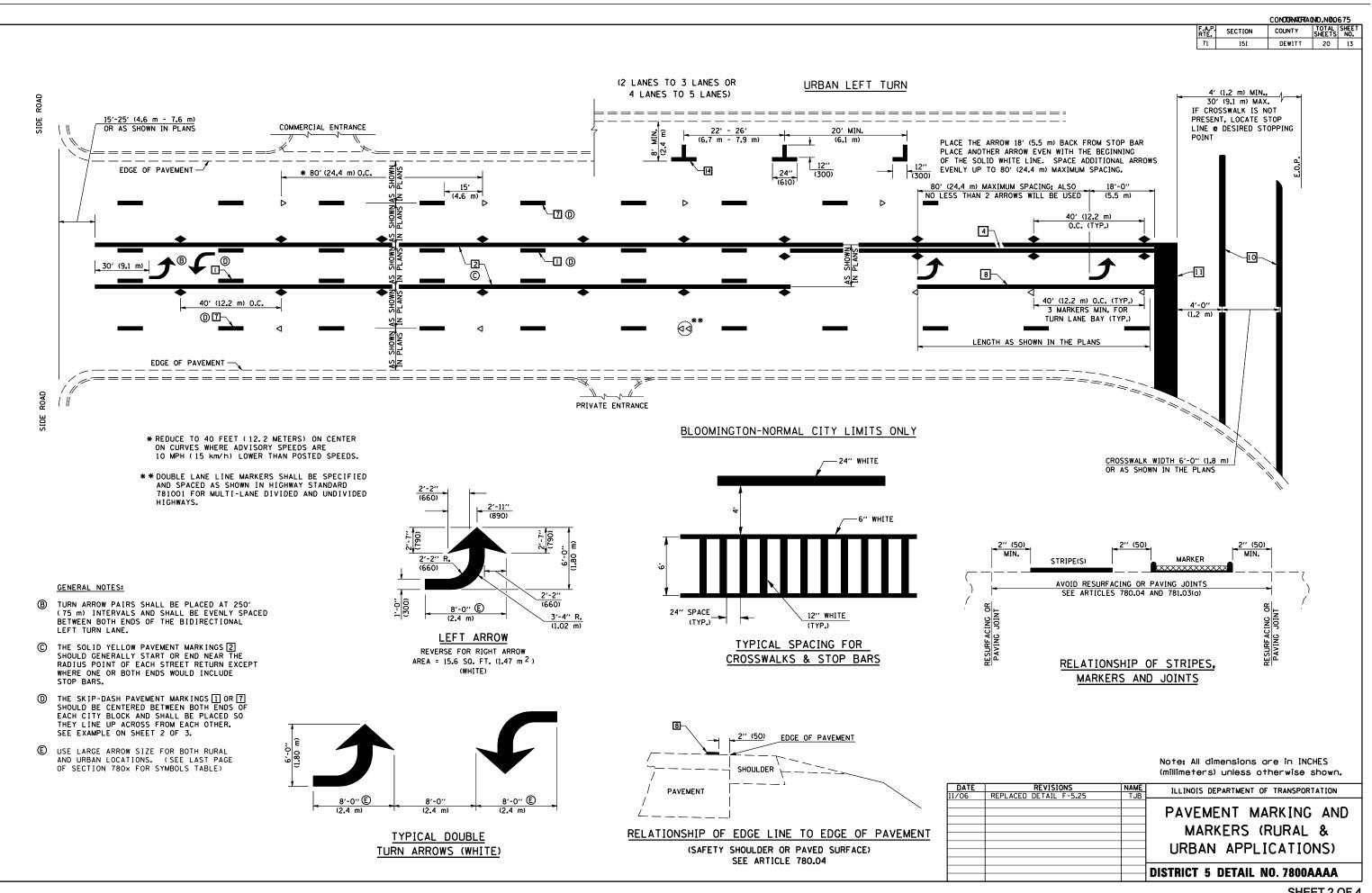
		CONTRACT		
F.A.P. RTE	SECTION	COUNTY	TOTAL SHEETS	SHEET NO.
71	151	DEWITT	20	11



T DATE = 12/17/2007 E NAME = ct/projects/d505507 (; T SCALE = 42.3529 '/ IN. R NAME = collierts.

PLOT PLOT USER

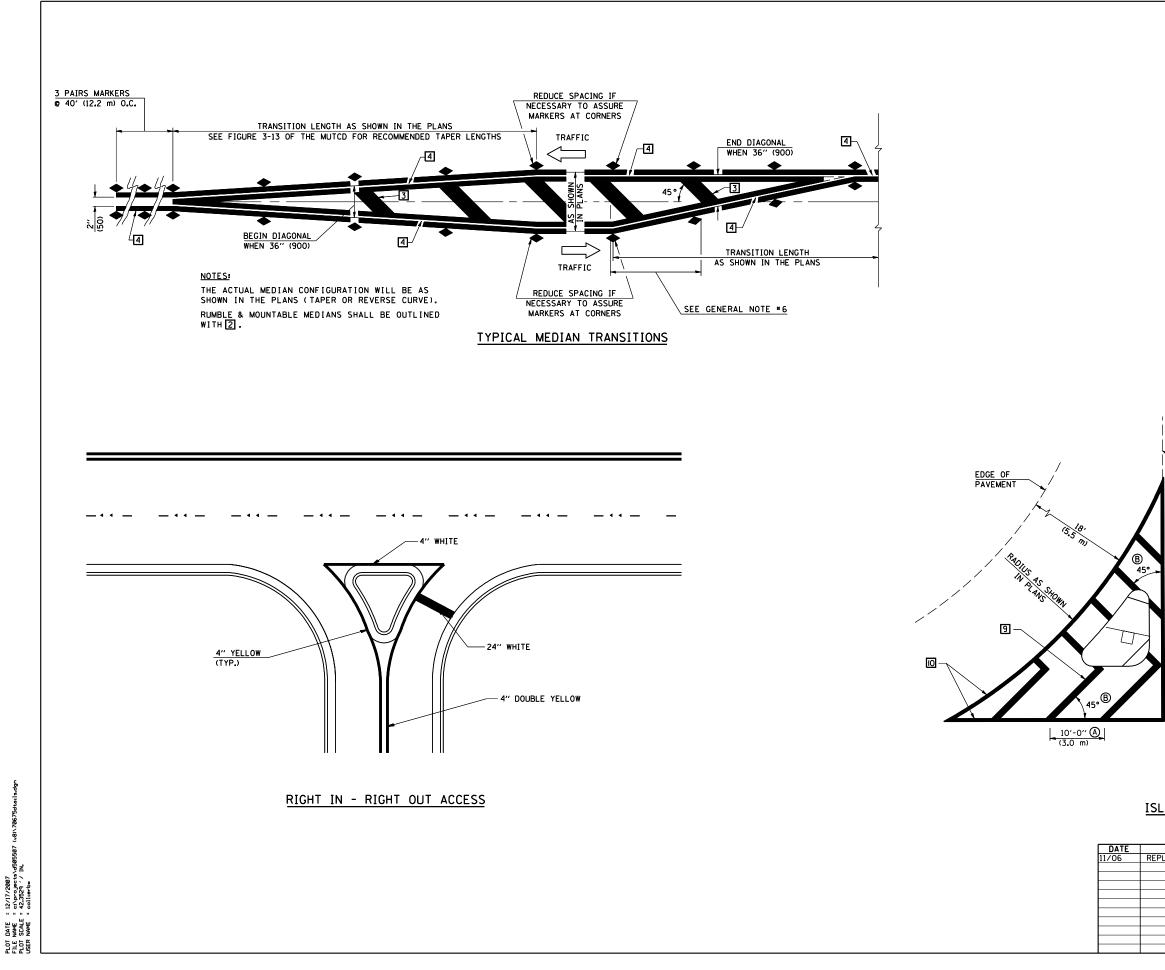
			F.A.F RTE. 71	SECTION 15I	DEWITT	TOTAL SHEET SHEETS NO. 20 12
10' 3.05 m) RAFFIC (50) (150) CTS.	<u>TYPIC</u>	AL P. ◆ ► ►	TWO-WAY	NT MARK ( AMBER MA ' AMBER MA ' CRYSTAL I	RKER	END
12" (300)						
	40' 0.C. 2.2 m)			<u>3 0 80'</u> (24.4 ≤	0.C. m)	
REVISIONS EPLACED DETAIL F-5.25	NAME TJB	(milli IL	meters LINOIS D AVEM	) unless EPARTMENT ENT N	are in IN otherwise OF TRANSPOR	shown. RTATION
						ጲ
		U			(RURAL ICATIO	
			RBAN	APPL	ICATIONAL	ONS)



ğΖ = 12/17, = et/pro = 42.35; = collie DATE NAME SCALE NAME

PLOT

SHEET 2 OF 4



RTE. SECTION SHEETS NO	<u>_ AND</u>		NAME					
CORNER OF STRIPE				EL				
CORNER OF STRIPE			∕ E0	GE OF TH	ROUGH LA	NE		
Internation included with skew of intersection.   OPPENDENT   OPPEN	8′-0′′							
Frequencies COUNTY <thcounty< th=""> County County<td>벙</td><td></td><td>Ŭ</td><th></th><td></td><td></td><td></td><td></td></thcounty<>	벙		Ŭ					
FREP SECTION COUNTY STREAM Set No   11 151 DEWITT 20 14   INTER Set No   INTER Set No   INTER Set No   INTER Set No   COUNTY STREAM Set No   INTER Set No    NA	THROUGH LAN	ARY ROUTE ION OF TRAV	č	ISTANCE	VARIES	WITH SKEW		N.
FRE. SECTION COUNTY TOTAL SHELS NO   TI 151 DEWITT 20 14   ISIN DEWITT 20 14   GENERAL NOTES   I. WHEN MEDIANS ARE PRESENT, PAVEMENT MARKINGS ARE TO BE PLACED ADJACENT TO MEDIANS.   2. SOME OF THE INFORMATION INCLUDED WITH THIS DETAIL MAY NOT BE APPLICABLE TO THIS IMPROVEMENT.   3. PAVEMENT MARKINGS ARE TO BE EXTENDED THROUGH OMISSIONS WHEN APPLICABLE.   4. A STRIPING KEY IS AVAILABLE ELSEWHERE AND SHALL BE SHOWN WHERE THE OUANTITIES ARE LISTED.   5. FINAL PAVEMENT MARKINGS SHALL BE IN PLACE PRIOR TO PLACING ANY RAISED REFLECTIVE PAVEMENT MARKERS.   6. THE FOLLOWING CRITERIA SHALL BE USED FOR SELECTING THE DLAGONAL PAVEMENT MARKINGS SHALL BE USED FOR SELECTING THE DLAGONAL PAVEMENT MARKING SPACING, (30 MPH USE 20' (50-Km/h USE 4.5 m) 30-45 MPH USE 20' (50-75 Km/h USE 6.0 m)								
F.A.P. RTE. SECTION COUNTY TOTAL SHEETS NO SHEETS NO TI 151 DEWITT 20 14   I ISI DEWITT 20 14   ISI DEWITT ISI DEWITT 20   ISI DEWITT ISI DEWITT ISI DEWITT ISI DEWITT   ISI DEWITT ISI DEWITT ISI DEWITT ISI DEWITT   ISI DEWITT ISI DEWITT ISI DEWITT ISI DEWITT<		<pre>&lt; 30 MPH USE 15' (&lt; 30-45 MPH USE 20'</pre>	50 km (50-7	/h USE 4 5 km/h U	.5 m) ISE 6.0 1	m)		
F.A.P. RTE. SECTION COUNTY TOTAL SHEETS NO SHEETS NO TI   151 DEWITT 20 14   GENERAL NOTES   1. WHEN MEDIANS ARE PRESENT, PAVEMENT MARKINGS ARE TO BE PLACED ADJACENT TO MEDIANS.   2. SOME OF THE INFORMATION INCLUDED WITH THIS DETAIL MAY NOT BE APPLICABLE TO THIS IMPROVEMENT.   3. PAVEMENT MARKINGS ARE TO BE EXTENDED THROUGH OMISSIONS WHEN APPLICABLE.   4. A STRIPING KEY IS AVAILABLE ELSEWHERE AND SHALL BE SHOWN WHERE THE QUANTITIES ARE LISTED.	6.	THE FOLLOWING CRI	TERIA	SHALL BE	USED F			
F.A.P. RTE. SECTION COUNTY TOTAL SHEETS NO   TI 151 DEWITT 20 14   GENERAL NOTES   1. WHEN MEDIANS ARE PRESENT, PAVEMENT MARKINGS ARE TO BE PLACED ADJACENT TO MEDIANS.   2. SOME OF THE INFORMATION INCLUDED WITH THIS DETAIL MAY NOT BE APPLICABLE TO THIS IMPROVEMENT.   3. PAVEMENT MARKINGS ARE TO BE EXTENDED THROUGH OMISSIONS WHEN APPLICABLE.	5.							
F.A.P. RTE. SECTION COUNTY TOTAL SHE SHEETS NO   TI 151 DEWITT 20 14   GENERAL NOTES   1. WHEN MEDIANS ARE PRESENT, PAVEMENT MARKINGS ARE TO BE PLACED ADJACENT TO MEDIANS.   2. SOME OF THE INFORMATION INCLUDED WITH THIS DETAIL MAY NOT BE APPLICABLE TO THIS IMPROVEMENT.		OMISSIONS WHEN APP	PLICAB	LE.				
F.A.P. RTE. SECTION COUNTY TOTAL SHE SHEETS SHE NO   TI 151 DEWITT 20 14   GENERAL NOTES   1. WHEN MEDIANS ARE PRESENT. PAVEMENT MARKINGS ARE TO BE PLACED ADJACENT TO MEDIANS.		DETAIL MAY NOT BE	APPL I	CABLE TO	THIS I	MPROVEMENT		
GENERAL NOTES		ARE TO BE PLACED	ADJACE	NT TO ME	DIANS.			
F.A.P. RTE. SECTION COUNTY TOTAL SHEETS NO								
F.A.P. RTE. SECTION COUNTY TOTAL SHEETS NO								
							DEWITT	14
					F.A.P.	SECTION	1	SHEET NO.

DISTRICT 5 DETAIL NO. 7800AAAA SHEET 3 OF 4

