
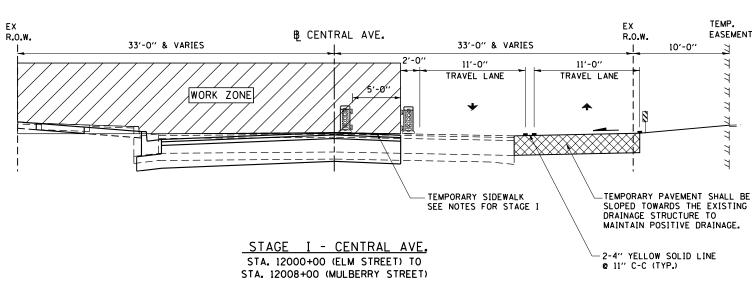
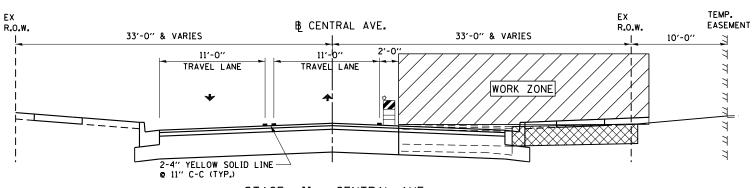
TEMPORARY PAVEMENT & SUB-BASE DETAIL







STAGE II - CENTRAL AVE.
STA. 12000+00 (ELM STREET) TO
STA. 12008+00 (MULBERRY STREET)

TRAFFIC STAGING SEQUENCE NOTES

CENTRAL AVE.

PRE-STAGE

- REMOVE ALL THE TRAFFIC SIGNAL EQUIPMENTS INCLUDING MAST ARM POLES, FOUNDATIONS AND HANDHOLES.
- ADJUST ALL THE EXISTING DRAINAGE INLETS WITH NEW FRAME AND GRATES.
- 3. POWER/LIGHT POLES TO BE RELOCATED BY OTHERS.
- 4. CONSTRUCT TEMPORARY PAVEMENT.
- CONSTRUCT THE TEMPORARY PAVEMENT SLOPING TOWARDS THE EXISTING DRAINAGE STRUCTURES TO MAINTAIN POSITIVE DRAINAGE.

STAGE I

SHIFT TRAFFIC ONTO TEMPORARY PAVEMENT ON EAST SIDE OF CENTRAL AVENUE:

- CONSTRUCT NEW STORM SEWERS AND DRAINAGE STRUCTURES ON THE WEST SIDE OF CENTRAL AVENUE
- RECONSTRUCT SB PAYEMENT, PART OF THE NB LANE AND CURB AND GUTTER WHILE THE EXIST. SIDEWALK REMAINS OPEN.
- SET BARRICADES AS SHOWN FOR TEMPORARY SIDEWALK, AND CONSTRUCT NEW SIDEWALK ON THE WEST SIDE OF CENTRAL AVENUE.

STAGE II

SHIFT TRAFFIC ONTO RECONSTRUCTED WEST SIDE OF CENTRAL AVENUE:

- COMPLETE CONSTRUCTION OF THE NEW STORM SEWER LATERALS AND DRAINAGE STRUCTURES.
- . RECONSTRUCT PAVEMENT ON NB LANE AND COMPLETE THE CONSTRUCTION OF THE LEFT-TURN LANE.
- . CONSTRUCT CURB AND GUTTER ON NB LANE.
- 4. CONSTRUCT NEW SIDEWALK ON THE EAST SIDE OF CENTRAL AVENUE.
- 5. REMOVE/FILL EXISTING DRAINAGE STRUCTURES TO BE ABANDONED.

CONSTRUCTION TRAFFIC CONTROL GENERAL NOTES

- I. THE WORK ZONE WILL BE DELINEATED AT ALL TIMES THROUGHOUT CONSTRUCTION BY TYPE II BARRICADES OR DRUMS WITH BI-DIRECTIONAL STEADY BURN LIGHTS. THE BARRICADES/DRUMS SHALL BE PLACED AT 40 FEET CENTERS. BARRICADES/DRUMS THAT MUST BE PLACED IN EXCAVATED AREAS SHALL HAVE LEG EXTENSIONS INSTALLED SUCH THAT THE TOP OF THE BARRICADE/DRUMS IS IN COMPLIANCE WITH THE HEIGHT REQUIREMENTS OF STANDARD 701901 IN AREAS OPEN TO TRAFFIC.
- 2. OPPOSING LANES OF TRAFFIC WILL BE DELINEATED AT ALL TIMES THROUGHOUT CONSTRUCTION BY TWO 4 INCHES YELLOW TEMPORARY PAVEMENT MARKING LINES AT 11 INCHES CENTERS.
- 3. EXISTING TRAFFIC SIGNS SHALL BE RELOCATED FOR EACH CONSTRUCTION STAGE AS REQUIRED AND AS DIRECTED BY THE ENGINEER.
- 4. ALL APPLICABLE PORTIONS OF TRAFFIC CONTROL STANDARDS 701311, 701501, 701701, 701801 AND 701901 SHALL APPLY DURING ALL STAGES AND ALL SUB STAGES THAT ARE NOT SPECIFIED.
- 5. A SINGLE LANE CLOSURE WITH FLAGMEN AT WORK ZONES WILL ONLY BE ALLOWED BETWEEN 9:00AM AND 3:00 PM.
- 6. THE CONTRACTOR SHALL BE RESPONSIBLE FOR ENSURING DRAINAGE OF THE ROADWAY DURING ALL STAGES OF CONSTRUCTION. THIS WORK SHALL BE INCLUDED IN THE COST OF TRAFFIC CONTROL FOR SIDE ROADS AND INTERSECTIONS.
- 7. THE CONTRACTOR SHALL INSTALL TEMPORARY PAVEMENT MARKING AS DIRECTED BY THE ENGINEER.





DESIGNED - BA REVISED USER NAME = dossdd SECTION COUNTY MAINTENANCE OF TRAFFIC - TYPICAL SECTIONS STATE OF ILLINOIS dot\dossdd\d0317617\D264750-sht-sta-112-120.dan DRAWN BA REVISED 303 41R WINNEBAGO 327 113 **CENTRAL AVENUE** CHECKED DME REVISED **DEPARTMENT OF TRANSPORTATION** CONTRACT NO. 64750 SCALE: SHEET NO. 2 OF 9 SHEETS STA. TO STA. PLOT DATE = Mon Dec 17 14:15:15 2012 REVISED DATE \$SUBDATE\$ FED. ROAD DIST. NO. 2 ILLINOIS FED. AID PROJECT