03-08-2019 LETTING ITEM 053

INDEX

- COVER SHEET GENERAL NOTES SUMMARY OF QUANTITIES
- TYPICAL SECTIONS
- SCHEDULES DETAILS

LIST OF ILLINOIS DOT HIGHWAY STANDARDS

STANDARD SYMBOLS, ABBREVIATIONS AND PATTERNS 000001-07 DECIMAL OF AN INCH AND OF A FOOT 001006

OFF-ROAD OPERATIONS 2L, 2W, MORE THAN 15 (4,5 m) AWAY 701001-02 OFF-ROAD OPERATIONS 2L. 2W. 15" (4.5 m) TO 24" (600 mm) FROM 701006-05

> STA. 379+12 to STA, 380+88

PAVEMENT EDGE

LANE CLOSURE, 2L, 2W, SHORT TIME OPERATIONS 701301-04

LANE CLOSURE, 2L. 2W, SLOW MOVING OPERATIONS DAY ONLY, 701306-04

FOR SPEEDS ≥ 45 MPH

LANE CLOSURE, 2L, 2W. MOVING OPERATIONS - DAY ONLY 701311-03 701901-08

TRAFFIC CONTROL DEVICES

STATE OF ILLINOIS **DEPARTMENT OF TRANSPORTATION**

PROPOSED HIGHWAY PLANS

FAP ROUTE 311 (IL 71) SECTION (4,5)CJS
PROJECT NHPP FDL1(192) **CRACK & JOINT SEALING** LASALLE COUNTY

STA. 669+25 300' North of US 52

PROJECT ENDS

C-93-033-19 **BRIDGE OMISSION** & IL 71 Intersection

FULL SIZE PLANS HAVE BEEN PREPARED USING STANDARD **ENGINEERING SCALES. REDUCED SIZED PLANS WILL NOT** CONFORM TO STANDARD SCALES. IN MAKING MEASUREMENTS ON REDUCED PLANS, THE ABOVE SCALES MAY BE USED.

0

JOINT UTILITY LOCATION INFORMATION FOR EXCAVATION 1-800-892-0123

OR 811

PROJECT ENGINEER: BRAD DUNCAN, P.E.

UNIT CHIEF: DARCY CARPENTER DISTRICT 3 NO. (815) 434-6131 CONTRACT NO. 66J55



GROSS LENGTH = 51,728 FT. = 9.78 MILES

NET LENGTH = 51.552 FT. = 9.76 MILES

PROJECT BEGINS

STA. 151+97 178' South of N 31st Rd. (4.5)CJS LASALLE 8 1 ELINOIS CONTRACT NO. 66J55

D-93-013-19



OTHER RURAL ARTERIAL 2017 ADT = 5.900P.V.=84.3% S.U.=9.3% M.U.=6.4%

STATE OF ILLINOIS DEPARTMENT OF TRANSPORTATION DIRECTOR OF HITHWAYS PROJECT

PRINTED BY THE AUTHORITY OF THE STATE OF ILLINOIS

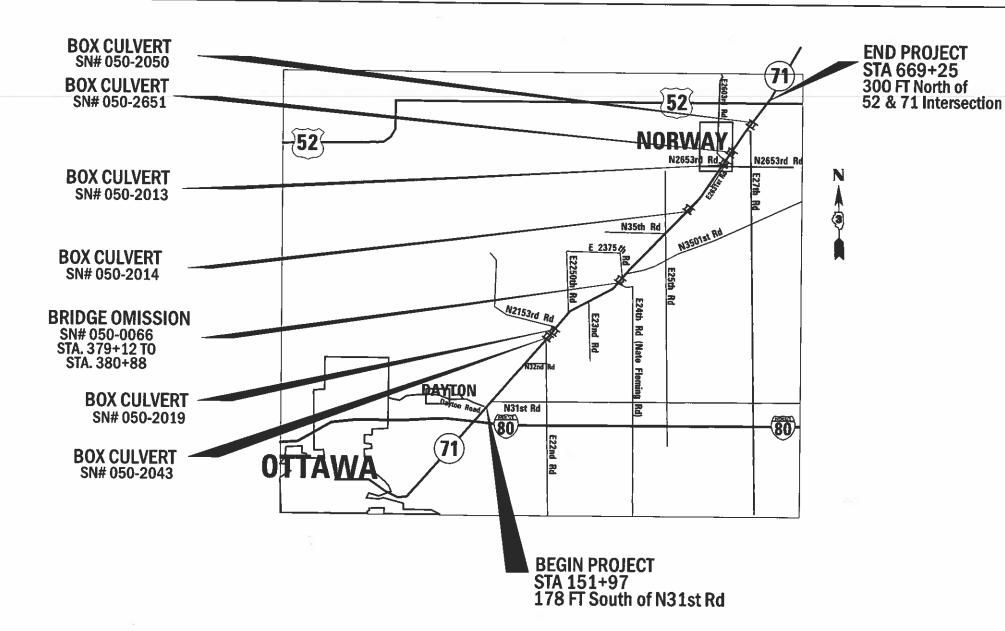
GENERAL NOTES

PLAN DIMENSIONS AND DETAILS RELATIVE TO THE EXISTING (LANS ARE SUBJECT TO ROUTINE VARIATIONS. THE CONTRACTOR SHALL, FIELD VERIFY EXISTING DIMENSIONS AND DETAILS AFFECTING NEW CONSTRUCTION AND MAKE NECESSARY APPROVED ADJUSTMENTS PRIOR TO CONSTRUCTION OR ORDERING OF MATERIALS. SUCH VARIATIONS SHALL NOT BE CAUSE FOR ADDITIONAL COMPENSATION FOR A CHANGE IN THE SCOPE OF THE WORK. HOWEVER, THE CONTRACTOR WILL BE PAID FOR THE QUANTITY FURNISHED BASED UPON THE UNIT BID PRICE.

ANY REFERENCE TO A STANDARD IN THESE PLANS SHALL BE INTERPRETED TO MEAN THE EDITION AS INDICATED BY THE SUBNUMBER SHOWN IN THE LIST OF STANDARDS OR THE COPY INCLUDED IN THESE PLANS.

THE FOLLOWING RATES OF APPLICATION HAVE BEEN USED IN CALCULATING PLAN QUANTITIES FOR CRACK FILLING:

CRACK FILLING 0.35 POUNDS / FOOT



STATE OF ILLINOIS DEPARTMENT OF TRANSPORTATION DISTRICT THREE AS BUILT INFORMATION

SCALE:

SUPERVISING CONSTRUCTION FIELD ENGINEER RESIDENT ENGINEER / TECHNICIAN START & END DATES OF CONSTRUCTION: INSPECTORS:

STATE OF ILLINOIS DEPARTMENT OF TRANSPORTATION DISTRICT THREE

PREPARED BY:

DISTRICT STUDIES & PLANS ENGINEER

DATE:

EXAMINED BY:

CONSTRUCTION ENGINEER

DISTRICT MATERIALS ENGINEER

FALE MANIC -	D2EK NAME - pretactio	DESIGNED -	REVISED	
pwi/st_084EBIDINTEG.Blinois.gov:PWIDOT\Documenta\tiD	DT Offices\District 3\Projects\D368J55\CADDets\D3rouxx-snt-co	+OBAWN -	REVISED -	STATE OF ILLIN
	PLOT SCALE = 100.0000*/in.	CHECKED -	REVISED -	DEPARTMENT OF TRAN
Default	PLOT DATE = \$1/19/2016	DATE -	REVISED -	

INOIS NSPORTATION

		GE	NE	RAL NO	TES		
SHEET	1	OF	1	SHEETS	STA	TO STA.	

COUNTY LASALLE 6 2 CONTRACT NO. 66J55

CONSTR. CODE 80% FED 20% STATE

				ROADWAY
CODE			TOTAL	0005
NO.	ITEM	UNIT	QUANTITY	RURAL
45100100	CRACK ROUTING (PAVEMENT)	FOOT	51552	51552
45100200	CRACK FILLING	POUND	19847	19847
67100100	MOBILIZATION	L SUM	1	1
70100460	TRAFFIC CONTROL AND PROTECTION, STANDARD 701306	L SUM	1	1
78001110	PAINT PAVEMENT MARKING - LINE4"	FOOT	33675	33675
78001130	PAINT PAVEMENT MARKING - LINE6"	FOOT	12932	12932
Z0030850	TEMPORARY INFORMATION SIGNING	SQ FT	42	42

FILE NAME =	USER NAME = pletschtr	DESIGNED	REVISED
pw:\\IL084EBIDINTEG.IIIinols.gov:PWIDOT\Documents\ID	DT Offices\District 3\Projects\D366J55\CADData\D3xxxxx-sht-co	veDnBnAWN	REVISED
	PLOT SCALE = 100.0000'/in.	CHECKED	REVISED
Default	PLOT DATE = 11/19/2018	DATE	REVISED

STATE OF ILLINOIS
DEPARTMENT OF TRANSPORTATION

SCALE:

	F.A.P. RTE	SECTION	COUNTY	TOTAL SHEETS	SHEET NO.
SUMMARY OF QUANTITIES	311	311 (4,5)CJS LASALLE			3
			CONTRA	CT NO. 6	6J55
SHEET 1 OF 1 SHEETS STA TO STA		ILLINOIS I	FED. AID PROJECT		

	CRACK ROUTING AND FI	LLING		
LOCATION	DESCRIPTION	CRACK ROUTING (PAVEMENT)	CRACK FILLING	
STATION		FOOT	POUNE	
LASALLE COUNTY				
CENTERLINE:				
151+97 TO 379+12		22715	8745	
379+12 TO 380+88	OMISSION SN 050-0066			
380+88 TO 669+25		28837	11102	
PROJECT TOTAL		51552	19847	

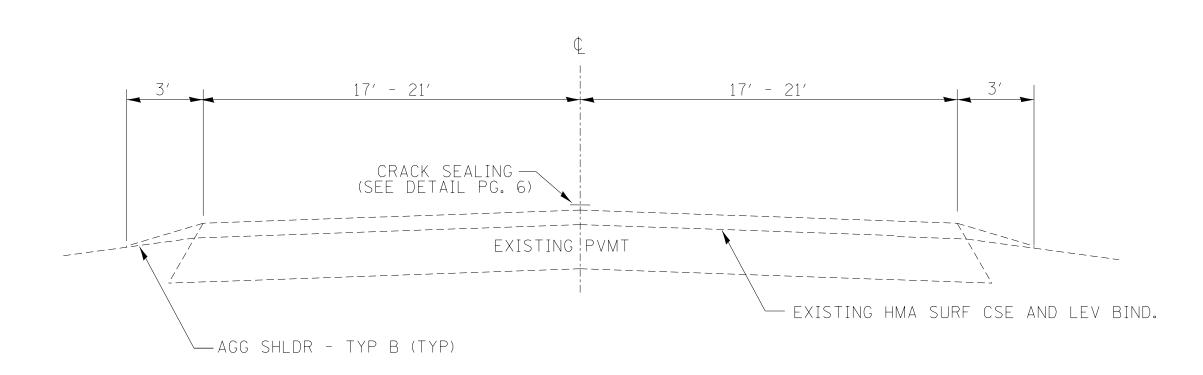
PAVEMENT MARKING SCHEDULE								
LOCATION	DESCRIPTION	PAINT PVMT MRK LINE 4"	PAINT PVMT MRK LINE 6"					
STATION		•						
LASALLE COUNTY								
CENTERLINE:								
151+97 TO 669+25	51728.0	33675	12932					
PROJECT TOTAL		33675.0	12932.0					

PROPOSED NO PASSING ZONES SHALL BE STRIPED IN SAME LOCATIONS AS EXISTING.

FILE NAME =	USER NAME = pletschtr	DESIGNED	REVISED	
pw:\\IL084EBIDINTEG.IIInols.gov:PWIDOT\Documents\ID	DT Offices\District 3\Projects\D366J55\CADData\D3xxxxx-sht-de	tal BRA WN	REVISED	
	PLOT SCALE = 100.0000'/in.	CHECKED	REVISED	
Default	PLOT DATE = 11/19/2018	DATE	REVISED	

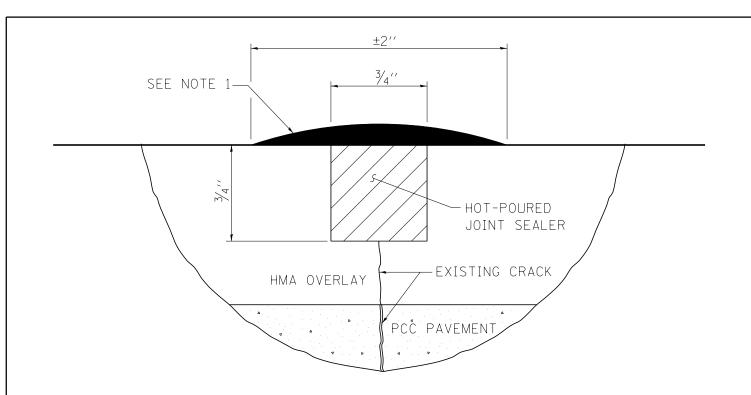
STATE OF ILLINOIS
DEPARTMENT OF TRANSPORTATION

COUEDIN EQ	F.A.P. SECTION			COUNTY	TOTAL SHEETS	SHEET NO.	
SCHEDULES	311 (4,5)CJS			LASALLE	6	4	
					CONTRA	CT NO.	66J55
SCALE: SHEET 1 OF 1 SHEETS STA	TO STA.			ILLINOIS FED.	AID PROJECT		



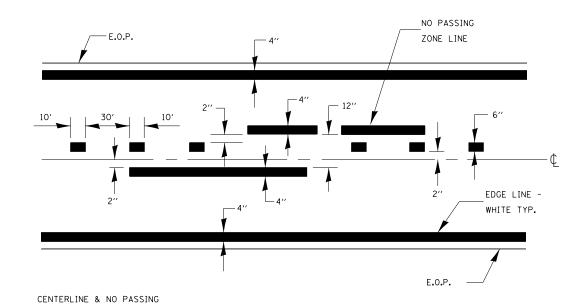
TYPICAL SECTION

	FILE NAME =	USER NAME = pletschtr	DESIGNED	REVISED					F.A.P.	SECTION	COUNTY	SHEETS NO.
	pw:\\IL084EBIDINTEG.illinois.gov:PWIDOT\Documents\ID	OT Offices\District 3\Projects\D366J55\CADData\D3xxxxx-sht-de	tali sir awn	REVISED	STATE OF ILLINOIS		TYPICAL SECTIONS		311	(4,5)CJS	LASALLE	6 5
		PLOT SCALE = 100.0000'/in.	CHECKED	REVISED	DEPARTMENT OF TRANSPORTATION						CONTRA	ACT NO. 66J55
L	Default	PLOT DATE = 11/19/2018	DATE	REVISED		SCALE:	SHEET 1 OF 1 SHEETS STA	TO STA		ILLINOIS FED. A	ID PROJECT	



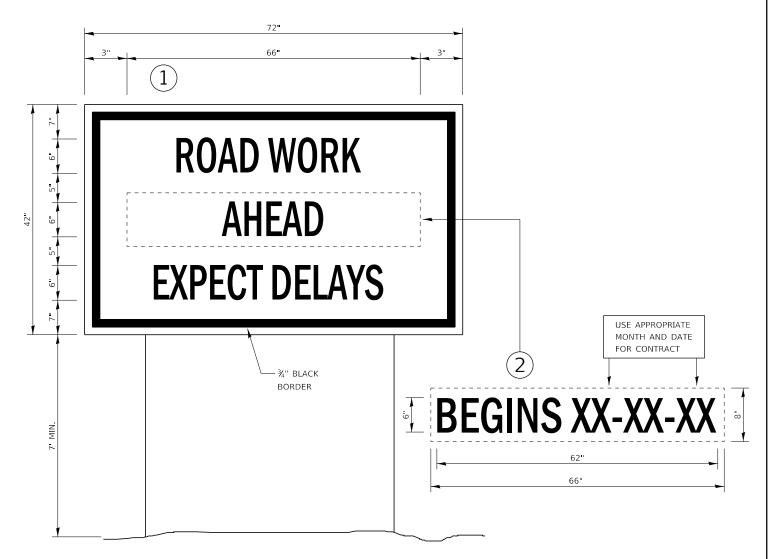
CRACK ROUTING AND SEALING DETAIL

NOTE 1:
THE CRACK OR JOINT SHALL BE SLIGHTLY OVERFILLED AND IMMEDIATELY
SQUEEGEED TO PROVIDE A "BAND-AID" TYPE EFFECT APPROXIMATELY
TWICE THE WIDTH OF THE ROUTED CRACK OR OPEN CRACK/JOINT
FLUSH WITH PAVEMENT SURFACE AND WITH THE EDGES FEATHERED OUT.



PAVEMENT MARKING

ZONE LINES - YELLOW



TEMPORARY INFORMATION SIGNING

NOTES:

- 1. USE 6" D BLACK LETTERING ON FLUORESCENT ORANGE BACKGROUND.
- ERECT SIGNS AT LOCATIONS IN ADVANCE OF THE "ROAD CONSTRUCTION AHEAD" SIGNS AS DIRECTED BY THE ENGINEER.
- 3. ERECT SIGN () WITH INSTALLED PANEL (2) A MINIMUM OF ONE WEEK PRIOR TO THE START OF THE LANE CLOSURE.
- 4. REMOVE PANEL 2 ON THAT DATE.
- 5. SEE SPECIAL PROVISION "TEMPORARY INFORMATION SIGNING" FOR ADDITIONAL INFORMATION.
- 6. WILL BE PAID FOR PER SQ FT AS "TEMPORARY INFORMATION SIGNING".
 EACH SIGN = 21 SQ FT AND THE DATE PANEL WILL NOT BE MEASURED SEPARATELY FOR PAYMENT.

FILE NAME =	USER NAME = pletschtr	DESIGNED	REVISED	STATE OF ILLINOIS				F.A.P.	SECTION	COUNTY	TOTAL	SHEET
pw:\\IL084EBIDINTEG.IIInols.gov:PWIDOT\Documents\ID	DT Offices\District 3\Projects\D366J55\CADData\D3xxxxx-sht-de	talBRAWN	REVISED		DETAILS		311	(4,5)CJS	LASALLE	6	6	
	PLOT SCALE = 100.0000 '/in.	CHECKED	REVISED	DEPARTMENT OF TRANSPORTATION					,	CONTRACT NO. 66J55		66J55
Default	PLOT DATE = 11/19/2018	DATE	REVISED -		SCALE:	SHEET 1 OF 1 SHEETS STA.	TO STA	ILLINOIS FED. AID PROJECT				