083

0

0

0

0

03-08-2019 LETTING ITEM 083

STATE OF ILLINOIS
DEPARTMENT OF TRANSPORTATION

F.A.P. SECTION COUNTY TOTAL SHILL SHELL SHEETS NO. BES 12 2018-108-DM LAKE 14 1 1 SLDDES CONTRACT NO. 62H39

FOR INDEX OF SHEETS, SEE SHEET NO. 2

# PROPOSED HIGHWAY PLANS

TRAFFIC DATA:

**LOCATION 1:** 

2017 ADT = 6300

POSTED SPEED LIMIT = 40 MPH

**LOCATION 2:** 

2017 ADT = 11600

POSTED SPEED LIMIT = 50 MPH

THE IMPROVEMENT IS LOCATED IN THE VILLAGES OF GRAYSLAKE AND MUNDELEIN

FAP 866: IL ROUTE 83
AT 481 SOUTH IL ROUTE 83, GRAYSLAKE
FAP 342: IL ROUTE 53
AT 1620 BRENTWOOD DR, MUNDELEIN
SECTION: 2018–108–DM
BUILDING DEMOLITION
LAKE COUNTY

C-91-243-19

R 10 E

ROLPHO STATE STA

LOCATION 1 481 SOUTH IL ROUTE 83 GRAYSLAKE, IL 60030

LOCATION 2 1620 BRENTWOOD DRIVE MUNDELEIN, IL 60060



STATE OF BLLINGS
DEPARTMENT OF TRANSPORTATION

BMITTED DESCENDED 4 20 18

ENGINEER OF DESIGN AND ENVIRORMENT

PRINTED BY THE AUTHORITY OF THE STATE OF ILLINOIS

IMPROVEMENT LOCATION 1

FULL SIZE PLANS HAVE BEEN PREPARED USING STANDARD ENGINEERING SCALES. REDUCED SIZED PLANS WILL NOT CONFORM TO STANDARD SCALES. IN MAKING MEASUREMENTS ON REDUCED PLANS, THE ABOVE SCALES MAY BE USED.

J.U.L.LE.
JOINT UTILITY LOCATION INFORMATION FOR EXCAVATION
1-800-892-0123

**IMPROVEMENT LOCATION 2** 

PROJECT ENGINEER: KARI SMITH (847) 705-4437
PROJECT MANAGER: FAWAD AQUEEL (847) 705-4247

CONTRACT NO. 62H39

#### **INDEX OF SHEETS**

SHEET NO.	DESCRIPTION
1	TITLE SHEET
2	INDEX OF SHEETS, STATE STANDARDS, AND GENERAL NOTES
3-4	SUMMARY OF QUANTITIES
5-6	BUILDING DEMOLITION PLAN
7-8	LANDSCAPING AND EROSION CONTROL PLAN
9	LANDSCAPING AND EROSION CONTROL SCHEDULE OF QUANTITIES
10-11	PLAT OF HIGHWAYS (FOR INFORMATION ONLY)
12	UTILITY PLAN (FOR INFORMATION ONLY)
13	TRAFFIC CONTROL AND PROTECTION FOR SIDE ROADS, INTERSECTIONS, AND DRIVEWAYS (TC-10)
14	ARTERIAL ROAD INFORMATION SIGN (TC-22)

#### **HIGHWAY STANDARDS**

STANDARD NO. DESCRIPTION

000001-07	STANDARD SYMBOLS, ABBREVIATIONS AND PATTERNS
280001-07	TEMPORARY EROSION CONTROL SYSTEMS
701001-02	OFF-ROAD OPERATIONS, 2L, 2W, MORE THAN 15' (4.5 M) AWAY
701006-05	OFF-ROAD OPERATIONS, 2L, 2W, 15' (4.5 M) TO 24" (600 MM) FROM PAVEMENT EDGE
701101-05	OFF-ROAD OPERATIONS, MULTILANE, 15' (4.5 M) TO 24" (600 MM) FROM PAVEMENT EDGE
701106-02	OFF-ROAD OPERATIONS, MULTILANE, MORE THAN 15' (4.5 M) AWAY
701301-04	LANE CLOSURE, 2L, 2W, SHORT TIME OPERATIONS
701501-06	URBAN LANE CLOSURE, 2L, 2W, UNDIVIDED
701606-10	URBAN SINGLE LANE CLOSURE, MULTILANE, 2W WITH MOUNTABLE MEDIAN
701901-08	TRAFFIC CONTROL DEVICES

#### **GENERAL NOTES**

BEFORE STARTING ANY EXCAVATION, THE CONTRACTOR SHALL CALL "J.U.L.I.E." AT (800) 892-0123 OR 811 FOR FIELD LOCATIONS OF BURIED ELECTRIC, TELEPHONE AND GAS UTILITIES. 48 HOUR NOTIFICATION IS REQUIRED.

THE CONTRACTOR AND THE RESIDENT ENGINNER SHALL CONTACT MIKE CULLIAN AT 847-705-4271 FROM THE BUREAU OF LAND AQUISITION, AND THE VILLAGES OF GRAYSLAKE AND MUNDELEIN AT LEAST 48 HOURS PRIOR TO CONSTRUCTION ACTIVITIES.

THE CONTRACTOR SHALL COORDINATE CONSTRUCTION ACTIVITIES WITH UTILITY COMPANIES, AND THE VILLAGES OF GRAYSLAKE AND MUNDELEIN.

THE CONTRACTOR WILL NOT BE ALLOWED TO SET UP A YARD OR FIELD OFFICE ON STATE PROPERTY WITHOUT WRITTEN PERMISSION FROM THE DEPARTMENT.

IT SHALL BE THE CONTRACTOR'S RESPONSIBILITY TO VERIFY ALL DIMENSIONS AND CONDITIONS EXISTING IN THE FIELD PRIOR TO CONSTRUCTION AND ORDERING OF MATERIALS.

THE CONTRACTOR IS RESPONSIBLE FOR OBTAINING A DEMOLITION PERMIT FROM THE VILLAGES OF GRAYSLAKE AND MUNDELEIN AND COMPLY WITH ALL CONDITIONS OF THE DEMOLITION PERMIT.

THE CONTRACTOR WILL ALSO BE RESPONSIBLE TO MEET THE REQUIREMENTS OF LAKE COUNTY STORMWATER MANAGEMENT GENERAL CERTIFICATIONS FOR DEMOLITION OF A STRUCTURE IN A FLOOD PLAIN.

THE CONTRACTOR MUST CONTACT THE VILLAGES OF GRAYSLAKE AND MUNDELEIN FOR CORRESPONDING UTILITY DISCONNECTION REQUIREMENTS.

CONTRACTOR SHALL INSTALL "TRUCKS ENTERING AND LEAVING HIGHWAY" SIGNS, W21-I105 (MODIFIED) IN EACH DIRECTION ON ILLINOIS ROUTE 83 APPROACHING BUILDING DEMOLITION SITE. THESE SIGNS SHALL BE PAID AS TEMPORARY INFORMATION SIGNING.

DUST CONTROL FOR EACH SITE SHALL BE IN ACCORDANCE TO ARTICLE 107.36 OF THE STANDARD SPECIFICATIONS FOR ROAD AND BRIDGE CONSTRUCTION.

THE CONTRACTOR SHALL SECURE ALL PERMITS SUCH AS DEMOLITION PERMITS AND PERMITS FOR DISCONNECTION OF UTILITIES PER ARTICLE 107.04 OF THE STANDARD SPECIFICATIONS FOR BRIDGE CONSTRUCTION. NO ADDITIONAL COMPENSATION SHALL BE PROVIDED FOR PROCUREMENT OF PERMITS.

LOCATION 1 REQUIRES COMPLETE REMOVAL OF ALL UNDERGROUND UTILITIES (WATERMAIN, SANITARY, STORM SEWER, ELECTRIC, GAS, ETC.) INCLUDING PIPES, DRAINAGE, AND UTILITY STRUCTURES BETWEEN THE BUILDING AND MAINLINES.

USER NAME = DEFEXV	DESIGNED -	REVISED -	
	DRAWN -	REVISED -	
PLOT SCALE = 100.0000 ' / in.	CHECKED -	REVISED -	
PLOT DATE = 12/20/2018	DATE -	REVISED -	

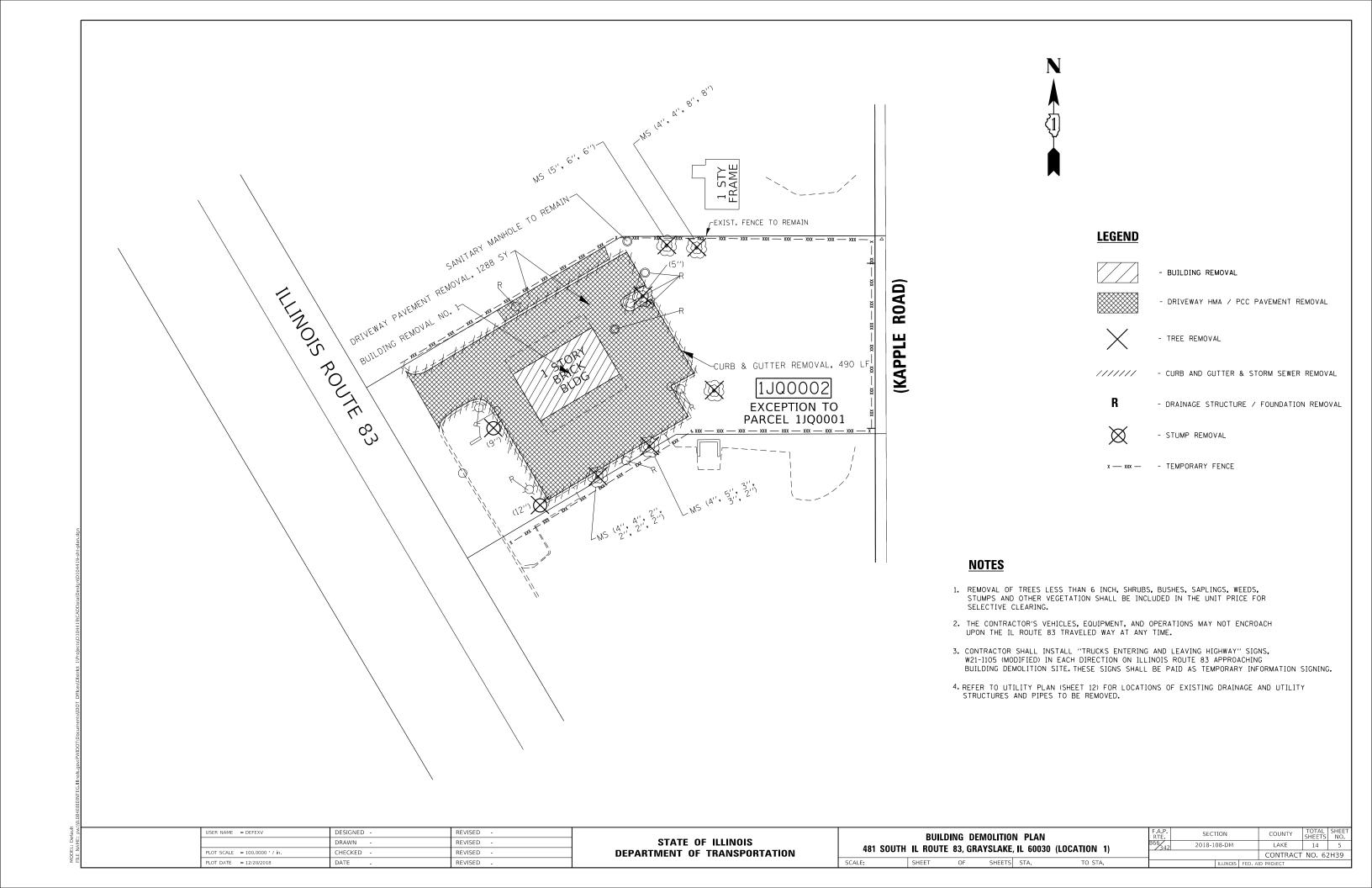
SCALE:

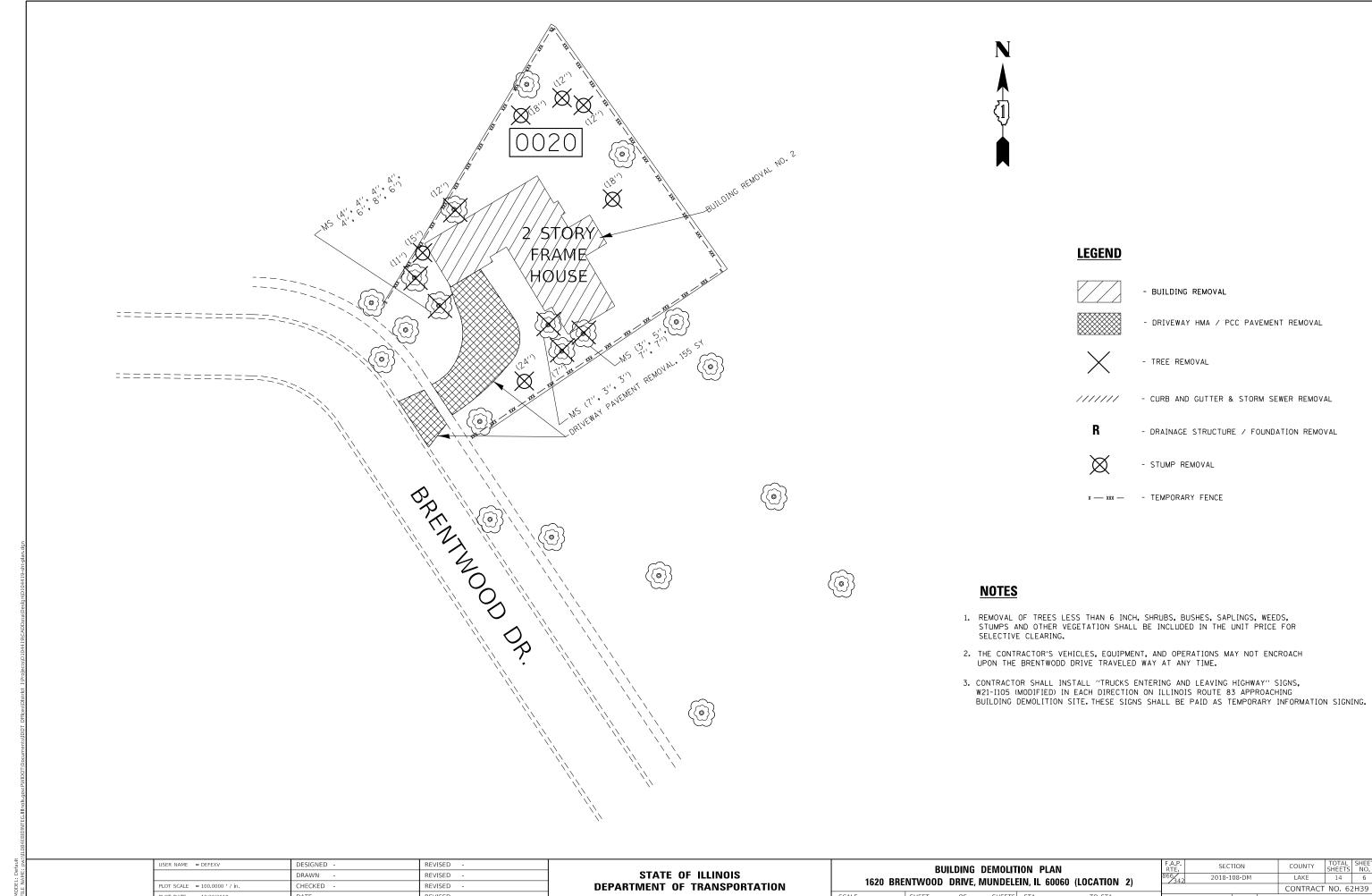
													ı
						F.A.P. RTE	SECT	ΓΙΟΝ		COUNTY	TOTAL SHEETS	SHEET NO.	ı
INDEX OF SI	IEETS, LIST	0F	STATE STA	NDARDS	& GENERAL NOTES	866	2018-1	08-DM		LAKE	14	2	i
										CONTRACT	NO. 62	2H39	
CALE:	SHEET	OF	SHEETS	STA.	TO STA.			ILLINOIS	FED. AI	ID PROJECT			

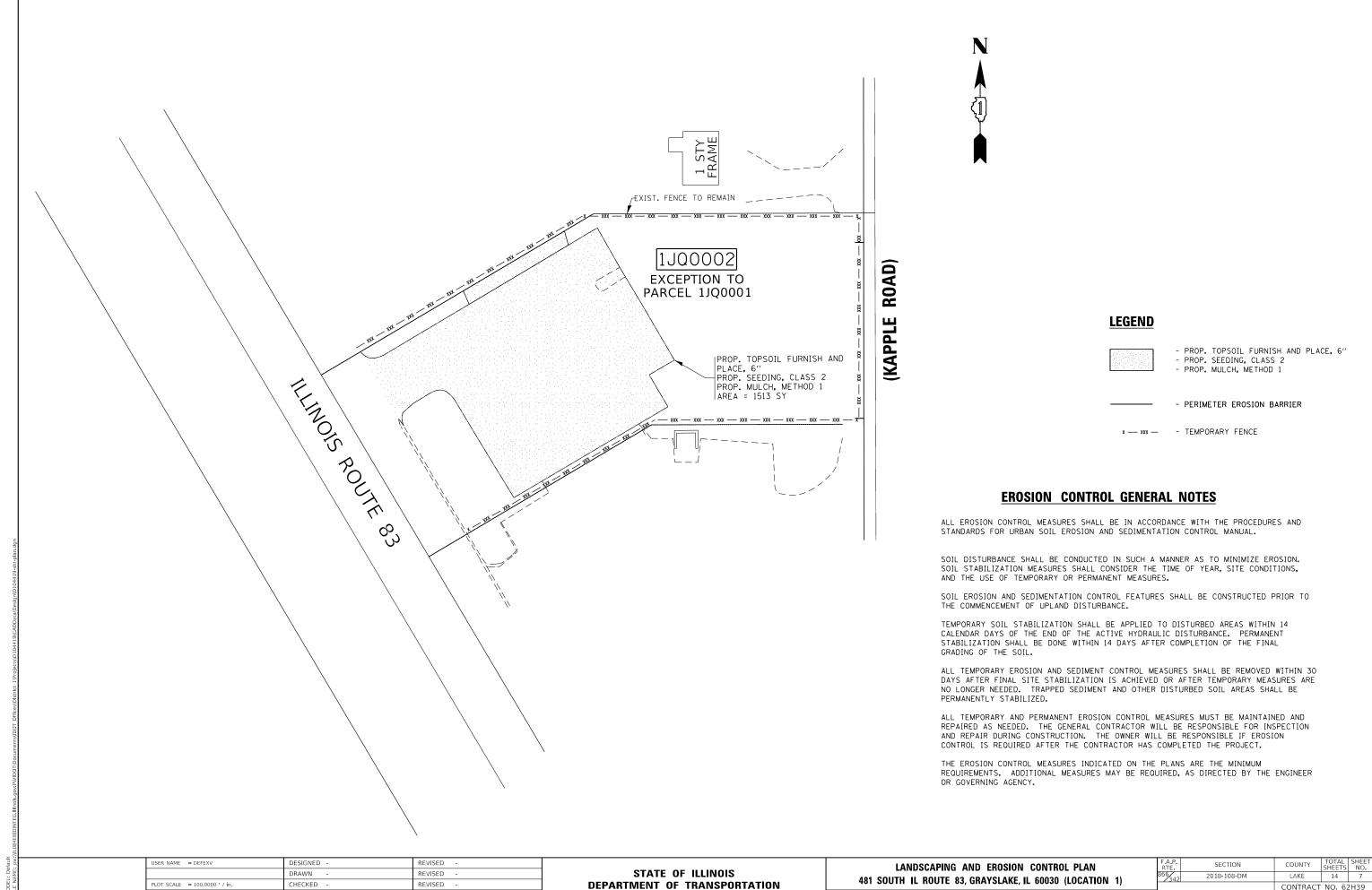
URBAN

				URBAN	T									URBAN						
	SUMMA	RY OF QUANTITIES				CC	NSTRUCTION TYP	E CODE	4		SUMMARY	OF QUANTITIES				CC	NSTRUCTIO	IN TYPE C	DDF	
CODE NO		ITEM	UNIT	TOTAL QUANTITIES	100 % STATE 0044 LOC 1	100 % STATE 0044 LOC 2				CODE NO		ITEM	UNIT	TOTAL QUANTITIES	100 % STATE 0044 LOC 1	100 % STATE 0044 LOC 2				
20100110	TREE REMOVAL	(6 TO 15 UNITS DIAMETER)	UNIT	108	37	71			*	66900200	NON-SPECIAL WA	ASTE DISPOSAL	CU YD	35	35					
20101000	TEMPORARY FEN	CE	FOOT	1118.5	734.2	384. 3			*	66900530	SOIL DISPOSAL	ANALYSIS	EACH	1	1					
21101625	TOPSOIL FURNI	SH AND PLACE, 6"	SO YD	2167	1517	650			_	66901001	DECINATED SUBS	STANCES PRE-CONSTRUCTION	LSUM	1	•					
21101625	TOPSOIL FURNI	SH AND FLACE, 6"	30 10	2163	1513	650			_ <b> *</b> 	. 66301001	PLAN	STANCES FRE-CONSTRUCTION	LSUM	1	1					
25000200	SEEDING, CLAS	S 2	ACRE	0.45	0.32	0.13														
									*	66901002	ON-SITE MONITO	ORING OF REGULATED	CAL DA	3	3					
25000400	NITROGEN FERT	ILIZER NUTRIENT	POUND	41	29	12					SUBSTANCES									
25000600	POTASSIUM FER	TILIZER NUTRIENT	POUND	41	29	12			<b> </b> *	66901003	REGULATED SUBS	STANCES FINAL CONSTRUCTION	LSUM	1	1					1
											REPORT									
25100105	MULCH, METHOD	1	ACRE	0.45	0.32	0.13														
										67000400	ENGINEER'S FIE	ELD OFFICE, TYPE A	CAL MO	6	3	3				
28000400	PERIMETER ERO	SION BARRIER	FOOT	928	528	400														
					ı					67100100	MOBILIZATION		L SUM	1	0.5	0.5				
44000200	DRIVEWAY PAVE	MENT REMOVAL	SO YD	1443	1288	155														
									_	70102620	TRAFFIC CONTRO	DL AND PROTECTION,	L SUM	1	0.5	0.5				
44000500	COMBINATION C	URB AND GUTTER REMOVAL	FOOT	490	490						STANDARD 70150	01								
44000600	SIDEWALK REMO	VAL	SO FT	65		65				70102625	TRAFFIC CONTRO	DL AND PROTECTION.	L SUM	1	0.5	0.5				
											STANDARD 70160	06								
55100400	STORM SEWER R	EMOVAL 10"	FOOT	93	93															
										x0326694	PLUG EXISTING	STORM SEWERS	CU YD	1	1					
55100500	STORM SEWER F	EMOVAL 12"	F00T	118	118															
										X0840000	SANITARY SEWER	R REMOVAL 8"	FOOT	55	55					
60500050	REMOVING CATO	H BASINS	EACH	3	3					X2010400	STUMP REMOVAL	ONLY	UNIT	120	21	99				
60603800	COMBINATION O	ONCRETE CURB AND GUTTER,	FOOT	80	55	25				72010400	SIUMF REMUVAL	ORE I	ONII	120	21	33				
	TYPE B-6.12									x5010205	REMOVAL OF EX	ISTING STRUCTURE, SPECIAL	EACH	1	1	<u> </u> 	<u> </u> 			
											* SPECIALT	Y ITEM							REV	v MS
FILE NAME =			DESIGNED -	I.	REVISED				<del>-1</del>		- SI LCIALI		1	I.	<u> </u>	F.A.P.	SECTI	ON	COUNTY S	TOTAL SHEE HEETS NO.
pw:\\ILO84EBIDINTEGJI		Offices\District \Projects\Di044l9\CADData\Design\Di044le PLOT SCALE = 100,0000 '/ In.	9-DRAWNIG - CHECKED -		REVISED REVISED	-		STATE OF DEPARTMENT OF					OF QUANTIT			866/342	2018-10		LAKE CONTRACT	14   3
	ĺ	PLOT DATE = 12/20/2018	DATE -		REVISED	-						SCALE: SHEET NO. OF	SHEETS STA	. T	STA.	EEO DE	AD DIST. NO. 1 [I			

	SUMMARY OF QUANTITIES		URBAN		CO	NSTRUCTIO	N TYPE C	ODE			SUMMA	ARY OF QUANTITIES				CC	NSTRUCTIO	N TYPE CO	DE	
CODE NO	ITEM	UNIT	TOTAL QUANTITIES	STATE 0044	100 % STATE 0044 LOC 2					CODE NO		ITEM	UNIT	TOTAL QUANTITIES	100 % STATE 0044 LOC 1	100 % STATE 0044 LOC 2				
x5620124	WATER SERVICE LINE REMOVAL	FOOT	75	75																
x6026054	SANITARY MANHOLES TO BE REMOVED	EACH	2	2																
Z0007601	BUILDING REMOVAL NO. 1	L SUM	1	1																
Z0007602	BUILDING REMOVAL NO. 2	L SUM	1		1															
		1																		
Z0015500	DEBRIS REMOVAL	L SUM	1	0.3	0. 7															
Z0030850	TEMPORARY INFORMATION SIGNING	SO FT	102. 8	51. 4	51.4										<u> </u>	<u> </u>				
20030030	TEM ONANT THE ONMATTON STORTING	30 11	10270	311																
70054800	CELECTIVE OF FABRIC		77	24																
Z0064800	SELECTIVE CLEARING	UNIT	33	24	9										1	1				
																<u> </u>				
		1																		
															1	<u> </u>				
		1																		
															1	1				
		1																		
	<b>♥</b> CDECIALTY ITEM																		REV.	_ N/IC
FILE NAME =		ESIGNED -		REVISED												F.A.P. RTE.	SECTI	ON	COUNTY TO	
pw:\\\LÖB4EBIDINTEGJII		HECKED -		REVISED	-		D	ST EPARTME	TATE OF ENT OF T	ILLINOIS RANSPORTATI	ON		MARY OF QUANT				2018-108	-DM	CONTRACT N	14   4
	PLOT DATE = 12/20/2018 D	ATE -		REVISED	-					-		SCALE: SHEET NO.	OF SHEETS ST	A. T	O STA.	FED. RO	AD DIST. NO. 1 IL	LINOIS FED. AID F	ROJECT	



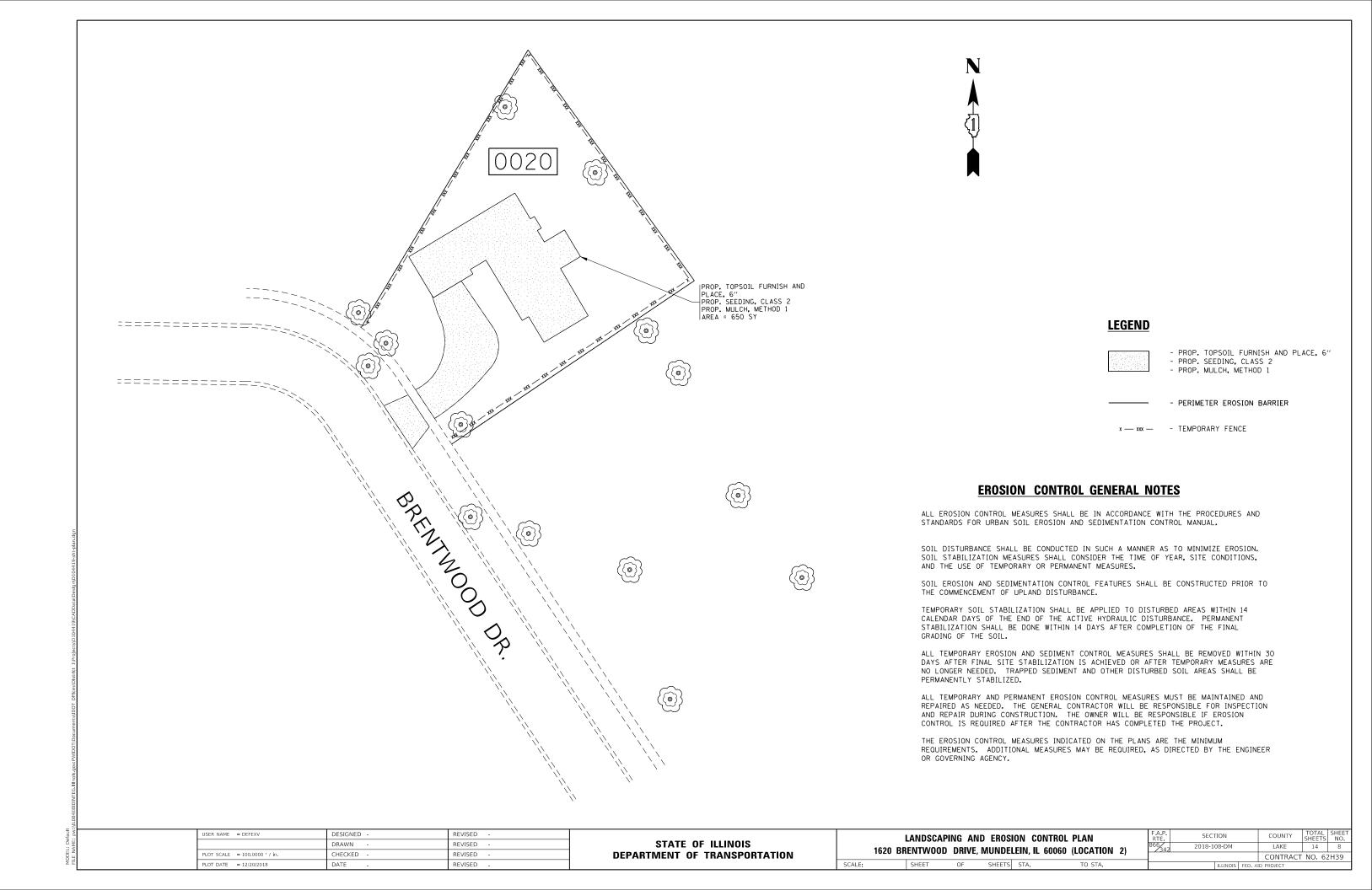




CONTRACT NO. 62H39

PLOT DATE = 12/20/2018

DATE



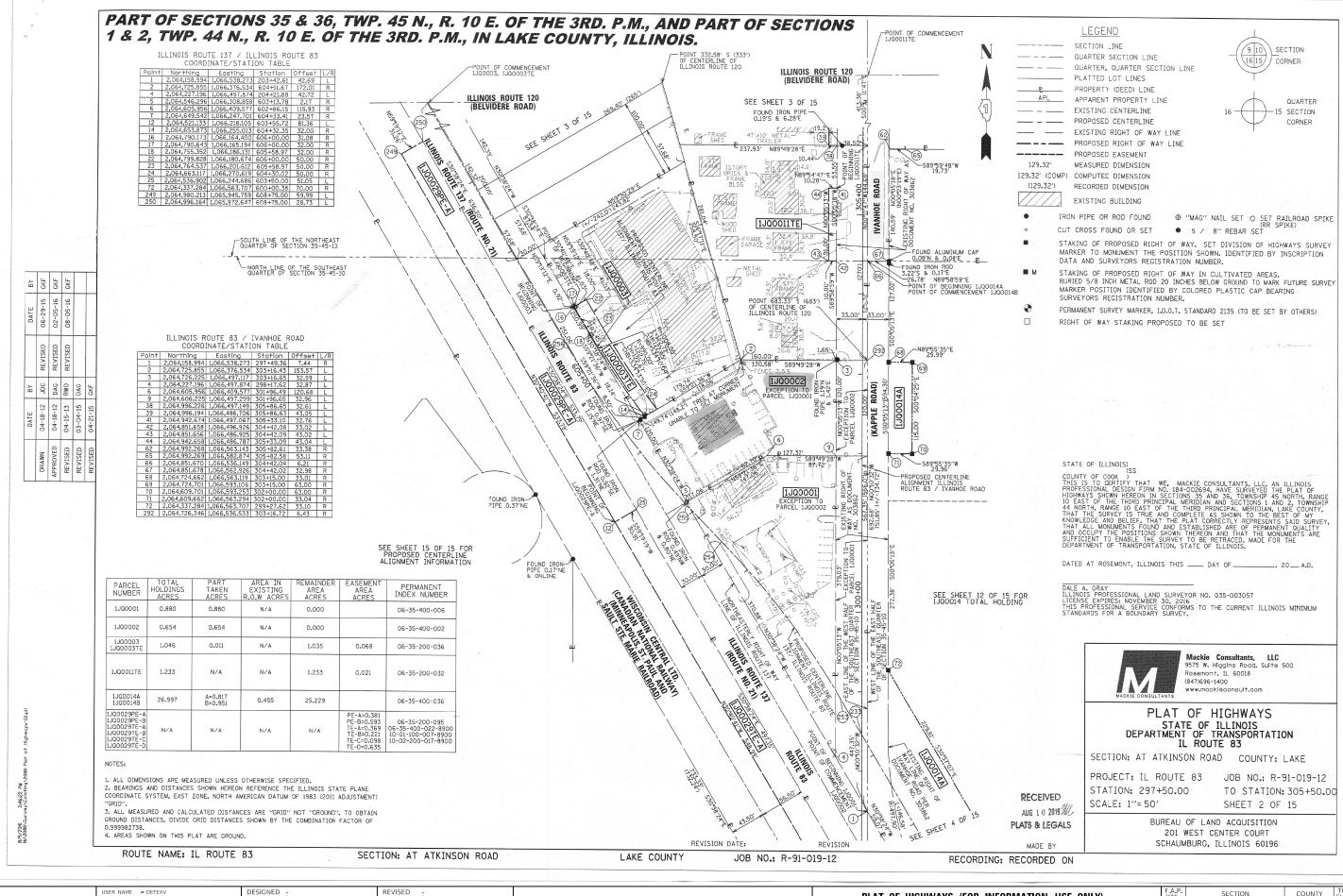
## LANDSCAPING AND EROSION CONTROL SCHEDULE OF QUANTITIES

LOCATION	TOPSOIL FURNISH & PLACE, 6'' (SQ YD)	SEEDING, CLASS 2 (ACRE)	MULCH, METHOD 1 (ACRE)	PERIMETER EROSION BARRIER (LF)
LOCATION #1: 481 SOUTH IL ROUTE 83, GRAYSLAKE, IL 60030	1513	0.32	0.32	528
LOCATION #2: 1620 BRENTWOOD DRIVE, MUNDELEIN, IL, 60060	650	0.13	0.08	400
TOTAL	2,163	0.45	0.45	928

USER NAME = DEFEXV	DESIGNED -	REVISED -
	DRAWN -	REVISED -
PLOT SCALE = 100.0000 ' / in.	CHECKED -	REVISED -
PLOT DATE = 12/20/2018	DATE -	REVISED -

STATE OF ILLINOIS
DEPARTMENT OF TRANSPORTATION

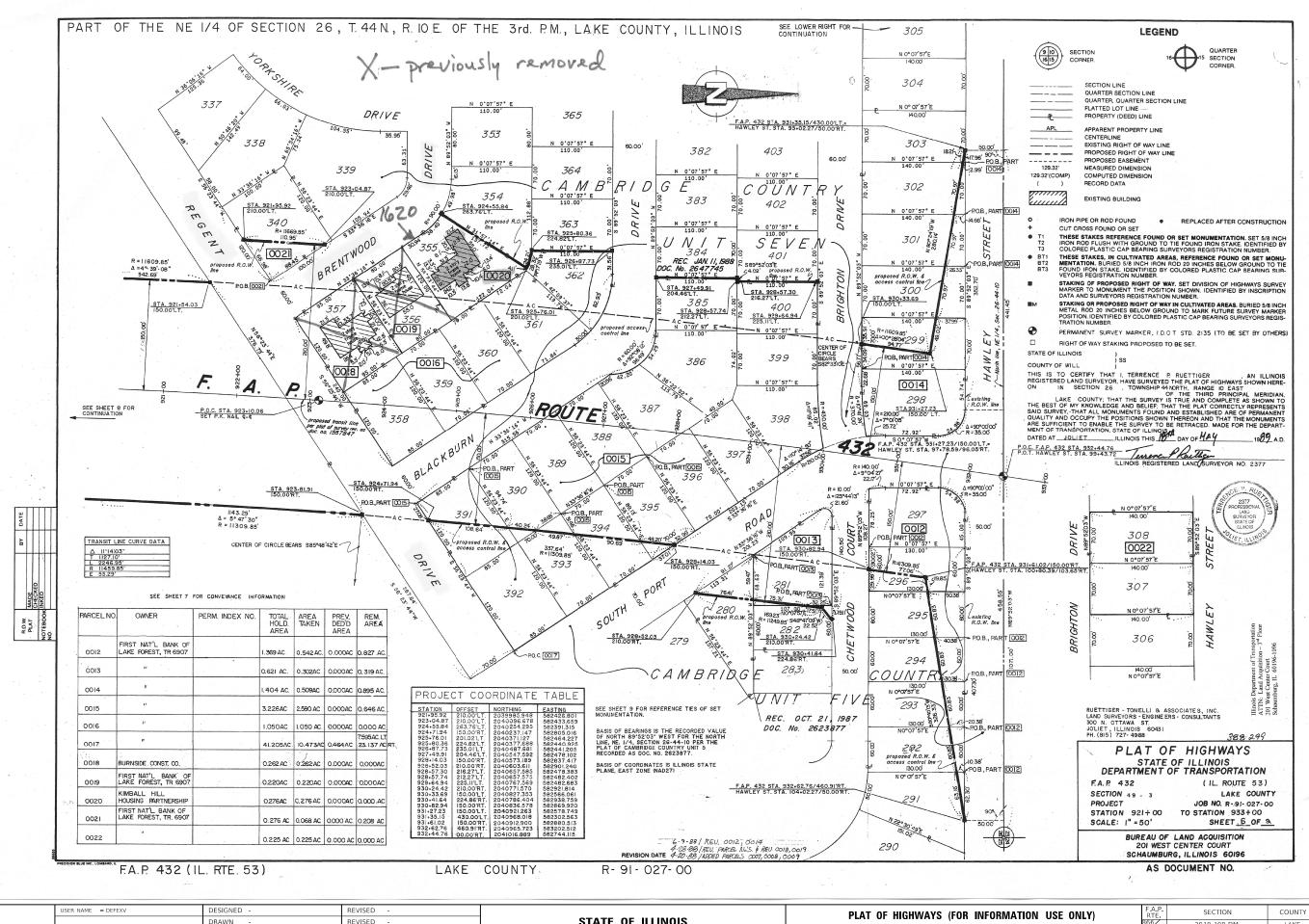
	SCHEDULE	OF QU	ANTITIES	
-	OF	SHEETS	STA.	



STATE OF ILLINOIS
DEPARTMENT OF TRANSPORTATION

PLAT OF HIGHWAYS (FOR INFORMATION USE ONLY)
481 SOUTH IL ROUTE 83, GRAYSLAKE, IL 60030 (LOCATION 1)

F.A.P. RTE	SECTION		COUNTY	TOTAL SHEETS	SHEET NO.
866/ 342	2018-108-DM	LAKE	14	10	
			CONTRACT	NO. 62	2H39
	ILLINOIS	FED. A	ID PROJECT		



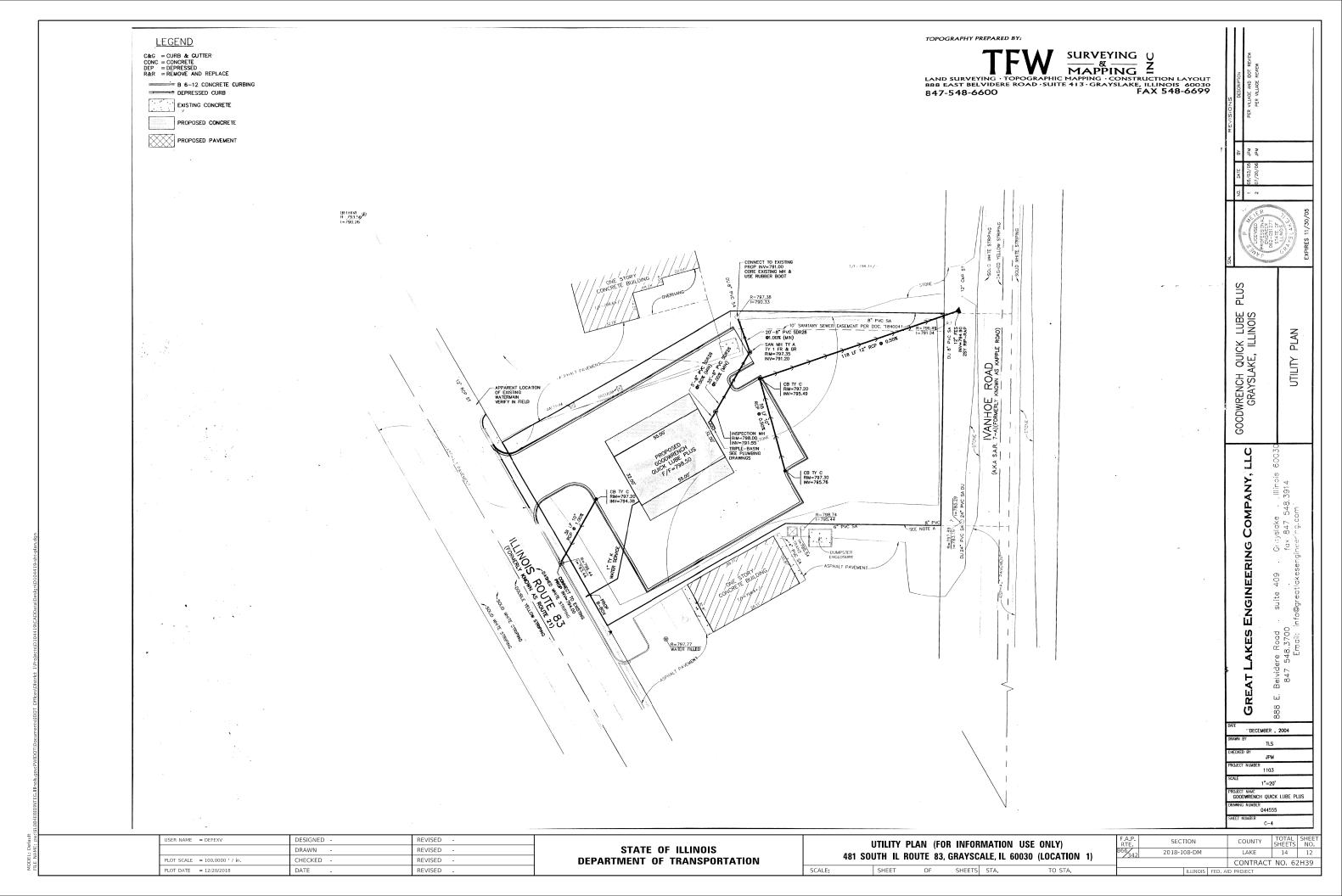
LOT SCALE = 100.0000 ' / in.

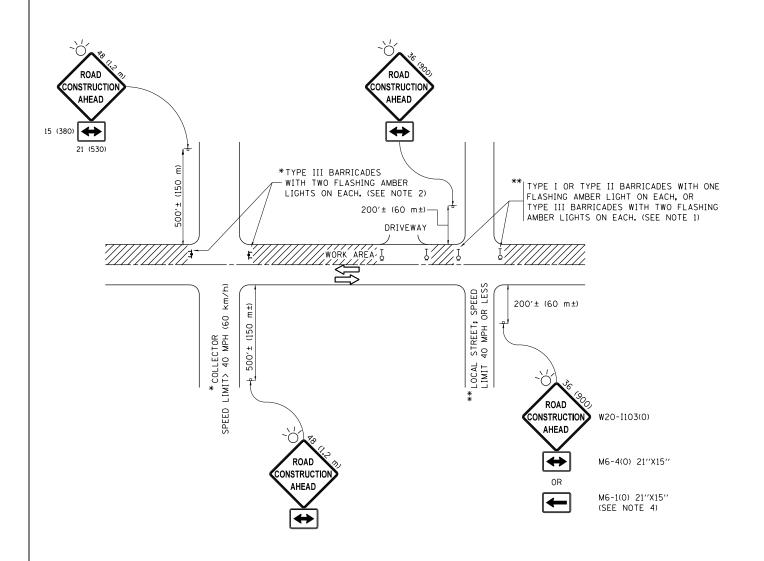
HECKED

REVISED

STATE OF ILLINOIS DEPARTMENT OF TRANSPORTATION PLAT OF HIGHWAYS (FOR INFORMATION USE ONLY)
1620 BRENTWOOD DRIVE, MUNDELEIN, IL 60060 (LOCATION 2)

F.A.P. RTE	SECTION	COUNTY	TOTAL SHEETS	SHEE NO.	
866/ 342	2018-108-DM	LAKE	AKE 14		
			CONTRACT	NO. 62	2H39
	ILLINOIS	FED. A	ID PROJECT		





#### **NOTES:**

- SIDE ROAD WITH A SPEED LIMIT OF 40 MPH (60 km/h) OR LESS AS SHOWN ON THE DRAWING AND AS DIRECTED BY THE ENGINEER:
  - a) ONE "ROAD CONSTRUCTION AHEAD" SIGN 36 x 36 (900x900) WITH A FLASHER MOUNTED ON IT APPROXIMATELY 200" (60 m) IN ADVANCE OF THE MAIN ROUTE.
  - b) THE CLOSED PORTION OF THE MAIN ROUTE SHALL BE PROTECTED BY BLOCKING WITH TYPE I, TYPE II OR TYPE III BARRICADES, 1/3 OF THE CROSS SECTION OF THE CLOSED PORTION.
- 2. SIDE ROAD WITH A SPEED LIMIT GREATER THAN 40 MPH (60 km/h) AS SHOWN ON THE DRAWING AND AS DIRECTED BY THE ENGINEER:
  - a) ONE "ROAD CONSTRUCTION AHEAD" SIGN 48 x 48 (1.2 m x 1.2 m) WITH A FLASHER MOUNTED ON IT APPROXIMATELY 500" (150 m) IN ADVANCE OF THE MAIN ROUTE.
  - b) THE CLOSED PORTION OF THE MAIN ROUTE SHALL BE PROTECTED BY BLOCKING WITH TYPE III BARRICADES, 1/2 OF THE CROSS SECTION OF THE CLOSED PORTION.
- 3. CONES MAY BE SUBSTITUTED FOR BARRICADES OR DRUMS AT HALF THE SPACING DURING DAY OPERATIONS. CONES SHALL BE A MINIMUM OF 28 (710) IN HEICHT
- 4. WHEN THE SIDE ROAD LIES BETWEEN THE BEGINNING OF THE MAINLINE SIGNING AND THE WORK ZONE, A SINGLE HEADED ARROW (M6-1) SHALL BE USED IN LIEU OF THE DOUBLE HEADED ARROW (M6-4).

- 5. WHEN WORK IS BEING PERFORMED ON A SIDE ROAD OR DRIVEWAY, FOLLOW THE APPLICABLE STANDARD(S). THE DIRECTIONAL ARROW (M6-1 OR M6-4) SHALL BE COVERED OR REMOVED WHEN NO LONGER CONSISTENT WITH THE TRAFFIC CONTROL SET-UP.
- 6. ADVANCE WARNING SIGNS ARE TO BE OMITTED ON DRIVEWAYS UNLESS OTHERWISE SPECIFIED IN THE PLANS OR BY THE ENGINFER.
- 7. THE TRAFFIC CONTROL AND PROTECTION FOR SIDE ROADS, INTERSECTIONS, AND DRIVEWAYS SHALL BE INCLUDED IN THE COST OF SPECIFIED TRAFFIC CONTROL STANDARDS OR ITEMS.

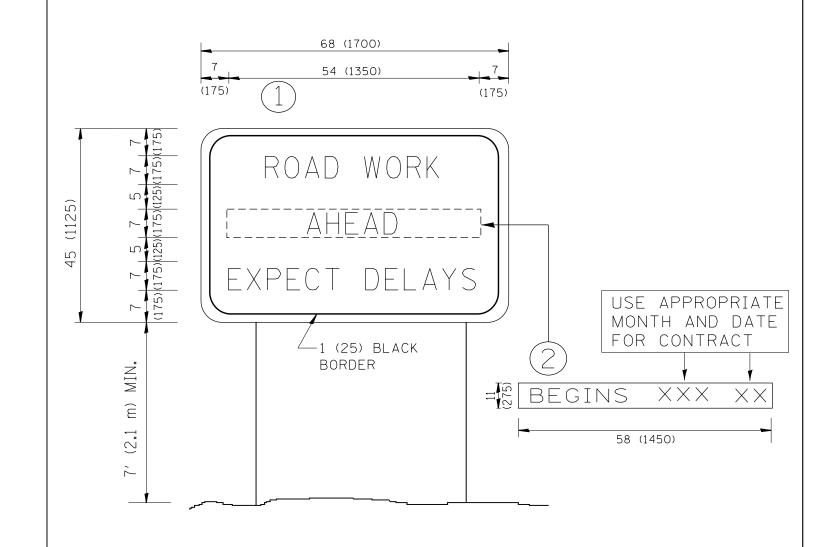
All dimensions are in inches (millimeters) unless otherwise shown.

FILE NAME =	USER NAME = DEFEXV	DESIGNED - L.H.A.	REVISED	- A. HOUSEH 10-15-96
pw:\\ILØ84EBIDINTEG.:ll:no:s.gov:PWIDOT\Do	cuments\IDOT Offices\District 1\Projects\D104	4 <b>19R0MIN</b> ata\Design\DistStd.dgn	REVISED	-T. RAMMACHER 01-06-00
	PLOT SCALE = 100.0000 ' / in.	CHECKED -	REVISED	- A. SCHUETZE 07-01-13
Default	PLOT DATE = 12/20/2018	DATE - 06-89	REVISED	- A. SCHUETZE 09-15-16

STATE OF ILLINOIS						
DEPARTMENT	0F	TRANSPORTATION				

TRAFFIC CONTROL AND PROTECTION FOR SIDE ROADS, INTERSECTIONS, AND DRIVEWAYS									
SCALE: NONE	SHEET 1	OF 1	SHEETS	STA.	TO STA.				

F.A.P. RTE.	SECTION	COUNTY	TOTAL SHEETS	SHE	
866	208-108-DM	LAKE	14	13	
	TC-10	CONTRACT	NO. 6	2н39	
	ILLINOIS	FED. A	ID PROJECT		



### NOTES:

- 1. USE BLACK LETTERING ON ORANGE BACKGROUND.
- 2. ERECT SIGNS IN ADVANCE OF THE LOCATION FOR THE "ROAD CONSTRUCTION AHEAD" SIGN AT LOCATIONS AS DIRECTED BY THE ENGINEER.
- 3. ERECT SIGN (1) WITH INSTALLED PANEL (2) ONE WEEK PRIOR TO THE START OF CONSTRUCTION.
- 4. REMOVE PANEL (2) SOON AFTER THE START OF CONSTRUCTION.
- 5. SEE SPECIAL PROVISION FOR "TEMPORARY INFORMATION SIGNING" FOR ADDITIONAL INFORMATION.
- 6. ONE SIGN ASSEMBLY EQUALS 25.70 SQ. FT. (2.3 SQ. M.)
- 7. SHALL BE PAID FOR AS TEMPORARY INFORMATION SIGNING.

ALL DIMENSIONS ARE IN INCHES (MILLIMETERS) UNLESS OTHERWISE SHOWN.

Ī	FILE NAME =	USER NAME = DEFEXV	DESIGNED -	REVISED - R. MIRS 09-15-9			ARTERIAL ROAD		F.A.P.	SECTION		TAL SHEET
	pw:\\IL084EBIDINTEG.ıllınoıs.gov:PWIDOT\Do	cuments\IDOT Offices\District 1\Projects\D104		REVISED - R. MIRS 12-11-9					866	208-108-DM	LAKE 14	14
		PLOT SCALE = 100.0000 '/ in.	CHECKED -	REVISED -T. RAMMACHER 02-0	2-99 DEPARTMENT OF TRANSPORTATION	INFORMATION SIGN			7	TC-22	CONTRACT NO.	О. 62H39
		PLOT DATE = 12/20/2018	DATE -	REVISED - C. JUCIUS 01-31	07	SCALE: NONE	SHEET NO. 1 OF 1 SHEETS STA.	TO STA.	FED. ROAD D	DIST. NO. 1   ILLINOIS FED. AID		