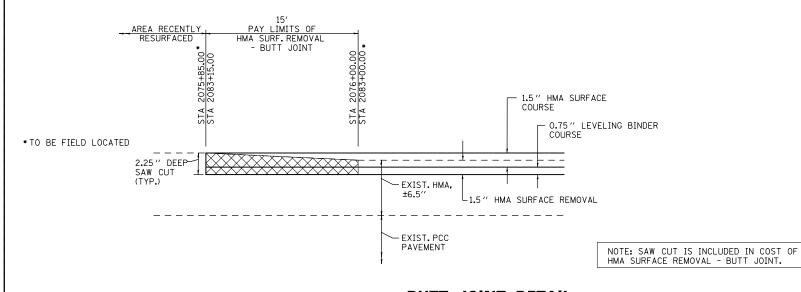


STEEL PLATE BEAM GUARDRAIL, SHORT RADIUS

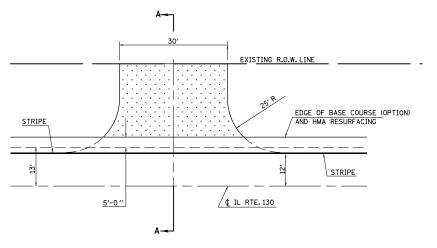


BUTT JOINT DETAIL

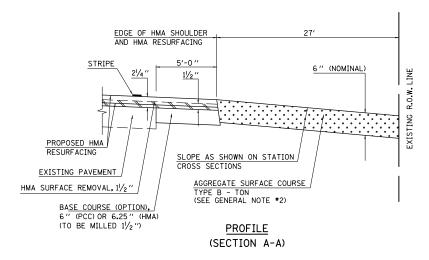
F.A.P. 808 (IL RTE 130) STA. 2075+85.00 TO STA. 2076+00.00 STA. 2083+00.00 TO STA. 2083+15.00

TYPICAL DETAIL OF RURAL FIELD ENTRANCES

(ADJACENT TO IL RTE. 130) STA. 2077+34



<u>PLAN</u>



GENERAL NOTES

- 1) THE EXISTING SURFACE SHALL BE PREPARED IN ACCORDANCE WITH SECTION 402 OF THE STANDARD SPECIFICATIONS.
- 2) EARTH EXCAVATION REQUIRED FOR THE CONSTRUCTION OF THE AGGREGATE SURFACE COURSE SHALL BE INCLUDED IN THE COST OF AGGREGATE SURFACE COURSE, TYPE B.
- 3) THE ENTRANCE SHOULDER WIDTH SHALL BE 2 FT.
 THE ENTRANCE SHOULDER SLOPE SHALL BE 4%.
 THE ENTRANCE SIDESLOPES SHALL BE 1:4 (FT).
- 4) EXISTING FIELD ENTRANCES OF AGGREGATE OR EARTH WITH NO HMA APRON SHALL NOT RECEIVE A NEW HMA APRON WITHOUT PROPER APPROVAL THROUGH THE BUREAU OF OPERATIONS "POLICY ON PERMITS FOR ACCESS DRIVEWAYS TO STATE HIGHWAYS".
- 5) TO ASSURE APPROPRIATE ACCESS POLICIES ARE FOLLOWED, ALL NEW ACCESS SHALL BE APPLIED FOR THROUGH THE BUREAU OF OPERATIONS PERMIT APPLICATION PROCESS. PLAN PREPARATION MEMORANDUMS 40-09 AND 40-11 ALONG WITH DISTRICT CONSTRUCTION MEMORANDUM 03/14 DISCUSS THIS PROCEDURE.

FILE NAME =	USER NAME = keysrb	DESIGNED	-	JJC	REVISED	-	
c:\pw_work\pwidot\keysrb\d0101443\D57058	2-sht-DETAILS.dgn	DRAWN	-	TWC	REVISED	-	
	PLOT SCALE = 20.0000 '/ in.	CHECKED	-	MAR	REVISED	-	
	PLOT DATE = 6/2/2011	DATE	_	5-13-11	REVISED	_	

STATE OF ILLINOIS
DEPARTMENT OF TRANSPORTATION

			RTE.	SECTI
BUTT JOINT,	808	94BF		
ALE NONE	SHEET NO 1 OF 1 SHEETS	STA TO STA	EED 00	AD DICT NO 5