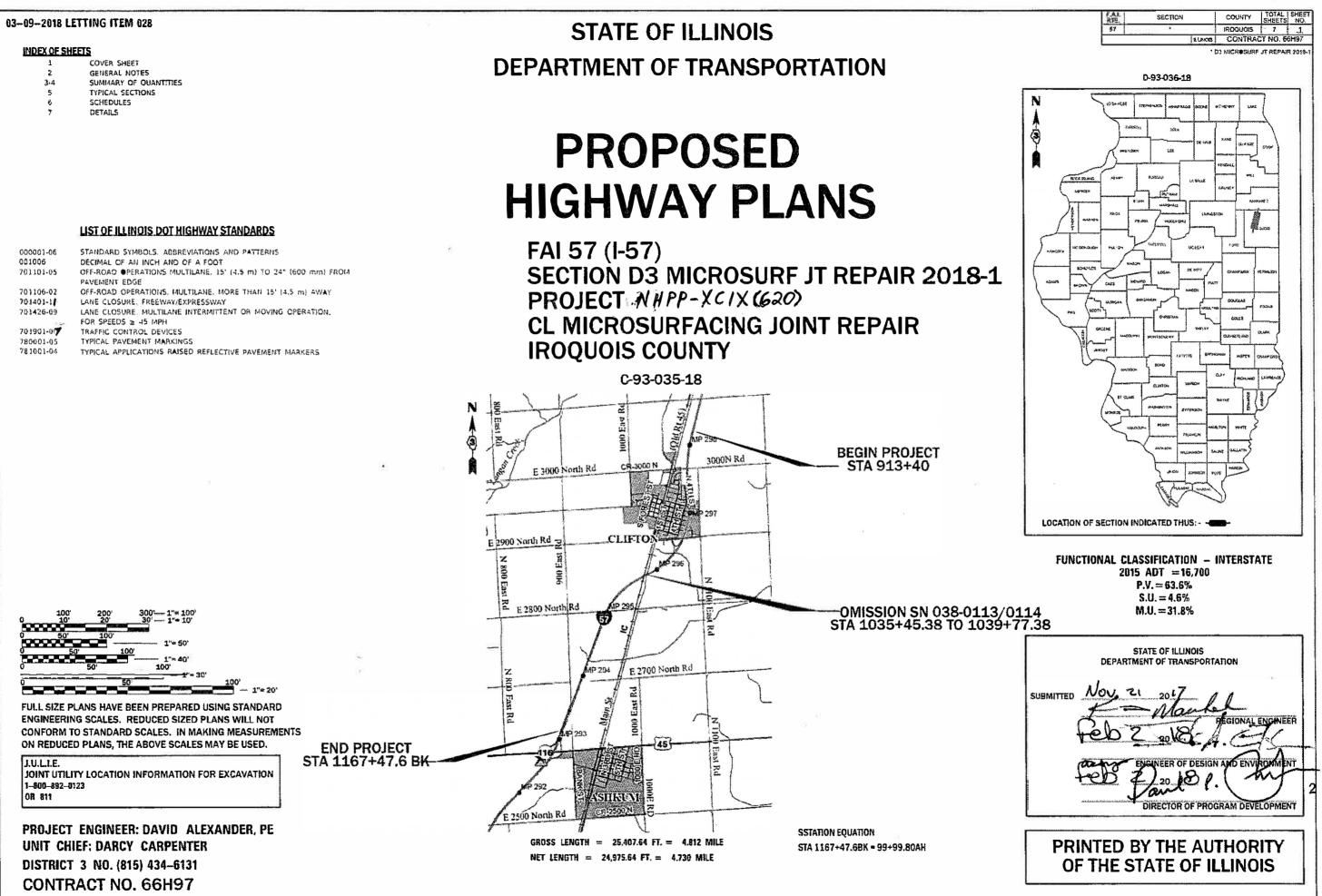
- TYPICAL SECTIONS 5

000001-06	STANDARD SYMBOLS. ABBREVIATIONS AND PATTERNS
001006	DECIMAL OF AN INCH AND OF A FOOT
701101-05	OFF-ROAD OPERATIONS MULTILANE, 15' (4.5 m) TO 24" (600 mm) FROM
	PAVEMENT EDGE
701106-02	OFF-ROAD OPERATIONS, MULTILANE, MORE THAN 15' (4.5 m) AWAY
701401-1	LANE CLOSURE, FREEWAY/EXPRESSWAY
701426-09	LANE CLOSURE, MULTILANE INTERMITTENT OR MOVING OPERATION.
1.54	FOR SPEEDS > 45 MPH
701901-07	TRAFFIC CONTROL DEVICES
780001-05	TYPICAL PAVEMENT MARKINGS
721001-04	TYPICAL APPLICATIONS RAISED REFLECTIVE PAVEMENT MARKERS

PROPOSED



0

Ô

0

REV

GENERAL NOTES

THE ENGINEER WILL BE THE SOLE JUDGE CONCERNING CURING TIME FOR THE MICRO-SURFACING AND WHEN THE ROADWAY WILL BE OPENED TO TRAFFIC.

ANY REFERENCE TO A STANDARD IN THESE PLANS SHALL BE INTERPRETED TO MEAN THE EDITION AS INDICATED BY THE SUBNUMBER SHOWN IN THE LIST OF STANDARDS OR THE COPY INCLUDED IN THESE PLANS.

THE AGGREGATES FOR THE SURFACE LIFT OF MICRO-SURFACING SHALL MEET THE FRICTION AGGREGATE REQUIREMENTS FOR MIXTURE D IN ARTICLE 1004.03(a).

THE FOLLOWING RATES OF APPLICATION HAVE BEEN USED IN CALCULATING PLAN QUANTITIES.

MIX FOR CRACKS. JTS & FLOWYS	.0003	TONS / SO YD	
MICRO SURFACING, SINGLE PASS	20	LBS / SO YD	

ONLY THE PASSING LANE IS TO BE CLOSED FOR THE CENTERLINE WORK.

THE TEMPORARY PAVEMENT MARKING SHALL BE PLACED 3' OFF THE CENTERLINE IN DRIVING LANE PRIOR TO REMOVING EXISTING LINE.

THE CONTRACTOR SHALL CONTACT JULIE AT LEAST 48 HOURS PRIOR TO EXCAVATION TO DETERMINE WHICH UTILITIES ARE IN THE AREA.

DEP

รับ

R 2018-1 1 SHEE 3 NO. 2
-
-

START & END DATES OF CONSTRUCTION: -

INSPECTORS:

REVISED . FRENAME + USER NAME · carporcord DESIGNED . REVISED . STATE OF ILLINOIS 1 Offices Decks 3:Projects/D368H37/CADOots/D358 perils 084ESIDB/TEG Rends gov P -----DEPARTMENT OF TRANSPORTATION CHECKED . REVISED . PLOT SCALE + 100.0000 DATE . Colord PLOT DATE = 11/23/2017 REVISED . _____

				ſ		I	
				-	CODE NO .		ITEM
					40400114	MICRO-SURFACING, SINGLE	PASS, TYPE II, MIXTURE D
					40600290	BITUMINOUS MATERIALS (T	ACK COAT)
					40600400	MIXTURE FOR CRACKS, JOI	NTS, AND FLANGEWAYS
					67100100	MOBILIZATION	
					70300240	TEMPORARY PAVEMENT MARK	ING - LINE 6"
				*	78008230	POLYUREA PAVEMENT MARKI	NG TYPE 1 - LINE 6"
	÷			¥	78100100	RAISED REFLECTIVE PAVEM	ENT MARKER
					78300200	RAISED REFLECTIVE PAVEM	ENT MARKER REMOVAL
cover.dan					4040002	FIBER-MODIFIED ASPHALT	CRACK SEALING
					X0326880	MESSAGE BOARD VEHICLE D	RIVER
ects/D366H97/CADDe					X0326907	PORTABLE, VEHICLE MOUNT	ED, CHANGEABLE MESSAGE SIGN
Offices/District 3/Proi					X0327980	PAVEMENT MARKING REMOVA	L - WATER BLASTING
0T/Documents/IDOT (X7010410	SPEED DISPLAY TRAILER	
vil 084 EntrivitTeG illinois dov: PWIDGTDocuments/IDOT_Offices/District_3/Projects/D366H97/cftc				_	X7010805	TRAFFIC CONTROL AND PRO	TECTION, STANDARD 701401 (SPECIAL)
ult w:M1 084E8EDINT			REVISED	, ky	¥ specia	LTY ITEM	
MODEL: Default Eft F NAME: pw//	USER NAME = carpenterdj PLOT SCALE = 100.0000 * / in. PLOT DATE = 11/21/2017	DESIGNED -	REVISED -	DEPAR	STATE OF	ILLINOIS TRANSPORTATION	SUMMARY OF QUANT

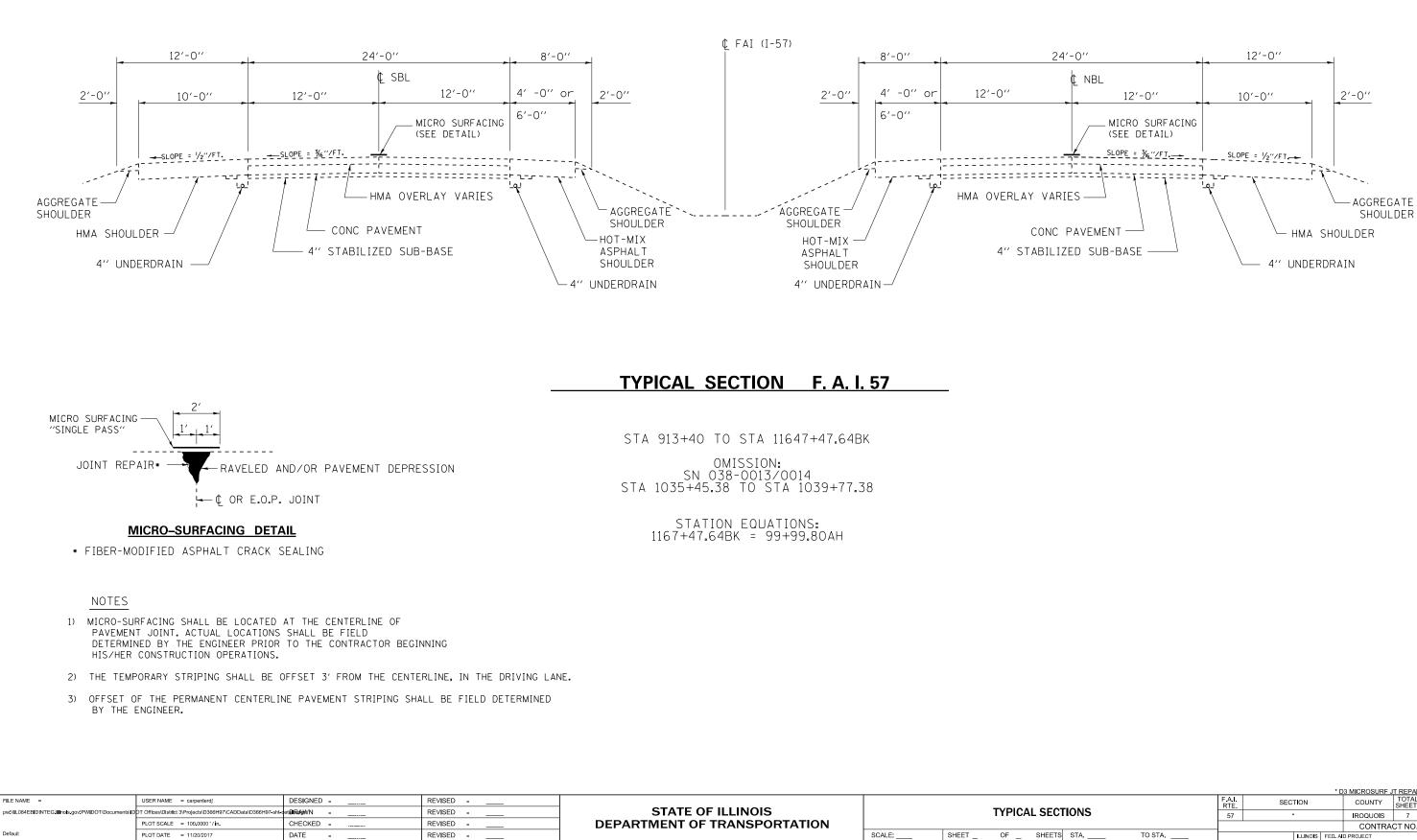
			CONSTR. CODE	
			90/10 FED/	
		r	-/	
		TOTAL	ROADWAY 0005	
	UNIT	QUANTITY	· · · · · · · · · · · · · · · · · · ·	
	SQ YD	11101	11101	
	POUND	4995	4995	
	TON	3.3	3.3.	
	L SUM	1	1	
	2 3011	-		
	FOOT	12704	12704	
	FOOT	12704	12704	
		<u>.</u>		
	EACH	1249	1249	
_	EACH	1249	1249	
	EACH	1249	1249	
	FOOT	49952	49952	
	HOUR	. 80	80	
		. 00		
_	CAL MO	1	1	
	SQ FT	12704	12704	
	CAL MO	1		
	CAL MO	1	1	
\L)	LSUM	1	1	
		· · · · ·	k	J * D3 MICROSURF JT REPAIR 2018-1
NTI	TIES		F.A.I. SECTIO	N COUNTY TOTAL SHEET SHEETS NO. IROQUOIS 7 3
STA.		10 STA		INDIS FED. AID PROJECT

CODE NO .	ITEM
X7015005	CHANGEABLE MESSAGE SIGN

USER NAME = carpenterdj	DESIGNED	REVISED -					F.A.I. RTE	SECTION	COUNTY TOTAL SHEET SHEETS NO.
	DRAWN	REVISED -	STATE OF ILLINOIS		SUMMARY OF QUANTITIES		57	*	IROQUOIS 7 4
PLOT SCALE = 100.0000 / in.	CHECKED	REVISED -	DEPARTMENT OF TRANSPORTATION						CONTRACT NO. 66H97
PLOT DATE = 11/20/2017	DATE	REVISED -		SCALE:	SHEET OF SHEETS STA	TO STA		ILLINOIS FED. A	ID PROJECT

		CONSTR.	CODE
[A \/
	TOTAL	ROADW 000	
UNIT	QUANTITY	RURA	-
 CAL DAY	50	50	

* D3 MICROSURF JT REPAIR 2018-1



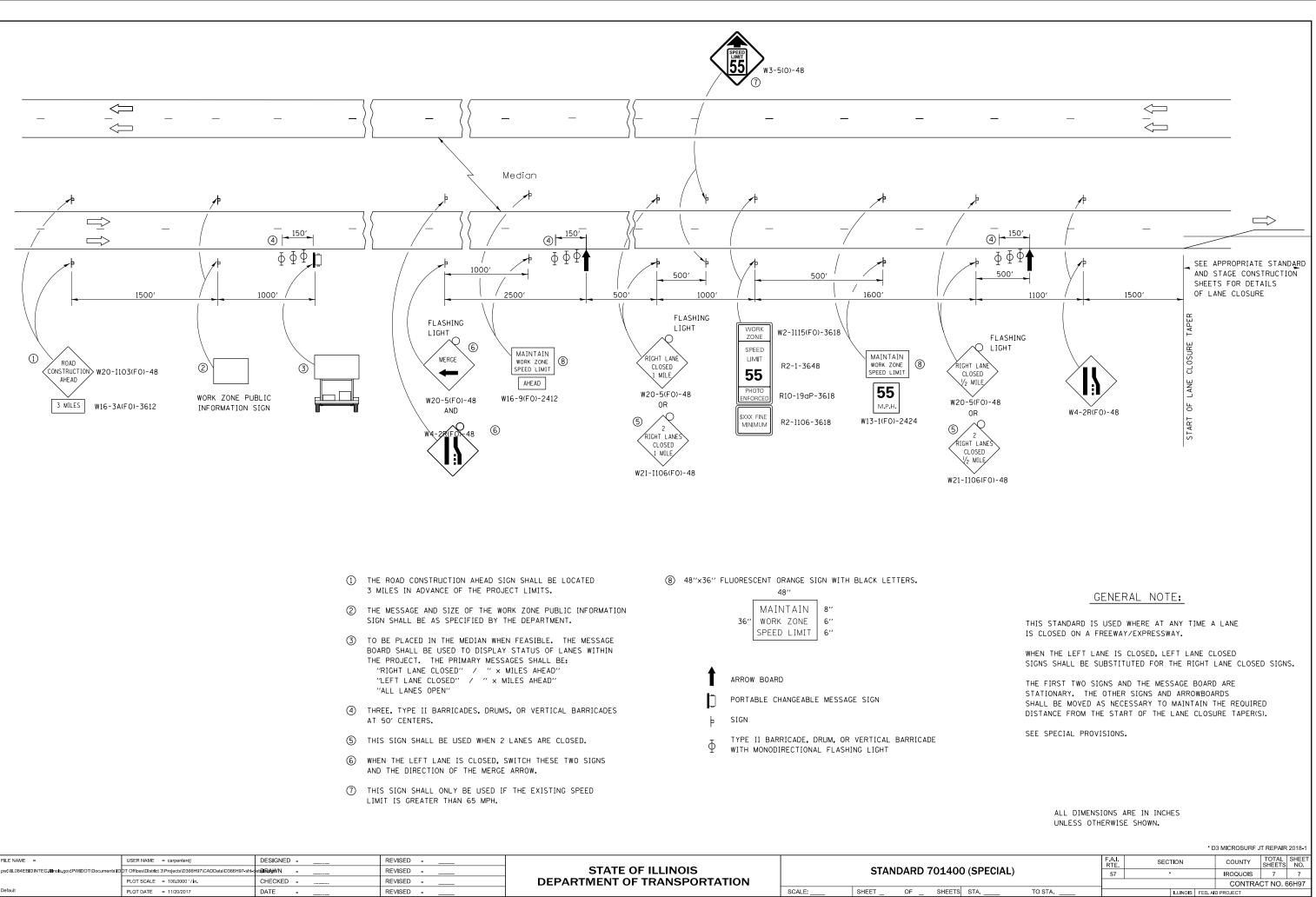
RTE SECTION COUNTY S	TOTAL SHEETS	SHEET
	OHEETO	NO.
CTIONS 57 * IROQUOIS	7	5
CONTRACT	CT NO. 6	6H97
ETS STA TO STA ILLINOIS FED. AID PROJECT		

				I-57	MAINLINE SCH	HEDULE (CENTERI	INE ONLY)				
LOCATION STA. TO STA.		LENGTH	TEMP PVMT MARKING LINE 6"	POLYUREA PAVT MARK - LINE 6"	PVMT MARKING REMOVAL	MIX FOR CRACKS, JOINTS, & FLANGEWAYS	FIBER MOD. ASPHALT CRACK SEALING	BITUMINOUS MATERIALS (TACK COAT)	MICRO- SURFACING SINGLE PASS TYPE II MIX D	RAISED REFLECTIVE PVMT MARKER	RAISED REFL PVMT MARKER REMOVAL
		FT	FT	FT	SQ FT	TON	FT	POUND	SQ YD	EACH	EACH
NB & SB 913+40 1035+45.38											
		24410.76	6103	6103	6103	1.6	24411	1221	5425	610	610
1035+45.38	1039+77.38	OMISSION SN 038-0013/0014	216	216	216						
1039+77.38	1167+47.64BK	25540.52	6385	6385	6385	1.7	25541	1277	5676	639	639
	ТОТ	- <u></u>	12704	12704	12704	3.3	49952	2498	11101	1249	1249
	101	AL	12704	12704	12704	3.3	49952	2498	11101	1249	1249

NOTE: RAISED REFLECTIVE PAVEMENT MARKERS WILL BE SPACED AT 2 PER 80 FEET IN ACCORDANCE WITH STANDARD 781001 MULTI LANE DIVIDED FOR DOUBLE LANE LINE MARKERS.

FILE NAME =	USER NAME = carpenterdj	DESIGNED	REVISED					F.A.I. RTE	SECTION	COUNTY TOTAL SHEET SHEETS NO.
pw:\/IL084EBIDINTEG.IIInols.gov:PWIDOT\Docume	nts\IDDT Offices\District 3\Projects\D366H97\CADData\D	66H97-sht-detaDRAAM/N	REVISED -	STATE OF ILLINOIS		SCHEDULES		57	•	IROQUOIS 7 6
	PLOT SCALE = 100.0000 '/in.	CHECKED	REVISED	DEPARTMENT OF TRANSPORTATION						CONTRACT NO. 66H97
Default	PLOT DATE = 11/21/2017	DATE	REVISED -		SCALE:	SHEET OF SHEETS STA	TO STA.		ILLINOIS FED.	AID PROJECT

* D3 MICROSURF JT REPAIR 2018-1



FILE NAME =	USER NAME = carpenterdj	DESIGNED	REVISED -					
pw:\\IL084EBIDINTEG.IIInols.gov:PWIDOT\Documents\ID	DT Offices\District 3\Projects\D366H97\CADData\D366H97-sht-	etaliRaywiN	REVISED -	STATE OF ILLINOIS		STAN	DARD 7	701400
	PLOT SCALE = 100.0000 '/ in.	CHECKED	REVISED -	DEPARTMENT OF TRANSPORTATION				
Default	PLOT DATE = 11/20/2017	DATE	REVISED -		SCALE:	SHEET _	OF _	SHEETS