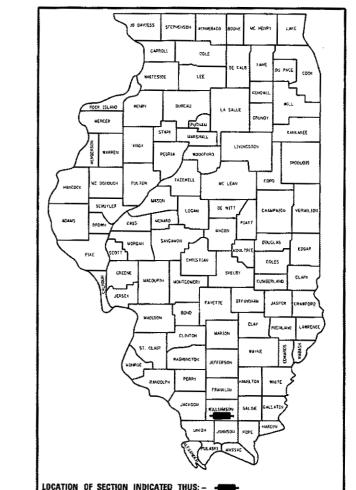
03-09-2018 LETTING ITEM 089

## STATE OF ILLINOIS DEPARTMENT OF TRANSPORTATION

.. DE PAVEMENT REPAIR 2018-1 WILLIAMSON .. FAS 2887 / FAU 9629 |LLINOIS | CONTRACT NO. 78580

D-99-031-17



# **PROPOSED** HIGHWAY PLANS

FAS ROUTE 2887 / FAU ROUTE 9629 (IL 37 / OLD IL 13) **SECTION D9 PAVEMENT REPAIR 2018–1** 

#### TRAFFIC DATA

IL 37 (N COURT ST - NORTH LEG)

FOR INDEX OF SHEETS, SEE SHEET NO. 3

FOR SUMMARY OF QUANTITIES, SEE SHEET NO. 5

11200 WITH 6.3% TRUCKS (2015 ADT) IL 37 (S COURT ST - SOUTH LEG) 10050 WITH 8.7% TRUCKS (2015 ADT)
OLD IL 13 (W MAIN ST - EAST LEG) 9400 WITH 6.9% TRUCKS (2016 ADT)
OLD IL 13 (W MAIN ST - WEST LEG) 11800 WITH 5.5% TRUCKS (2016 ADT)

**PAVEMENT REPAIR WILLIAMSON COUNTY** 

C-99-031-17

**TOWNSHIP WEST MARION** 

STATION EQUATION STA 37+31.2 BK. = STA 0+00 AH (IL 37)

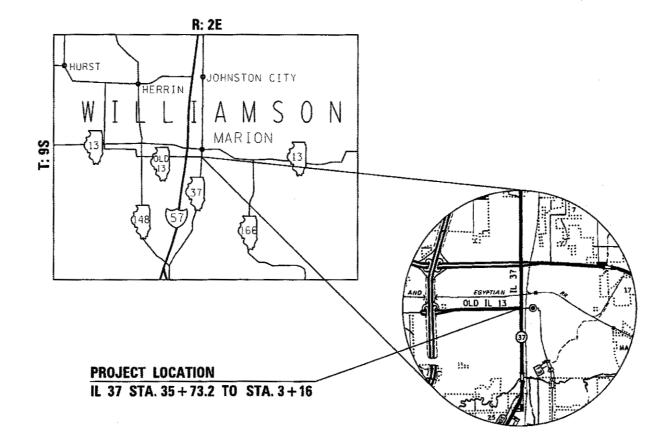
POSTED SPEED IL 37: 25 MPH

OLD IL 13: 30 MPH

J.U.L.I.E. JOINT UTILITY LOCATION INFORMATION FOR EXCAVATION 1-800-892-0123 OR 811

PROJECT ENGINEER: SUSAN POE PROJECT DESIGNER: JARED HARP

CONTRACT NO. 78580



GROSS LENGTH = 474.0 FT. = 0.09 MILES NET LENGTH = 474.0 FT. = 0.09 MILES

STATE OF ILLINOIS DEPARTMENT OF TRANSPORTATION

acting ENGINEER OF DESIGN AND ENVIRONMENT

DIRECTOR OF PROGRAM DEVELOPMENT

PRINTED BY THE AUTHORITY OF THE STATE OF ILLINOIS

O

0

0

0

Prepared By: DISTRICT STUDIES & PLANS ENGINEER

Examined By:

DISTRICT LAND ADQUISITION ENGINEER

Examined By:

DISTRICT PROGRAM DEVELOPMENT ENGINEER

Examined By:

Examined By:

DISTRICT PROJECT IMPLEMENTATION ENGINEER

Examined By:

DISTRICT CONSTRUCTION ENGINEER

Examined By:

DISTRICT MATERIALS ENGINEER

FILE NAME =	USER NAME = harpja	DESIGNED ~	REVISED -		SIGNATURE SHEET						F.A.	SECTION	COUNTY	TOTAL SHEET
pw:\\IL084EBIDINTEG.:llinois.gov:PWIDOT\Do	cuments\IDOT Offices\District 9\Projects\785	ORANN ta\CABsheets\D978580_sht.dgn	REVISED -	STATE OF ILLINOIS							D9 PAVEMENT REPAIR 2018-1			SHEETS NO.
	PLOT SCALE = 100.0000 ' / 10.	CHECKED -	REVISED -	DEPARTMENT OF TRANSPORTATION										T NO. 78580
Default	PLOT DATE = 5/5/2017	DATE -	REVISED -		SCALE:	SHEET	OF SHEETS STA.		STA.	TO STA.	1	ILLINOIS FED. AI		1 140. 16360

#### INDEX OF SHEETS

SHEET NO. DESCRIPTION

1 COVER SHEET

2 SIGNATURE SHEET

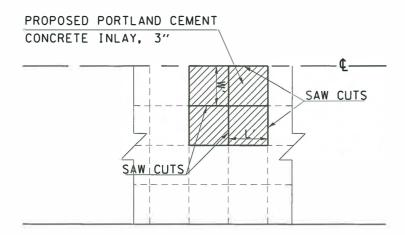
3 INDEX OF SHEETS, GENERAL NOTES,
SAW CUT DETAIL, AND LIST OF STANDARDS

4 SUMMARY OF QUANTITIES

5-6 TYPICAL SECTIONS IL 37

7-8 TRAFFIC SIGNAL CABLE DIAGRAM
OLD IL 13 AND IL 37

### SAW CUT DETAIL



SAW CUTS SHALL BE MADE AT ALL EXISTING JOINTS FOR PAVEMENT REMOVAL (SPECIAL) AND FOR PORTLAND CEMENT CONCRETE INLAY, 3"

#### GENERAL NOTES

ANY PAVEMENT MARKING THAT IS REMOVED OR DAMAGED DUE TO WHITETOPPING REPAIR OPERATIONS WILL NOT BE REPLACED AS PART OF THIS CONTRACT.

QUANTITIES SHOWN IN THE PLANS FOR PATCHING ARE ESTIMATES. THE ACTUAL AMOUNT OF PATCHING REQUIRED WILL BE DETERMINED BY THE ENGINEER.

THE CONTRACTOR SHALL NOTIFY THE ENGINEER OF TRAFFIC OPERATIONS 72 HOURS PRIOR TO THE SHUT-DOWN OR CUTTING OF EXISTING DETECTOR LOOPS.

THERE ARE NO AVAILABLE WASTE SITES ON THE EXISTING RIGHT OF WAY WITHIN THE PROJECT LIMITS. DISPOSAL WILL BE THE RESPONSIBILITY OF THE CONTRACTOR AND WASTE MUST BE DISPOSED OF IN ACCORDANCE WITH ARTICLE 202,03 OF THE STANDARD SPECIFICATIONS.

COMMITMENTS: NONE

### LIST OF STANDARDS

000001-06 STANDARD SYMBOLS, ABBREVIATIONS, AND PATTERNS
001006 DECIMAL OF AN INCH AND OF A FOOT
701701-10 URBAN LANE CLOSURE MULTILANE INTERSECTION
701801-06 SIDEWALK, CORNER, OR CROSSWALK CLOSURE
701901-07 TRAFFIC CONTROL DEVICES
857001-01 STANDARD PHASE DESIGNATION DIAGRAMS AND PHASE SEQUENCES

FILE NAME =	USER NAME = harpja	DESIGNED -	REVISED -
pw:\\IL084EBIDINTEG.:111no:s.gov:PWI00T\0o	tuments 1007 Offices Oistrict 9 Projects 785	ORANN to CABsheets \ 0978580_sht.dgn	REVISED -
l'	PLOT SCALE = 100.0000 / in.	CHECKED -	REVISED -
Default	PLOT DATE = 5/5/2017	DATE -	REVISED -

### SUMMARY OF QUANTITIES

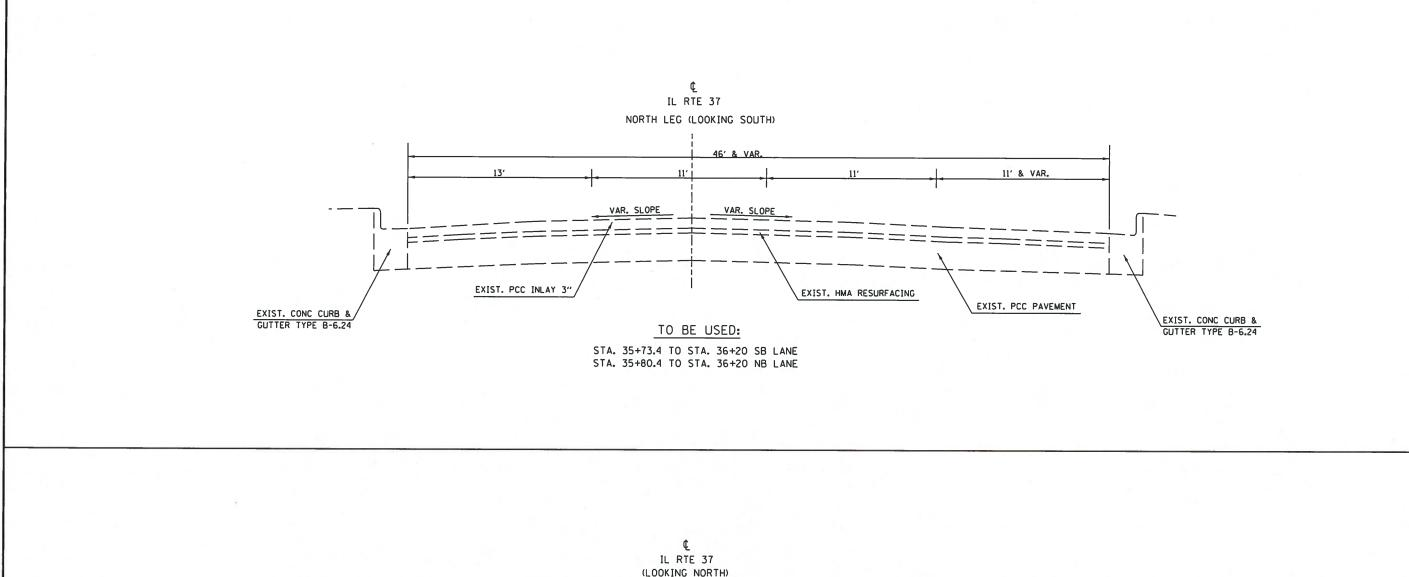
	SUMMARY OF QUANTITIES	ROUTE:	IL 37 / OLD IL 13 (FAS 2887 / FAU 9629)	
			FUNDING:	100% State
			LOCATION:	URBAN
CODE		UNIT	TOTAL	ROADWAY
NUMBER	ITEM DESCRIPTION	UNI	QUANTITY	0005
		,		
44213200	SAW CUTS.	FOOT	3,570	3,570
		-		
67100100	MOBILIZATION	LSUM	1	1
70102635	TRAFFIC CONTROL AND PROTECTION, STANDARD 701701	LSUM	1	1
70102640	TRAFFIC CONTROL AND PROTECTION, STANDARD 701801	LSUM	1	1
78300200	RAISED REFLECTIVE PAVEMENT MARKER REMOVAL	EACH	3	3
X0325476	RADAR VEHICLE DETECTION SYSTEM	EACH	1	1
P.W				
X4200830	PORTLAND CEMENT CONCRETE INLAY. 3"	SO YD	211	211
X4404400	PAVEMENT REMOVAL (SPECIAL)	SO YO	211	211
X7015005	CHANGEABLE MESSAGE SIGN	CAL DA	160	160

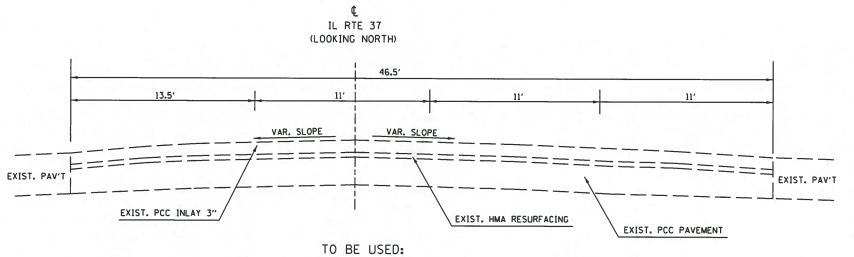
Williamson

COUNTY:

\* SPECIALTY ITEM

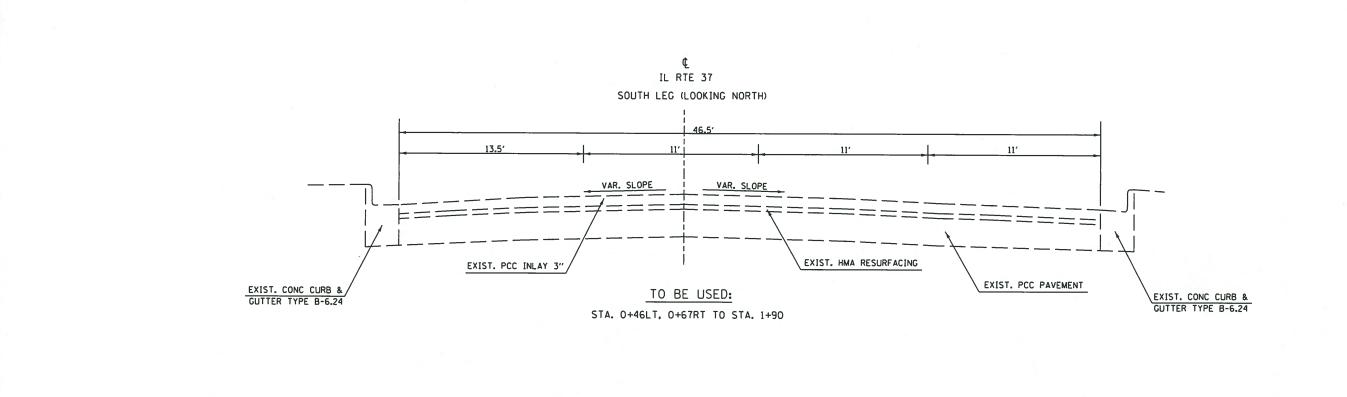
REVISED -DESIGNED -FILE NAME = USER NAME = harpja SUMAMRY OF QUANTITIES STATE OF ILLINOIS ments\1007 Offices\District 9\Projects\78580RAWNta\CA0sheets\0978580.sht.dgn REVISED DEPARTMENT OF TRANSPORTATION REVISED CHECKED -SCALE: SHEET OF SHEETS STA. TO 51A. REVISED PLOT DATE : 5/5/2017

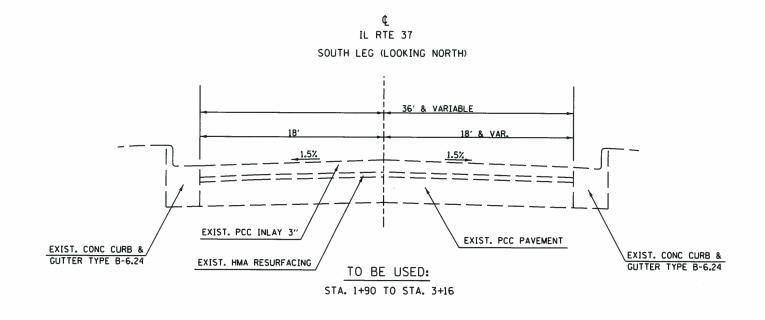




STA. 36+20 TO STA. 37+31.20	
POT. STA. 37+31.20 BK = POT. STA. 0+00	AΗ
STA. 0+00 TO STA. 0+46LT, 0+67RT	

PLOT SCALE = 40.0000 1/ in. CHECKED - REVISED - DEPARTMENT OF TRANSPORTATION IL 37	SECTION COUNTY TOTAL S		CAL CECTIONS	TVDI				REVISED -	DESIGNED -	USER NAME = harpja	FILE NAME =
PLOT SCALE = 40,0000 '7 in. CHECKED - REVISED - DEPARTMENT OF TRANSPORTATION IL 37	JALE 1 J		CAL SECTIONS	HTPI			STATE OF ILLINOIS	REVISED -	DRAWNta\CABsheets\D978580_sht.dgn	cuments\IOOT Offices\District 9\Projects\78	pw:\\IL084EBIDINTEG.:ll:no:s.gov:PWIDOT\Do
	D9 PAVEMENT REPAIR 2018-1 WILLIAMSON 8 S 2887 / FAU 9629 CONTRACT NO. 78	-	IL 37				DEPARTMENT OF TRANSPORTATION	REVISED -		PLOT SCALE = 40.0000 '/ in.	
PLOT DATE = 5/8/2817 DATE - REVISED - SCALE: SHEET OF SHEETS STA. TO STA.	ILLINDIS FED. AID PROJECT	TO STA.	SHEETS STA.	OF	SHEET	SCALE:		REVISED -	DATE -	PLOT DATE = 5/5/2017	Default





FILE NAME =	USER NAME = harpja	DESIGNED -	REVISED -			·	TVD	OAL OFOT	IONO		F.A	SECTION	COUNTY	TOTAL SHEET
pw://lL084EBIDINTEG.:llinois.gov:PWIDOT/Do	uments\IDOT Offices\District 9\Projects\785	ORANN to \CABsheets\D978580_sht.dgn	REVISED -	STATE OF ILLINOIS	TYPICAL SECTIONS									SHEETS NO.
	PLDT SCALE = 40.00000 '/ in.	CHECKED -	REVISED -	DEPARTMENT OF TRANSPORTATION	IL 37						D9 PAVEMENT REPAIR 2018-1		WILLIAMSON 8 6 CONTRACT NO. 78580	
Default	PLOT DATE = 5/5/2017	DATE -	REVISED -		SCALE: SHEET OF SHEETS STA. TO STA.					TO STA.	<b>├</b>	AS 2887 / FAU 9629	AID PROJECT	1 NO. 18580
					-		TANK DESIGNATION OF THE PERSON NAMED IN COLUMN TWO IS NOT THE PERSON NAMED IN COLUMN TWO IS NAMED IN COLUM		tra-	113-11		[1661.1010]. 201	-10	

