STATE OF ILLINOIS

DEPARTMENT OF TRANSPORTATION

DIVISION OF HIGHWAYS

PLANS FOR PROPOSED SURFACE TRANSPORTATION PROGRAM

SECTION 15-00081-04-BR LOGAN COUNTY C.H. 22 (FAS 564) WG04 (419) C-96-210-17

INDEX OF SHEETS

-				
SHEET NO.	<u>TITLE</u>		R. 4 W.	R. 3 W., 3RD P.M.
1.	COVER SHEET		, 2 1	
2.	SUMMARY OF QUANTITIES, GENERAL NOTES & TYPICAL SECTIONS	IMPROVEMENT ENDS STA. 11+00.00	10 11 12	
3.	PLAN AND PROFILE SHEET			16
4–6.	CULVERT PLANS		1 D AN N 13	15 17
7–8.	STATION CROSS SECTIONS	STA. 9+98 - REINFORCED CONCRETE BOX CULVERT, 18' SPAN X 7' RISE 53'-1\/2'' LONG, 36' ROADWAY, 30° SKEW RIGHT FORWARD EXISTING SN 054-3038 PROPOSED SN 054-3923	22 23	19 20 21 N PAP 717 S
	<u>STANDARDS</u>		26 25	30 29 28
280001-07	TEMPORARY EROSION CONTROL SYSTEMS	THE POLICE TO THE PROPERTY OF THE POLICE TO		
515001-03 701901-07	NAME PLATE FOR BRIDGES TRAFFIC CONTROL DEVICES	IMPROVEMENT BEGINS STA. 8+70	34 35 36	33
BLR 21-9	TYPICAL APPLICATION OF TRAFFIC CONTROL FOR CONSTRUCTION ON RURAL LOCAL HIGH			31 32

LOCATION PLAN



SCALES

PIAN	50'	10
PROFILE HORIZ	50*	10
0'	5'	1:
PROFILE VERT.	5'	10
CROSS SECTIONS		


FEHR GRAHAM

ILLINOIS

IOWA

WISCONSIN

ILLINOIS PROFESSIONAL DESIGN FIRM NUMBER: 184003525





CLASSIFICATION: MAJOR COLLECTOR DESIGN VOLUME: 0 TO 400 ADT CURRENT ADT: 375 (2017) DESIGN SPEED: 40 M.P.H.

TOLL FREE JOINT UTILITY LOCATING INFORMATION FOR EXCAVATORS (J.U.L.I.E.) TELEPHONE NUMBER 1-800-892-0123

JULINOIS PROFESSIONAL NO. 43408

EXPIRES 11-30-17

SUMMARY OF QUANTITIES

	CODE NO.	ITEM	TINU	TOTAL QUANTITY
	20400800	FURNISHED EXCAVATION	CU YD	49
	20700220	POROUS GRANULAR EMBANKMENT	CU YD	156
	28000250	TEMPORARY EROSION CONTROL SEEDING	POUND	11
	28000400	PERIMETER EROSION BARRIER	FOOT	493
	28100207	STONE RIPRAP, CLASS A4	TON	78
*	28100201	STUNE RIFRAF, CLASS A4	1011	10
	28200200	FILTER FABRIC	SQ YD	71
	20200200	CIL, LIVI ADVIO		
	40200100	AGGREGATE SURFACE COURSE, TYPE A	TON	242

	44000100	PAVEMENT REMOVAL	SQ YD	448
	50100100	REMOVAL OF EXISTING STRUCTURES	EACH	1
	50800105	REINFORCEMENT BARS	POUND	29330
	51500100		+	1
	51500100	NAME PLATES	EACH	
	54003000	CONCRETE BOX CULVERTS	CU YD	160.1
	34003000	CONCRETE BOX COLVERTS	100 10	180.1
	67100100	MOBILIZATION	L SUM	1
	0.100.00			
	70101830	TRAFFIC CONTROL AND PROTECTION, STANDARD BLR 21	L SUM	1
•	X0322128	MEMBRANE WATERPROOFING FOR BURIED STRUCTURES	SQ YD	142
*	Z0054517	ROCK FILL - FOUNDATION	TON	39
* [XX004633	FIELD TILE ADJUSTMENT	EACH	1

*SEE SPECIAL PROVISIONS

CONSTRUCTION CODE: 0010

GENERAL NOTES

WHERE SECTION OR SUBSECTION MONUMENTS ARE ENCOUNTERED. THE ENGINEER SHALL BE NOTIFIED BEFORE SUCH MONUMENTS ARE REMOVED. THE CONTRACTOR SHALL PROTECT AND CAREFULLY PRESERVE ALL PROPERTY MARKS AND MONUMENTS UNTIL THE OWNER AND AUTHORIZED SURVEYOR OR AGENT HAS WITNESSED OR OTHERWISE REFERENCED THEIR LOCATION.

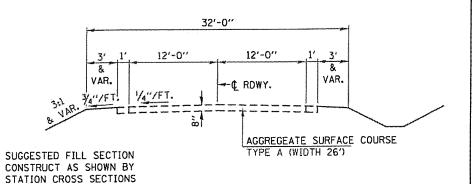
THE AREA TO BE SEEDED SHALL CONSIST OF ALL DISTURBED EARTH SURFACES WITHIN THE RIGHT OF WAY, AS DIRECTED BY THE ENGINEER.

AREA OF FINAL SEEDING = 0.1 ACRE
(FINAL SEEDING BY OTHERS, FOR INFORMATION ONLY)

BITUMINOUS SURFACE TREATMENT BY OTHERS.

EROSION CONTROL BILL OF MATERIAL

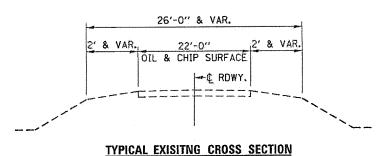
	ITEM				
TEMPORARY E	ROSION CONTR	OL SEEDING	POUND	11	
PERIMETER ER	OSION BARRIE	R	FOOT	493	

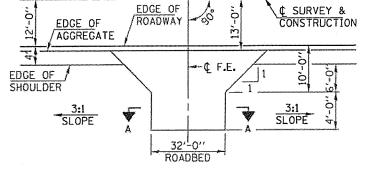


TYPICAL PROPOSED CROSS SECTION

STA. 9+20.00 TO STA. 10+50.00

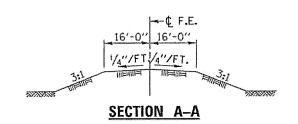
TRANSITION FROM EXISTING ROADWAY TO PROPOSED ROADWAY TO BE CONSTRUCTED FROM STA. 8+70 TO STA. 9+20 AND FROM STA. 10+50 TO STA. 11+00





FIELD ENTRANCE DETAIL

F.E. RT. STA. 9+00



SCALE:

APPLICATION RATES USED IN QUANTITY CALCULATIONS

STONE RIPRAP AGGREGATE SURFACE COURSE 1.65 TON/CUYD 2.05 TON/CU YD

FEHR GRAHAM

ENGINEERING & ENVIRONMENTAL

ELINGS DESCRI FRIM NO. 884-003525

FILE NAME =	USER NAME & cconnor	DESIGNED ~	GJC	REVISED -	_
Kt\16\16-467\v8-na\soq.dgn		DRAWN *	CFC	REVISED ~]
Default	PLOT SCALE = 2.0000000 '/ in.	CHECKED -	MRL	REVISED -	1
FEHR GRAHAM PROJECT NUMBER: 16-467	PLOT DATE = 9/13/2017	DATE -	7-6-2017	REVISED -	l

STATE OF ILLINOIS
DEPARTMENT OF TRANSPORTATION

SUMMARY OF QUANTITIES, GENERAL NOTES
AND TYPICAL CROSS SECTIONS

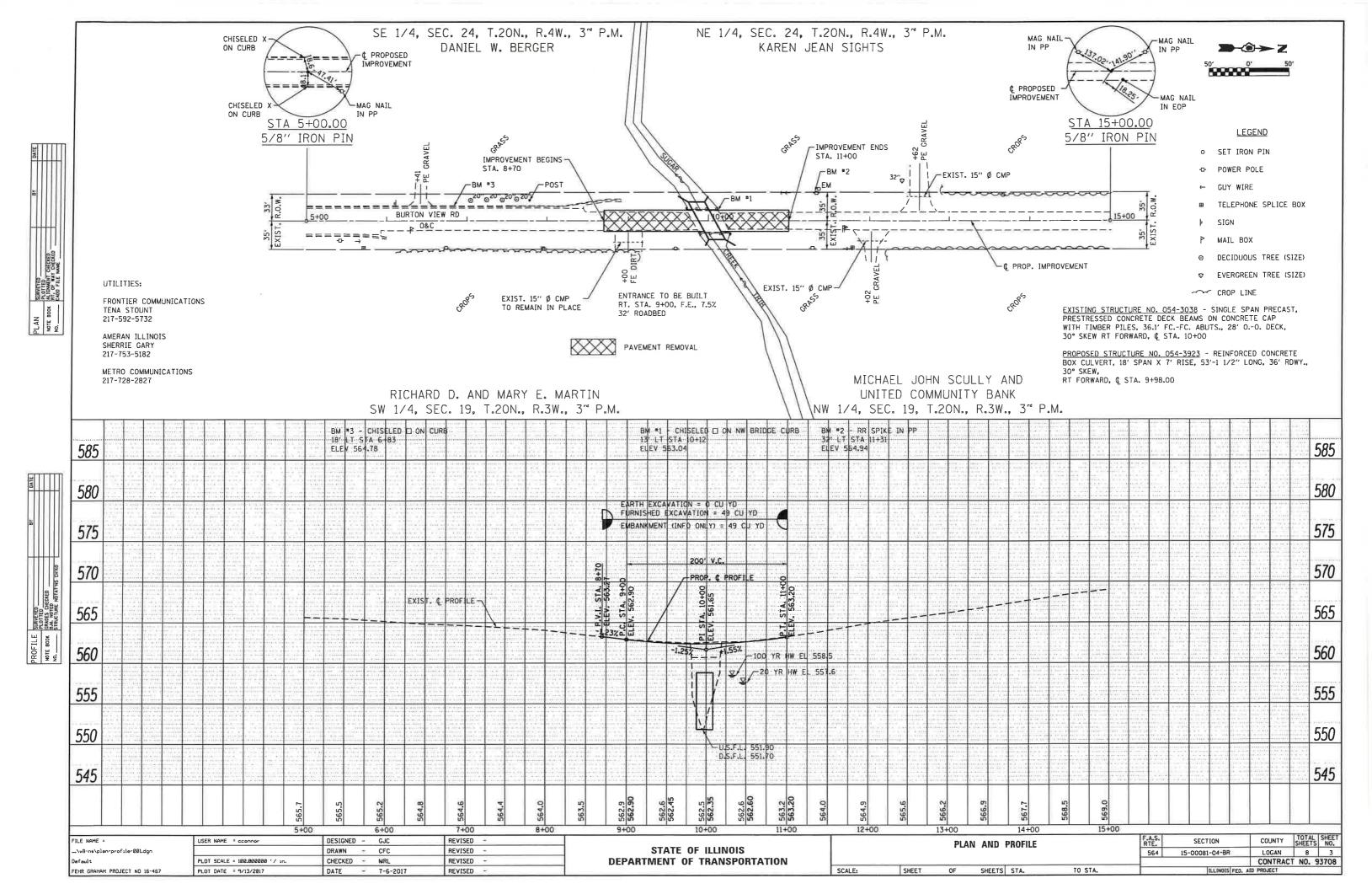
| SHEET OF SHEETS STA. TO STA.

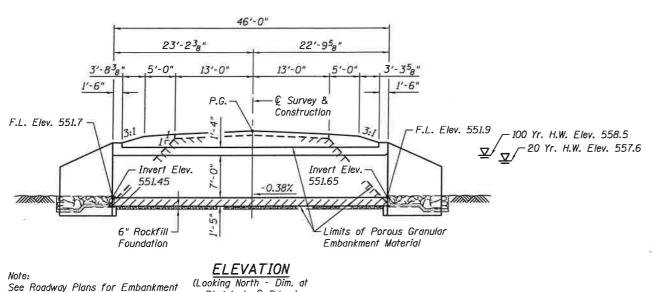
F.A.S. RTE.	SECTION	COUNTY	TOTAL SHEETS	SHEET NO.
564	15-000BL-04-BR	LOGAN	8	2
		CONTRAC	T NO. 9	3708
	ILLINOIS FED. A	ID PROJECT		

ILLINOIS

IOWA

WISCONSIN





22'-95g'

5'-0"

Shide

13'-0"

€ Survey &

Construction

Culvei

10'-0"

Typ.

Rt. L's to @ Rdwy.)

46'-0"

26'-0" Agg. Surface

23'-238"

Shidr

Culvert

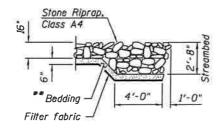
Sta. 9+98.00 P.G. El. 562.35

13'-0"

Station Increas

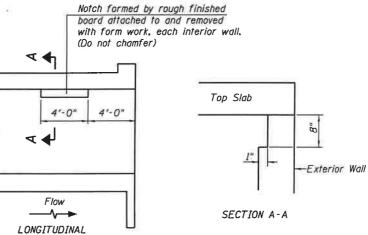
and Pavement Details

N



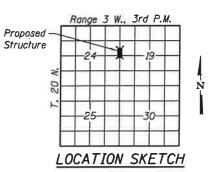
SECTION A-A

**Excavation and aggregate bedding will not be paid for as separate items and shall be considered as included in Stone Riprap.



PHOEBE NESTING SITE DETAIL

(Downstream End Only)



TRIBUTARY TO SUGAR CREEK BUILT 20__ BY LOGAN COUNTY SEC 15-00081-04-BR STR. NO. 054-3923 LOADING HL-93

> NAME PLATE See Std. 515001

GENERAL NOTES

Layout of slope protection system may be varied in the field to suit ground conditions as directed by the Engineer,

A precast concrete culvert alternate will not be allowed.

All construction joints shall be bonded.

Exposed portions of wingwalls and headwalls shall receive a rubbed finish in accordance with Article 503.15(b) of the Standard Specifications. Cost shall be included in the cost for Concrete Box Culverts.

DESIGN SPECIFICATIONS

2014 AASHTO LRFD Bridge Design Specifications, 7th Edition with 2016 Interims

LOADING HL-93

Allow 50#/sq. ft. for future wearing surface.

DESIGN STRESSES FIELD UNITS

f'c = 3,500 psi (Concrete) fy = 60,000 psi (Reinforcement)

TOTAL BILL OF MATERIAL

ITEM	UNIT	TOTAL
Stone Riprap, Class A4	Ton	78
Removal of Existing Structures	Each	1
Reinforcement Bars	Pound	29330
Name Plates	Each	1
Concrete Box Culverts	Cu. Yd.	160.1
Filter Fabric	Sq. Yd.	71
Membrane Waterproofing for Buried Structures	Sq. Yd.	142
Porous Granular Embankment	Cu. Yd.	156
Rock Fill - Foundation	Ton	39

"I certify that to the best of my knowledge, information and belief, this bridge design is structurally adequate for the design loading shown on the plans. The design is an economical one for the style of structure and complies with requirements of the specified 'AASHTO LRFD Bridge Design Specifications'".



GENERAL PLAN & ELEVATION C.H. 22 SECTION 15-00081-04-BR LOGAN COUNTY STATION 9+98.00

S.N. 054-3923

DESIGNED -ARK REVISED FEHR GRAHAM MCB REVISED CHECKED -PLOT SCALE = 16:0.0000000 ':' / in. DRAWN - CFC REVISED ILLINOIS DESIGN FIRM NO. 184-003525 PLOT DATE = 9/13/2017 CHECKED - ARK MCB REVISED

PLAN

STATE OF ILLINOIS

200' VC

1.37 Sq. Mi.

128 Sq. Ft.

106 Sq. Ft.

106 Sq. Ft.

424 C.F.S.

638 C.F.S.

0.0 Ft.

0.2 Ft.

PROFILE GRADE

SECTION **GENERAL PLAN & ELEVATION** LOGAN 8 4 CONTRACT NO. 93708 15-00081-04- BR S.N. 054-3923 SHEET NO. 1 OF 3 SHEETS

DEPARTMENT OF TRANSPORTATION

SECTION

Locate Name Plate at S.E. Corner of Headwall

WATERWAY INFORMATION

Drainage Area

Existing Opening (20 Yr.)...

Required Opening (20 Yr.).

Proposed Opening (20 Yr.)

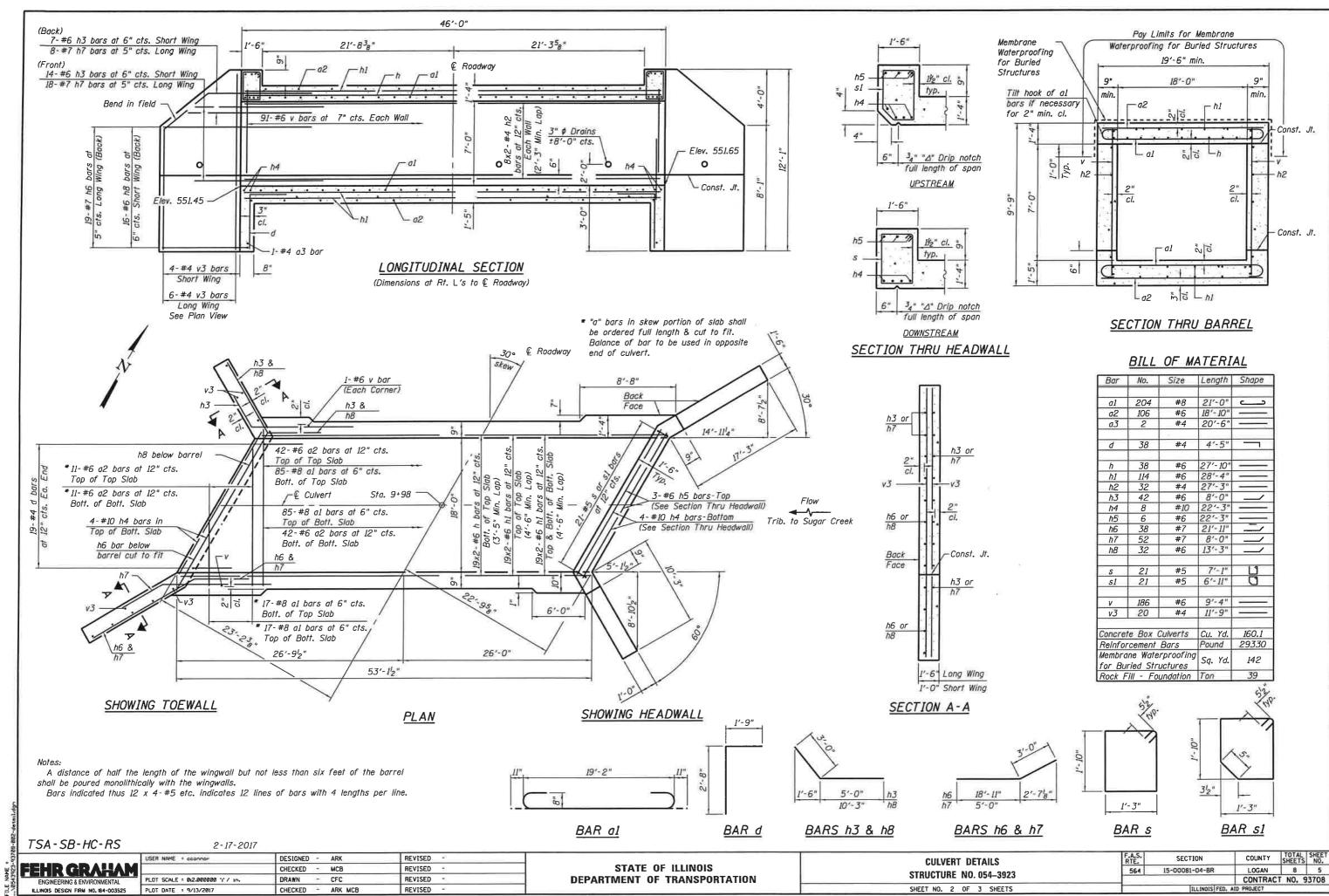
Design Discharge (20 Yr.).

Created Head (20 Yr.)

100 Year Discharge

100 Yr. Created Head

FEHR CRAHAM PROJECT NUMBER: 16-467



FEHR CRAHAM PROJECT NUMBER: 16-467

SHSEN	GINEERS, LLC
2900 N. Martin Luther King 3	T. Dr. Decatur. RL 62526
ROUTE C.H. 22	DESCRIPTION

SOIL BORING LOG

Page <u>1</u> of <u>1</u>
Project #: <u>715573</u>

2900 N. Martin Luther King Jr. Dr. Decatur. fl. 6252 ROUTE C.H. 22 DESCRIPTIO		יטוסו	GE BOE	NG - (CH 2	2 1.066	FD R		ate 0		
SECTION 15-00081-04-BR			¥3			VIEW, ILLINOIS					
COUNTY LOGAN							(Pr	op.)			
BORING NO. B-1						DLLOW STEM HAMMER T					
0+35	E - L	D E P T H	B L O W S	U C S Qu	M O I S T	Surface Water Elev. 551.9 (ft) E	D E P T H	B L O W S	U C S Qu	N C I S T
SOIL DESCRIPTION	(fL)	(ft.)	/6"	(tsf)	(%)	SOIL DESCRIPTION	(ft.)	(ft.)	/6"	(tsf)	(%
4° OIL & CHIP 4° CRUSHED ROCK			1		12.9			35	19 10 12	8.1	8.
SILTY CLAY A-6 Dark Brown, very moist, firm, medium			1		29.2		_		24 14 20		9.
plasticity, trace sand		5	3 3	1.4	23.6	-very stiff		40	20 22 10		
SILTY CLAY A-6	-		+	.8	23,8	very sun			12 16	7.6	7.
Brown-Mottled-Gray, very moist, soft, low plasticity, trace sand		10	WOH 1	.7	21.9				6 6 10	1,5	10
***************************************			2 WOH	1.1	20.2	SHALE Gray, moist, very dense, weathered	-	45	60-2		
CLAY LOAM A-6 Brown-Mottled-Gray, very moist, soft, low plasticity, with clay		15	2 2			Stay, moist, very defice, measured	-		60-5		14
(*)free water @ 12.0'			3 3	1.0	19.0	-dense	-	50	13	4.2	14.
Brown, very moist, firm, low plasticity, with sand, trace gravel stiff			2 3 5		17.2	END OF BORING @ 51.0 FT.	=		22		
-moist, very stiff	+	20	5 9 12	4.7	11.7			55			
	-		10 14 16	6.2	10.7						
CLAY LOAM A-6		25	13 19 20		10.5			00			
Gray, moist, hard, low plasticity, with sand, trace gravel	-		13 16 25	5.8	9.3			60	22		
-sand lens		30	16 24 32		10.2			05			
	_		18	5.0	8.8			65			

The Unconfined Compressive Strength (UCS) Failure Mode is indicated by (B-Bulge, S-Shear, P-Penetrometer). The Standard Penetration Test (SPT) N Value is per (AASHTO T206)

BBS 137 (9/05)

Note: Boring B-1 Sta. 0+35 = Project Sta. ±10+33

FEHR GRAUA	M
ENGINEERING & ENVIRONMENTAL	PL
ILLINOIS DESIGN FIRM NO. 184-00352	5 PL
FFHR CRAHAM PROJECT NEMBER: 16-4	67

ISER NAME # cconnor	DESIGNED - ARK	REVISED -	
	CHECKED - MCB	REVISED =	
PLOT SCALE = 0:2.000000 ':" / in.	DRAWN - CFC	REVISED -	
PLOT DATE = 9/13/2017	CHECKED - ARK MCB	REVISED -	

