## 03-10-2023 LETTING ITEM 160

# INDEX OF SHEETS

- COVER SHEET AND STANDARDS GENERAL NOTES, COMMITMENTS, AND ADT
- SUMMARY OF QUANTITIES
- LOCATION NO. 1: SITE PLAN TRI-LEVEL WELLS 4
- 5 LOCATION NO. 2: SITE PLAN VENICE WELLS
- 6 LOCATION NO. 3: SITE PLAN 15TH STREET WELLS
- LOCATION NO. 4: SITE PLAN 25TH STREET WELLS
- 8 LOCATION NO. 5: SITE PLAN MISSOURI AVENUE WELLS
- 9 LOCATION NO. 5: WELL HOUSE BUILDING CAISSON DETAILS
- 10 LOCATION NOS. 1. 2. 3: TYPICAL WELL DETAILS
- 11 LOCATION NO. 4: TYPICAL WELL DETAILS

## Ο

Ο

Ο

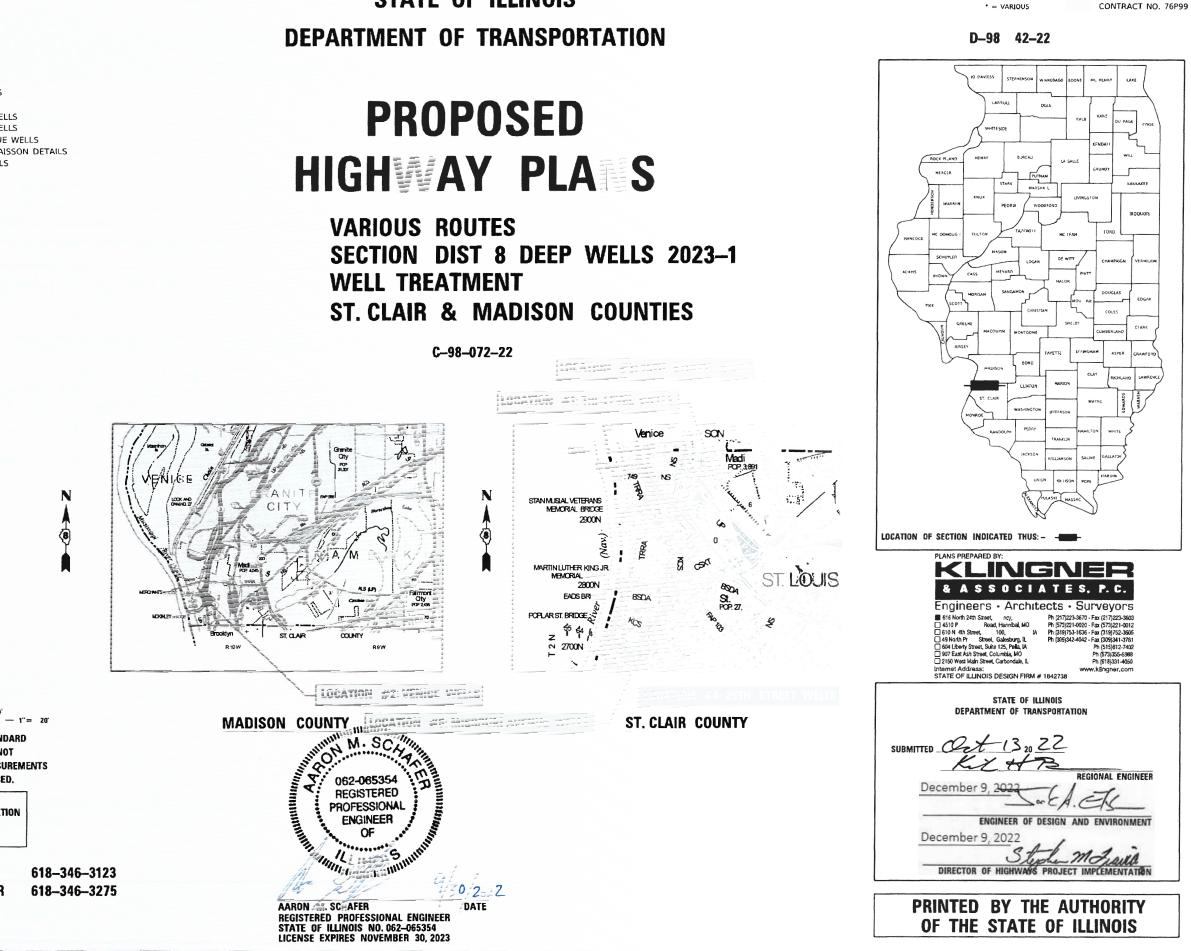
Ο

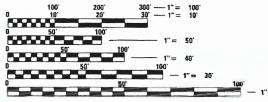
## HIGHWAY STANDARDS

000001-08 001006 701400-11 701401-13 701428-01 701601-09 701901-08

# **STATE OF ILLINOIS**

# PROPOSED





FULL SIZE PLANS HAVE BEEN PREPARED USING STANDARD ENGINEERING SCALES. REDUCED SIZED PLANS WILL NOT CONFORM TO STANDARD SCALES. IN MAKING MEASUREMENTS ON REDUCED PLANS, THE ABOVE SCALES MAY BE USED.

J.U.LI.E. JOINT UTILITY LOCATION INFORMATION FOR EXCAVATION 1-800-892-0123 OR 811

**PROJECT ENGINEER CHERYL KEPLAR PROJECT MANAGER PHILLIP SAWYER** 

CONTRACT NO. 76P99

### GENERAL NOTES

- 1. WHERE SECTION OR SUB-SECTION MONUMENTS ARE ENCOUNTERED, THE ENGINEER SHALL BE NOTIFIED BEFORE SUCH MONUMENTS ARE REMOVED. THE CONTRACTOR SHALL PROTECT AND CAREFULLY PRESERVE ALL PROPERTY MARKERS AND MONUMENTS UNTIL THE OWNER, AN AUTHORIZED SURVEYOR OR AGENT HAS WITNESSED OR OTHERWISE REFERENCED THE LOCATION.
- 2. ILLINOIS STATE LAW REQUIRES A 48-HOUR NOTICE TO BE GIVEN TO UTILITIES BEFORE DIGGING. FIELD MARKING OF FACILITIES MAY BE OBTAINED BY CONTACTING J.U.L.I.E. (1-800-892-0123 OR 811) OR FOR NON-MEMBERS THE UTILITY COMPANY DIRECTLY.
- 3. ALL WELLS REQUIRE SEALING OF MISCELLANEOUS OPENINGS IN THE WELL HEAD TO PREVENT LEAKAGE DURING TREATMENT OPERATIONS. THIS WORK WILL NOT BE PAID FOR SEPARATELY, BUT WILL BE INCLUDED IN COST OF THE SPECIFIED TREATMENT METHODS.
- 4. THE DEPARTMENT RESERVES THE RIGHT TO NOTIFY THE CONTRACTOR TO CHANGE THE SEQUENCE OF WELL CLEANING IF NEEDED TO ENSURE PROPER DEWATERING NEEDS FOR THE DEPARTMENT. THE CONTRACTOR SHALL ALLOW 24 HOURS BETWEEN WELL TREATMENTS. THE CONTRACTOR SHALL INSTALL THE TEMPORARY DISCHARGE PIPES BACK INTO THE WELL DISCHARGE PIPES. ALL DISCHARGE WATER SHALL BE DISCHARGED INTO THE WELL FORCE MAINS.
- 5. THE DEPARTMENT STRONGLY ENCOURAGES THE PRIME CONTRACTOR AND THEIR APPROVED SUB-CONTRACTORS TO HIRE MINORITY, WOMEN AND DISADVANTAGED INDIVIDUALS FROM ITS FEDERALLY FUNDED HIGHWAY CONSTRUCTION CAREERS TRAINING PROGRAM (HCCTP) TO HELP MEET WORKFORCE AND TRAINEE GOALS. THIS PROGRAM IS TRAINING MINORITIES, WOMEN AND DISADVANTAGED INDIVIDUALS IN HIGHWAY CONSTRUCTION-RELATED SKILLS, E.G., MATH FOR THE TRADES, JOB READINESS, TECHNICAL SKILLS COURSEWORK (CARPENTRY, CONCRETE FLATWORK, BLUEPRINT READING, SITE PLANS, SITE WORK, TOOLS USE, ETC.) AND OSHA 10 HOUR CERTIFICATION, TO PREPARE THEM FOR A CAREER IN THE HIGHWAY CONSTRUCTION TRADES. GRADUATES ARE WELL-TRAINED AND READY TO BECOME PRODUCTIVE ENTRY-LEVEL CONSTRUCTION WORKERS. CONTACT THE DISTRICT 8 EEO OFFICE AT 618-346-3360 AND/OR THE HCCTP COORDINATOR AT 618-874-6528 TO LEARN MORE ABOUT THE PROGRAM AND FOR ASSISTANCE IN MEETING WORKFORCE AND TRAINEE GOALS.

LOCATION 1 NB/SB: 2020 ADT = 650 S.U.=13.0% M.U.=7.9%

LOCATION 3 WB RAMP: 2020 ADT = 3000 S.U.=2.2% M.U.=7.3% EB RAMP: 2020 ADT = 30000 S.U.=2.2% M.U.=7.3%

**COMMITMENTS** 

NONE

	DESIGNED AMS	REVISED -				F.A.I. SEC	CTION COUNTY TOTAL SHEET	
<b>&amp;</b> ASSOCIATES, P.C.	DRAWN AMS	REVISED -	STATE OF ILLINOIS	GENERAL NOTES, COMMITMENTS AND ADT			* DIST 8 DEEP	WELLS 2023-1 ST. CLAIR/MADISON 11 2
Engineers · Architects · Surveyors PLOT SCALE = 100.0000 / in.	CHECKED EBB	REVISED -	DEPARTMENT OF TRANSPORTATION				* VARIOUS	CONTRACT NO. 76P99
616 N.24TH ST. QUINCY, ILLINOIS 62301 217.223.3670 STATE OF ILLINOIS DESIGN FIRM NO. 184-2738 PLOT DATE = 7/13/2022	DATE 7/11/2022	REVISED -		SCALE: NONE	SHEET 1 OF 1 SHEETS	STA. TO STA.		ILLINOIS FED. AID PROJECT

## FUNCTIONAL CLASSIFICATION: URBAN MINOR ARTERIAL

	LOCATION 2
00	2021 ADT = 7600
6	S.U.=8.8% M.U.=5.3%

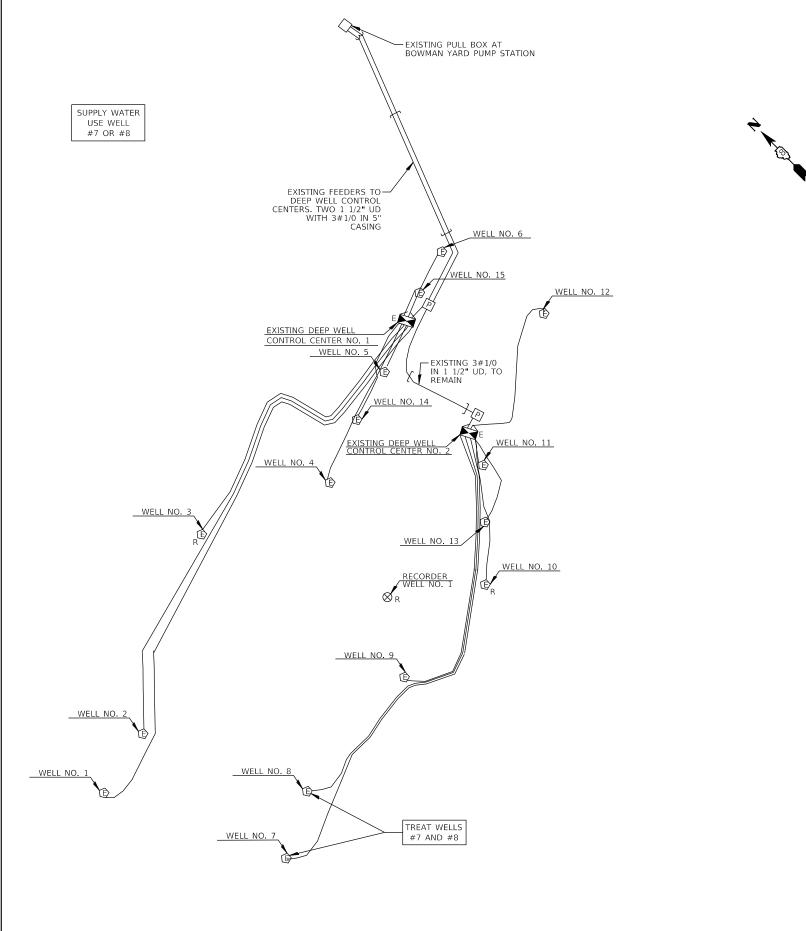
	LOCATION 4
000	NB/SB: 2020 ADT = 7400
	S.U.=4.1% M.U.=2.9%
00	

			100% STATE	LOCATION 1 TRI-LEVEL	LOCATION 2 VENICE	CONSTRU LOCATION 3 15TH STREET
CODE NO.	ITEM	UNIT	TOTAL QUANTITY	ROADWAY 0044 URBAN	ROADWAY 0044 URBAN	ROADWAY 0044 URBAN
67100100	MOBILIZATION	L SUM	1	0.20	0.20	0.20
70100800	TRAFFIC CONTROL AND PROTECTION, STANDARD 701401	L SUM	1	0.5		0.5
70102630	TRAFFIC CONTROL AND PROTECTION, STANDARD 701601	L SUM	1		0.5	
X0300358	ADDITIONAL TREATMENT NO. 1	EACH	10	2	4	2
X0300359	ADDITIONAL TREATMENT NO. 2	EACH	10	2	4	2
X0325850	SONAR-JET TREATMENT	EACH	2	1	1	
X0943700	WELL CHEMICAL TREATMENT	EACH	8	1	3	2
X1200211	DEEP WELL VIDEO INSPECTION	L SUM	1			

	DESIGNED AMS	REVISED -				F.A.I. SECTION	COUNTY TOTAL SHEET SHEETS NO.
& A S S O C I A T E S, P. C.	DRAWN AMS	REVISED -	STATE OF ILLINOIS		SUMMARY OF QUANTITIES	* DIST 8 DEEP WELLS 2023-1	ST. CLAIR/MADISON 11 3
Engineers · Architects · Surveyors PLOTSCALE = 100.0000 ' / in.	CHECKED EBB	REVISED -	DEPARTMENT OF TRANSPORTATION			* VARIOUS	CONTRACT NO. 76P99
616 N.24TH ST. QUINCY, ILLINOIS 62301 217 223.3670 STATE OF ILLINOIS DESIGN FIRM NO. 184-2738 P LOT DATE = 9/30/2022	DATE 7/11/2022	REVISED -		SCALE: NONE	SHEET 1 OF 1 SHEETS STA. TO STA.	ILLINOIS FED. A	AID PROJECT

C	TION CODE		
	LOCATION 4	LOCATION 5	
	25TH STREET	MISSOURI AVENUE	
	ROADWAY	ROADWAY	
	0044	0044	
	URBAN	URBAN	
t			
	0.20	0.20	
+			
+			
+			
	0.5		
	0.5		
İ	2		
	2		
$^{+}$			
+		I	
	2		
+			
+			
┦			
	2		
	2		
Т		1	
		1	
Ť			
t			
+			
+			
+			
+			
ļ			
T			
Ť			
$\dagger$			
+			
+			
4			

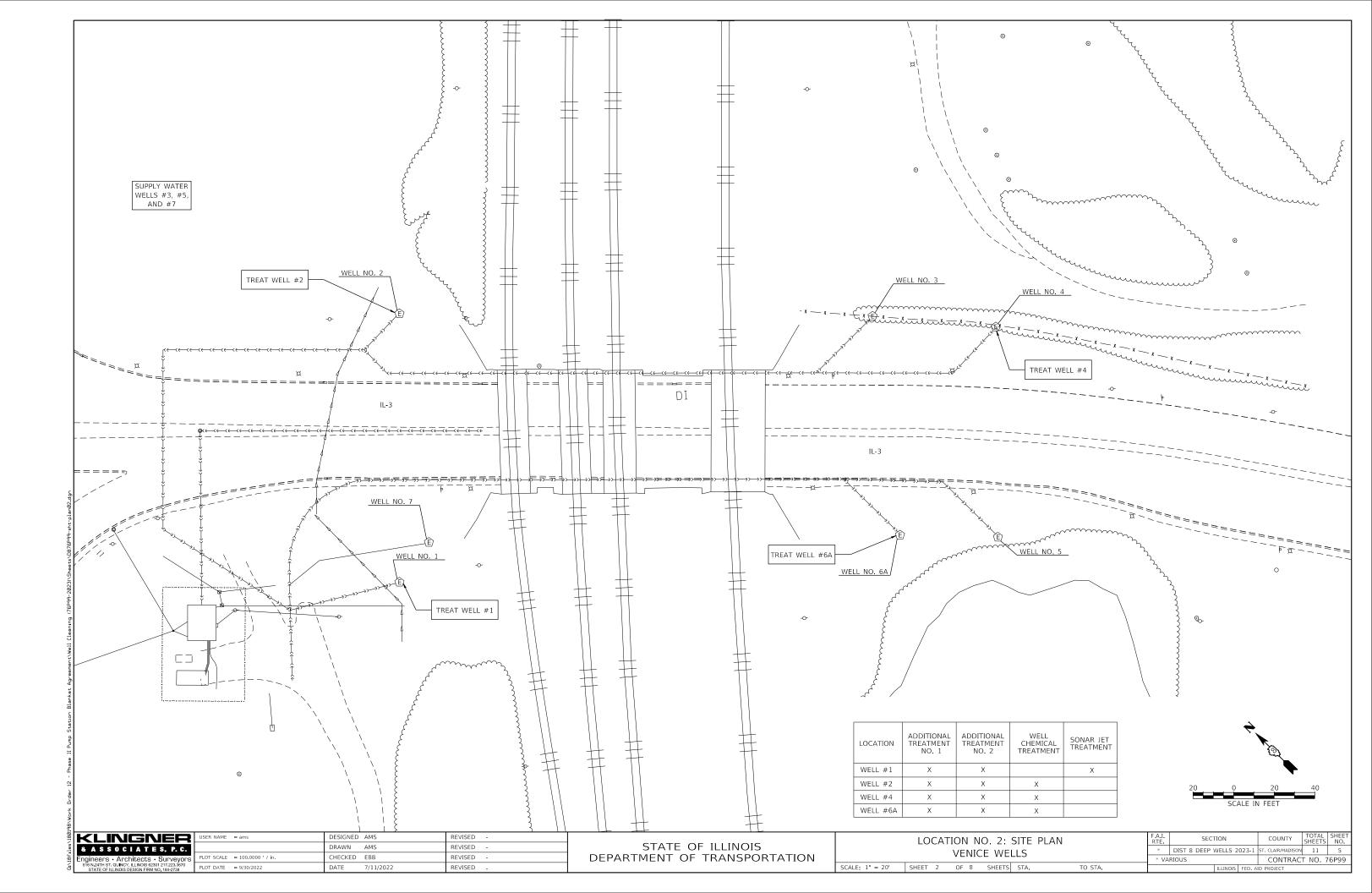
REV. - MS

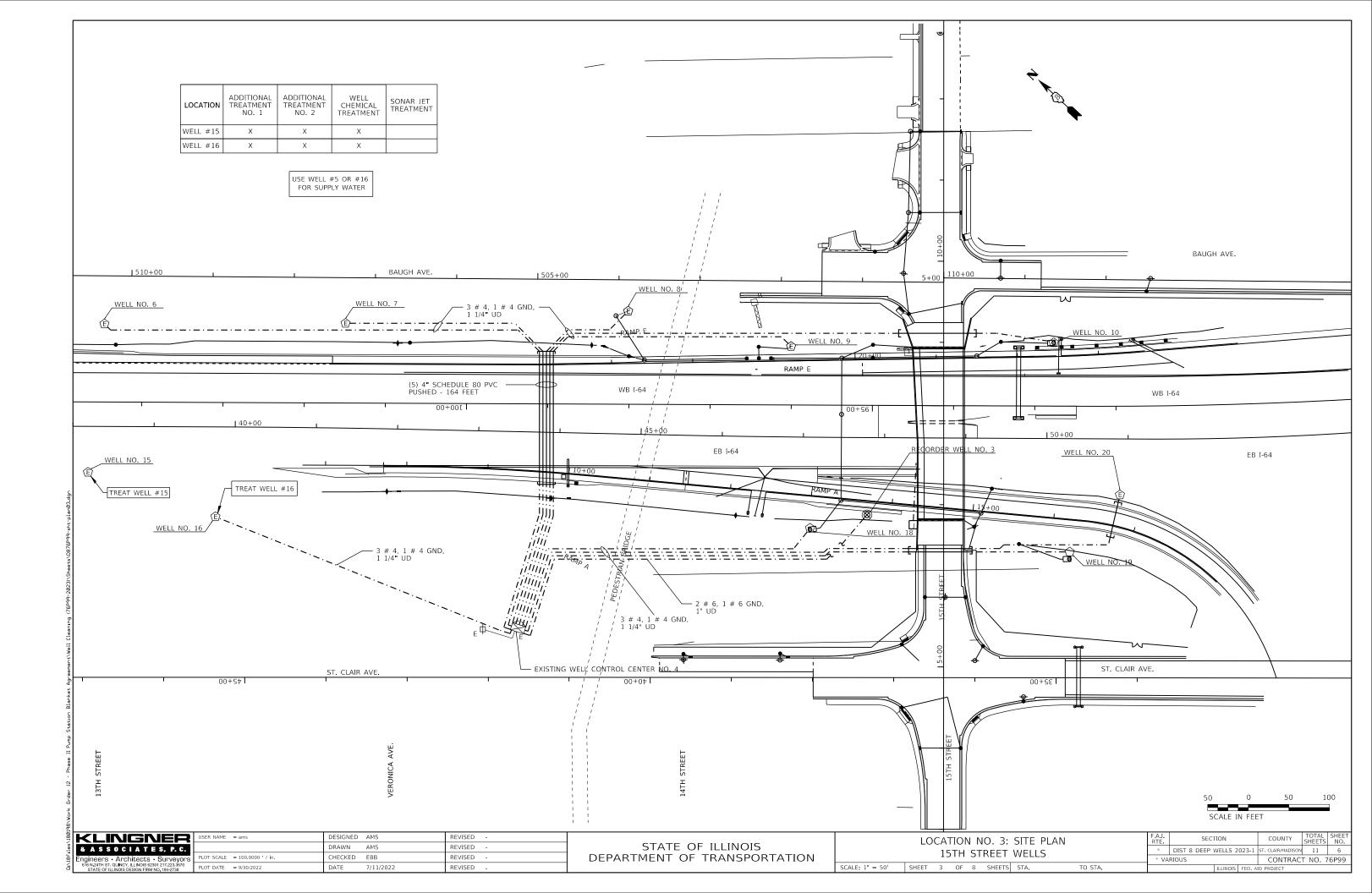


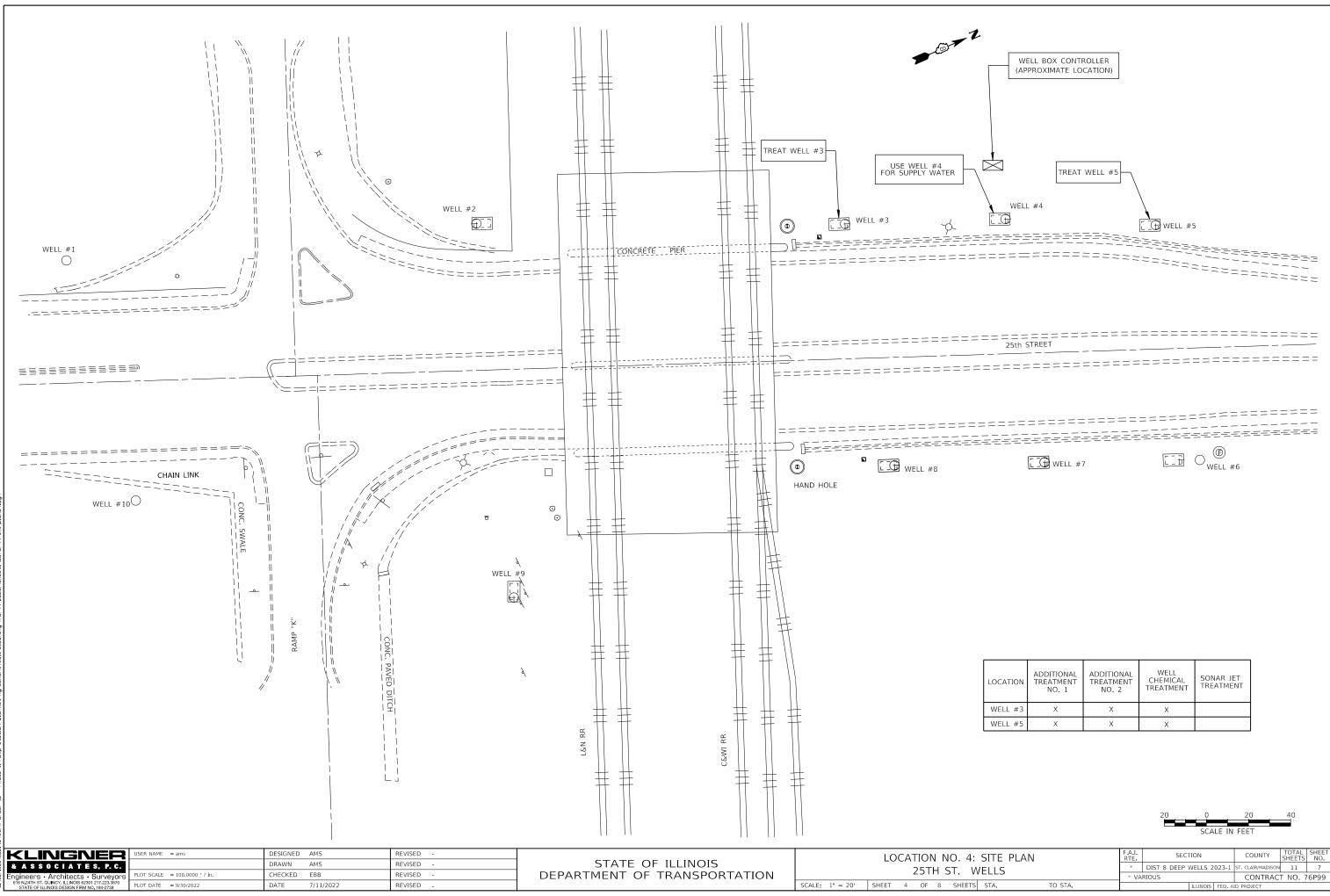
LOCATION	ADDITIONAL TREATMENT NO. 1	ADDITIONAL TREATMENT NO. 2	WELL CHEMICAL TREATMENT	SONAR JET TREATMENT
WELL #7	Х	Х	Х	
WELL #8	х	Х		Х
				,,

1/861					SCALE IN TEET
	DESIGNED AMS	REVISED -		LOCATION NO. 1: SITE PLAN	F.A.I. SECTION COUNTY TOTAL SHEET RTE. SECTION COUNTY SHEETS NO.
🖁 & A S S O C I A T E S, P. C.	DRAWN AMS	REVISED -	STATE OF ILLINOIS		* DIST 8 DEEP WELLS 2023-1 ST. CLAIR/MADISON 11 4
Engineers · Architects · Surveyors PLOT SCALE = 100.0000 / in.	CHECKED EBB	REVISED -	DEPARTMENT OF TRANSPORTATION	TRI-LEVEL WELLS	* VARIOUS CONTRACT NO. 76P99
616 N.24TH ST. QUINCY, ILLINOIS 62301 217.223.3670 STATE OF ILLINOIS DESIGN FIRM NO. 184-2738 PLOT DATE = 9/30/2022	DATE 7/11/2022	REVISED -		SCALE: 1" = 20' SHEET 1 OF 8 SHEETS STA. TO STA.	ILLINOIS FED. AID PROJECT

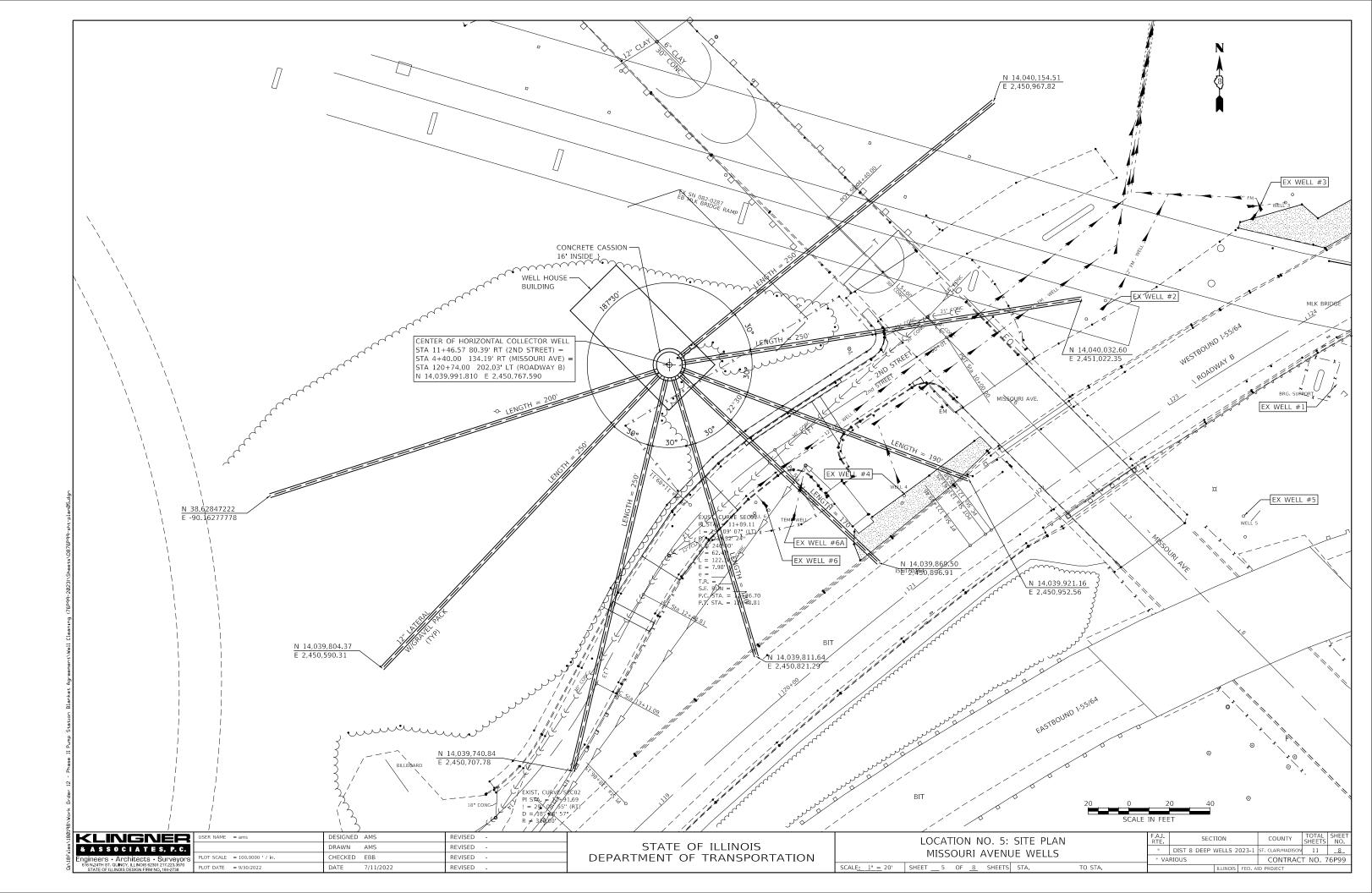


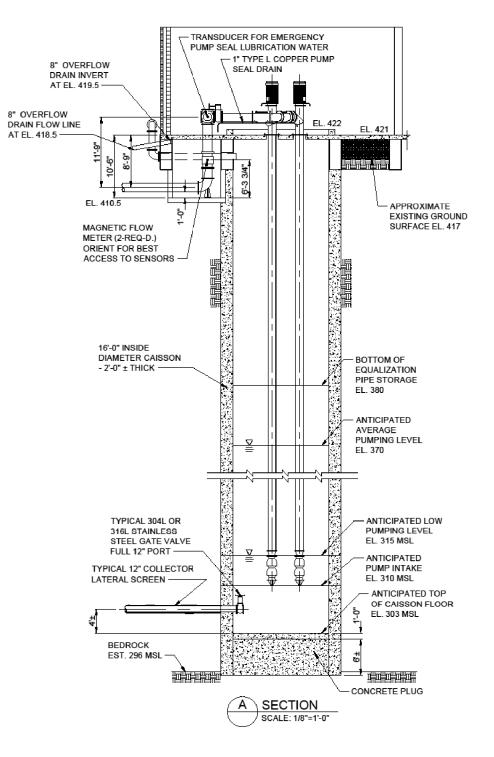




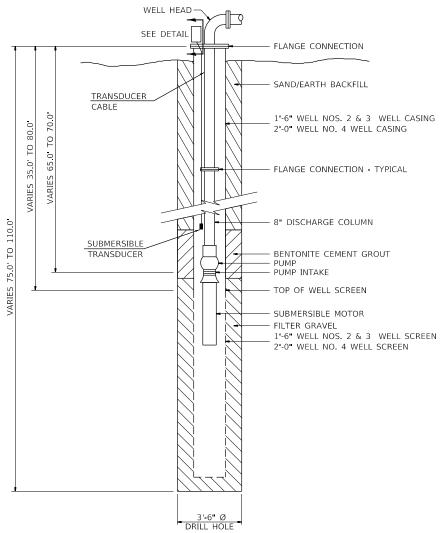


VELLS		*	DIST 8 D	DEEP	WELLS 2	023-1	ST. CLAIR/MADISON	11	7
		* VA	RIOUS				CONTRAC	ΓNΟ.	76P9
5	STA. TO STA.				ILLINOIS	FED. A	ID PROJECT		



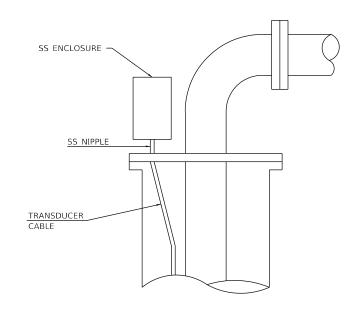


61													
	ER NAME = ams	DESIGNED	AMS	REVISED -		LOCATION NO. 5:				F.A.I. BTE	SECTION	COUNTY	TOTAL SHEET SHEETS NO.
& ASSOCIATES, P.C.		DRAWN	AMS	REVISED -	STATE OF ILLINOIS					* D	IST 8 DEEP WELLS 2023-1	ST. CLAIR/MADISON	N 11 9
Engineers · Architects · Surveyors	OT SCALE = 100.0283 ' / in.	CHECKED	EBB	REVISED -	DEPARTMENT OF TRANSPORTATION	WELL HOUSE BUILDING - CAISS			N DETAILS	* VARIC	DUS	CONTRAC	T NO. 76P99
616 N.24TH ST. QUINCY, ILLINOIS 62301 217 223 3670 STATE OF ILLINOIS DESIGN FIRM NO. 184-2738 PLO	OT DATE = 7/13/2022	DATE	7/11/2022	REVISED -		SCALE: NONE	SHEET 6 OF 8 SHEETS	STA.	TO STA.		ILLINOIS FED. AI	D PROJECT	

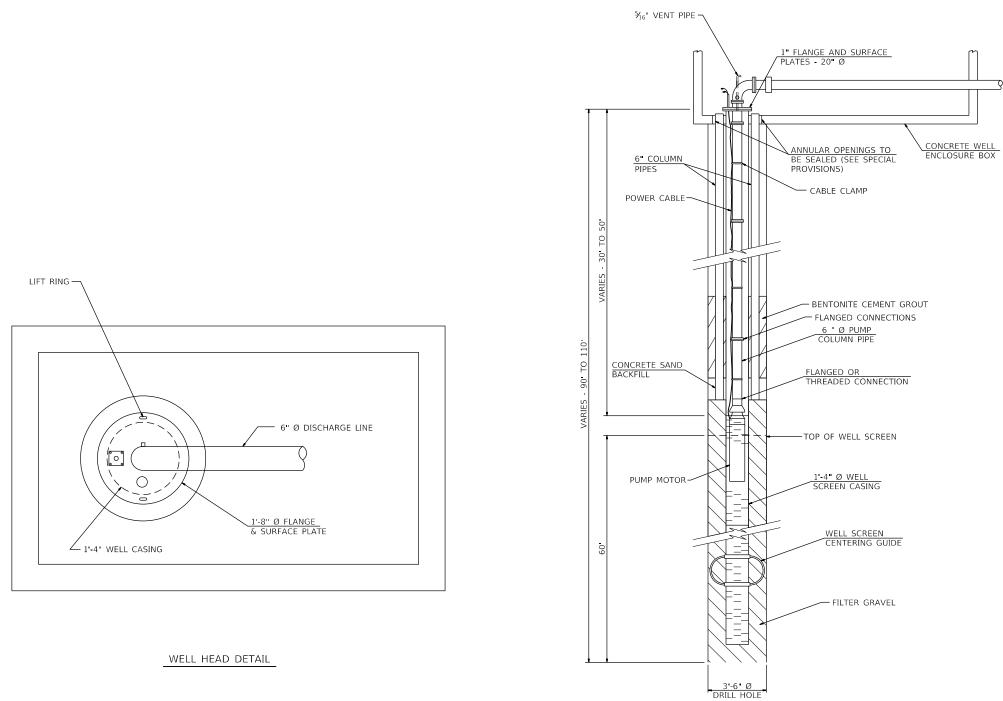


EXISTING

199							
	DESIGNED AMS	REVISED -			LOCATIONS NOS. 1, 2, 3:	F.A.I. SECTION	COUNTY TOTAL SHEET
& ASSOCIATES, P.C.	DRAWN AMS	REVISED -	STATE OF ILLINOIS		TYPICAL WELL DETAILS	* DIST 8 DEEP WELLS 2023-1	1 ST. CLAIR/MADISON 11 10
Engineers · Architects · Surveyors PLOT SCALE = 100.0000 / in.	CHECKED EBB	REVISED -	DEPARTMENT OF TRANSPORTATION		TIPICAL WELL DETAILS	* VARIOUS	CONTRACT NO. 76P99
616 N.24TH ST. QUINCY, ILLINOIS 62301 217.223.3670 STATE OF ILLINOIS DESIGN FIRM NO. 184-2738 PLOT DATE = 7/13/2022	DATE 7/11/2022	REVISED -		SCALE: NONE	SHEET 7 OF 8 SHEETS STA. TO STA.	ILLINOIS FED.	AID PROJECT



WELL HEAD DETAIL



EXISTING

KLINGNER USER NAME = ams DESIGNED AMS REVISED -	LOCATION NO. 4	F.A.I. SECTION	COUNTY TOTAL SHEET
e associates, p.c. drawn ams revised - STATE OF ILLINOIS	TYPICAL WELL DETAILS	* DIST 8 DEEP WELLS 2023-1	ST. CLAIR/MADISON 11 11
Engineers · Architects · Surveyors PLOT SCALE = 100,0000 / in. CHECKED EBB REVISED - DEPARTMENT OF TRANSPORTATION	TIPICAL WELL DETAILS	* VARIOUS	CONTRACT NO. 76P99
S Story 411-BST OUNCY, ILL INDIG S200 127,223,307 PLOT DATE = 7/13/2022 REVISED SCAL	CALE: NONE SHEET 8 OF 8 SHEETS STA. TO STA.	ILLINOIS FED. AI	D PROJECT