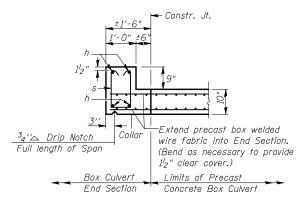
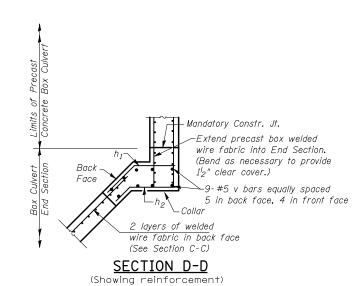


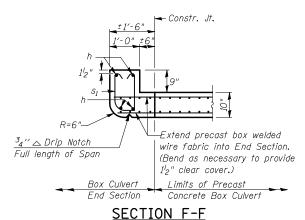
(Showing dimensions and weep hole)

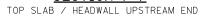


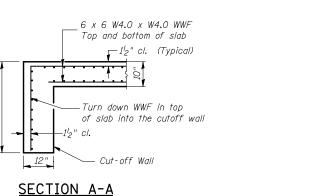
SECTION F-F

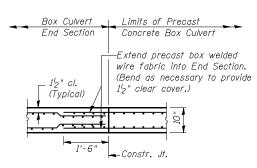
TOP SLAB / HEADWALL DOWNSTREAM END



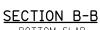


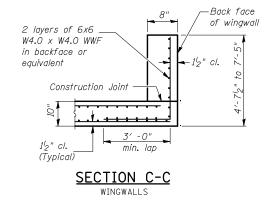


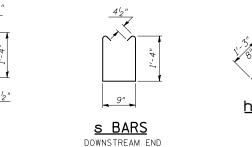


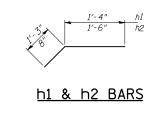


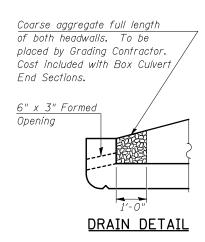
DOWNSTREAM END











s1 BARS

UPSTREAM END

## END SECTION DETAILS SINGLE 10'x5' PRECAST BOX CULVERT F.A.P. ROUTE 711 - SECTION 115CR **VERMILION COUNTY** STATION 172+33.00, S.N. 092-8086 CULVERT NO. 1

FILE NAME =	USER NAME = shererjm	DESIGNED - JMS	REVISED -		BOX CULVERT END SECTION DETAILS CULVERT NO. 1			F.A.P.	SECTION	COUNTY	TOTAL	SHEET
c:\pw_work\pwidot\shererjm\d0189007\D570	617-sht-Details.dgn	DRAWN - JMS	REVISED -	STATE OF ILLINOIS				711	115CR	VERMILION	39	17
	PLOT SCALE = 40.00000 '/ IN.	CHECKED -	REVISED -	DEPARTMENT OF TRANSPORTATION						CONTRACT NO. 7061		
	PLOT DATE = 11/16/2010	DATE - 031210	REVISED -		SCALE: N/A SHEET NO. 7 OF 8 SHEETS STA. TO STA.		TO STA.	ILLINOIS FED. AID PROJECT				