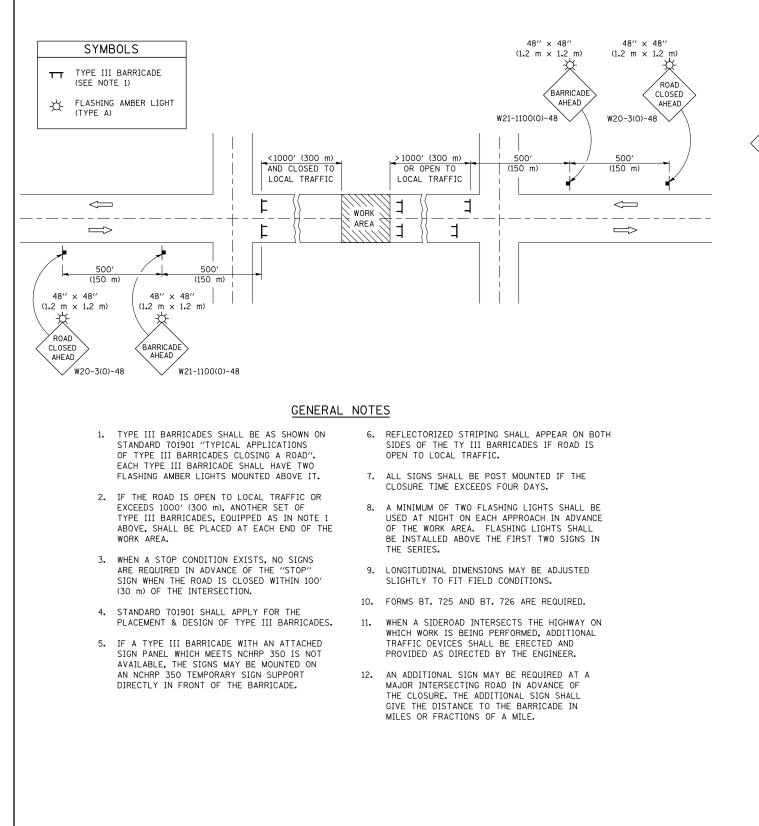
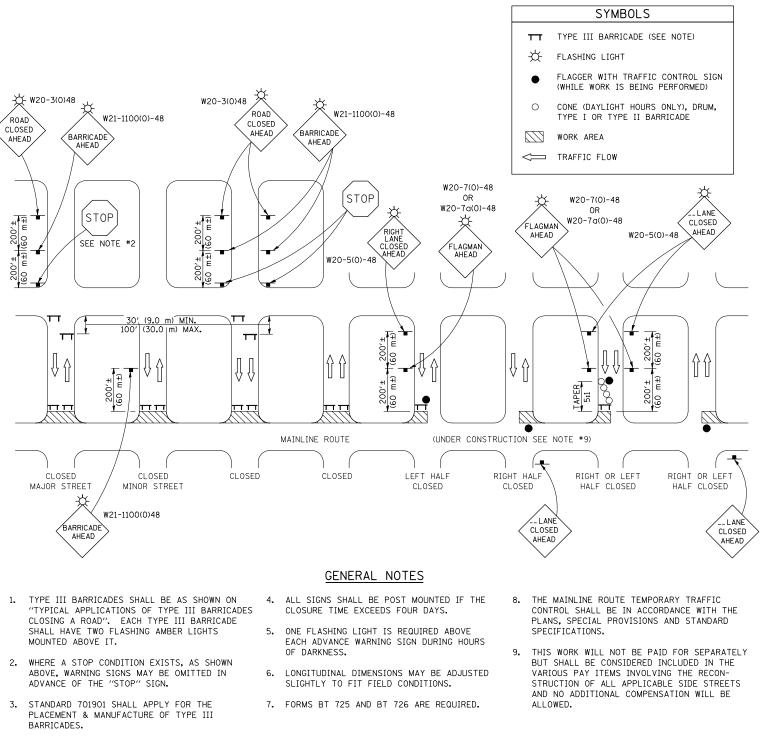
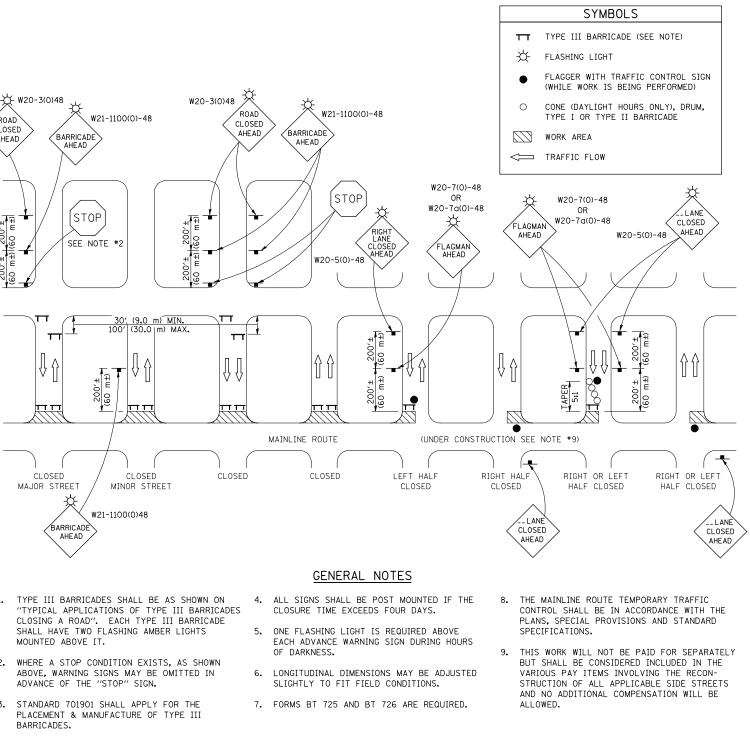
ROAD CLOSURE







						DISTRICT 5 DETAIL NO. 70200000
FILE NAME =	USER NAME = stultsjw	DESIGNED -	REVISED - 11/06		TRAFFIC CONTROL & PROTECTION DEVICES	F.A.P. SECTION COUNTY TOTAL SHEET
c:\pw_work\PWIDOT\STULTSJW\d0117834\D57	0506-sht-details.dgn	DRAWN -	REVISED - 12/07	STATE OF ILLINOIS DEPARTMENT OF TRANSPORTATION		317 (28)RS-4 & (29.30)RS-2 MCLEAN 54 50
	PLOT SCALE = 100.0000 '/ IN.	CHECKED -	REVISED -		(ROAD & SIDEROAD/STREET CLOSURES)	CONTRACT NO, 70506
	PLOT DATE = 1/30/2009	DATE -	REVISED -		SCALE: SHEET NO. OF SHEETS STA. TO STA.	FED. ROAD DIST. NO. ILLINOIS FED. AID PROJECT

SIDEROAD / STREET CLOSURE

Note: All dimensions are in INCHES (millimeters) unless otherwise shown.