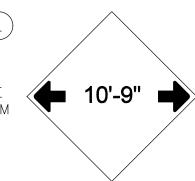
## WIDTH RESTRICTION SIGNING DETAIL

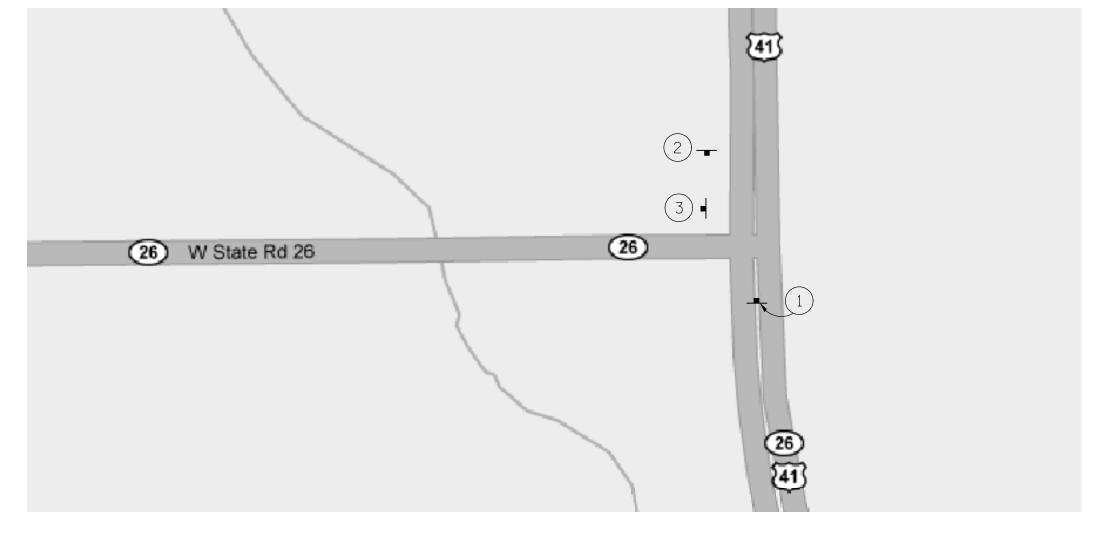


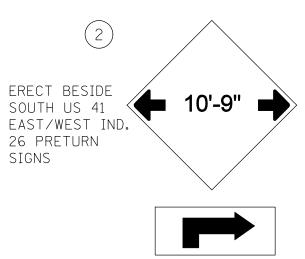












MAX WIDTH 10'-9'' ERECT BESIDE WEST IND. 26 14 MILES SIGN AHEAD

PLAN NOTE:

EXACT LOCATIONS OF WIDTH RESTRICTION SIGNING TO BE DETERMINED BY TRAFFIC CONTROL SUPERVISOR PRIOR TO CONSTRUCTION.

FILE NAME =	USER NAME = cearlockjd	DESIGNED -	REVISED -
c:\pw_work\PWIDOT\CEARLOCKJD\dms87656\	590866-Hyd.dgn	DRAWN -	REVISED -
	PLOT SCALE = 40.00000 '/ IN.	CHECKED -	REVISED -
	PLOT DATE = 2/6/2009	DATE -	REVISED -

STATE OI	FILLINOIS
<b>DEPARTMENT OF</b>	TRANSPORTATION

SCALE: N/A

					F.A.P. RTE.	SECTION	
WIDTH RESTRICTION SIGNING DETAIL			697	46RS-8&1RS-2&46BDR			
	SHEET NO. 2	2 OF 3	SHEETS	STA.	TO STA.	FFD. RO	DAD DIST. NO. TILLINOIS FED