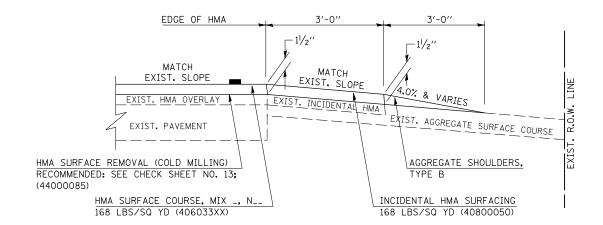
## PROJECTS WITHOUT RECONSTRUCTION

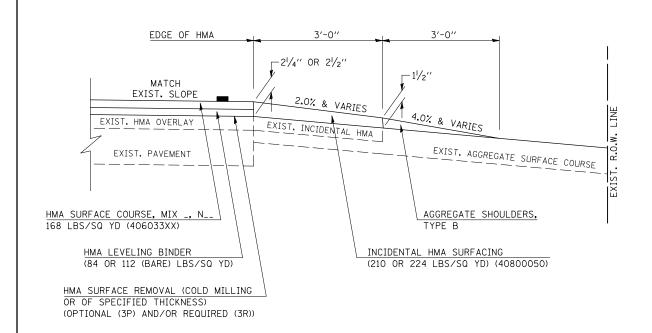
## CONSTRUCTION PROJECTS WITH RECONSTRUCTION

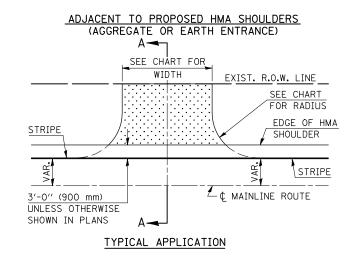
("3R" WITHOUT RECONSTRUCTION, 3P, SMART AND CM) ("3R" IMPROVEMENTS AND SMART/3P "SPOT" LOCATIONS)

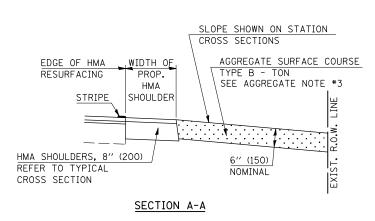
## S.M.A.R.T. IMPROVEMENTS (POLICY RESURFACING; BDE 53-4.03; $1^{1}/2^{\prime\prime}$ )

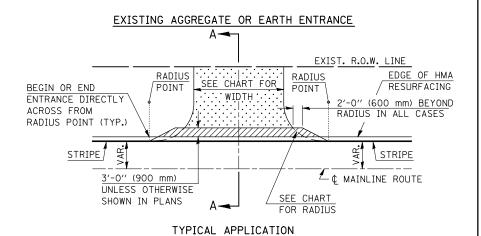


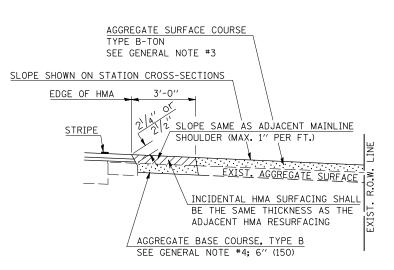
## "3P" OR "3R" IMPROVEMENTS (POLICY RESURFACING; BDE 53-4.02; $2^{1}/_{4}$ " OR $2^{1}/_{2}$ " ON BARE CONCRETE)











SECTION A-A

Note: All dimensions are in INCHES (millimeters) unless otherwise shown.

									DISTRICT 5 DETAIL NO. 40800050A		
Γ	FILE NAME =	USER NAME = piersonbr	DESIGNED -	REVISED - 12/01/06 TJB				F.A.P SEC	CTION	COUNTY TOTAL SHEE	
	c:\pw_work\PWIDOT\PIERSONBR\d0107117\909	l4details.dgn	DRAWN -	REVISED - 09/21/07 KAG	STATE OF ILLINOIS	FIELD ENTRANCES (NONCOMMERCIAL RURAL)		711 116	SRS-3 VE	ERMILION 51 31	
		PLOT SCALE = 40.0000 '/ IN.	CHECKED -	REVISED -	DEPARTMENT OF TRANSPORTATION					CONTRACT NO. 90914	
L		PLOT DATE = 1/29/2009	DATE -	REVISED -		SCALE: NA	SHEET NO. 1 OF 2 SHEETS STA. TO STA.	FED. ROAD DIST. NO.	ILLINOIS FED. AID PR		