## 04-22-2016 LETTING ITME 033 INDEX OF SHEETS

- 1 COVER SHEET
- 2 GENERAL NOTES & BRIDGE SEALING SCHEDULE
- 3 SUMMARY OF QUANTITIES
- 4 LOCATION MAP

 $\bigcirc$ 

 $\circ$ 

 $\circ$ 

5 SEALING DETAILS

### **STANDARDS**

000001-06	STANDARD SYMBOLS, ABBREVIATIONS AND PATTERNS
701400-08	APPROACH TO LANE CLOSURE, FREEWAY/EXPRESSWAY
701406-10	LANE CLOSURE, FREEWAY/EXPRESSWAY, DAY OPERATIONS ONLY
701411-09	LANE CLOSURE, MULTILANE, AT ENTRANCE OR EXIT RAMP
	FOR SPEEDS≥ 45 MPH
701428-01	TRAFFIC CONTROL SETUP AND REMOVAL FREEWAY/EXPRESSWAY
701901-05	TRAFFIC CONTROL DEVICES

### STATE OF ILLINOIS

### **DEPARTMENT OF TRANSPORTATION**

**DIVISION OF HIGHWAYS** 

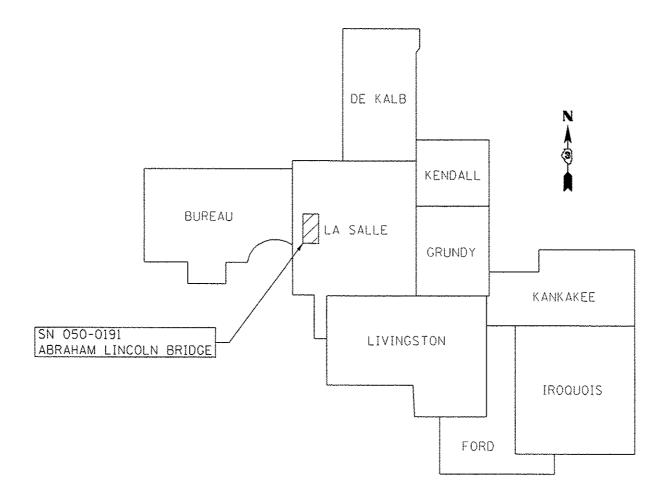
# PROPOSED HIGHWAY PLANS

FAI ROUTE 39 (I-39) SECTION D3 BRIDGE DECK SEALING

2016-2

# BRIDGE DECK SEALING LASALLE COUNTY

C-93-030-16



CAMICAL OCIC

WHITSIOE

LIE

WHATEN


MARKEN

M

LOCATION OF SECTION INDICATED THUS: -

\*D3 BRIDGE DECK SEALING FY 2016-2

D-93-027-16



PRINTED BY THE AUTHORITY OF THE STATE OF ILLINOIS

J.U.L.I.E,

JOINT UTILITY LOCATION INFORMATION FOR EXCAVATION

1-800-892-0123 OR 811

PROJECT ENGINEER: DAVE ALEXANDER, P.E. UNIT CHIEF: BRAD DUNCAN, P.E.

DISTRICT 3 NO. (815) 434-6131

CONTRACT NO. 66F19

#### GENERAL NOTES

ANY REFERENCE TO A STANDARD IN THESE PLANS SHALL BE INTERPRETED TO MEAN THE EDITION AS INDICATED BY THE SUBNUMBER SHOWN IN THE LIST OF STANDARDS OR THE COPY INCLUDED IN THESE PLANS.

THE ENGINEER WILL BE THE SOLE JUDGE CONCERNING CURING TIME FOR THE SEALER.

					CONCRETE S	EALER					
				DECK	PARAPET	PARAPET	MEDIAN	MEDIAN			
STRUCTURE	FACILITY	APPROXIMATE	FEATURE	WIDTH	SURFACE	SURFACE	SURFACE	SURFACE	DECK	SEAL	TRAFFIC CONTROL
NUMBER	CARRIED	LOCATION	CROSSED	-	FACE & TOP	BACK	FACE & TOP	BACK	LENGTH	AREA	AND PROTECTION
,				FEET	FEET	FEET	FEET	FEET	FEET	SQ FT	STANDARD
INTERSTATE						<del></del>		y de	-	······································	
	PFF Verbruike		9 P. V.	80	7.4		7.7		7155	680,441	
050-0191	I-39, US 51	2.8 MI S OF I-80	ILL RIVER/ILL 351/BO RR			5.66			7155	40,497	701406, 701411
								5.66	1092	6,181	
	3-TOTAL			· · · · · · · · · · · · · · · · · · ·						727,119	<del></del>
ASALLE COUNTY SUI			· · · · · · · · · · · · · · · · · · ·				~~~ <del>~~~~~~~~~~~~~~~~~~~~~~~~~~~~~~~~~~</del>		<del></del>	<del></del>	

STATE OF ILLINOIS
DEPARTMENT OF TRANSPORTATION
DISTRICT THREE
AS BUILT INFORMATION

SCALE:

STATE OF ILLINOIS
DEPARTMENT OF TRANSPORTATION
DISTRICT THREE

SUPERVISING CONSTRUCTION FIELD ENGINEER

RESIDENT ENGINEER / TECHNICIAN

START & END DATES
OF CONSTRUCTION:

INSPECTORS:

STATE OF ILLINOIS
DEPARTMENT OF TRANSPORTATION
DISTRICT STUDIES & PLANS ENGINEER

PREPARED BY:

DISTRICT STUDIES & PLANS ENGINEER

EXAMINED BY:

DISTRICT CONSTRUCTION/ENGINEER

DISTRICT MATERIALS ENGINEER

DISTRICT OPERATIONS ENGINEER

TO STA.

FILE NAME =	USER HAME + duncambd	DESIGNED -	REVISED -
c:\p=.work\puidat\duncanbd\d84657}3\036	F[9-sht-cover.dgn	DRAWN -	REVISED -
	PLOT SCALE < 188,0000 17 to.	CHECKED -	REVISED -
*MODELNAMES	PLOT DATE > 1/25/2016	DATE -	REVISEO -

STATE OF ILLINOIS
DEPARTMENT OF TRANSPORTATION

 	GEN	IERAL NO	TES	&	~
		SCHED	ULE		
 SHEET	ΩF	SHEETS	ATZ		

\*03 BRIDGE DECK SEALING FY 2016RTE. SECTION COUNTY TOTAL SHEETS NO.
39 • LASALLE 5 2
CONTRACT NO. 66F19

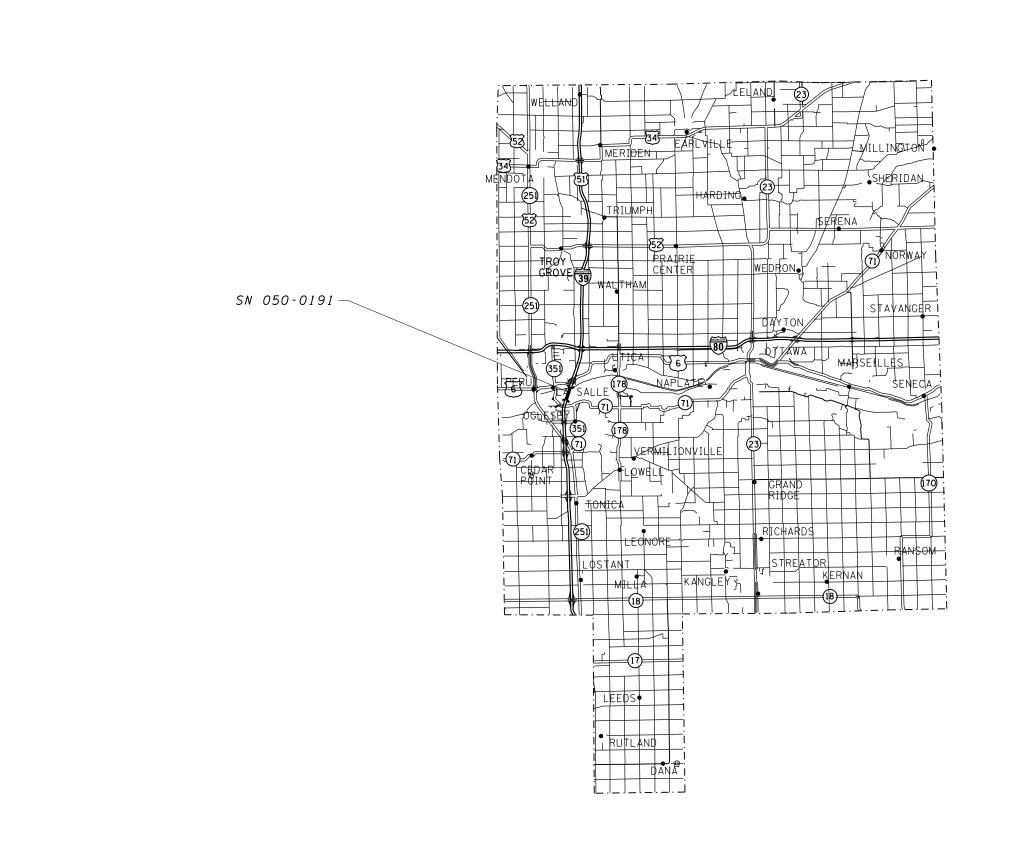
| ILLIHOIS| FED. AID PROJECT

-	CONSTR.	CODE
ŀ		

				100% STATE
Arrandometer				BRIDGE
CODE			TOTAL	0014
NO.	ITEM	UNIT	QUANTITY	S.N. 050-0191
67100100	MOBILIZATION	LSUM	1	1
70100420	TRAFFIC CONTROL AND PROTECTION, STANDARD 701411	EACH	1	1
To be desired the second terms of the second t				
70100700	TRAFFIC CONTROL AND PROTECTION, STANDARD 701406	LSUM	4	1
X7010410	SPEED DISPLAY TRAILER	CAL MO	2	2
X5870015	BRIDGE DECK CONCRETE SEALER	SO FT	727119	727119

L

											*03	BRIDGE DECK SEALING FY 2
FILE HAME :	USER HAME = duncanbd	DESIGNED -	REVISED ~			SUMMARY OF QUANTITIES					SECTION	COUNTY TOTAL S
pm/\IL004EBIDINTEG.)Ilixnoss.gpvsPVIDOT\O	opuments/1007 Offices/District 3/Projects/C	36\$F\$RKKK00+ta\9366F19-shz-500.dgn	REVISED -	STATE OF ILLINOIS	V.	SOMMANT OF GOARTHES				39		LASALLE 5
	PLOT SCALE = 100,0000 ' / 10	CHECKED -	REVISEO -	DEPARTMENT OF TRANSPORTATION	A Paris							CONTRACT NO. 66
Qefault.	PLOT DATE . 2/2/2016	DATE -	REVISED -		SCALE:	E: SHEET		SHEETS STA.	TO STA.		ILLÍNOIS	FED. AID PROJECT

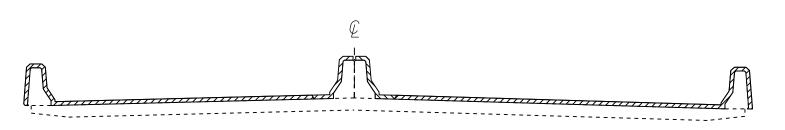


## LASALLE COUNTY

•D3 BRIDGE DECK SEALING 2016-2

FILE NAME =	USER NAME = duncanbd	DESIGNED -	REVISED -				ΙΔ9	SALLE C	DUNTY		F.A.i.	SECTION	COUNTY	TOTAL	AL SHE	ĒΤ
pw:\\ILØ84EBIDINTEG.:ll:no:s.gov:PWIDOT\Do	cuments\IDOT Offices\District 3\Projects\D36	66F <b>DRACWD</b> Data\B366F19-sht-plan.dgn	REVISED -	STATE OF ILLINOIS							39	•	LASALLE	5	1	Н
	PLOT SCALE = 100.0000 ' / in.	CHECKED -	REVISED -	DEPARTMENT OF TRANSPORTATION			LU	CATION	WAP				CONTRAC	OT NO.	. 66F1	. <del>5</del>
	PLOT DATE = 2/2/2016	DATE -	REVISED -		SCALE:	SHEET NO.	OF	SHEETS	STA.	TO STA.		ILLINOIS FED.				$\exists$

## LIMITS OF BRIDGE DECK SEALING END TO END OF DECK LIMITS OF BRIDGE DECK SEALING OUT TO OUT FACE TO FACE SEE CROSS SECTION VIEW PLAN VIEW



#### SECTION WITH PARAPET AND MEDIAN

NOTE: THE BACK SIDE OF THE MEDIAN PARAPETS SHALL ALSO BE SEALED WITHIN THE FIRST ±1100 FEET AT THE SOUTH END OF THE STRUCTURE.

NOTE: BRIDGE APPROACH PAVEMENT SHALL NOT BE SEALED.

EXISTING PAVEMENT MARKINGS SHALL BE TEMPORARILY COVERED PRIOR TO APPLICATION OF THE DECK SURFACE TREATMENT, TO PREVENT THE MATERIAL FROM BEING APPLIED TO THE MARKINGS AND TO PROTECT THE REFLECTIVE PROPERTIES OF THE MARKINGS. THE TEMPORARY COVERING MATERIAL USED SHALL BE SUCH THAT IT WILL NOT AFFECT THE MARKING'S REFLECTIVITY WHEN REMOVED AFTER APPLICATION OF THE DECK SURFACE TREATMENT AND PRIOR TO OPENING TO TRAFFIC. COST INCLUDED WITH CONCRETE SEALER.

EXISTING EXPANSION JOINTS SHALL BE TEMPORARILY COVERED, PRIOR TO APPLICATION OF THE DECK SURFACE TREATMENT, TO PREVENT THE MATERIAL FROM BEING APPLIED TO THE JOINTS. THE TEMPORARY COVERING SHALL BE REMOVED AFTER THE APPLICATION OF THE DECK SURFACE TREATMENT AND PRIOR TO OPENING TO TRAFFIC. COST IS INCLUDED WITH CONCRETE SEALER.

AREA TO BE SEALED

NOT TO SCALE

F.A.I. RTE.	SECTION	COUNTY	TOTAL	SHEET NO.

												•D3 BRIDG	E DECK SEALIN	G FY 2016-2
FILE NAME =	USER NAME = duncanbd	DESIGNED -	REVISED -				RRID	GE AND PAI	RΔPFT		F.A.I.	SECTION	COUNTY	TOTAL SHEET
pw:\\ILØ84EBIDINTEG.:llinois.gov:PWIDOT\Do	cuments\IDOT Offices\District 3\Projects\D36	GFDRACWDData\B366F19-sht-details.dgn	REVISED -	STATE OF ILLINOIS							39	•	LASALLE	5 5
	PLOT SCALE = 100.0000 ' / in.	CHECKED -	REVISED -	DEPARTMENT OF TRANSPORTATION	SEALING DETAILS								NO. 66F19	
Default	PLOT DATE = 2/2/2016	DATE -	REVISED -		SCALE:	SHEET	OF	SHEETS ST	Α.	TO STA.		ILLINOIS FED. A	ID PROJECT	