70400100 TEMPRARY CONCRETE BARRIER

	STATION	STATION		FOOT
	STAGE I CONSTRUCTION	N		
	NORTHBOUND			
TANGENT	190+83.16	196+20.66		537.5
TAPER	188+33.16	190+83.16		250.0
	SOUTHBOUND			
TANGENT	190+11.72	195+49.22		537.5
TAPER	195+49.22	197+99.22		250.0
			TOTAL =	1575.0

70400200 RELOCATE TEMPORARY CONCRETE BARRIER

STAGE II CONSTRUCTION

NORTHBOUND

TANGENT	190+83.16	196+20.66	537.5
TAPER	189+08.16	190+83.16	175.0
	SOUTHBOUND		
TANGENT	190+11.72	195+49.22	537.5
TAPER	195+49.22	197+24.22	175.0
		TOTAL	= 1425.0

PLAN NOTES:

ALL STAGING DETAILS SET UP IN ACCORDANCE WITH TRAFFIC CONTROL AND PROTECTION 701423.

PRIOR TO BARRIER PLACEMENT TRAFFIC CONTROL SHALL BE SET UP IN ACCORDANCE WITH STANDARD 701422.

TRAFFIC CONTROL DETAILS NOT SHOWN ARE TO CONFORM WITH STANDARD 701201 AND 701422.

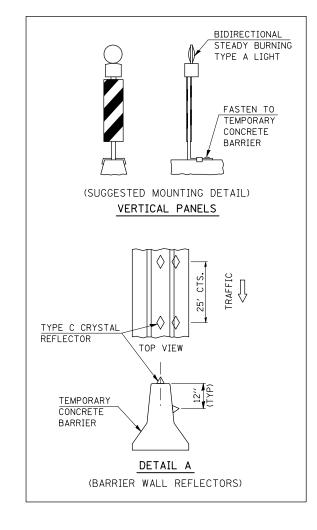
MESSAGE BOARD SHALL BE PLACED TWO WEEKS PRIOR TO CONSTRUCTION AND MAY BE ADJUSTED TO MEET FIELD CONDITIONS.

RESIDENT ENGINEER AND TRAFFIC CONTROL SUPERVISOR SHALL PROVIDE APPROPRIATE MESSAGE FOR CMS. RAISED REFLECTIVE PAVEMENT MARKERS
AFFECTED BY THE PROPOSED CONSTRUCTION SHALL
BE REPLACED. THIS COST SHALL BE INCIDENTAL
TO THE VARIOUS TRAFFIC CONTROL PAY ITEMS.

REFLECTORS AND VERTICAL PANELS FOR BARRIER WALL, BRIDGE RAIL AND GUARDRAIL SHALL BE INCLUDED IN THE COST FOR THE APPLICABLE TRAFFIC CONTROL PAY ITEMS.

ATTACH VERTICAL PANELS TO THE LEFT GUARDRAIL AT 25 FOOT CENTERS DURING STAGE II. THIS COST WILL BE INCIDENTAL TO STANDARD 701423.

REFLECTORIZED TEMPORARY MARKING TAPE SHALL BE PLACED THROUGHOUT THE TAPER AND ALONG-SIDE THE WORK AREA. THE EDGE LINE SHALL BE YELLOW FOR LEFT LANE CLOSURES. COST FOR THE PLACEMENT AND REMOVAL SHALL BE INCLUDED IN COST FOR APPLICABLE TRAFFIC CONTROL PAY ITEM.



SCALE: N/A

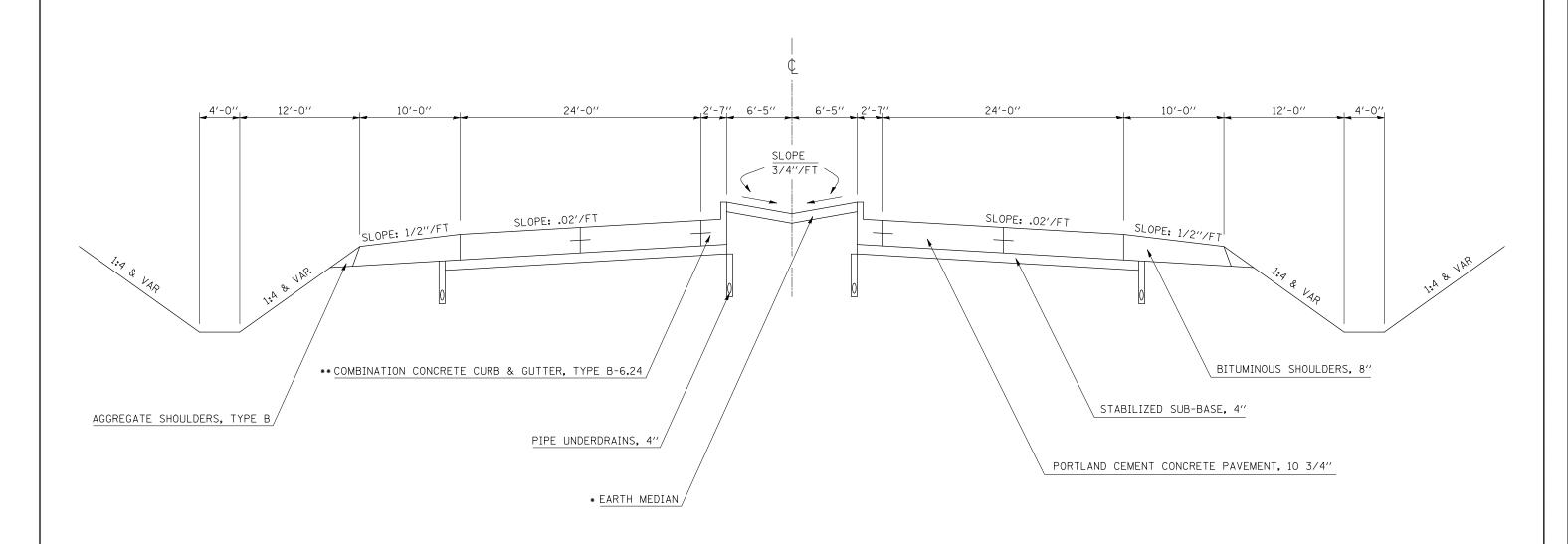
c:\pw_work\pwidot\sherer_jm\dms83928\7073ISummary.dgn	FILE NAME =	USER NAME = shererjm	DESIGNED	-	JMS	REVISED -
	c:\pw_work\pwidot\shererjm\dms83928\707	31Summary.dgn	DRAWN	-	JMS	REVISED -
DATE - 1/20/2000 DATE 000709 DEVICED		PLOT SCALE = 100.0000 '/ IN.	CHECKED	-	JMS	REVISED -
PLOT DATE - 1728/2009 DATE - 090308 REVISED -		PLOT DATE = 1/28/2009	DATE	-	090308	REVISED -

STATE O	F ILLINOIS
DEPARTMENT OF	TRANSPORTATION

			F.A.P. RTE.	SEC	TION	COUNTY	TOTAL SHEETS	SHEET NO.
SCHEDULE OF QUANTITIE	:S/PLAN	NOTES	676	(9-1)BJR	MCLEAN	17	5
						CONTRAC	T NO.	70731
SHEET NO. 1 OF 1 SHEETS	STA.	TO STA.	EED D	OAD DICT NO	TILI TNOTE EED	ATD DDO IECT		

EXISTING & PROPOSED ROADWAY TYPICAL SECTION (INFORMATION ONLY)

STATION TO STATION 186+41.47 197+91.73



- * CONCRETE MEDIAN SURFACE 4" STATION 190+11.72 TO 191+11.72
- ** TO BE REMOVED AND REPLACED

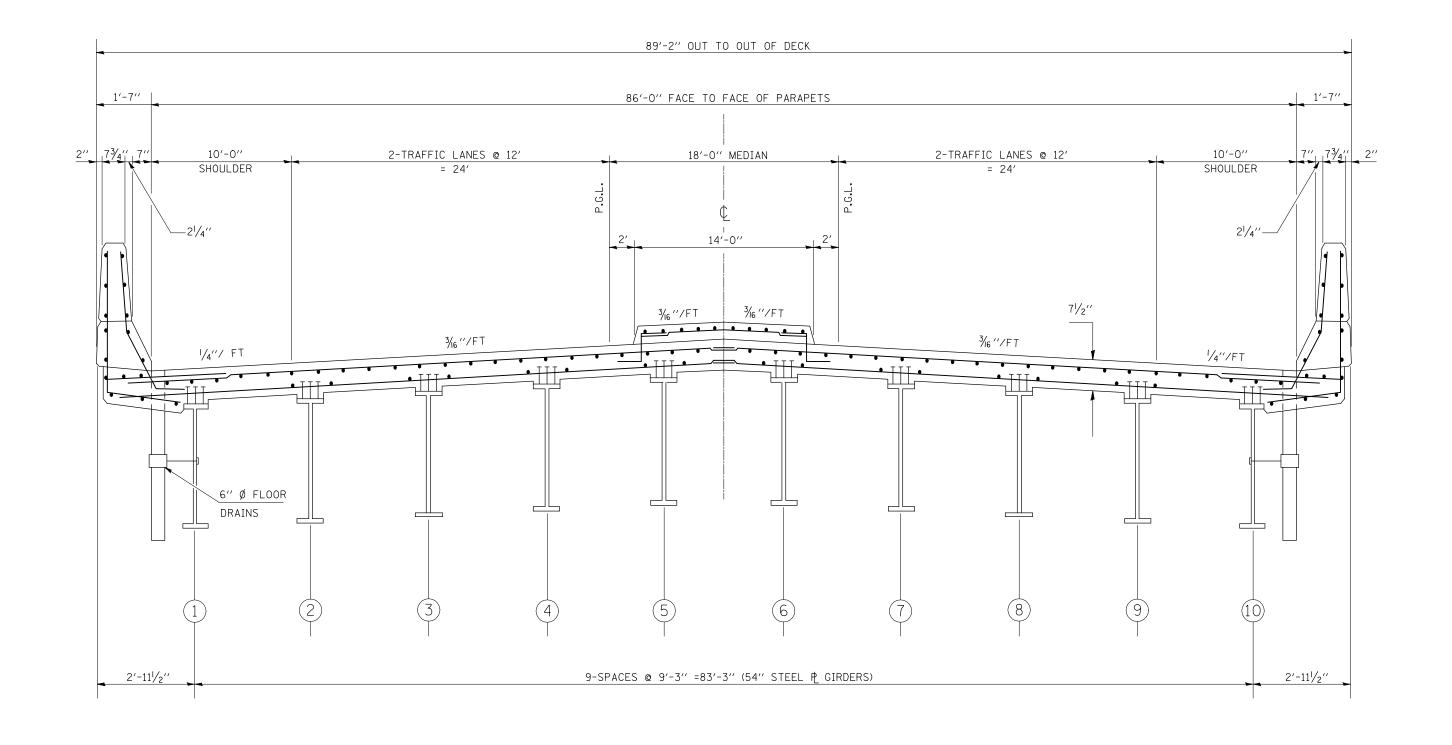
 NB STATION 190+73.72 TO NB STATION 191+00.40

 SB STATION 190+73.72 TO SB STATION 191+20.76

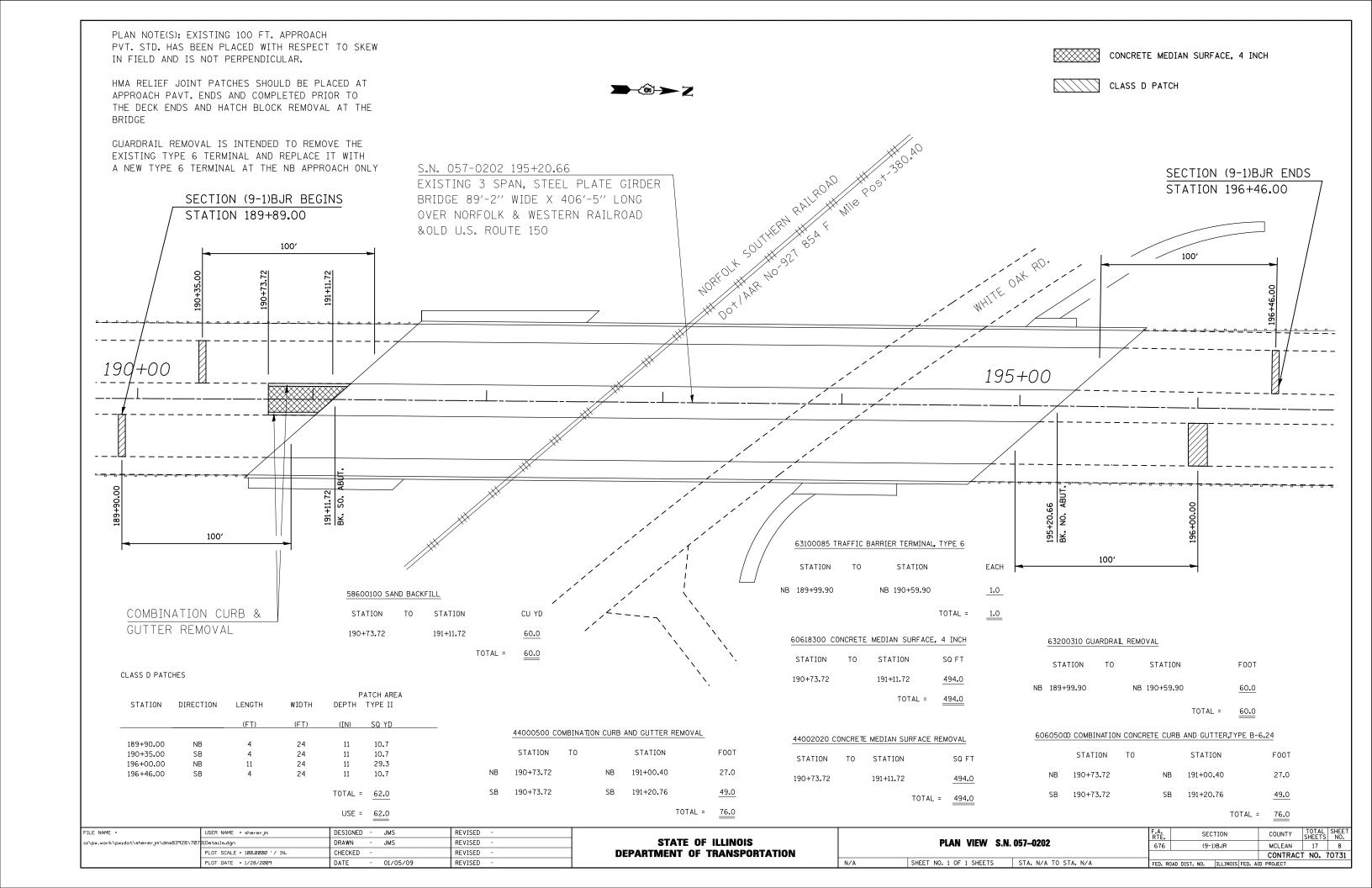
FILE NAME =	USER NAME = shererJm	DESIGNED - JMS	REVISED					RTE.	SECTION	COUNTY	SHEET	S SHE
c:\pw_work\pwidot\shererjm\dms83928\707	BlTypicals.dgn	DRAWN - JMS	REVISED	STATE OF ILLINOIS	EXIST	TING AND PROPOSED ROAI	DWAY TYPICAL SECTIONS	676	(9-1)BJR	MCLEAN	17	6
	PLOT SCALE = 100.0000 '/ IN.	CHECKED - JMS	REVISED	DEPARTMENT OF TRANSPORTATION						CONTRAC	CT NO.	7073
	PLOT DATE = 1/28/2009	DATE - 090308	REVISED		SCALE: N/A	SHEET NO. 1 OF 1 SHEETS	STA. 186+41.47 TO STA. 197+91.73	FED. RO	DAD DIST. NO ILLINOIS FED.	AID PROJECT		

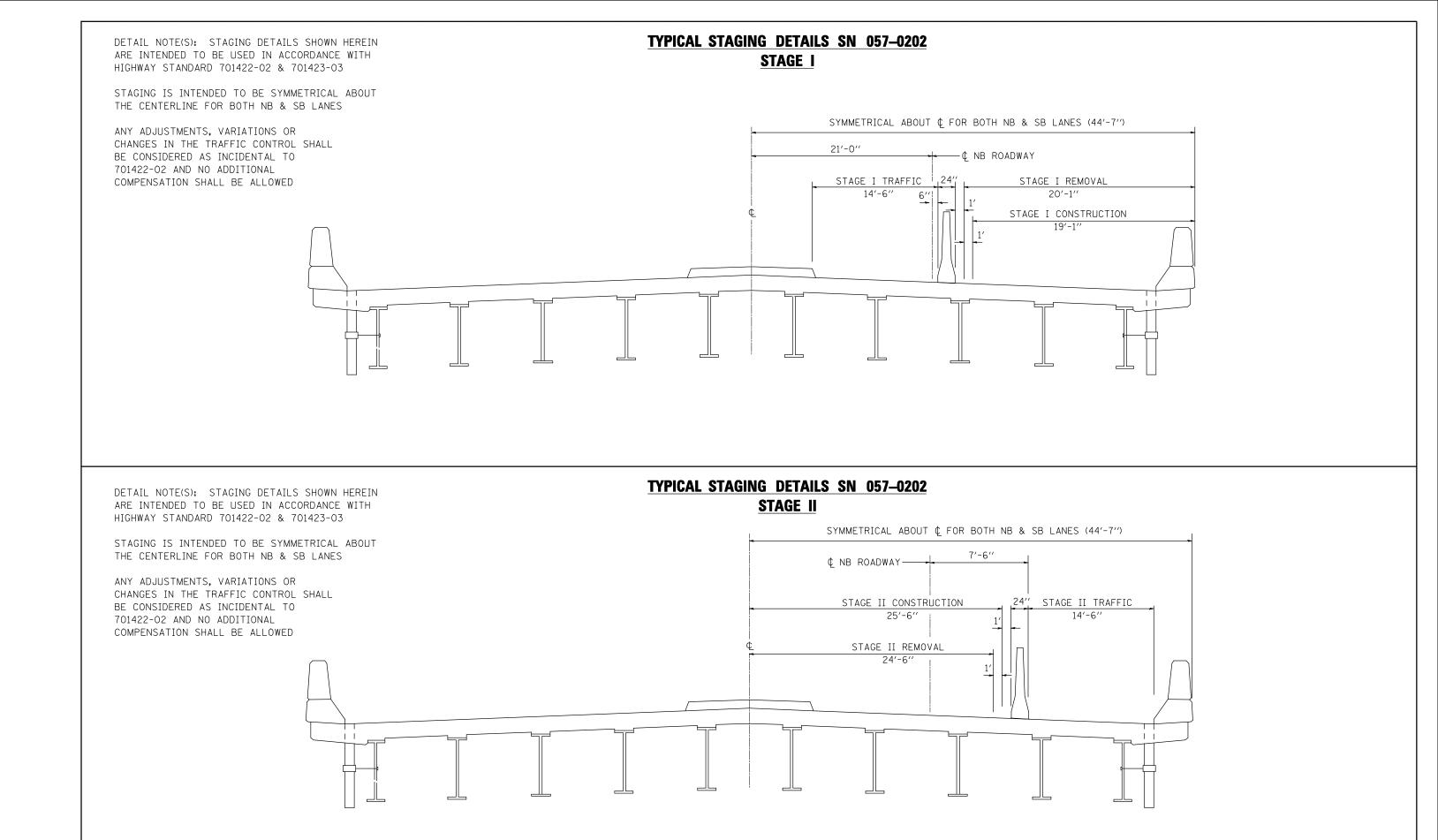
EXISTING STRUCTURE TYPICAL SECTION (S.N. 057–0202)

STATION TO STATION 191+11.72 195+20.66



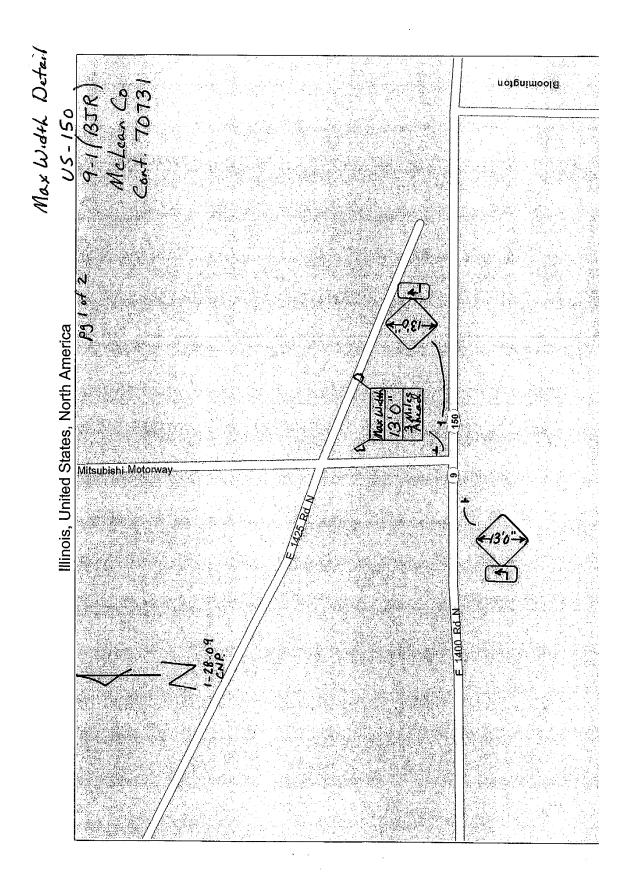
FILE NAME =	USER NAME = shererJm	DESIGNED - JMS	REVISED				F.A.P. RTE.	SECTION	COUNTY T	TOTAL SHEET
c:\pw_work\pwidot\shererJm\dms83928\707		DRAWN - JMS	REVISED	STATE OF ILLINOIS	EXISTING STRUCTURE TYPICAL S	SECTION (S.N. 057–0202)	676	(9-1)BJR	MCLEAN	17 7
	PLOT SCALE = 100.0000 '/ IN.	CHECKED - JMS	REVISED	DEPARTMENT OF TRANSPORTATION					CONTRACT	NO. 70731
	PLOT DATE = 1/28/2009	DATE - 090308	REVISED		SCALE: N/A SHEET NO. 1 OF 1 SHEETS	STA. 191+10.96 TO STA. 194+86.09	FED. ROAD DIST	. NO ILLINOIS FED. A	ID PROJECT	

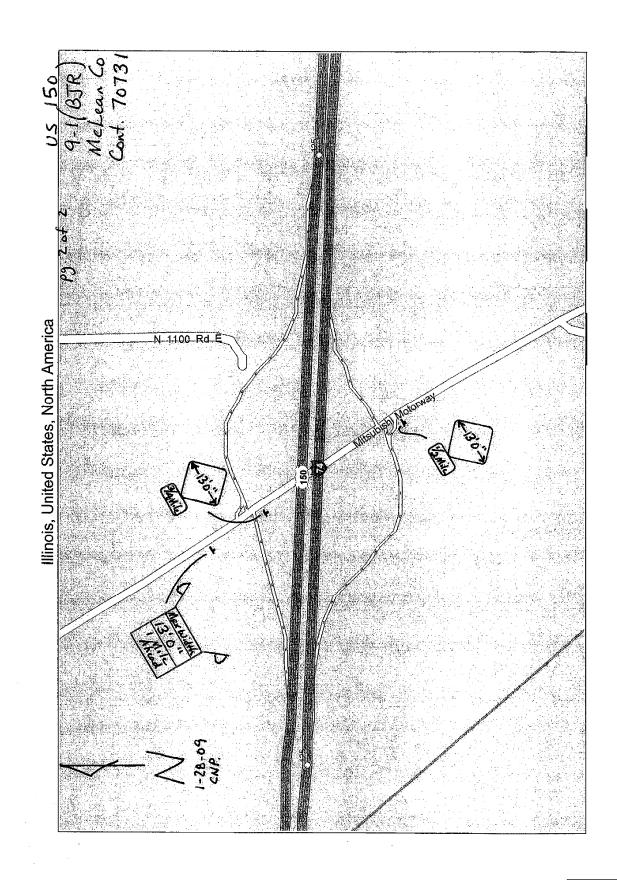




- 1	FILE NAME =	USER NAME = shererJm	DESIGNED - JMS	REVISED -					F.A.	SECTION	COUNTY	TOTAL	L SHEET
- 1	c:\pw_work\pwidot\shererjm\dms83928\707	BIDetails.dgn	DRAWN - JMS	REVISED -	STATE OF ILLINOIS		STAGING DE		676	(9-1)BJR	MCLEAN	17	9
- 1		PLOT SCALE = 100.00000 '/ IN.	CHECKED -	REVISED -	DEPARTMENT OF TRANSPORTATION						CONTRA	ACT NO.	70731
L		PLOT DATE = 1/28/2009	DATE - 01/05/09	REVISED -		N/A	SHEET NO. 1 OF 1 SHEETS	STA. N/A TO STA. N/A	FED. R	ROAD DIST. NO. ILLINOIS FED	AID PROJECT		

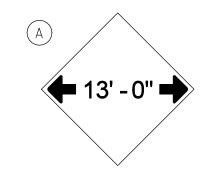
WIDTH RESTRICTION SIGN LOCATIONS





SHEET 1 OF 2

FILE NAME =	USER NAME = shererjm	DESIGNED - JMS	REVISED -				F.A.	SECTION	COUNTY TOTAL SHE
c:\pw_work\pwidot\shererJm\dms83928\70	31Details.dgn	DRAWN - JMS	REVISED -	STATE OF ILLINOIS		WIDTH RESTRICTION SIGNING	676	(9-1)BJR	MCLEAN 17 10
	PLOT SCALE = 100.0000 '/ IN.	CHECKED -	REVISED -	DEPARTMENT OF TRANSPORTATION					CONTRACT NO. 707
	PLOT DATE = 1/28/2009	DATE - 01/05/09	REVISED -		N/A	SHEET NO. 1 OF 1 SHEETS STA. N/A TO STA. N/A	FED. ROAD D	ST. NO. ILLINOIS F	ED. AID PROJECT



W12-2(0)-48"×48"(1200×1200)

SIGN A 2 SIGNS - W12-2(0)-48"×48"(1200×1200) ARE TO BE PLACED AT EACH END OF THE REPAIR IN EACH DIRECTION ALONG ROUTE * .

SIGN (B) 2 SIGNS - (SIGN PANEL, TYPE II) AS SHOWN ARE TO BE PLACED APPROXIMATELY * MILES EACH SIDE OF THE PROJECT ON ROUTE * .

MITES
WITH

7'-0" (2.13 m) (MIN.) URBAN

5'-0" (1.52 m) (MIN.) RURAL

SIGN PANEL, TYPE II

* TO BE DETERMINED BY
TRAFFIC CONTROL SUPERVISOR
PRIOR TO CONSTRUCTION.

GENERAL NOTES

- 1. ALL TRAFFIC CONTROL DEVICES SHALL BE FURNISHED, ERECTED AND MAINTAINED BY THE CONTRACTOR.
- 2. ALL (B) SIGNS SHALL HAVE FLAGS INSTALLED UNLESS OTHERWISE DIRECTED.
- 3. LOCATIONS OF TRAFFIC CONTROL DEVICES MAY BE ADJUSTED BY THE ENGINEER.
- 4. ALL TRAFFIC CONTROL SHOWN ON THIS SHEET SHALL BE PAID FOR AT THE CONTRACT LUMP SUM PRICE FOR WIDTH RESTRICTION SIGNING.
- 5. THE ILLINOIS DEPARTMENT OF TRANSPORTATION WILL SUPPLY ALL "ROUTE MARKER" SIGNS, IF APPLICABLE. THE CONTRACTOR SHALL NOTIFY THE DISTRICT BUREAU OF OPERATIONS A MINIMUM OF 10 WORKING DAYS PRIOR TO PLACEMENT OF WIDTH RESTRICTION SIGNING TO ENSURE AVAILABILITY OR FABRICATION OF THE "ROUTE MARKER" SIGNS.
- 6. ALL SIGNS SHALL BE POST MOUNTED UNLESS OTHERWISE DIRECTED.
- 7. ALL SIGNS SHOWN ORANGE (0) SHALL BE FLUORESCENT ORANGE.

SHEET 2 OF 2

FILE NAME =	USER NAME = shererjm	DESIGNED - JMS	REVISED -					F.A.	ECTION (COUNTY	TOTAL	SHEET
c:\pw_work\pwidot\shererjm\dms83928\707	31Details.dgn	DRAWN - JMS	REVISED -	STATE OF ILLINOIS		WIDTH RESTRICTION	N SIGNING	676	9-1)BJR N	MCLEAN	17	11
	PLOT SCALE = 100.00000 '/ IN.	CHECKED -	REVISED -	DEPARTMENT OF TRANSPORTATION						ONTRACT	T NO. 7	0731
	PLOT DATE = 1/28/2009	DATE - 01/05/09	REVISED -		N/A	SHEET NO. 1 OF 1 SHEETS	STA. N/A TO STA. N/A	FED. ROAD DIST. NO	ILLINOIS FED. AID PR			

WAX WIDII	<u>'</u>				
13' -0''					. 48"
MILES					(1200)
AHEAD	<u> </u>		12" (300)	WHITE	MAX WIDTH 6D
	URBAN	48" (1200)	12" (300)	ORANGE	13′-0″
	m) (MIN.) m) (MIN.)	48 (120	24" (600)	WHITE	MILES 6D AHEAD
	7′-0″ (2.13		•		В