04-24-2015 LETTING ITEM 066

FOR INDEX OF SHEETS, SEE SHEET NO. 2 FOR LOCATION MAPS, SEE SHEET NOS. 3-5 FOR SUMMARY OF QUANTITIES, SEE SHEET NO. 7

ADT

SEE LOCATION MAPS, SHEETS 3-5

STATE OF ILLINOIS

DEPARTMENT OF TRANSPORTATION

DIVISION OF HIGHWAYS

PROPOSED HIGHWAY PLANS


VARIOUS ROUTES
SECTION D5 CRACK & JOINT SEAL 2015-2

CRACK AND JOINT SEALING MCLEAN & PIATT COUNTIES

C-95-015-15

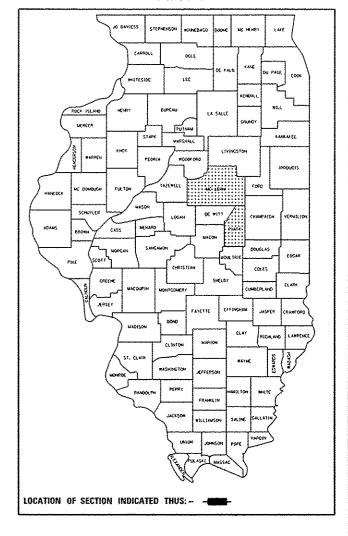
(ROUT & SEAL WEST FIELD AREA)


FOR LOCATION MAPS, SEE SHEETS 3-5



*D5 CRACK & JOINT SEAL 2015-2 **MCLEAN & PIATT

D-95-015-15





PRINTED BY THE AUTHORITY OF THE STATE OF ILLINOIS

0 100' 200' 300' — 1" = 100'
0 50' 100' — 1" = 50'
0 50' 100' — 1" = 40'
0 50' 100' — 1" = 36'
0 50' 100' — 1" = 30' — 1" = 20'

FULL SIZE PLANS HAVE BEEN PREPARED USING STANDARD ENGINEERING SCALES. REDUCED SIZED PLANS WILL NOT CONFORM TO STANDARD SCALES. IN MAKING MEASUREMENTS ON REDUCED PLANS, THE ABOVE SCALES MAY BE USED.

J.U.L.I.E

0

0

JOINT UTILITY LOCATION INFORMATION FOR EXCAVATION 1-800-892-0123

PROJECT ENGINEER: NANCY FASIG SQUAD LEADER: STEVE COOMBES (217)465-4181

CONTRACT NO. 70B19

INDEX OF SHEETS

SHEET NO.	DESCRIPTION
1	COVER SHEET
2	INDEX OF SHEETS
2 .	LIST OF STANDARDS
3 - 5	LOCATION MAPS
6	GENERAL NOTES
7	SUMMARY OF QUANTITIES
8 ~ 28	EXISTING TYPICAL CROSS SECTIONS
29	DETAIL FOR CRACK AND JOINT SEALING
30-33	DETAIL FOR PAVEMENT MARKINGS AND MARKERS (RURAL AND URBAN APPLICATIONS)
34	DETAIL FOR PAVEMENT MARKING (INTERSTATE & MULTI-LANE APPLICATIONS)

LIST OF STANDARDS

STANDARD NO.	NAME OF STANDARD
000001-06	STANDARD SYMBOLS, ABBREVIATIONS AND PATTERNS
001006	DECIMAL OF AN INCH AND OF A FOOT
701306-03	LANE CLOSURE, 2L, 2W, SLOW MOVING OPERATIONS DAY ONLY FOR SPEEDS > 45MPH
701311-03	LANE CLOSURE, 2L. 2W, MOVING OPERATIONS - DAY ONLY
701400-08	APPROACH TO LANE CLOSURE, FREEWAY/EXPRESSWAY
701406-09	LANE CLOSURE, FREEWAY/EXPRESSWAY, DAY OPERATIONS ONLY
701411-09	LANE CLOSURE, MULTILANE, AT ENTRANCE OR EXIT RAMP, FOR SPEEDS 2 45 MPH
701421-07	LANE CLOSURE, MULTILANE, DAY OPERATIONS ONLY, FOR SPEEDS 2 45 MPH TO 55 MPH
701426-07	LANE CLOSURE, MULTILANE, INTERMITTENT OR MOVING OPERATION, FOR SPEEDS > 45 MPH
701456-03	PARTIAL EXIT RAMP CLOSURE FREEWAY/EXPRESSWAY
701701-09	URBAN LANE CLOSURE, MULTILANE INTERSECTION
701901-04	TRAFFIC CONTROL DEVICES
780001-05	TYPICAL PAVEMENT MARKINGS

STATE OF ILLINOIS
DEPARTMENT OF TRANSPORTATION

INDEX OF SHEETS & LIST OF STANDARDS

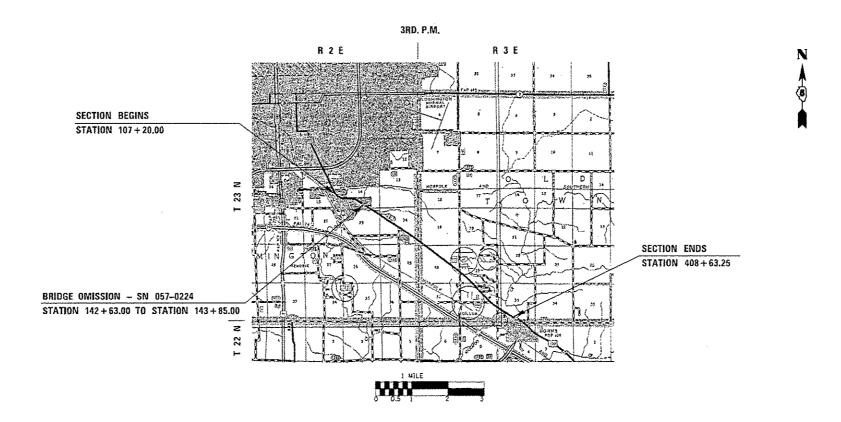
ADT

LOCATION MAP #1 US 150 FROM DOWNS TO WOODRIG **MCLEAN COUNTY**

LOCATION #1 F, A. U. 6406 (US 150) FROM DOWNS TO WOODRIG

AVERAGE ADT : WOODRIG RD - TOWANDA BARNES RD = 4650

TOWANDA BARNES - DOWNS RD =



GROSS LENGTH = 30,143.25 FT. = 5.709 MILES NET LENGTH = 30,021.25 FT. = 5.686 MILES

	FILE NAME =	USER NAME = seembesef	DESIGNED	•	REVISED	-
1	o:\p=_=ark\p=1dar\coombass!\d842}545\78	B19-sht-plan.dgn	DRAWN	-	REVISED	-
1		PLOT SCALE * 49.8888 '/ in.	CHECKED		REVISED	-
- 1		21.07.00TS - 1/27/2016	DATE	_	DEVISED	-

STATE OF ILLINOIS DEPARTMENT OF TRANSPORTATION

		**MCLEAN & P	PIATT COUNTS	ES	
	F.A. RTE.	SECTION	COUNTY	TOTAL	S
LOCATION MAP #1	VAR.		**	34	-
	+D5 CRACK	& JOINT SEAL 2015-2	CONTRAC	T NO.	70
SCALE: N/A SHEET NO. 1 OF 1 SHEETS STA. TO STA.		ILLINOIS FED. A	10 PROJECT		

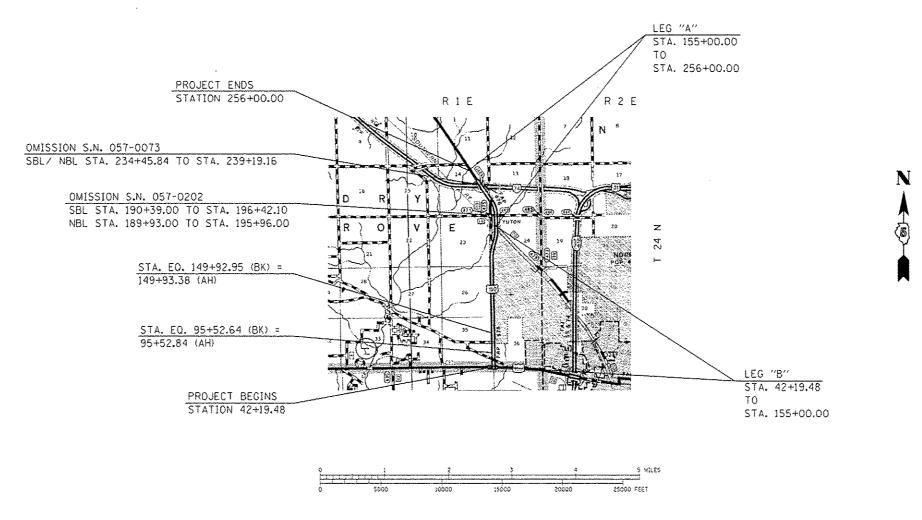
ADT

LOCATION #2 FAP 676 (US 150)

FROM IL -9 NORTH TO 1-74

LEG A LEG B AVERAGE ADT 6300 4350

LOCATION MAP #2 US 150 MITSUBISHI AVENUE FROM IL 9 NORTH TO 1-74 MCLEAN COUNTY



GROSS LENGTH = 21,379.89 FEET = 4.049 MILES NET LENGTH = 20,303,57 FEET = 3.845 MILES

**MCLEAN & PIATT COUNTIES

SECTION

COUNTY TOTAL SHEE NO.

DESIGNED -REVISED -FILE NAME = leedmeep = 3MAK RSEV STATE OF ILLINOIS DRAWN REVISED -**LOCATION MAP #2** VAR. - 34 4
-D5 CRACK & JOINT SEAL 2015-2 CONTRACT NO. 70B19 PLOT SCALE = 42.0000 '/ in. CHECKED -REVISED -DEPARTMENT OF TRANSPORTATION PLOT DATE = 1/27/2015 DATE REVISED SHEET NO. 1 OF 1 SHEETS STA. TO STA.

ADT

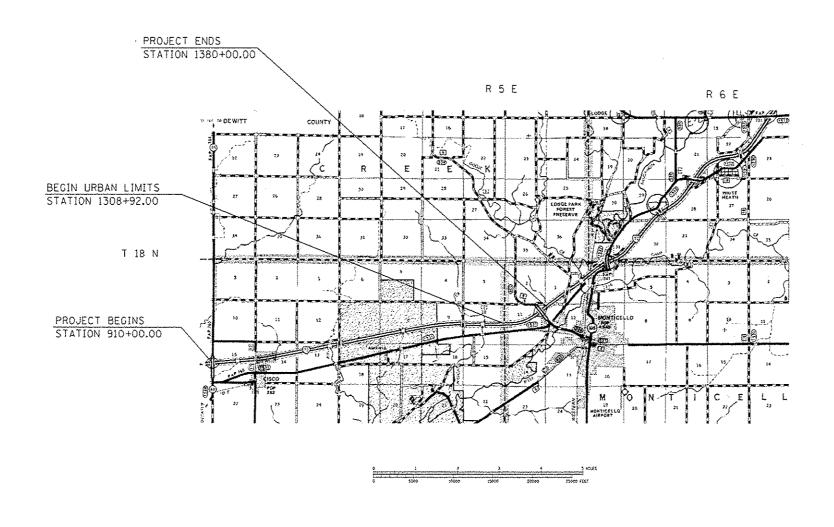
LOCATION #3 FAI 72 (1 72)

LOCATION MAP #3

I- 72 FROM MACON COUNTY EAST TO BRIDGE ST AT MONTICELLO PIATT COUNTY

FROM MACON CO. LINE EAST TO BRIDGE ST

AVERAGE ADT = 10500



TOTAL LENGTH OF SECTION & PROJECT = 47,000.00 FEET = 8.902 MILES NET LENGTH OF SECTION & PROJECT = 47,000.00 FEET = 8.902 MILES

**MCLEAN & PLATT COUNTIES

FILE NAME =	USER NAME = poorbeest	DESIGNED -	REVISED -			F.A. SECTION	COUNTY TOTAL SHEET
ct\px_vork\pvidot\coanbesif\d8421545\72	319-wht-plandgn	DRAWN -	REVISED -	STATE OF ILLINOIS	LOCATION MAP #3	VAR.	34 5
	PLOT SCALE = 40.0000 '/ in.	CHECKED -	REVISED ~	DEPARTMENT OF TRANSPORTATION		*D5 CRACK & JOINT SEAL 2015-2	CONTRACT NO. 70B19
	PLOT DATE * 1/27/2015	DATE -	REVISED -		SCALE: N/A SHEET NO. 1 OF 1 SHEETS STA. TO STA.	` <u> </u>	AID PROJECT
**							

GENERAL NOTES

G.N. 100

ENGLISH UNITS OF MEASUREMENT SHALL GOVERN OVER AND SUPERSEDE ANY METRIC UNITS SHOWN IN THIS CONTRACT. WHERE INCLUDED, METRIC UNITS ARE FOR INFORMATION ONLY.

G.N. 100A

ELECTRONIC FILES AND/OR ELECTRONIC SURVEY INFORMATION INCLUDING CADD FILES WILL NOT BE AVAILABLE TO THE CONTRACTOR.

G.N.-107.12A

RAILROAD PROTECTIVE LIABILITY INSURANCE IS NOT INCLUDED IN THIS CONTRACT. ALL ROUT AND SEAL OPERATIONS SHALL STOP AT THE RAILROAD RIGHT-OF-WAY LINE UNLESS THE RAILROAD RIGHT-OF-WAY LINE IS LESS THAN 25.0 FEET FROM THE RAILROAD TRACKS THEN THE ROUT AND SEAL OPERATIONS SHALL STOP 25.0 FEET FROM THE RAILROAD TRACKS. THE RAILROAD RIGHT-OF-WAY LINE SHALL BE DETERMINED IN THE FIELD BY THE RESIDENT ENGINEER.

G.N. 451 (SPECIAL)

THE INTENT OF THIS PROJECT IS TO ONLY BLOW OUT AND SEAL THE LONGITU DINAL JOINTS & CRACKS (I.E. - NO ROUTING). THE TRANSVERSE CRACKS WILL BE ROUTED AND SEALED AS DESCRIBED AT EACH LOCATION LISTED IN THIS NOTE. ANY CHANGES TO THE INTENT OF ROUTING AND SEALING OPERATIONS SHALL BE APPROVED IN ADVANCE BY THE ENGINEER.

LOCATIONS SHALL BE DONE IN THE NUMERICAL ORDER GIVEN IN THE PLANS.

THE FOLLOWING APPLICATION RATES WERE USED TO CALCULATE MATERIAL FOR SEALING JOINTS AND CRACKS AT ALL LOCATIONS:

LONGITUDINAL (OR NON-ROUTED) = 0.2 LBS / LINEAR FOOT TRANSVERSE (OR ROUTED) = 0.4 LBS / LINEAR FOOT

ALL PCC BRIDGE DECKS AND PAVEMENTS ARE TO BE OMISSIONS. BRIDGE DECKS WITH HMA OVERLAYS ARE TO BE SEALED ONLY (NO ROUTING).

LOCATION #1 - US ROUTE 150 IN MCLEAN COUNTY FROM DOWNS TO WOODRIG

1) LONGITUDINAL JOINTS AND CRACKS EQUAL TO OR GREATER THAN 1/4" IN WIDTH ALONG CENTER LINE, TURN LANES, EDGE OF PAVEMENT / SHOULDERS AND OTHER PAVING JOINTS (AS DIRECTED BY THE ENGINEER) SHALL BE SEALED.
2) LONGITUDINAL CRACKS WITHIN THE MARKED LANES SHALL NOT BE SEALED.
3) LONGITUDINAL PAVING JOINTS, PARALLEL TO THE MAINLINE, AT SIDE ROADS AND ENTRANCES SHALL BE SEALED AS NEEDED. ALL OTHER CRACKS AT THESE LOCATIONS ARE TO BE OMITTED.

4) LONGITUDINAL JOINTS WITH DOUBLE CRACKS ALONG THE CENTERLINE OR ALONG THE EDGE OF PAVEMENT / SHOULDER SHALL BE SEALED AS NEEDED.
5) TRANSVERSE CRACKS EQUAL TO OR GREATER THAN 1/4" IN WIDTH SHALL BE ROUTED AND SEALED.

APPROXIMATE QUANTITIES AT THIS LOCATION:
LONGITUDINAL: 30,043 FOOT
TRANSVERSE: 9,832 FOOT
SEALER: 9,941 POUNDS

LOCATION #2 - US ROUTE 150 (MITSUBISHI AVENUE) IN MCLEAN COUNTY FROM IL 9 NORTH TO 1-74

1) LONGITUDINAL JOINTS AND CRACKS EQUAL TO OR GREATER THAN 1/4" IN WIDTH ALONG CENTER LINE, TURN LANES, EDGE OF PAVEMENT / SHOULDERS AND OTHER PAVING JOINTS (AS DIRECTED BY THE ENGINEER) SHALL BE SEALED.
2) LONGITUDINAL CRACKS WITHIN THE MARKED LANES SHALL NOT BE SEALED.
3) LONGITUDINAL PAVING JOINTS, PARALLEL TO THE MAINLINE, AT SIDE ROADS AND ENTRANCES SHALL BE SEALED AS NEEDED. ALL OTHER CRACKS AT THESE LOCATIONS ARE TO BE OMITTED.

4) LONGITUDINAL JOINTS WITH DOUBLE CRACKS ALONG THE CENTERLINE OR ALONG THE EDGE OF PAVEMENT / SHOULDER SHALL BE SEALED AS NEEDED.
5) TRANSVERSE CRACKS EQUAL TO OR GREATER THAN 1/4" IN WIDTH SHALL BE ROUTED AND SEALED.

APPROXIMATE QUANTITIES AT THIS LOCATION:
LONGITUDINAL: 67,337 FOOT
TRANSVERSE: 30,452 FOOT
SEALER: 25,648 POUNDS

LOCATION *3 - 1-72 IN PIATT COUNTY FROM MACON COUNTY LINE TO BRIDGE ST. INTERCHANGE AT MONTICELLO

1) LONGITUDINAL JOINTS AND CRACKS EQUAL TO OR GREATER THAN 1/4" IN WIDTH ALONG CENTER LINE, TURN LANES, EDGE OF PAVEMENT / SHOULDERS AND OTHER PAVING JOINTS (AS DIRECTED BY THE ENGINEER) SHALL BE SEALED.
2) LONGITUDINAL CRACKS WITHIN THE MARKED LANES SHALL NOT BE SEALED.
3) LONGITUDINAL PAVING JOINTS, PARALLEL TO THE MAINLINE, AT SIDE ROADS AND ENTRANCES SHALL BE SEALED AS NEEDED. ALL OTHER CRACKS AT THESE LOCATIONS ARE TO BE OMITTED.

4) LONGITUDINAL JOINTS WITH DOUBLE CRACKS ALONG THE CENTERLINE OR ALONG THE EDGE OF PAVEMENT / SHOULDER SHALL BE SEALED AS NEEDED.
5) TRANSVERSE CRACKS EQUAL TO OR GREATER THAN 1/4" IN WIDTH SHALL BE ROUTED AND SEALED.

APPROXIMATE QUANTITIES AT THIS LOCATION:

LONGITUDINAL: 42,648 (URBAN) + 239.352 (RURAL) = 282,000 FOOT TRANSVERSE: 4,700 (URBAN) + 12,250 (RURAL) = 16,950 FOOT SEALER: 10,410 (URBAN) + 52,770 (RURAL) = 63,180 POUNDS

**MCLEAN & PIATT COUNTIES

DESIGNED -REVISED -COUNTY TOTAL SHEE SHEETS NO. FILE NAME = USER NAME = coombesel DRAWN REVISED STATE OF ILLINOIS **GENERAL NOTES** VAR. PLOT SCALE = 40.2000 1/ 10 CHECKED -REVISED DEPARTMENT OF TRANSPORTATION -D5 CRACK & JOINT SEAL 2015-2 CONTRACT NO. 70819 REVISED . SHEET 1 OF 1 SHEETS STA. TO STA. PLCT DATE = 1/27/2015 DATE

BRANCE AND

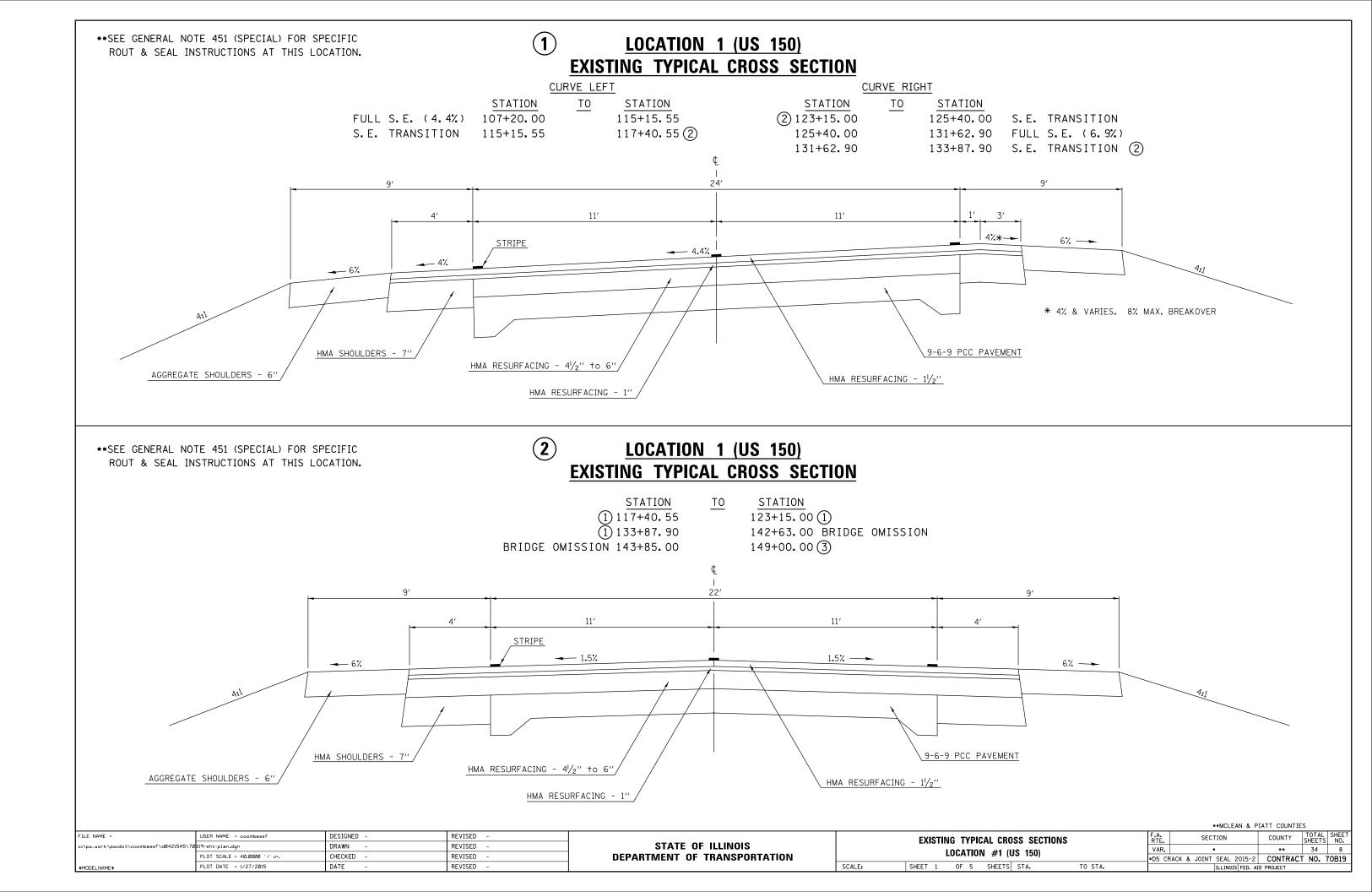
SUMMARY OF QUANTITIES

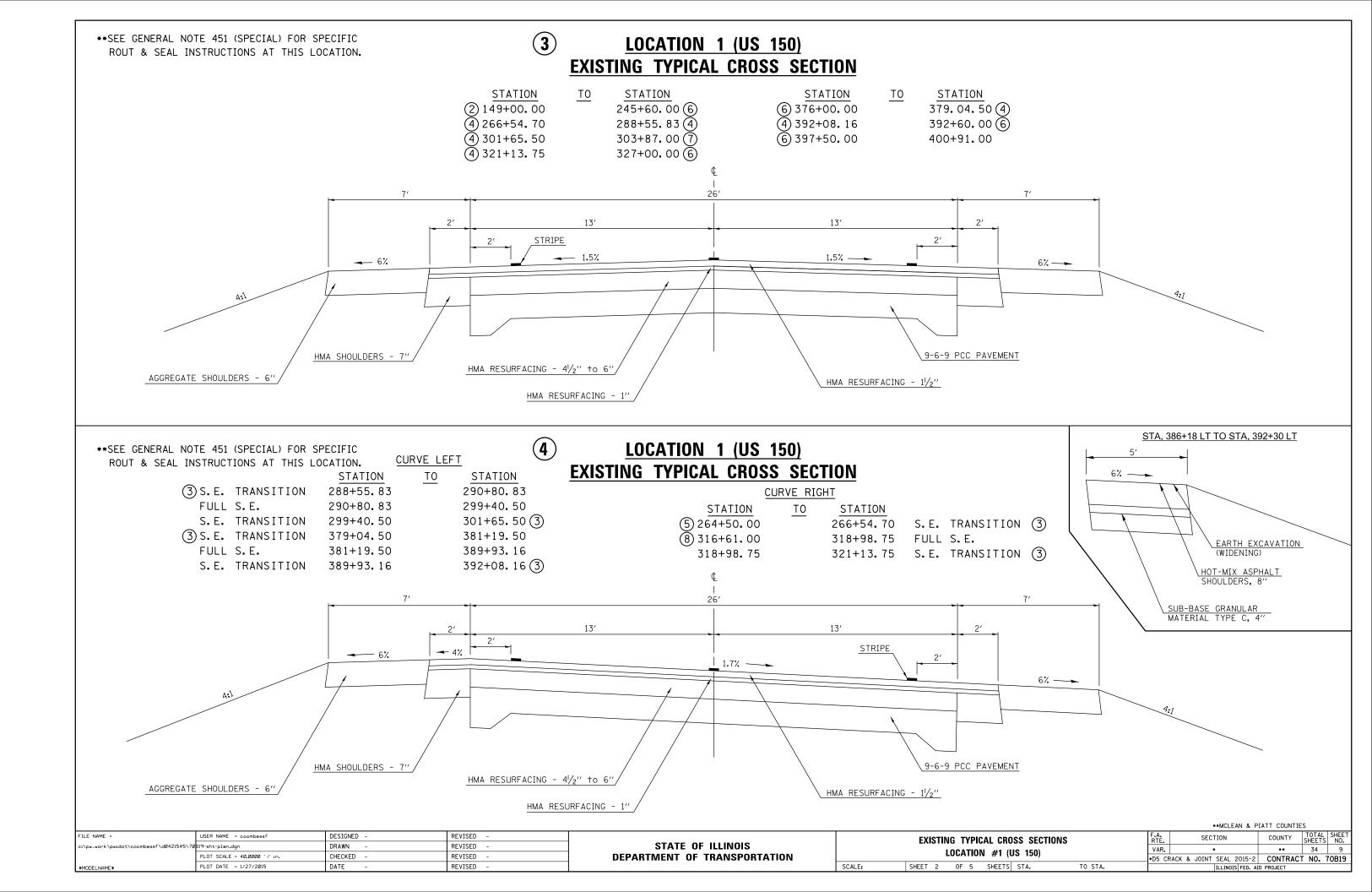
				2	C	*	3
		LOCATION	OF WORK	LOCATION	LOCATION	LOCA	TION
				#1	#2	2	3
		COUNTY		MCLEAN	MCLEAN	PI	VTT
				FAU 6406	FAP 676	FA]	72
				(US 150)	(US 150)	I-	72
				URBAN	RURAL	RURAL	URBAN
		FUNDING	BREAKOUT	100% STATE	100% STATE	100%	STATE
		CONSTRU	CTION CODE	0005	0005	00	05
CODE NO	ITEM DESCRIPTION	UNIT	TOTAL				
 45100100	CRACK ROUTING (PAVEMENT)	FOOT	57,234.0	9,832.0	30.452.0	12,250.0	4,700.0
 45100200	CRACK FILLING	POUND	98,769.0	9,941.0	25.648.0	52,770.0	10,410.0
 		ATT				2	
 67100100	MOBILIZATION	L SUM	1.0	0.2	0.2	0.4	0.2
 70100310	TRAFFIC CONTROL AND PROTECTION, STANDARD 701421	L SUM	1.0		1.0		
 70100420	TRAFFIC CONTROL AND PROTECTION, STANDARD 701411	EACH	8.0			4.0	4.0
 70100460	TRAFFIC CONTROL AND PROTECTION, STANDARD 701306	L SUM	1.0	1.0			
70100700	TRAFFIC CONTROL AND PROTECTION, STANDARD 701406	L SUM	i.O			0.7	0.3
 70100825	TRAFFIC CONTROL AND PROTECTION, STANDARD 701456	L SUM	1.0		A Commission of the Commission	0.5	0.5
 70102635	TRAFFIC CONTROL AND PROTECTION, STANDARD 701701	L SUM	1.0		1.0		
78001110	PAINT PAVEMENT MARKING - LINE, 4	FOOT	47,845,0	7,511.0	16.834.0	19,946.0	3,554.0
 X7010410	SPEED DISPLAY TRAILER	CAL MO	1.0			0.7	0.3
 X7015005	CHANGEABLE MESSAGE SIGN	CAL DA	6.0			3.0	3.0

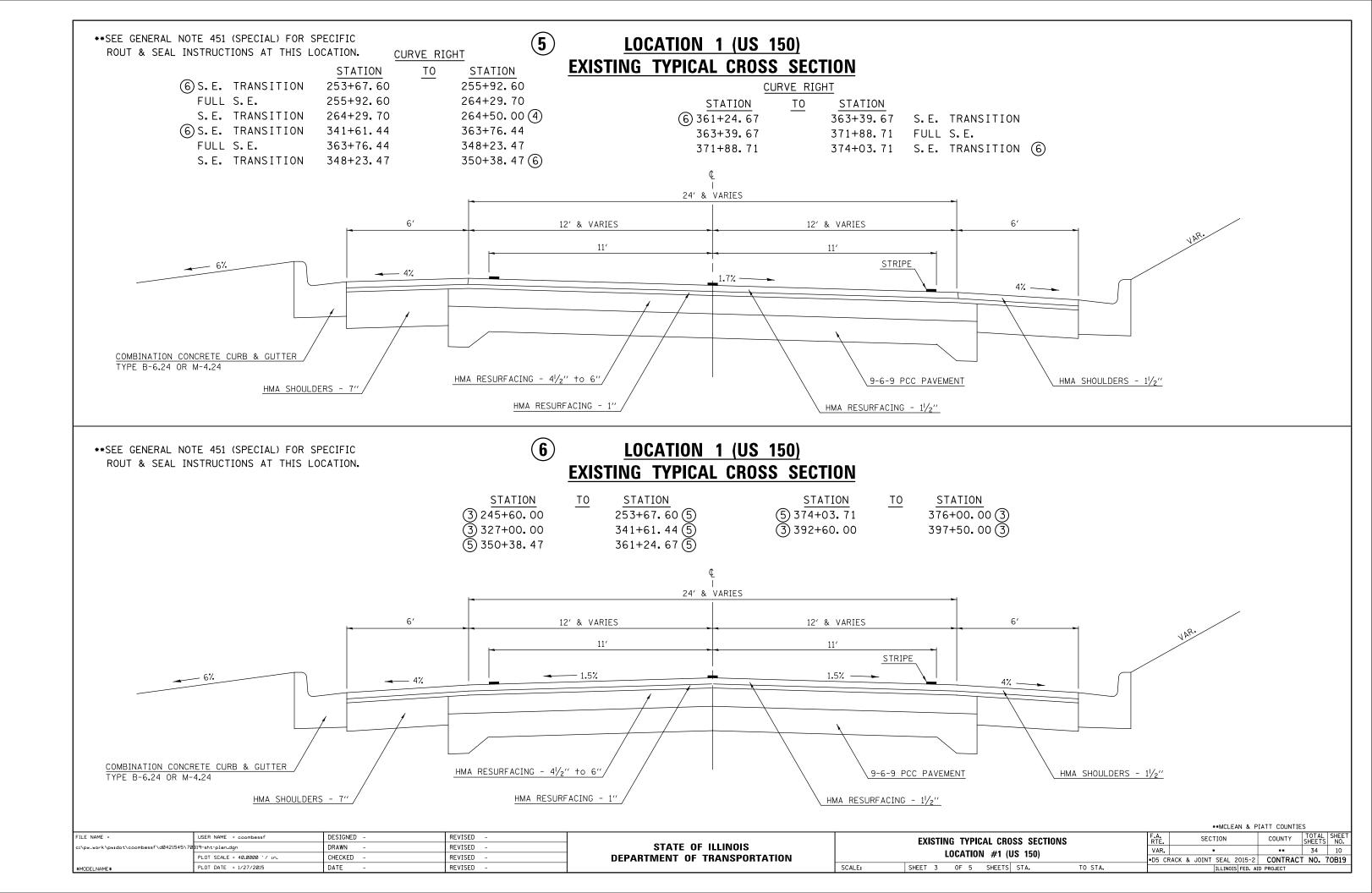
11

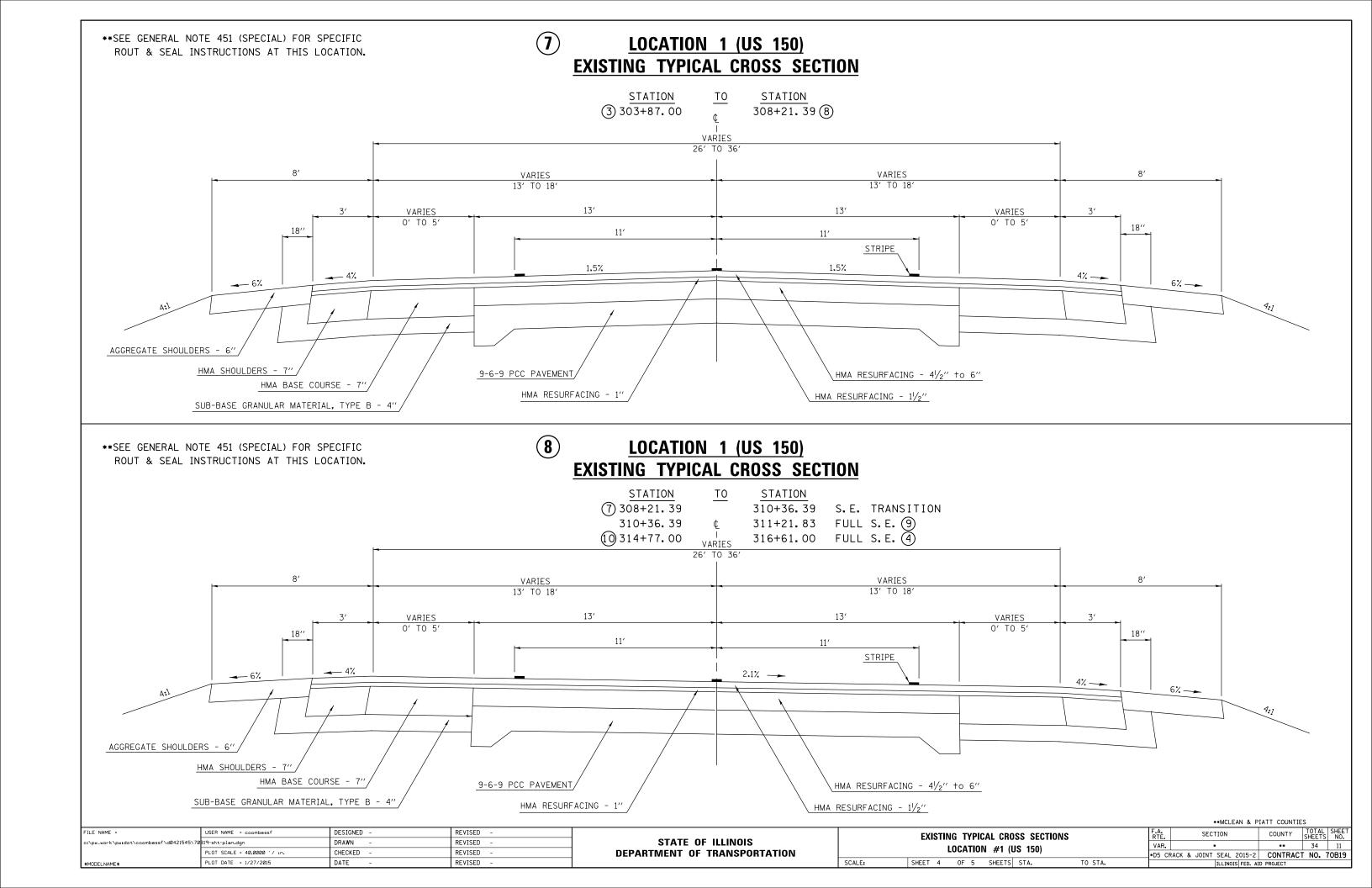
* SPECIALTY ITEM

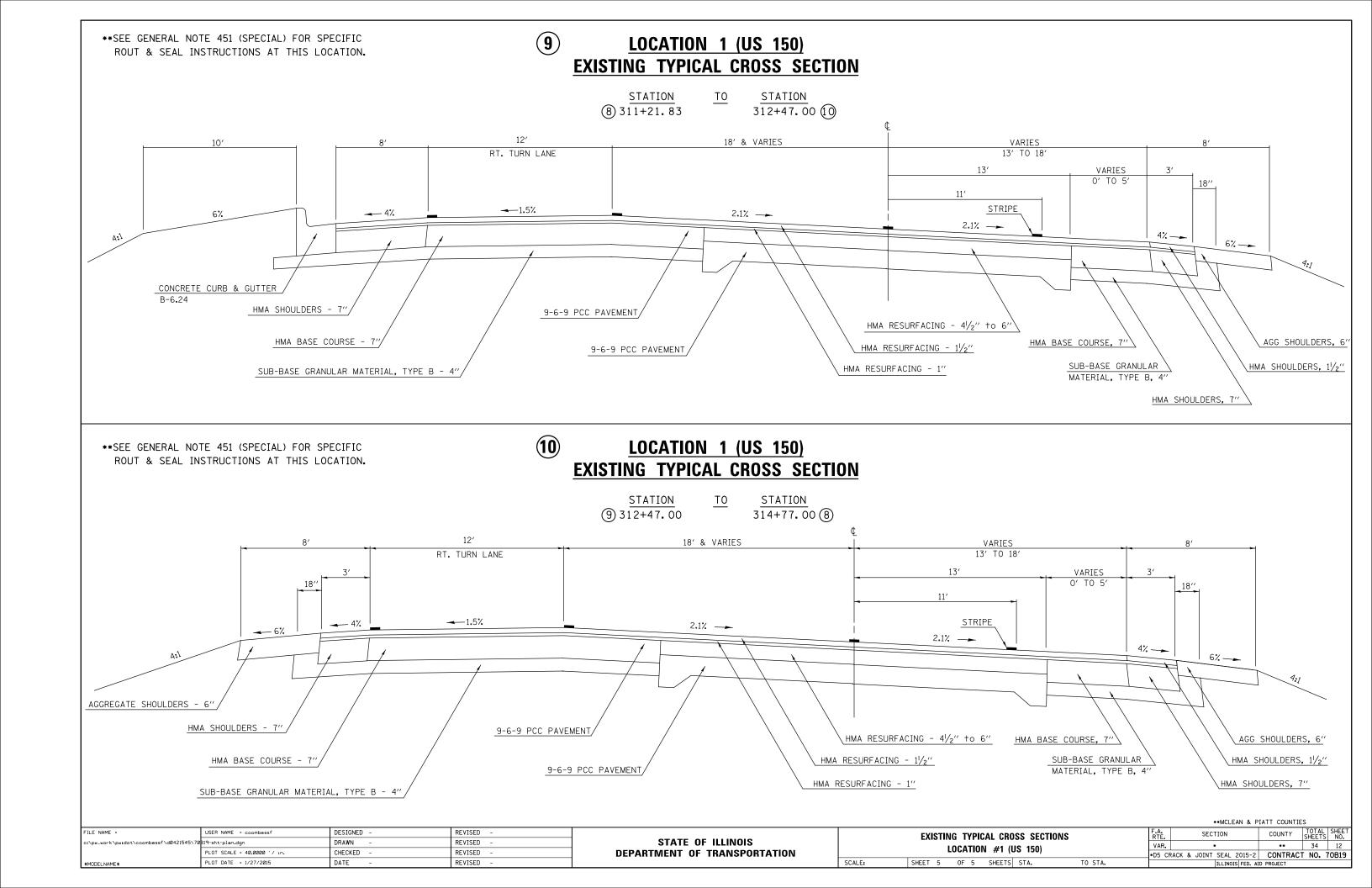
- 1								**MCCCMI4 & F	iwii comanis	<u>, </u>	
1	FILE NAME =	USER NAME = coomboost	DESIGNED -	REVISED -			F.A. RTF	SECTION .	COUNTY	TOTAL	SHEET
	cr\p=_work\px1dot\coonbasef\d@421545\7@	B19-sht-plan.dgn	DRAWN ~	REVISED -	STATE OF ILLINOIS	SUMMARY OF QUANTITIES	VAR.	•	**	34	7
		PLOT SCALE = 40,0000 1/ 25,	CHECKED ~	REVISED -	DEPARTMENT OF TRANSPORTATION		•DS CRACK & JO	DINT SEAL 2015-	CONTRAC	T NO. 7	OB19
1	#MCDELNAME#	PLOT DATE = 1/27/2015	DATE -	REVISED -		SCALE: N/A SHEET 1 OF 1 SHEETS STA, TO STA.		ILLINDIS FED.	AJD PROJECT		~~~~~

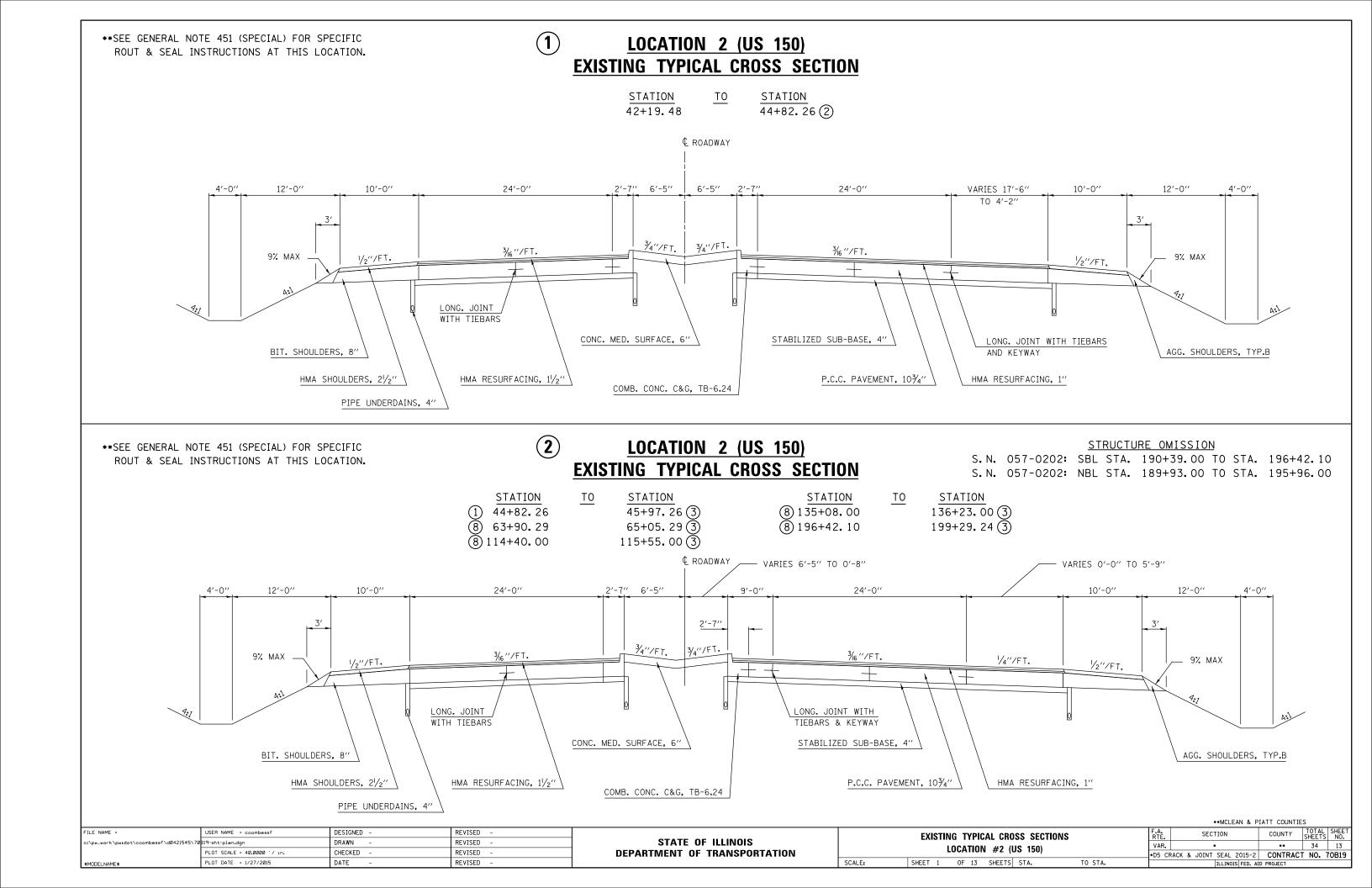


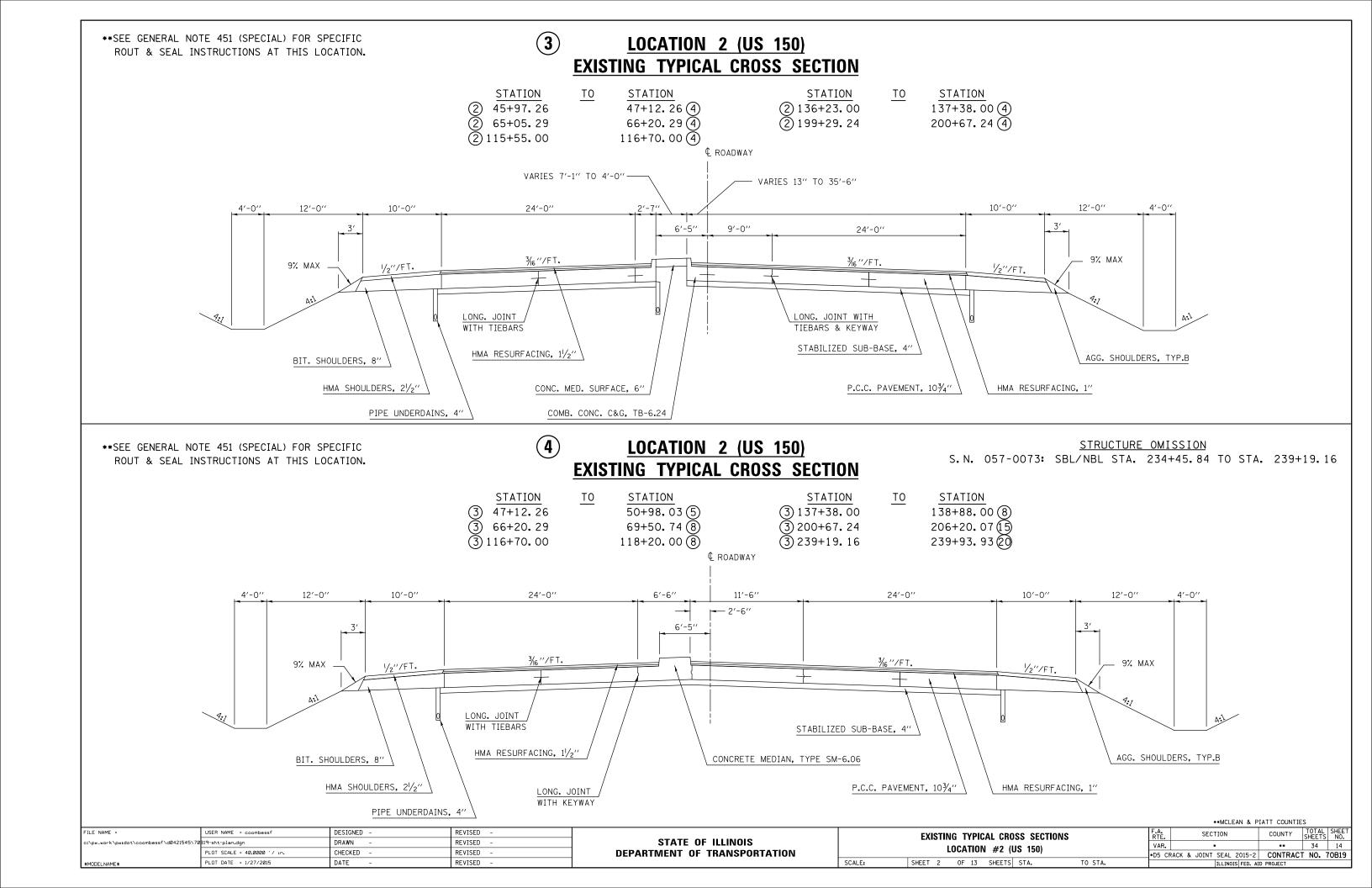


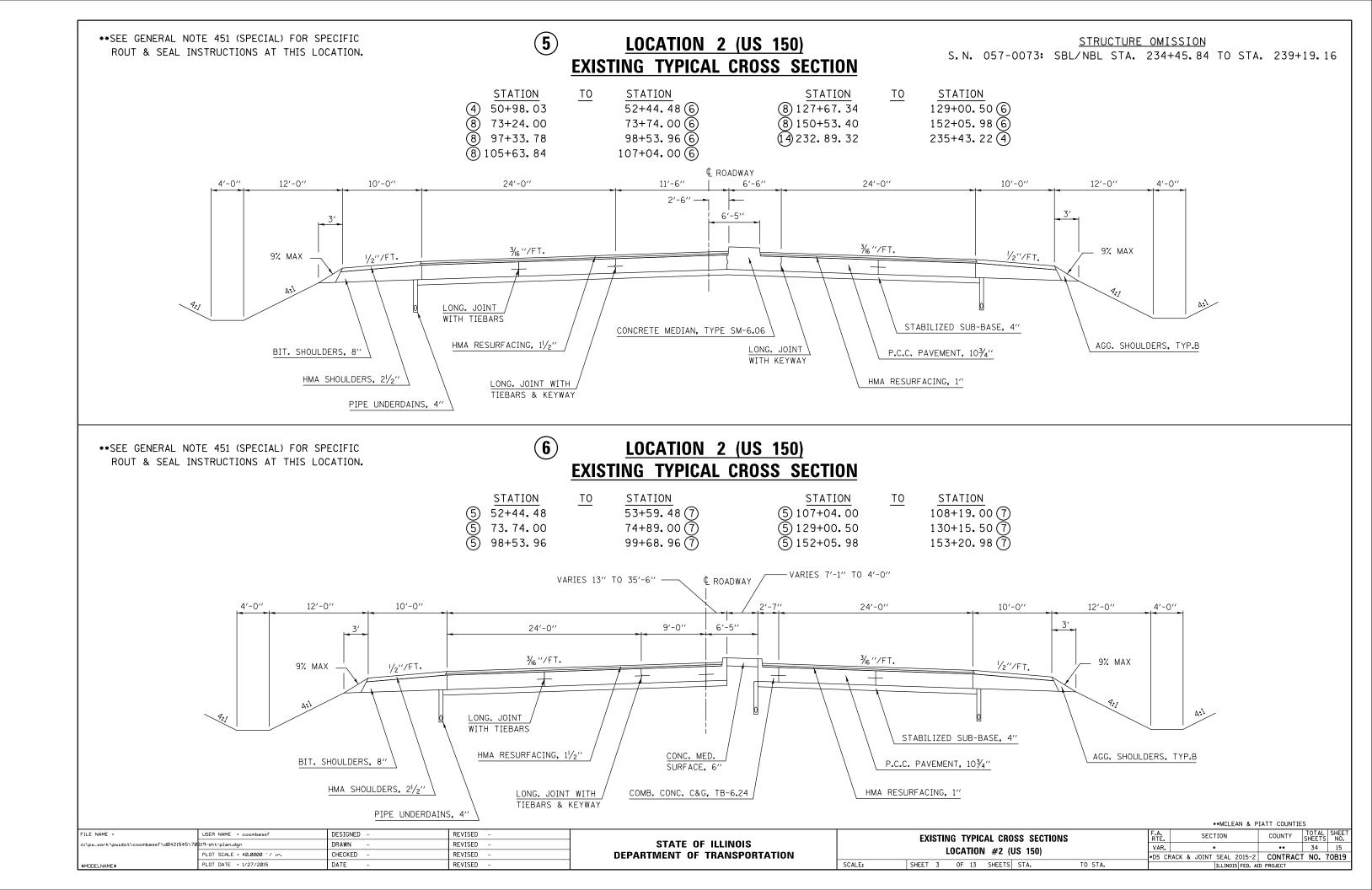


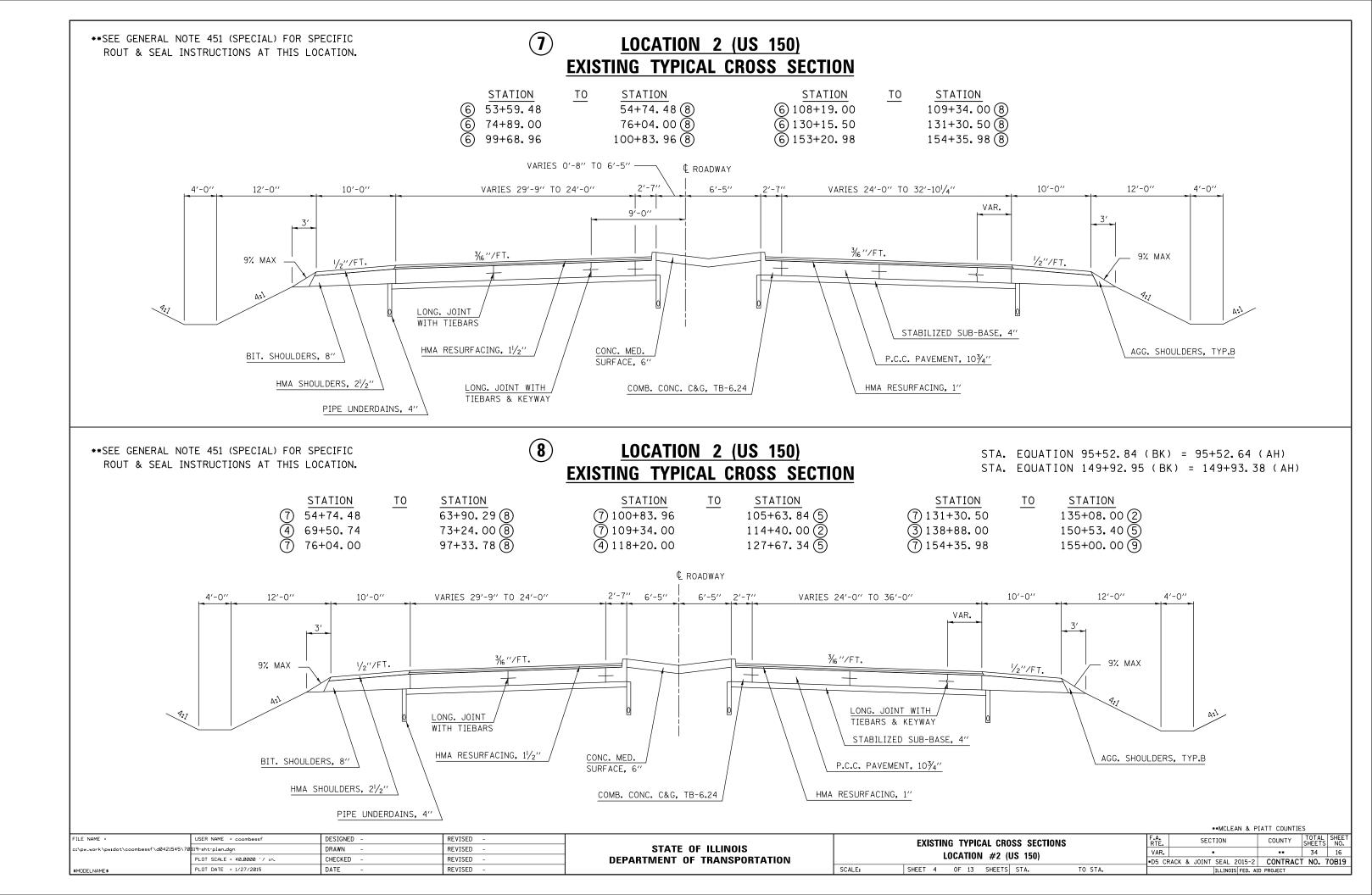


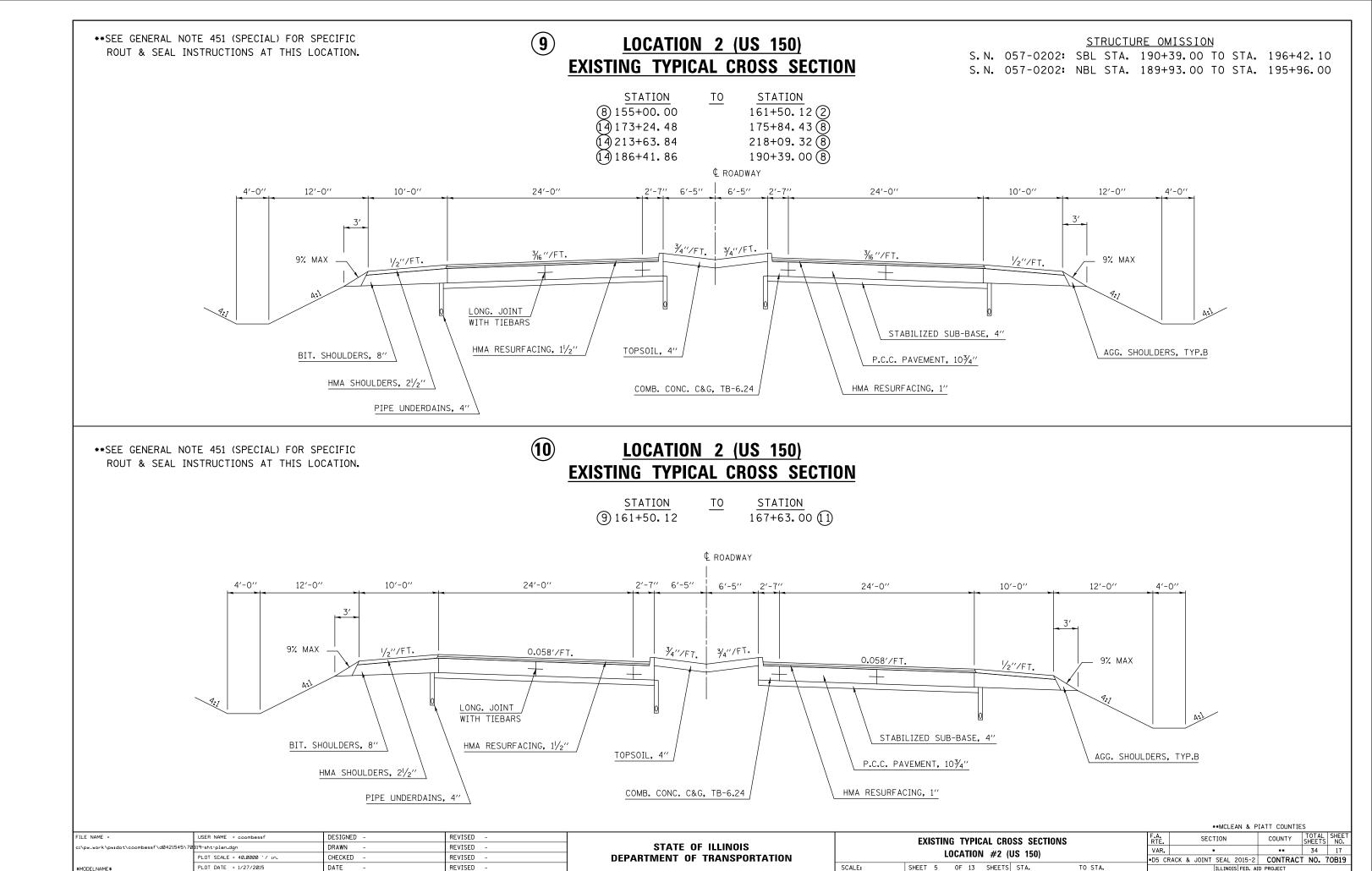


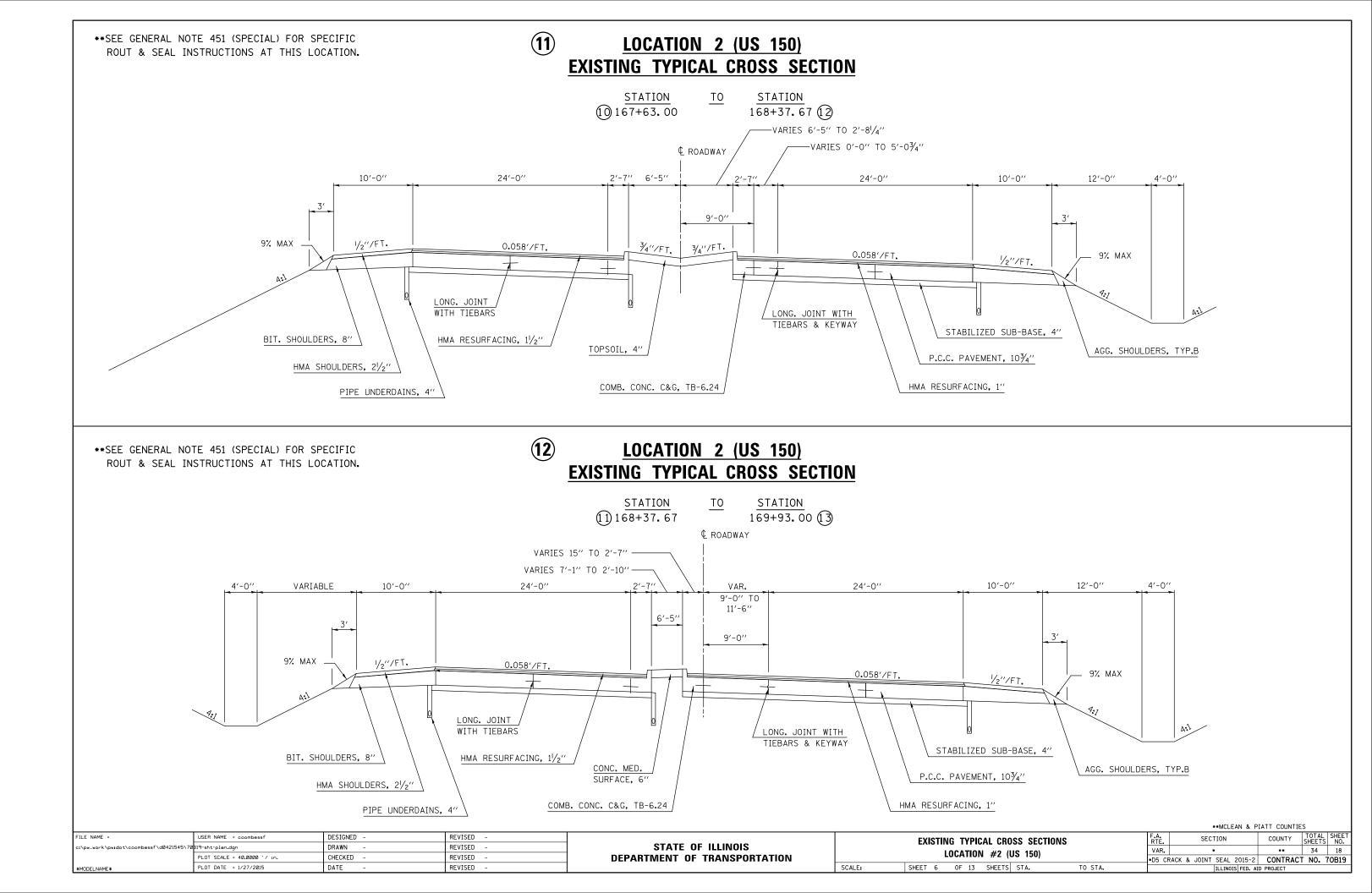


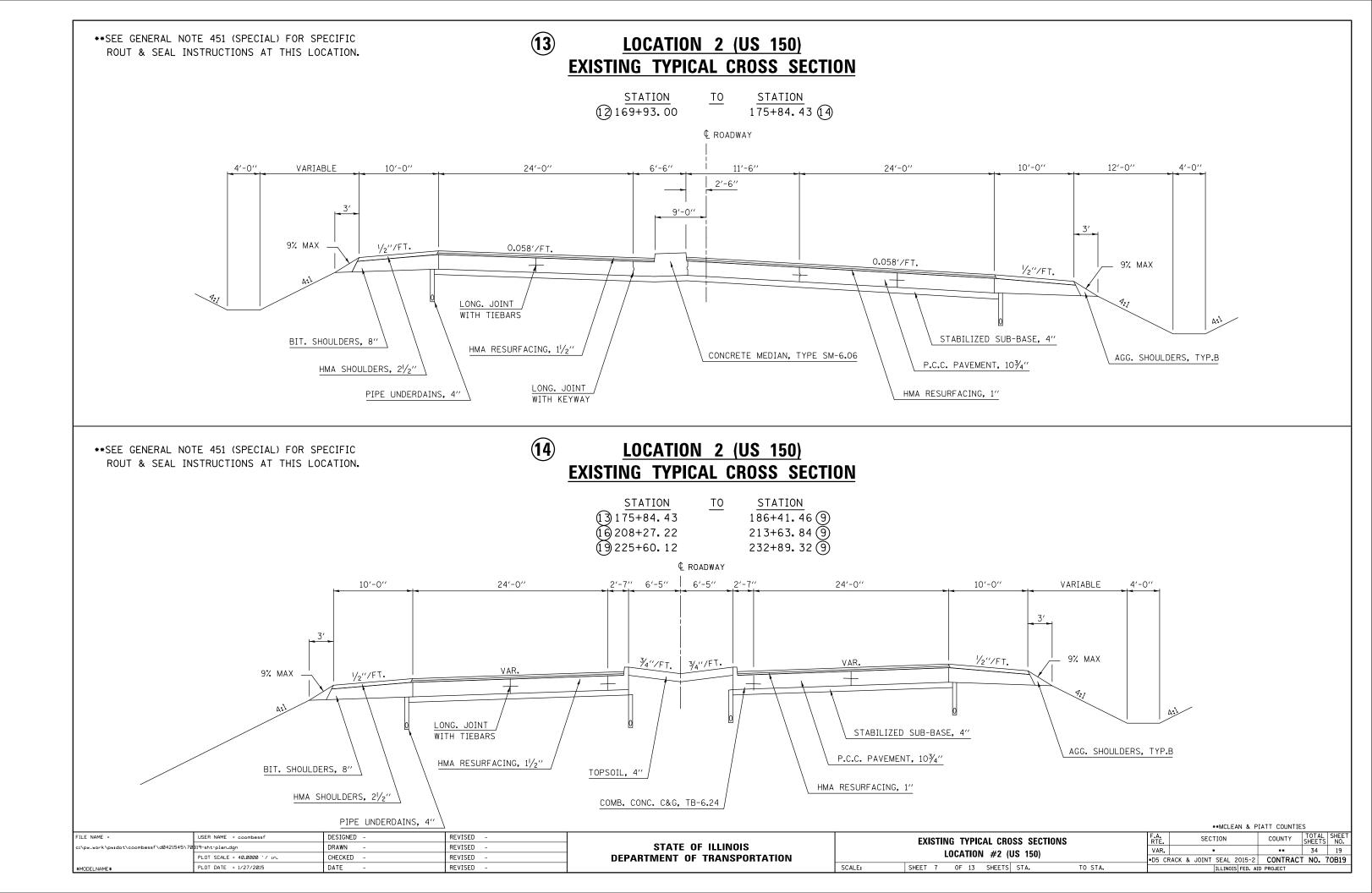


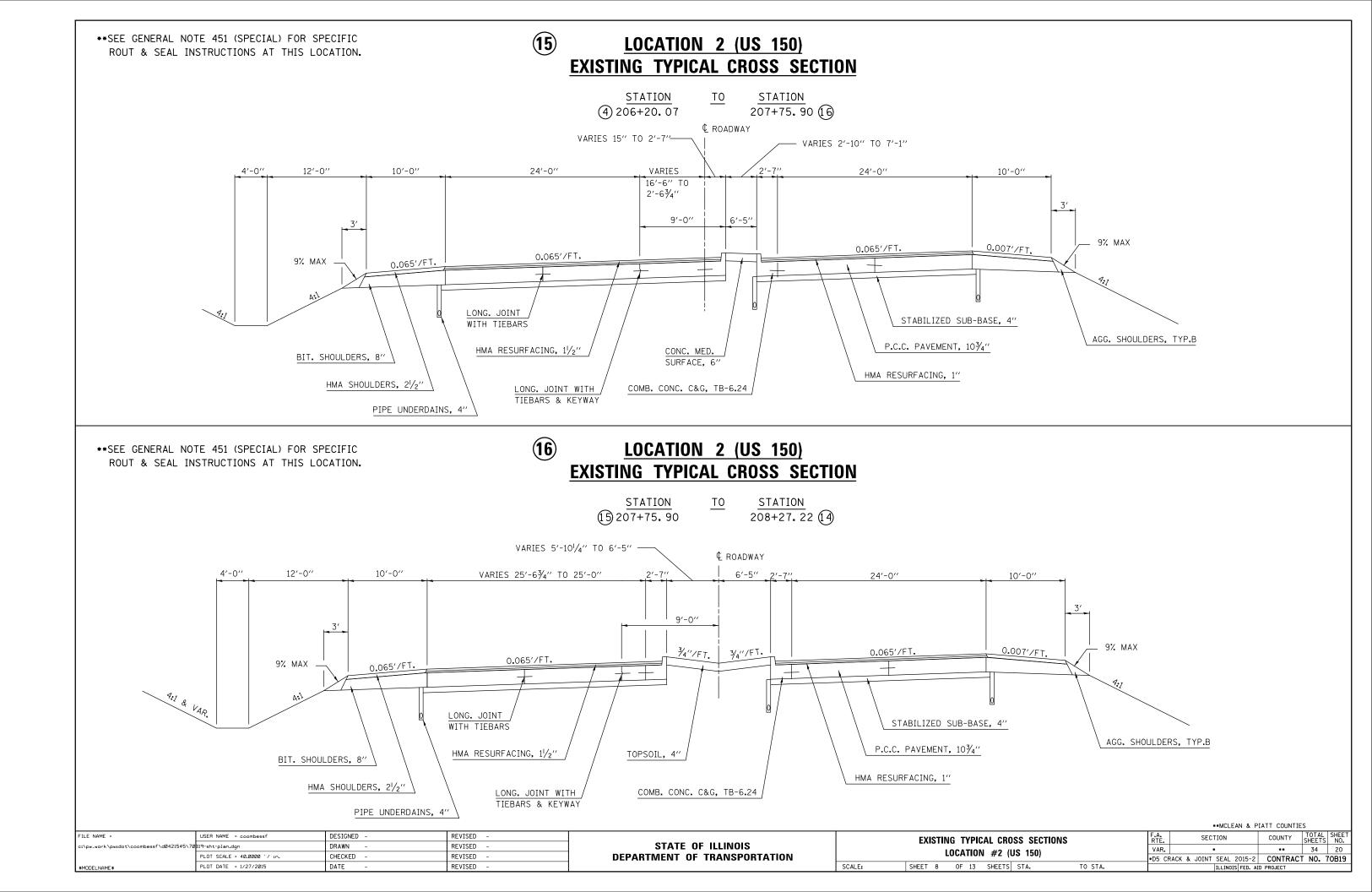


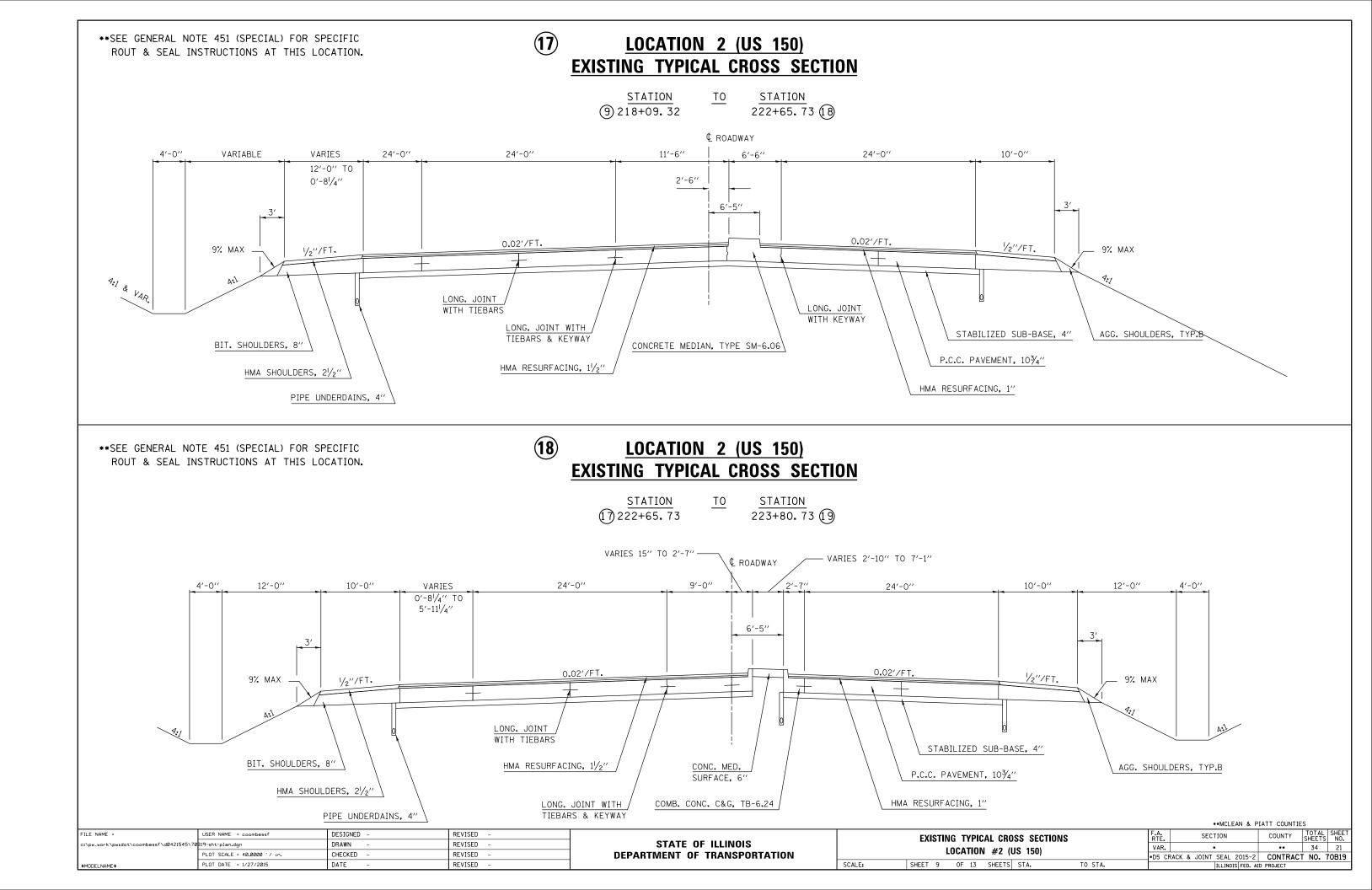


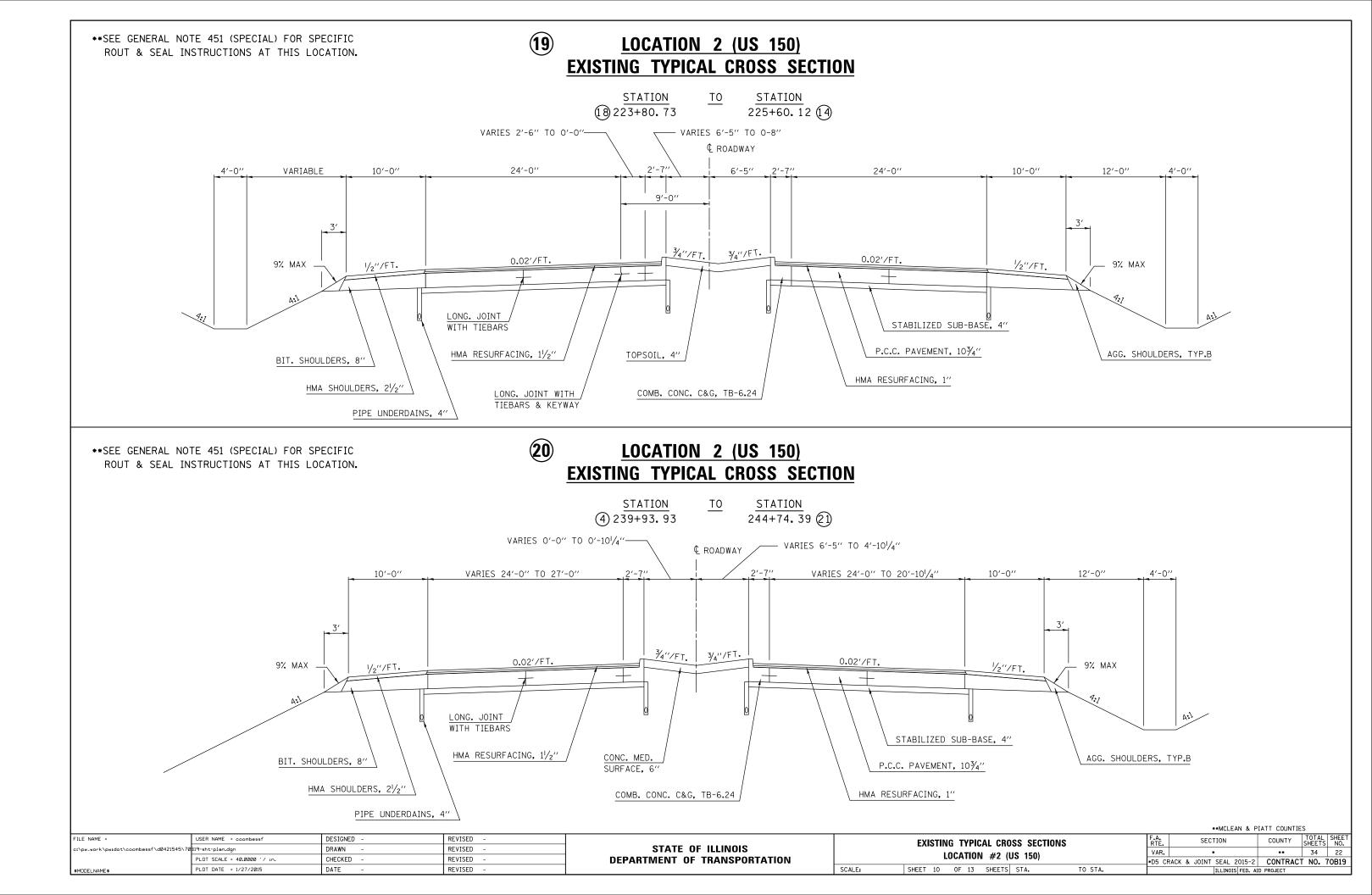


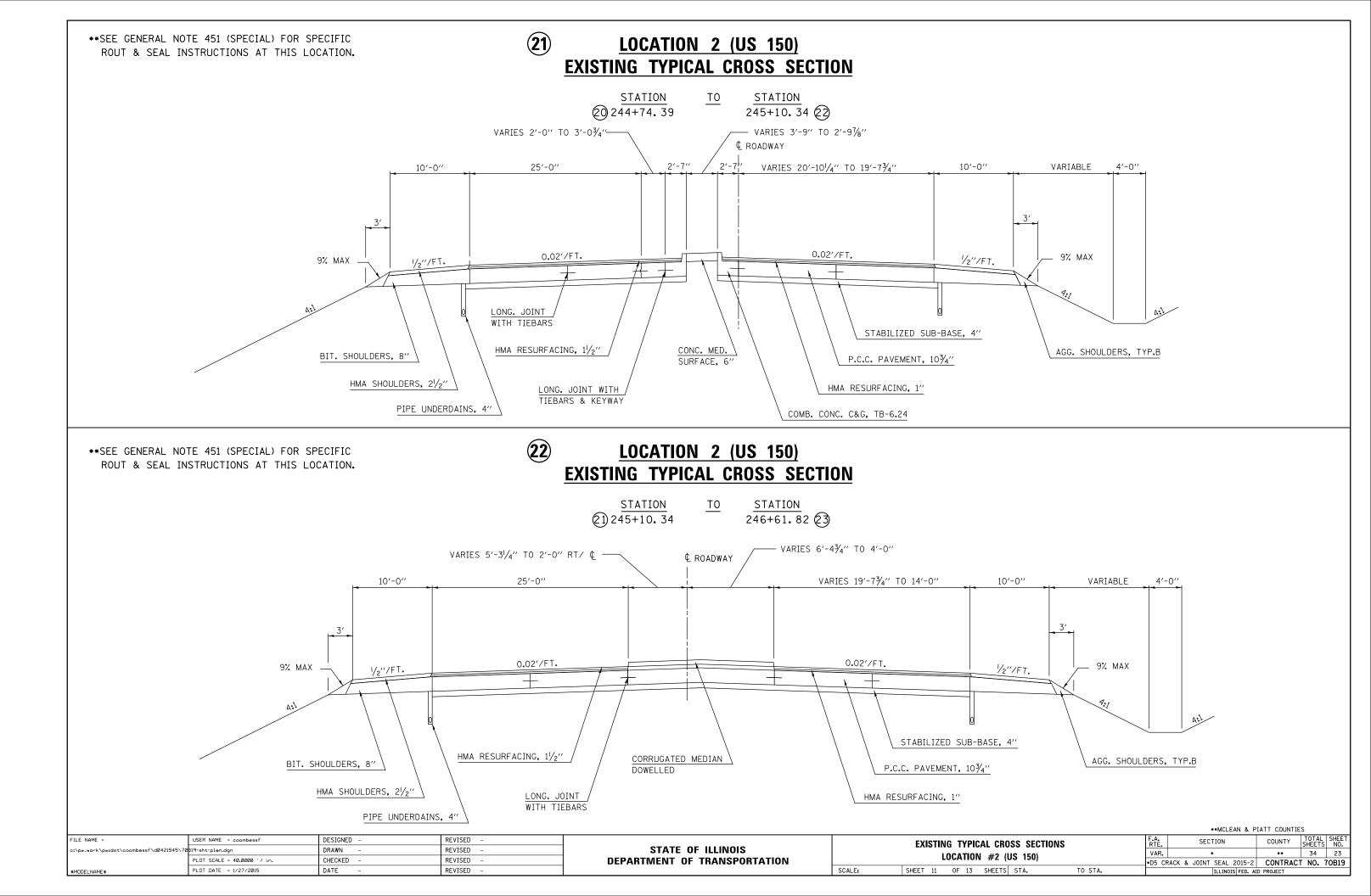










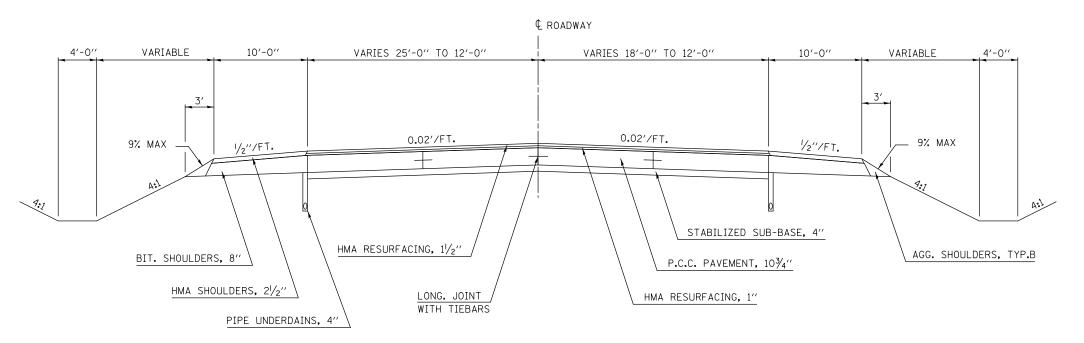


**SEE GENERAL NOTE 451 (SPECIAL) FOR SPECIFIC ROUT & SEAL INSTRUCTIONS AT THIS LOCATION.



LOCATION 2 (US 150) EXISTING TYPICAL CROSS SECTION

<u>STATION</u> <u>TO</u> <u>STATION</u> 250+75.11 24



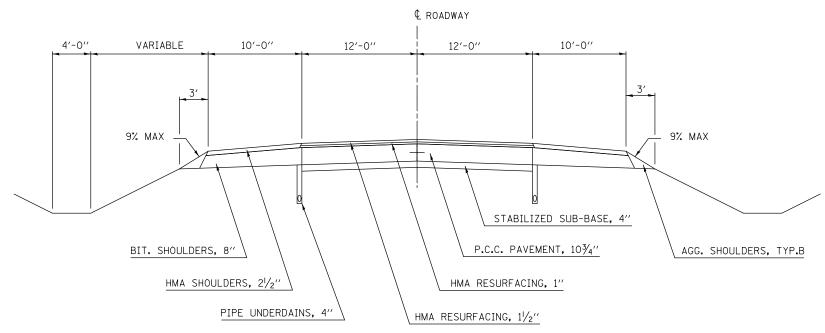
**SEE GENERAL NOTE 451 (SPECIAL) FOR SPECIFIC ROUT & SEAL INSTRUCTIONS AT THIS LOCATION.



LOCATION 2 (US 150) EXISTING TYPICAL CROSS SECTION

STATION (23) 250+75. 11 TO STATION 256+00.00

**MCLEAN & PIATT COUNTIES



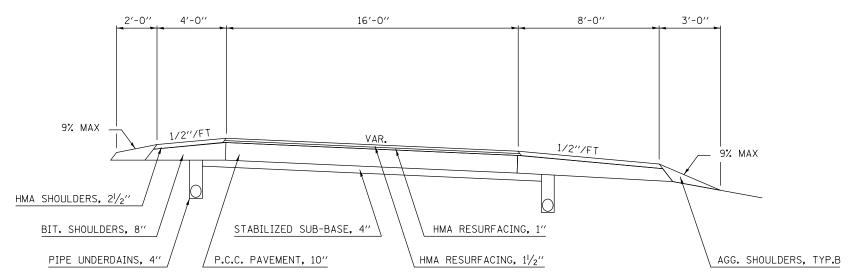
FILE NAME = DESIGNED -REVISED USER NAME = coombessf **EXISTING TYPICAL CROSS SECTIONS** STATE OF ILLINOIS 19-sht-plan.dan DRAWN REVISED VAR. LOCATION #2 (US 150) CHECKED REVISED **DEPARTMENT OF TRANSPORTATION** *D5 CRACK & JOINT SEAL 2015-2 CONTRACT NO. 70B19 SCALE: SHEET 12 OF 13 SHEETS STA. TO STA. PLOT DATE = 1/27/2015 DATE REVISED

**SEE GENERAL NOTE 451 (SPECIAL) FOR SPECIFIC ROUT & SEAL INSTRUCTIONS AT THIS LOCATION.

25

LOCATION 2 (I-74 & US 150) EXISTING TYPICAL CROSS SECTION

STATION	TO	STATION			
0+00.00	_	7+61.00	(RAMP	A)	
7+43.00		22+67.30	(RAMP	B)	
0+00.00		5+92.00	(RAMP	C)	
7+62.00		22+73.93	(RAMP	D)	



**MCLEAN & PIATT COUNTIES

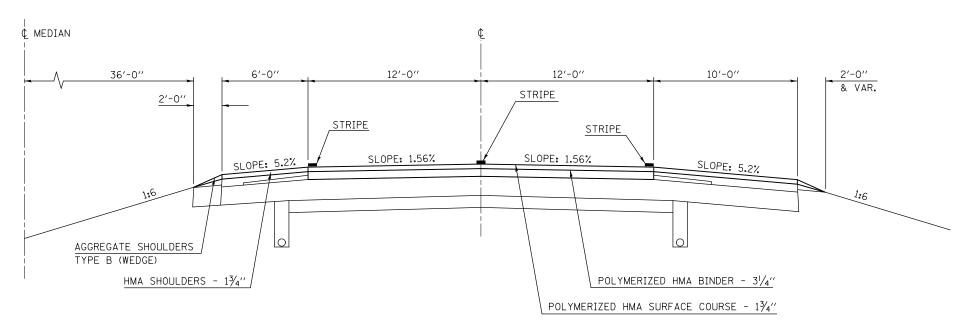
FILE NAME =	USER NAME = coombessf	DESIGNED -	REVISED -			EXISTING TYPICAL CROSS SECTIONS		F.A.	SECTION	COUNTY	TOTAL SH	1EET
c:\pw_work\pwidot\coombessf\d0421545\70	319-sht-plan.dgn	DRAWN -	REVISED -	STATE OF ILLINOIS				VAR.	*	**	34	25
	PLOT SCALE = 40.0000 ' / in.	CHECKED -	REVISED -	DEPARTMENT OF TRANSPORTATION		LOCATION #2 (US 150)		*D5 CRACK	& JOINT SEAL 2015-	2 CONTRAC	T NO. 70	B19
\$MODELNAME\$	PLOT DATE = 1/27/2015	DATE -	REVISED -		SCALE:	SHEET 13 OF 13 SHEETS STA. TO ST	TA.		ILLINOIS FED.	AID PROJECT		-

**SEE GENERAL NOTE 451 (SPECIAL) FOR SPECIFIC ROUT & SEAL INSTRUCTIONS AT THIS LOCATION.

1 LOCATION 3 (I–72) EXISTING TYPICAL CROSS SECTION

 STATION
 IO
 STATION

 910+00.00
 965+00.00



EASTBOUND F.A.I. 72 SHOWN, TYPICAL FOR WESTBOUND F.A.I. 72

**SEE GENERAL NOTE 451 (SPECIAL) FOR SPECIFIC ROUT & SEAL INSTRUCTIONS AT THIS LOCATION.

2 <u>LOCATION 3 (I–72)</u> EXISTING TYPICAL CROSS SECTION

IO


STATION

1210+00.00 965+00.00 ¢ MEDIAN 44'-0'' 24'-0" 12'-0'' <u>12'-</u>0'' 2'-0'' 10'-0" 2'-0'' STRIPE STRIPE STRIPE SLOPE: 1.5% SLOPE: 1.5% SLOPE: 6.25% SLOPE: 6.25% 1:4 & VAR. AGGREGATE SHOULDERS POLYMERIZED HMA BINDER - 21/4" TYPE B (WEDGE) HMA SHOULDERS - 13/4" POLYMERIZED HMA SURFACE COURSE - 13/4"

STATION

EASTBOUND F.A.I. 72 SHOWN, TYPICAL FOR WESTBOUND F.A.I. 72

						••MCLEAN & PI/	ATT COUNTIES
FILE NAME =	USER NAME = coombessf	DESIGNED -	REVISED -		EXISTING TYPICAL CROSS SECTIONS	F.A. SECTION	COUNTY TOTAL SHEET
c:\pw_work\pwidot\coombessf\d0421545\70	319-sht-plan.dgn	DRAWN -	REVISED -	STATE OF ILLINOIS		VAR. *	** 34 26
	PLOT SCALE = 40.0000 '/ in.	CHECKED -	REVISED -	DEPARTMENT OF TRANSPORTATION	LOCATION #3 (I–72)	*D5 CRACK & JOINT SEAL 2015-2	CONTRACT NO. 70B19
\$MODELNAME\$	PLOT DATE = 1/27/2015	DATE -	REVISED -		SCALE: N/A SHEET 1 OF 3 SHEETS STA. TO STA.	ILLINOIS FED. AID	



EASTBOUND OMISSIONS

STATION IO STATION

BRIDGE OMISSION 1279+32.96

1280+39.13

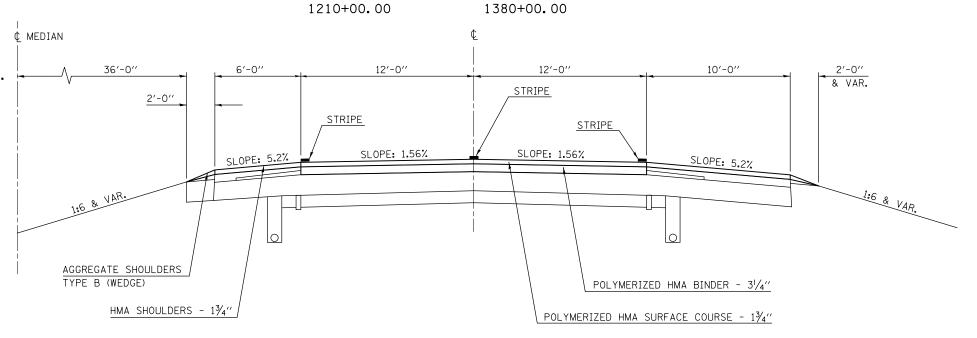
**SEE GENERAL NOTE 451 (SPECIAL) FOR SPECIFIC ROUT & SEAL INSTRUCTIONS AT THIS LOCATION.

1280+67.05 BRIDGE OMISSION

WESTBOUND OMISSIONS

1279+60.80

STATION IO STATION

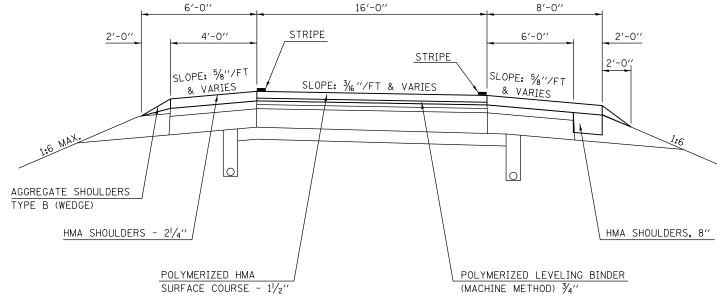


EASTBOUND F.A.I. 72 SHOWN, TYPICAL FOR WESTBOUND F.A.I. 72

**SEE GENERAL NOTE 451 (SPECIAL) FOR SPECIFIC ROUT & SEAL INSTRUCTIONS AT THIS LOCATION.

4) LOCATION 3 (I-72) **EXISTING TYPICAL CROSS SECTION** F.A.I. 72 & F.A.P. 760 (IL 48) INTERCHANGE RAMPS

STATION **STATION** RAMP A 100+23.81 124+75.90 RAMP B 200+00.00 219+18,02 RAMP C 300+23,81 324+75.90 RAMP D 400+00.00 419+13.02



EASTBOUND F.A.I. 72 SHOWN, TYPICAL FOR WESTBOUND F.A.I. 72

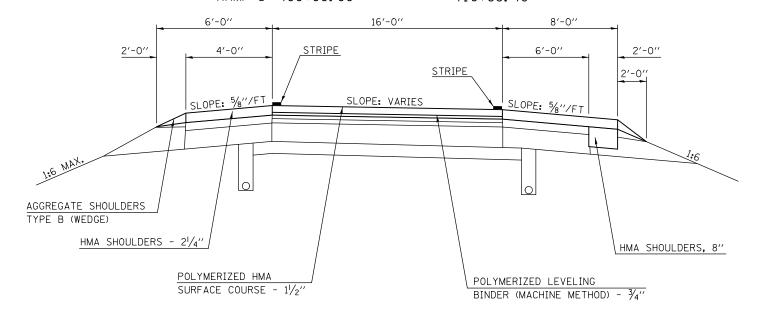
								••MCLEAN & PIA	ATT COUNTIE	<u>Z</u> S	
FILE NAME =	USER NAME = coombessf	DESIGNED -	REVISED -			EXISTING TYPICAL CROSS SECTIONS	F.A.	SECTION	COUNTY	TOTAL S	HEET
c:\pw_work\pwidot\coombessf\d0421545\70	319-sht-plan.dgn	DRAWN -	REVISED -	STATE OF ILLINOIS			VAR	*	**	34	27
	PLOT SCALE = 40.0000 ' / in.	CHECKED -	REVISED -	DEPARTMENT OF TRANSPORTATION		LOCATION #3 (I–72)	•D5	CRACK & JOINT SEAL 2015-2	CONTRAC	T NO. 70)B19
\$MODELNAME\$	PLOT DATE = 1/27/2015	DATE -	REVISED -		SCALE: N/A	SHEET 2 OF 3 SHEETS STA. TO STA.		ILLINOIS FED. AII			

**SEE GENERAL NOTE 451 (SPECIAL) FOR SPECIFIC ROUT & SEAL INSTRUCTIONS AT THIS LOCATION.

(5) LOCATION 3 (I-72) **EXISTING TYPICAL CROSS SECTION**

F.A.I. 72 & BRIDGE STREET INTERCHANGE RAMPS

ΙO <u>STATION</u> <u>STATION</u> RAMP A 101+19.88 124+11.52 RAMP B 200+00.00 219+88.42 RAMP C 300+00.00 324+11.52 RAMP D 400+00.00 419+88.40



**MCLEAN & PIATT COUNTIES
 F.A. RTE.
 SECTION
 COUNTY
 TOTAL SHEETS NO.

 VAR.
 •
 •
 34
 28

 •D5 CRACK & JOINT SEAL 2015-2
 CONTRACT NO. 70B19

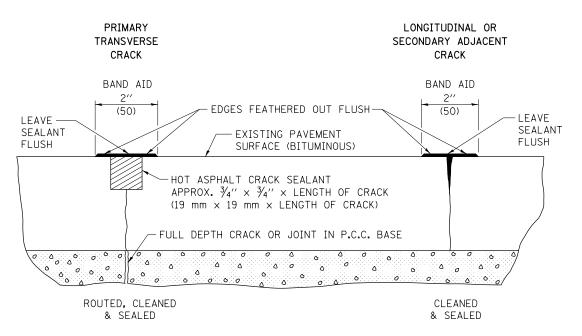
ILLINOIS FED. AID PROJECT

TO STA.

FILE NAME =	USER NAME = coombessf	DESIGNED -	REVISED -		EXISTING TYPICAL CROSS SECTIONS
c:\pw_work\pwidot\coombessf\d042l545\70	319-sht-plan.dgn	DRAWN -	REVISED -	STATE OF ILLINOIS	
	PLOT SCALE = 40.0000 '/ in.	CHECKED -	REVISED -	DEPARTMENT OF TRANSPORTATION	LOCATION #3 (I–72)
\$MODELNAME\$	PLOT DATE = 1/27/2015	DATE -	REVISED -		SCALE: N/A SHEET 3 OF 3 SHEETS STA.

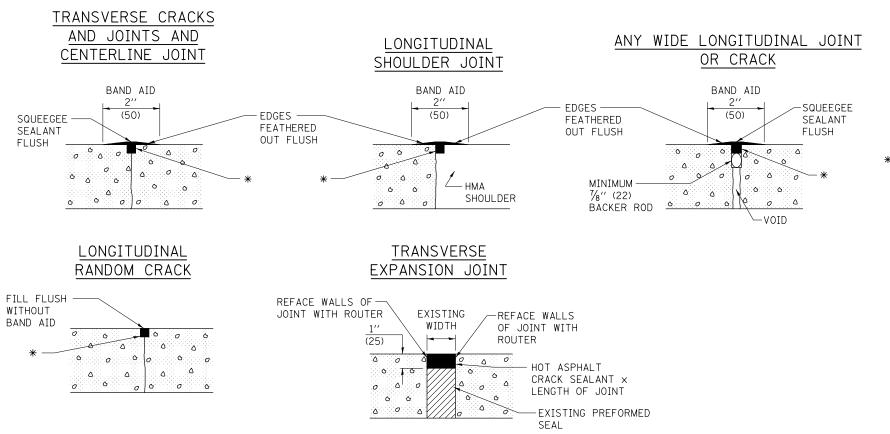
HMA PAVEMENT

(USE PAY ITEMS: 45100100 CRACK ROUTING (PAVEMENT)
AND 45100200 CRACK FILLING)



PCC PAVEMENT

(USE PAY ITEMS: 45200100 JOINT OR CRACK ROUTING (P.C.C. PAVEMENT & SHOULDER)
AND 45200300 JOINT OR CRACK FILLING)



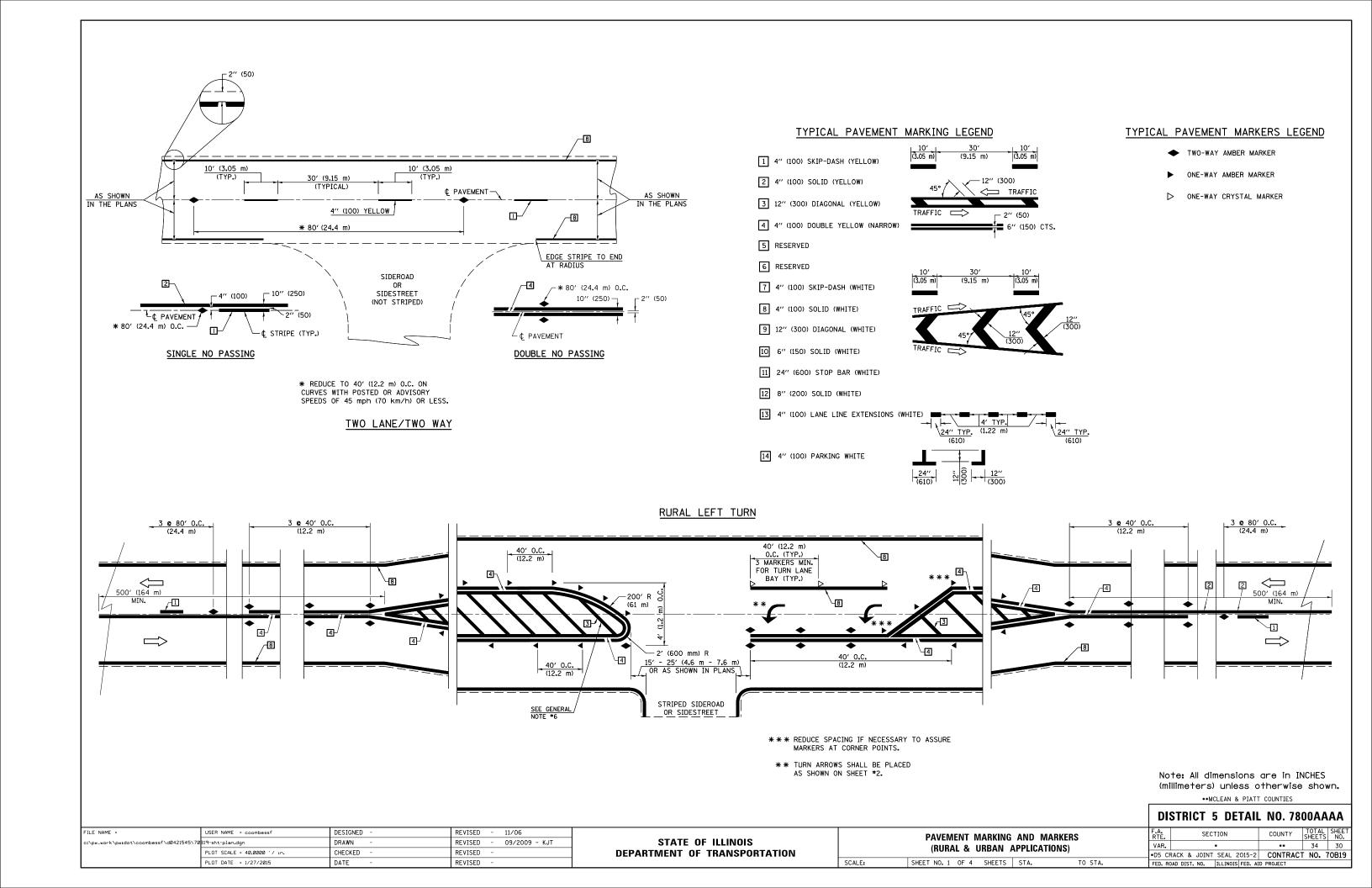
* HOT ASPHALT CRACK SEALANT APPROX. 3/4 " × 3/4 " × LENGTH OF CRACK. ACTUAL QUANTITY WILL VARY AS NEEDED FOR PRIMARY OR SECONDARY WORKING CRACK.

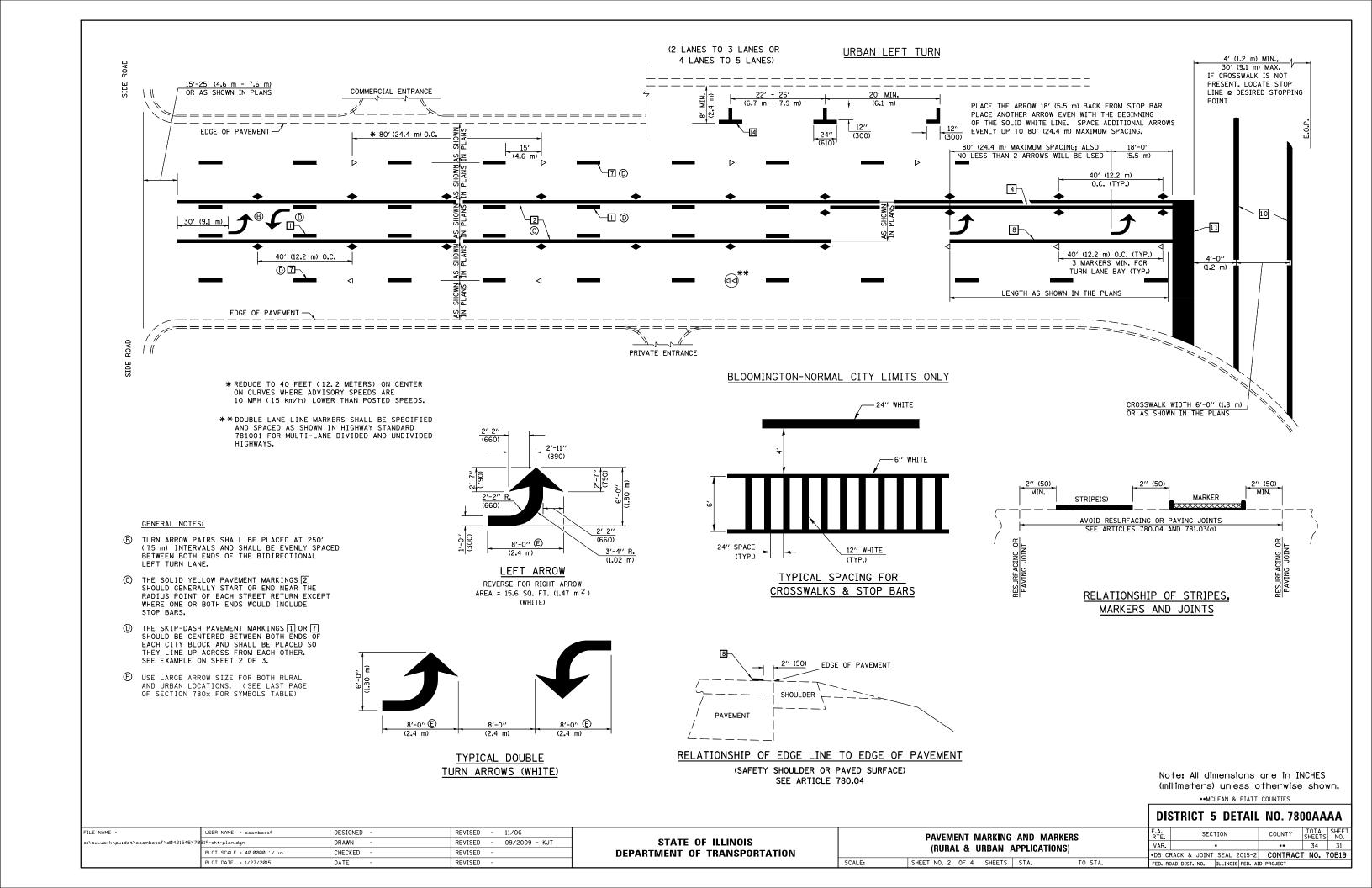
Note: All dimensions are in INCHES (millimeters) unless otherwise shown.

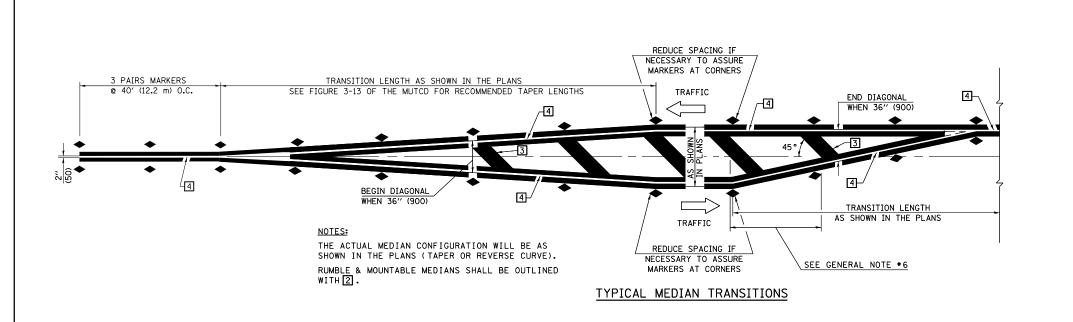
••MCLEAN & PIATT COUNTIES

DISTRICT 5 DETAIL NO. 45AAAAAA

ILE NAME =	USER NAME = coombessf	DESIGNED -	REVISED - 12/06						F.A.	SECTION	COUNTY	TOTAL	HEET
\pw_work\pwidot\coombessf\d0421545\70 <mark>8</mark> 19-sht-plan.dgn		DRAWN -	REVISED - 08/07	STATE OF ILLINOIS	CRACK AND JOINT SEALING			VAR.	*	**	34	29	
	PLOT SCALE = 40.0000 '/ in.	CHECKED -	REVISED - 12/08	DEPARTMENT OF TRANSPORTATION					*D5 CRAC	K & JOINT SEAL 2015-2	CONTRACT	F NO. 7)B19
	PLOT DATE = 1/27/2015	DATE -	REVISED -	SC	SCALE:	SHEET NO. 1 OF 1 SHEETS	STA.	TO STA.	FED. ROAD	DIST. NO. ILLINOIS FED. AII			

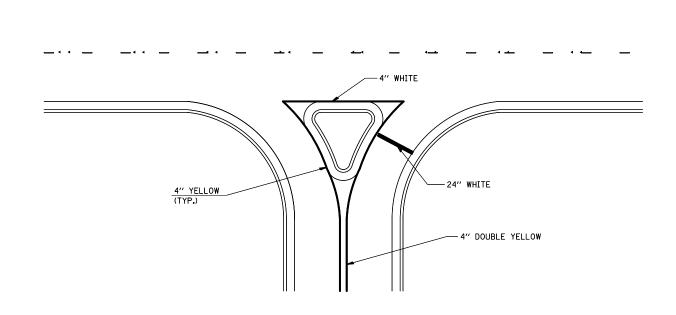




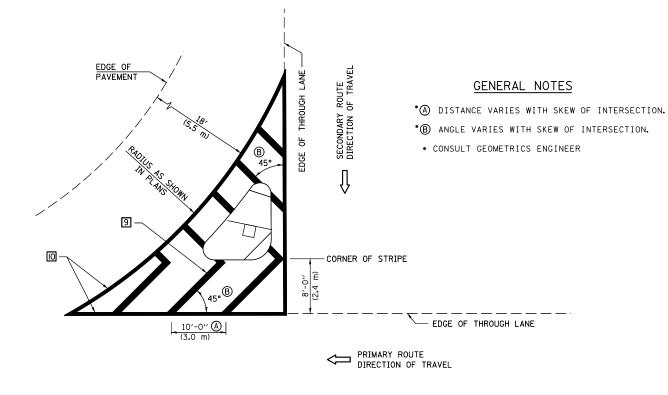


GENERAL NOTES

- 1. WHEN MEDIANS ARE PRESENT, PAVEMENT MARKINGS ARE TO BE PLACED ADJACENT TO MEDIANS.
- SOME OF THE INFORMATION INCLUDED WITH THIS DETAIL MAY NOT BE APPLICABLE TO THIS IMPROVEMENT.
- PAVEMENT MARKINGS ARE TO BE EXTENDED THROUGH OMISSIONS WHEN APPLICABLE.
- 4. A STRIPING KEY IS AVAILABLE ELSEWHERE AND SHALL BE SHOWN WHERE THE QUANTITIES ARE LISTED.
- 5. FINAL PAVEMENT MARKINGS SHALL BE IN PLACE PRIOR TO PLACING ANY RAISED REFLECTIVE PAVEMENT MARKERS.
- 6. THE FOLLOWING CRITERIA SHALL BE USED FOR SELECTING THE DIAGONAL PAVEMENT MARKING SPACING, <30 MPH USE 15' (<50 km/h USE 4.5 m) 30-45 MPH USE 20' (50-75 km/h USE 6.0 m) >45 MPH USE 30' (>75 km/h USE 9.0 m)



RIGHT IN - RIGHT OUT ACCESS



<u>ISLAND</u>

Note: All dimensions are in INCHES (millimeters) unless otherwise shown.

**MCLEAN & PIATT COUNTIES

							DIS	00AAAA		
FILE NAME =	USER NAME = coombessf	DESIGNED -	REVISED - 11/06			PAVEMENT MARKING AND MARKERS	F.A.	SECTION	COUNTY	TOTAL SHEET
c:\pw_work\pwidot\coombessf\d0421545\70	319-sht-plan.dgn	DRAWN -	REVISED - 09/2009 - KJT	STATE OF ILLINOIS		(RURAL & URBAN APPLICATIONS)	VAR.	*	**	34 32
	PLOT SCALE = 40.0000 '/ in.	CHECKED -	REVISED -	DEPARTMENT OF TRANSPORTATION		(RURAL & UNDAN APPLICATIONS)	D5 CR	ACK & JOINT SEAL 2015-2	CONTRAC	T NO. 70B19
	PLOT DATE = 1/27/2015	DATE -	REVISED -		SCALE:	SHEET NO. 3 OF 4 SHEETS STA. TO STA.	FED. RO/	AD DIST. NO. ILLINOIS FED. AID		

APPROXIMATELY 15' (4.5 m) OR 8' (2.4 m) BACK FROM AND PARALLEL TO GATE, IF PRESENT. NOTES * Minimum Distance 400' for 55 MPH 250' for 45 MPH 100' for 35 MPH or Less Notes The Traverse spread of the "X" MAY VARY ACCORDING TO LANE WIDTH. ON MULTI-LANE ROADS, THE STOP LINES SHALL EXTEND ACROSS ALL APPROACH LANES AND SEPARATE RXR SYMBOLS SHALL BE, PLACED BAJACENT TO EACH OTHER IN

PAVEMENT MARKINGS AT

RAILROAD-HIGHWAY GRADE CROSSING

EACH LANE.

OF THE MUTCD.

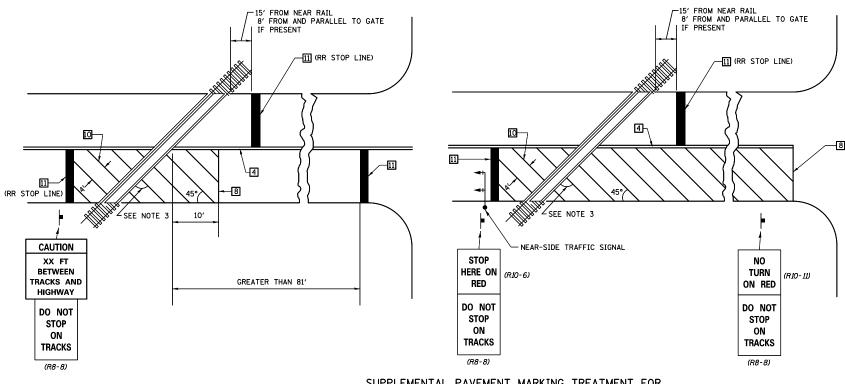
WHEN THE PAVEMENT MARKING SYMBOL

TO THE ADVANCE WARNING SIGN (W10-1) AS PLACED BY TABLE II-1, CONDITION B

IS USED, A PORTION OF THE SYMBOL SHOULD BE LOCATED DIRECTLY ADJACENT

RAILROAD CROSSING WITH INTERCONNECT ONLY

RAILROAD CROSSING WITH INTERCONNECT AND PRE-SIGNALS



SUPPLEMENTAL PAVEMENT MARKING TREATMENT FOR RAILROAD-HIGHWAY GRADE CROSSING

GENERAL NOTES

- 1. SUPPLEMENTAL PAVEMENT MARKINGS TO BE INSTALLED ONLY ON APPROACHES TO INTERSECTIONS CONTROLLED BY TRAFFIC SIGNALS WHICH ARE INTERCONNECTED WITH THE RAILROAD WARNING SIGNALS.
- EXTEND PAVEMENT MARKINGS TO THE INTERSECTION ONLY WHERE NEAR-SIDE TRAFFIC SIGNALS ARE USED.
- 3. WHERE THE ANGLE BETWEEN THE DIAGONAL PAVEMENT MARKINGS AND THE TRACK WOULD BE LESS THAN 20°, THE PAVEMENT MARKINGS SHOULD BE PLACED IN THE OPPOSITE DIRECTION FROM THAT SHOWN.

Note: All dimensions are in INCHES (millimeters) unless otherwise shown.

**MCLEAN & PIATT COUNTIES

							DISTR	ICT 5 DETAII	L NO. 78	AAAA00
FILE NAME =	USER NAME = coombessf	DESIGNED -	REVISED - 11/06			PAVEMENT MARKING AND MARKERS	F.A.	SECTION	COUNTY	TOTAL SHEET
c:\pw_work\pwidot\coombessf\d0421545\70	B19-sht-plan.dgn	DRAWN -	REVISED - 09/2009 - KJT	STATE OF ILLINOIS				*	**	34 33
	PLOT SCALE = 40.0000 ' / in.	CHECKED -	REVISED -	DEPARTMENT OF TRANSPORTATION	(RURAL & URBAN APPLICATIONS)			& JOINT SEAL 2015-2	CONTRAC	T NO. 70B19
	PLOT DATE = 1/27/2015	DATE -	REVISED -		SCALE:	SHEET NO. 4 OF 4 SHEETS STA. TO STA.	FED. ROAD DI	ST. NO. ILLINOIS FED. A		

