0

0

04-24-2020 LETTING ITEM 041

STATE OF ILLINOIS

DEPARTMENT OF TRANSPORTATION

SECTION D4 PAVEMENT MARKINGS 2020 VARIOUS 5

INDEX OF SHEETS:

COVER SHEET

2 SUMMARY OF QUANTITIES

SCHEDULE OF QUANTITIES

TYPICAL PAVEMENT MARKINGS

HIGHWAY STANDARDS:

701311-03

701426-09

701427-05

701901-08

780001-05

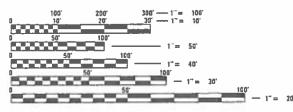
DISTRICT STANDARDS:

780001-D4

PROPOSED HIGHWAY PLANS

VARIOUS ROUTES SECTION D4 PAVEMENT MARKINGS 2020 CONTRACT MAINTENANCE VARIOUS COUNTIES

C-94-051-19

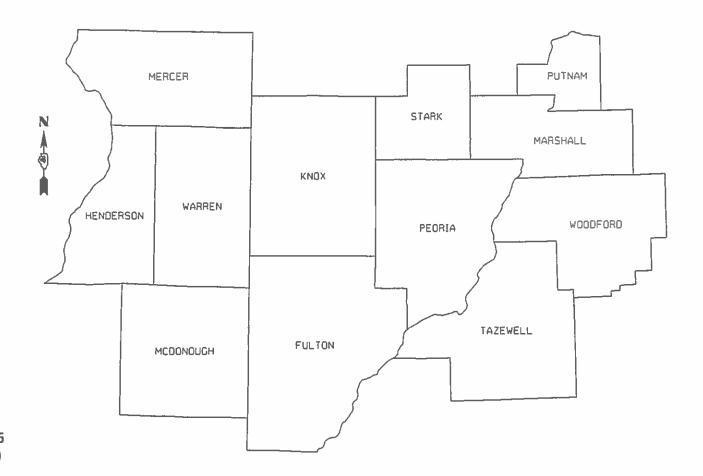


ENGINEERING SCALES. REDUCED SIZED PLANS WILL NOT CONFORM TO STANDARD SCALES. IN MAKING MEASUREMENTS ON REDUCED PLANS, THE ABOVE SCALES MAY BE USED.

JOINT UTILITY LOCATION INFORMATION FOR EXCAVATION 1-800-892-0123 OR 811

PROJECT ENGINEER: RICHARD DOTSON (309) 671-3455 PROJECT MANAGER: MICHAEL JACOBS (309) 671-3460

CATALOG NO. 035754-00D CONTRACT NO. 68F04




GROSS LENGTH = N/A NET LENGTH = NA

D-94-032-19



PROJECT DESCRIPTION:

DISTRICTWIDE PAVEMENT MARKINGS



PRINTED BY THE AUTHORITY OF THE STATE OF ILLINOIS

USER NAME = greendm

PLOT DATE = 2/6/2020

PLOT SCALE = 100.0000 '/ in.

DESIGNED -

CHECKED

DRAWN

DATE

REVISED

REVISED

REVISED

REVISED

CODE			TOTAL	COUNTIES							
NO.	ITEM	UNIT	QUANTITY	100% STATE							
			Q 371111 1	0021							
7100100	MOBILIZATION	L SUM	1	1							
	WOBILIZATION	L JOW	1								
78001110	PAINT PAVEMENT MARKING - LINE 4"	FOOT	4212359	4212359							
'8001130	PAINT PAVEMENT MARKING - LINE 6"	FOOT	94556	94556							
78001140	PAINT PAVEMENT MARKING - LINE 8"	FOOT	122002	122002							

VAR. RTE. SECTION COUNTY SHEETS NO.

D4 PAVEMENT MARKINGS 2020 VARIOUS 5 2

CONTRACT NO. 68F04

CONST. CODE

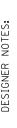
	PAINT PAVEM	ENT MARKING *		
	LIN	E 4"	LINE 6"	LINE 8"
COUNTY	WHITE	YELLOW	WHITE	WHITE
	FOOT	FOOT	FOOT	FOOT
FULTON	298,836	156,330	0	1,279
HENRY	42,796	13,554	0	0
KNOX	781,361	400,037	15,548	24,193
MARSHALL	162,817	75,542	108	4,070
MCDONOUGH	0	0	0	0
PEORIA	495,204	436,852	55,067	58,227
PUTNAM	9,000	1,170	0	0
SCHUYLER	0	0	0	0
STARK	167,503	95,889	0	557
TAZEWELL	434,330	269,898	13,929	17,399
WOODFORD	149,394	85,407	0	1,527
MISCELLANEOUS	82,370	54,069	9,904	14,750
SUBTOTAL	2,623,611	1,588,748	94,556	122,002
TOTAL	4,21	2,359	94,556	122,002

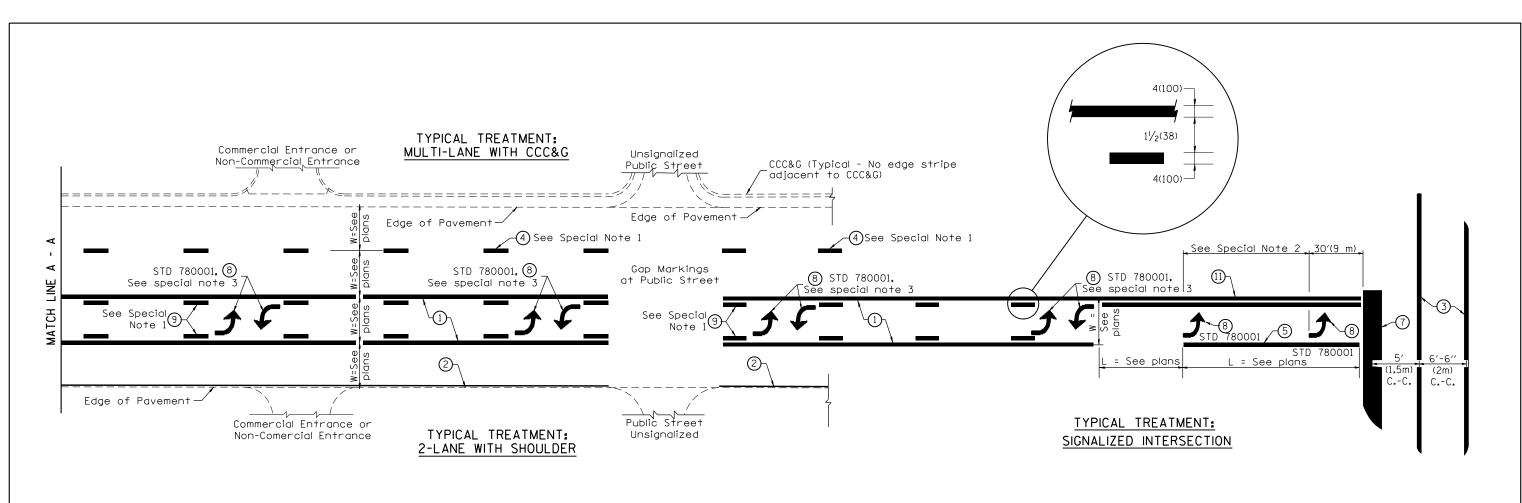
^{*} FOR PAVEMENT MARKING LOCATIONS CONTACT BILL HARRMAN AT 309-693-5176 OR DARRYL HOLMES AT 309-734-3721.

MOBILIZATION								
COUNTY	L SUM							
VARIOUS	1							
TOTAL	1							

USER NAME = greenam	DESIGNED -	KEVISED -	i
	DRAWN -	REVISED -	İ
PLOT SCALE = 100.0000 / in.	CHECKED -	REVISED -	İ
PLOT DATE = 2/6/2020	DATE -	REVISED -	

						VAR. RTE. SECTION			COUNTY	TOTAL SHEETS	SHEET NO.
SCHEDULE OF QUANTITIES	S	D4 PAVEMENT MARKINGS 2020			VARIOUS	5	3				
								CONTRACT	NO. 68	3F04	
SHEET 1	OF	1	SHEETS	STA.	TO STA.		ILLINOIS	FED. A	ID PROJECT		





FLUSH PAVED MEDIAN: TWO-WAY LEFT TURN LANE WITH ONE-WAY LEFT TURN LANE AT SIGNALIZED INTERSECTION

TYPICAL PAVEMENT MARKING LEGEND

(Note: This is a District Standard Legend. Some elements may not apply to specific project.)

- 1) 4(100) Solid (Yellow)
- (2) 4(100) Solid (White)
- 3 2-6(150) Crosswalk @ 6'-6" (2m)min C.-C. (White)
 2-8(200) Crosswalk @ 6'-6" (2m)min C.-C. (White) (When traffic signals are present.)

(See Special Note 1)

- 4 6(150) Skip-Dash (White) 10' 30' (9.14m)
- (5) 8(200) Solid (White)
- (6) 12(300) Diagonal (White) (Item (6) is shown on Std. 780001)
- (7) 24(600) Stop Bar (White)
- 8 Letters & Arrows (See Std. 780001 and Special Notes 2 & 3)

11(280) C.-C.

- 12(300) Diagonal (Yellow) (See Table A)
- 11) 4(100) Double Solid (Yellow)

SPECIAL NOTES

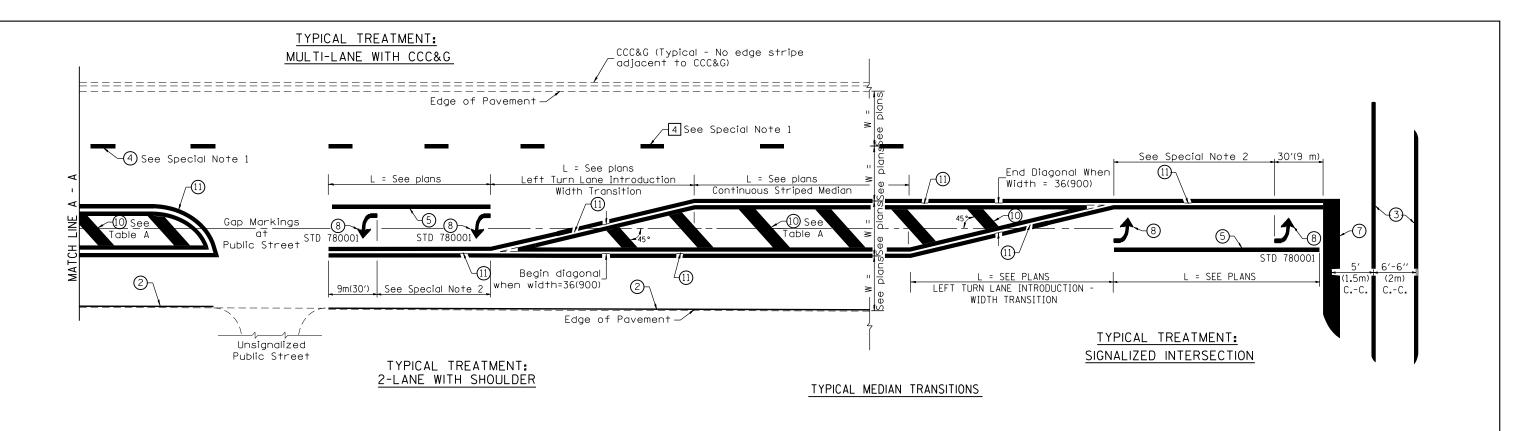
- Skip-Dash markings will be centered between both ends of city blocks and shall be placed in alignment transversely across the pavement.
- 2. The following shall apply to arrows located in one-way left turn lanes:
- A. A minimum of two (2) arrows is required.
- B. The maximum spacing between arrows is 80′ (24 m).
- C. Arrows shall be evenly spaced if three (3) or more are required.
- 3. The following shall apply to arrow pairs located in two-way left turn lanes:
 - A. A minimum of two (2) arrow pairs is required. B. The maximum spacing between arrow pairs
 - C. Arrow pairs shall be evenly spaced if three (3) or more are required.
 - D. The spacing between Bi Directional Left Turn Arrows is 33' (10 m).

GENERAL NOTES

- Refer to State Standard 780001 for additional Pavement Markings including letters & arrows.
- See Plans for Pavement Markings adjacent to curbed islands and medians, and through lane reductions.
- 3. Refer to Article 780.13 for letter, number and symbol areas (sq. ft.)
- 4. Areas are grooved 1" beyond each edge for the following symbols: Through Arrow= 14.8 sq. ft.
 Large Left or Right Arrow= 21.9 sq. ft.
 2 Arrow Combination Left (or Right) and Through= 34.9 sq. ft.
 Wrong Way Arrow= 29.5 sq. ft.
 Railroad Crossing Symbol= 69.8 sq. ft.
 (For further information, refer to BDE Special Provision: Grooving for Recessed Pavement Markings)

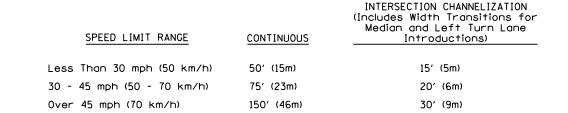
01-01-97 RENUM. F-8.03, NEW REVISION BOX	T.P.	10-16-06 REVISED TO 2007 SPEC.	07-17- 07 H. W.O.O.				F.A. RTE.	SECTION	COUNTY	TOTAL SHEET SHEETS NO.
02-07-97 ADD BI DIRECTIONAL DIMENSION	J.A.	2/29/16 ADDED GROOVING AREAS R.D.	STATE OF ILLINOIS			TYPICAL PAVEMENT MARKINGS	VAR	D4 PAVEMENT MARKINGS 2020	VARIOUS	5 4
10-97 CORRECT BI DIRECTIONAL DIMENSION	J.A.	07-16-19 SPELLING CORRECTIONS R.D.	DEPARTMENT OF TRANSPORTATION			SHT. 1 OF	2		CONTRAC	T NO. 68F04
08-02 ADD CROSSWALK DMNS. WITH T.S.	M.A.			NOT	T TO SCALE	CADD STD. 780001-E	4	ILLINOIS FED. AI	D PROJECT	

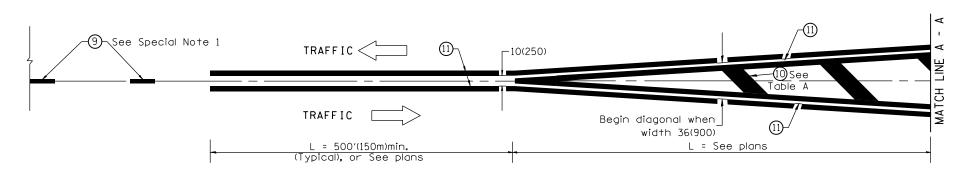
is 200' (61 m).



FLUSH PAVED MEDIAN: RESTRICTED LEFT TURN LANE

TABLE A RECOMMENDED SPACING BETWEEN DIAGONAL LINES





MEDIAN INTRODUCTION - WIDTH TRANSITIONS

All dimensions are in inches (millimeters) unless otherwise noted.

	OTATE OF HAMOLO	TYPICAL DAYFAFFUT MARRYING	F	F.A. SECTION	COUNTY	TOTAL SHEE SHEETS NO.
	STATE OF ILLINOIS DEPARTMENT OF TRANSPORTATION NOT	TYPICAL PAVEMENT MARKINGS	JT 2 OF 2	VAR D4 PAVEMENT MARKINGS 2020	VARIOUS	5 5
		NOT TO SCALE CADD STD.	780001-D4	ILLINOIS FED. AI	AID PROJECT	I NO. 68FU2