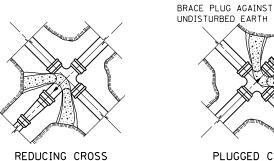
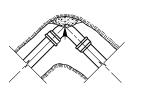
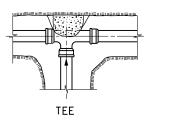
## THRUST BLOCK DETAILS

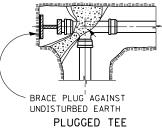


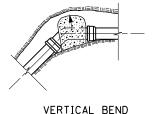




90° ELBOW







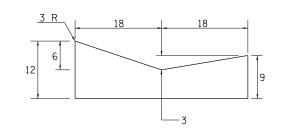
ALL BLOCKS TO BEAR AGAINST UNDISTURBED EARTH. ARROWS INDICATE DIRECTION OF THRUST. ALL BLOCKS TO BE CLASS SI CONCRETE. ALL FITTINGS SHOWN IN PLAN EXCEPT VERTICAL BEND.

ALL DIMENSIONS ARE IN INCHES UNLESS OTHERWISE NOTED.

### THRUST BLOCK DETAILS

34.4

# **CONCRETE GUTTER, TYPE A (SPECIAL)**



#### NOTES:

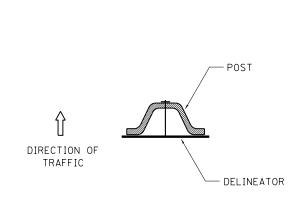
THIS WORK SHALL BE DONE IN ACCORDANCE WITH THIS DETAIL AND STANDARD 606101 THIS WORK SHALL BE PAID FOR AT THE CONTRACT UNIT PRICE PER FOOT FOR CONCRETE GUTTER, TYPE A (SPECIAL).

ALL DIMENSIONS ARE IN INCHES UNLESS OTHERWISE NOTED.

REVISED - 10-03-11

**CONCRETE GUTTER, TYPE A (SPECIAL)** 36.4

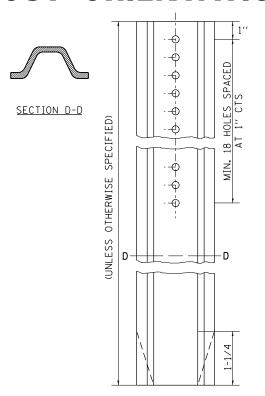
# **DELINEATOR AND POST ORIENTATION**



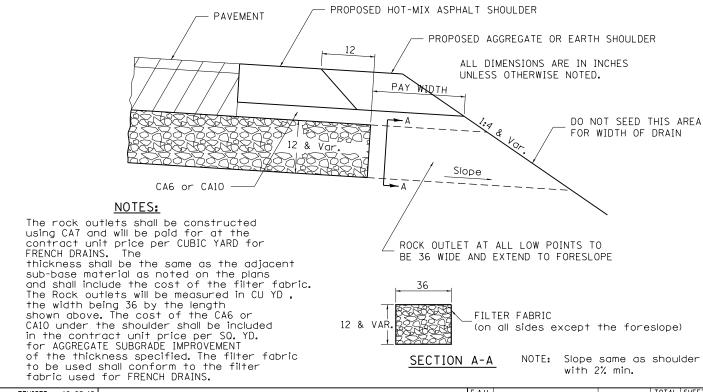
DELINEATORS SHALL BE INSTALLED ACCORDING TO STANDARD 635001 EXCEPT THAT THE POST SHALL BE ROTATED 180°. THE POST WILL HAVE THE WIDE SIDE FACING TRAFFIC AND THE DELINEATOR ATTACHECD AS SHOWN ABOVE.

ALL DIMENSIONS ARE IN INCHES UNLESS OTHERWISE NOTED.

REVISED - 10-03-11



### DRAIN FOR AGGREGATE BASE COURSE



REVISED - 10-09-12 SECTION COUNTY REVISED **REGION 2 / DISTRICT 2 STANDARD** 5789 ROCK ISLAND 225 153 REVISED CONTRACT NO. 64341 SCALE: 40.0000 '/ in SHEET NO. OF SHEETS STA. REVISED FED. ROAD DIST, NO. ILLINOIS FED. AID PROJECT 37.4 PLOT DATE = Tue Dec 18 16:15:28 2012