FOR INDEX OF SHEETS, SEE SHEET NO. 2

STATE OF ILLINOIS DEPARTMENT OF TRANSPORTATION

72 (8G-8) BOR, B R BRR

D-96-031-19



LOCATION OF SECTION INDICATED THUS: - -

STATE OF ILLINOIS DEPARTMENT OF TRANSPORTATION

> PRINTED BY THE AUTHORITY OF THE STATE OF ILLINOIS

PROPOSED

HIGHWAY PLANS

FAI ROUTE 72 (1-72) SECTION (86-8) BDR, BJR, BRR

BRIDGE DECK PATCHING SCOTT COUNTY

C-96-042-19

PROJECT LOCATION: SN 086-0042 FA1 72 EB 2.6 ML W. IL 100 INT. N39.6918° W90.61972188°

SN 086-0043 FAI 72 WB 2.6 ML W. IL 100 INT. N39.69179961° W90.61991453°

ENGINEERING SCALES, REDUCED SIZED PLANS WILL NOT CONFORM TO STANDARD SCALES. IN MAKING MEASUREMENTS N39.69164272° W90.62545674 ON REDUCED PLANS, THE ABOVE SCALES MAY BE USED.

JOINT UTILITY LOCATION INFORMATION FOR EXCAVATORS 1-800-892-0123 OR 811

PROJECT LOCATION: SN 086-0040 FAI 72 EB OVER TR 55 2.9 ML W. IL 100 INT.

SN 086-0041 FAI 72 WB OVER TR 55 2.9 MI. W. IL 100 INT. N39.69201607° W90.62545921°

BRIDGE MAINTENANCE ENGINEER: BRANDON DUDLEY (217) 785-9290 DESIGNER: HECTOR E. RIVERA RAMOS (217) 524-5010

GROSS LENGTH = x.xx FT. = x.xxx MILE NET LENGTH = x.xx FT. = x.xxx MILE

CONTRACT NO. 72L09

0

0



PLAN DIMENSIONS AND DETAILS RELATIVE TO EXISTING PLANS ARE SUBJECT TO QUANTITY ACTUALLY FURNISHED AT THE UNIT PRICE BID FOR THE WORK. CHANGE IN THE SCOPE OF WORK, HOWEVER, THE CONTRACTOR WILL BE PAID FOR THE SUCH VARIATIONS SHALL NOT BE CAUSE FOR ADDITIONAL COMPENSATION FOR A DIMENSIONS AND DETAILS AFFECTING NEW CONSTRUCTION AND MAKE NECESSARY APPROVED ADJUSTMENTS PRIOR TO CONSTRUCTION OR ORDERING OF MATERIALS. NOMINAL CONSTRUCTION VARIATIONS. THE CONTRACTOR SHALL FIELD VERIFY EXISTING AREAS OF DECK REPAIRS SHOWN ARE ESTIMATED. THE ENGINEER SHALL SHOW ACTUAL LOCATIONS OF DECK REPAIRS ON AS-BUILT PLANS. GENERAL NOTES: FULL DEPTH DECK REPAIRS SHALL BE COVERED WITH STEEL PLATES OVERNIGHT 1 2 4 4 9 INDEX OF SHEETS MAX WIDTH SIGNING DETAIL BRIDGE PLANS SUMMARY OF QUANTITIES INDEX, STANDARDS, GENERAL NOTES COVER SHEET HIGHWAY STANDARDS DEPARTMENT OF TRANSPORTATION 701101-05 701106-02 701400-09 701401-12 701901-08 000001-07 001006 STATE OF ILLINOIS OFF-RD OPERATIONS, MULTILANE, 15' (4.5m) TO 24' TITLE APPROACH TO LANE CLOSURE, FREEWAY/EXPRESSWAY LANE CLOSURE, FREEWAY/EXPRESSWAY OFF-RD OPERATIONS, MULTILANE, MORE THAN 15' (4.5m) AWAY STANDARD SYMBOLS, ABBREVIATIONS AND PATTERNS DECIMAL OF AN INCH AND OF A FOOT TRAFFIC CONTROL DEVICES EXAMINED EXAMINED EXAMINED DEPARTMENT OF INDEX OF SHEETS, GENERAL NOTES DIVISION OF 25 Dance Janvary HIGHWAY STANDARDS STATE OF ENGINEER ÉNGINEER DISTRI OF PROJECT IMPLEMENTATION 6132 TRANSPORTATION CT 6 4 + 7 (600mm) FROM PAVEMENT EDGE OF PROGRAM DEVELOPMENT HIGHWAYS ILLINOIS ENGINEER OF OPERATIONS N N 20 20 20 1/5 5 19 (86-8) BDR, BJR, BRR SECTION

SCOTT 9 2 CONTRACT NO. 72L09

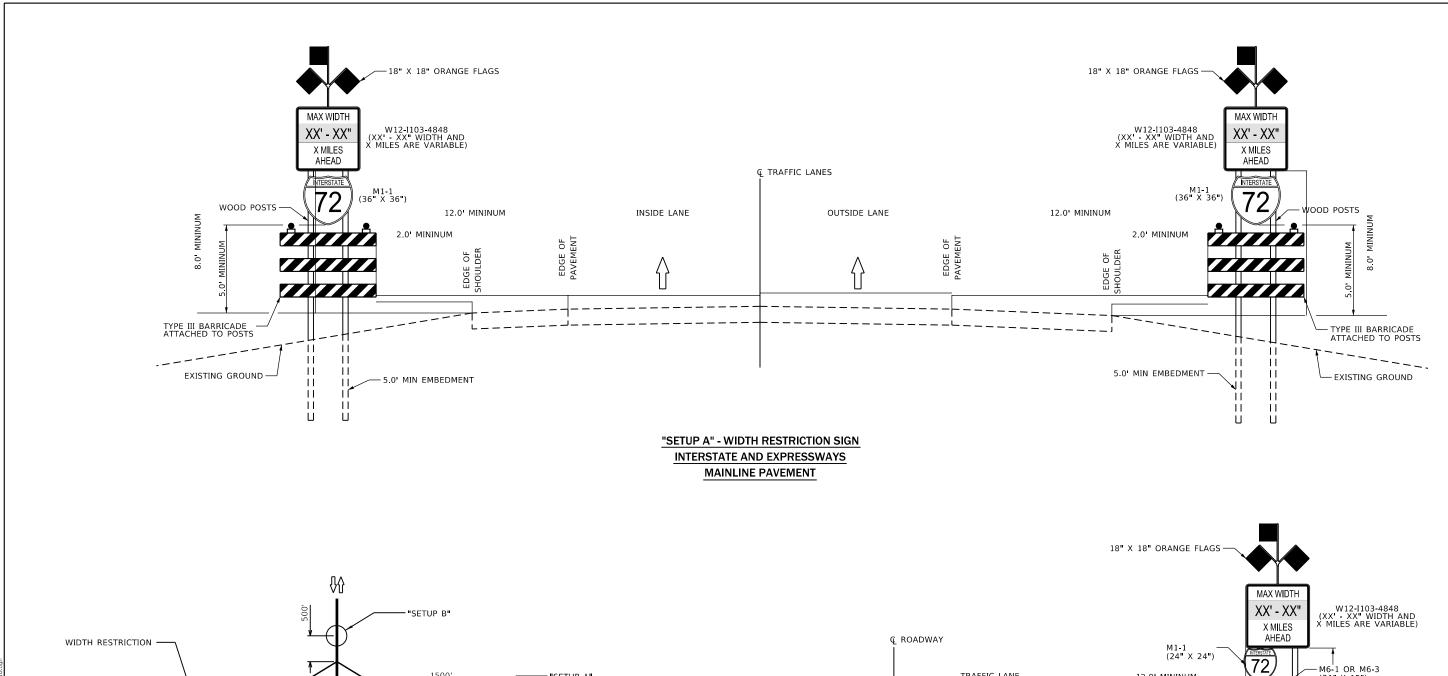
					 020 002 1	
				100% STATE		
				BRIDGE		
CODE			TOTAL	0047		
NO.	ITEM	UNIT	QUANTITY			
67100100	MOBILIZATION	L SUM	1	1		
70100205	TRAFFIC CONTROL AND PROTECTION, STANDARD 701401	EACH	2	2		
70100200	TOWN TO CONTROL / WE FROM THE FOUND FOR THE FOUND FOUND FOUND FOR THE FOUND FOUND FOR THE FOUND FOUN	L/(OIT				_
X0327501	ATTENUATOR, CRASH (TRUCK MOUNTED)	HOUR	250	250		
X7200201	WIDTH RESTRICTION SIGNING	L SUM	1	1		
Z0001800	APPROACH SLAB REPAIR (PARTIAL DEPTH)	SQ YD	33	33		
20001000	ALL KOAOLI GEAD KEL AIK (LAKTIAE DEL TIT)	OQ 1D				
Z0016001	DECK SLAB REPAIR (FULL DEPTH, TYPE I)	SQ YD	1	1		
Z0016002	DECK SLAB REPAIR (FULL DEPTH, TYPE II)	SQ YD	19	19		
Z0016200	DECK SLAB REPAIR (PARTIAL)	SQ YD	140	140		
70021914	SILICONE JOINT SEALER 2.75"	FOOT	176	176		
Z0021914	SILICONE JOINT SEALER, 2.75"	FOOT	176	176		

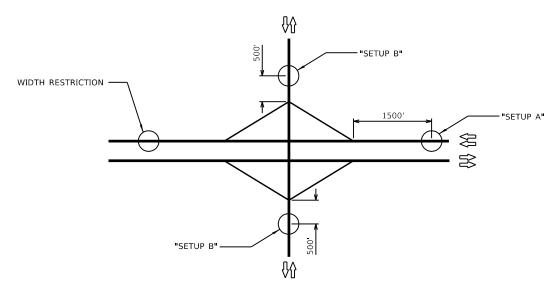
PPS 0-01625-6024

REV. - MS

 F.A.I. RTE.
 SECTION
 COUNTY
 TOTAL SHEETS NO.

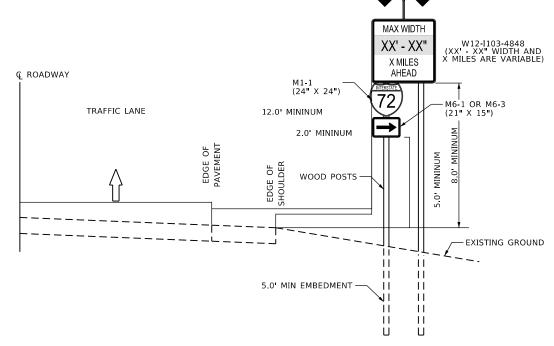
 72
 (86-8) BDR, BJR, BJR SCOTT
 9
 3
 USER NAME = dudleybm DESIGNED -REVISED STATE OF ILLINOIS
DEPARTMENT OF TRANSPORTATION SUMMARY OF QUANTITIES DRAWN REVISED PLOT SCALE = 40.0000 ' / in. CHECKED -REVISED -CONTRACT NO. 72L09 PLOT DATE = 2/1/2019 DATE REVISED -SCALE: SHEET OF SHEETS STA. TO STA.





TYPICAL INTERSTATE INTERCHANGE SIGNING LAYOUT PLAN

SEE SPECIAL PROVISIONS FOR ADDITIONAL DETAILS

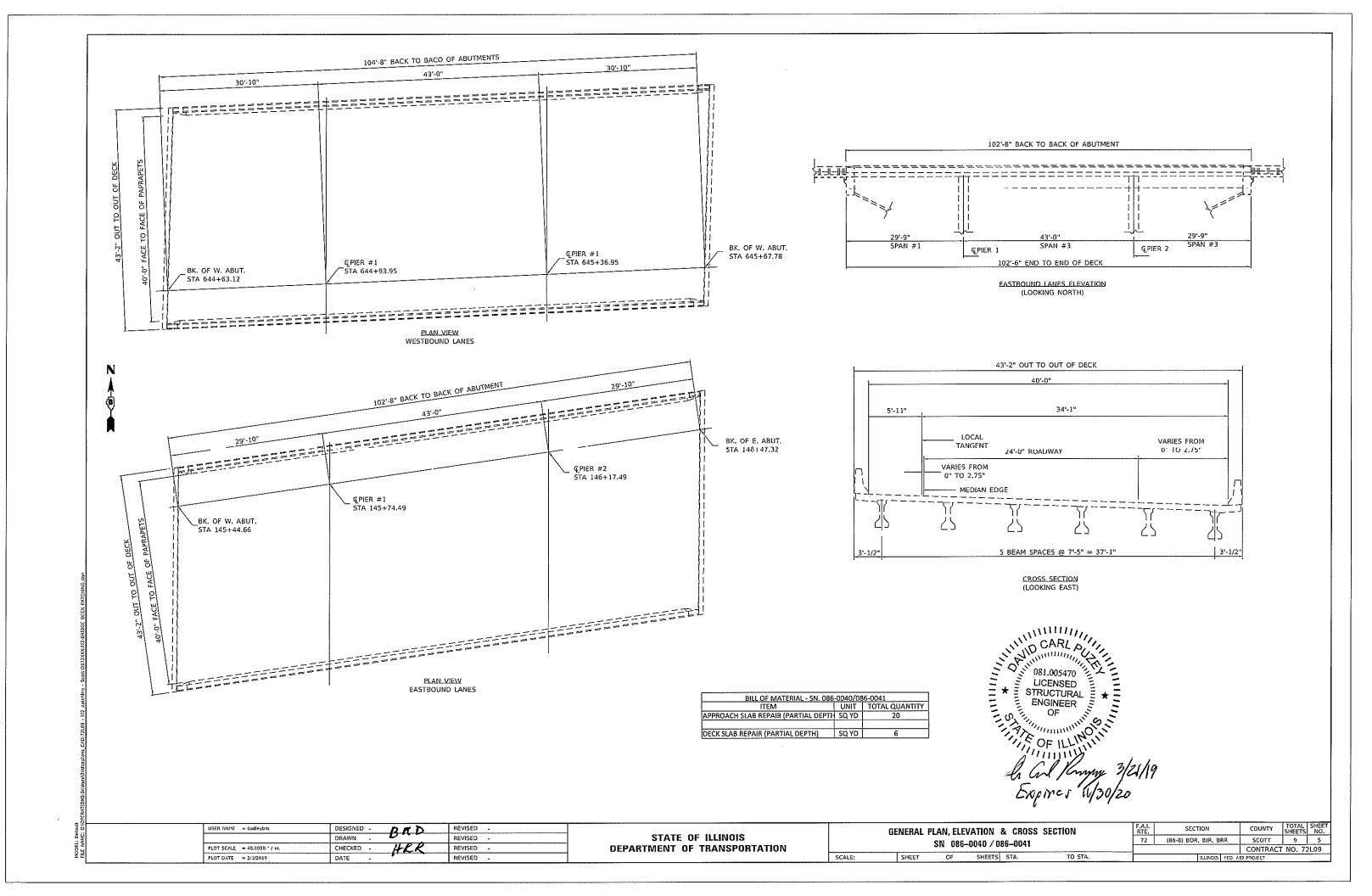


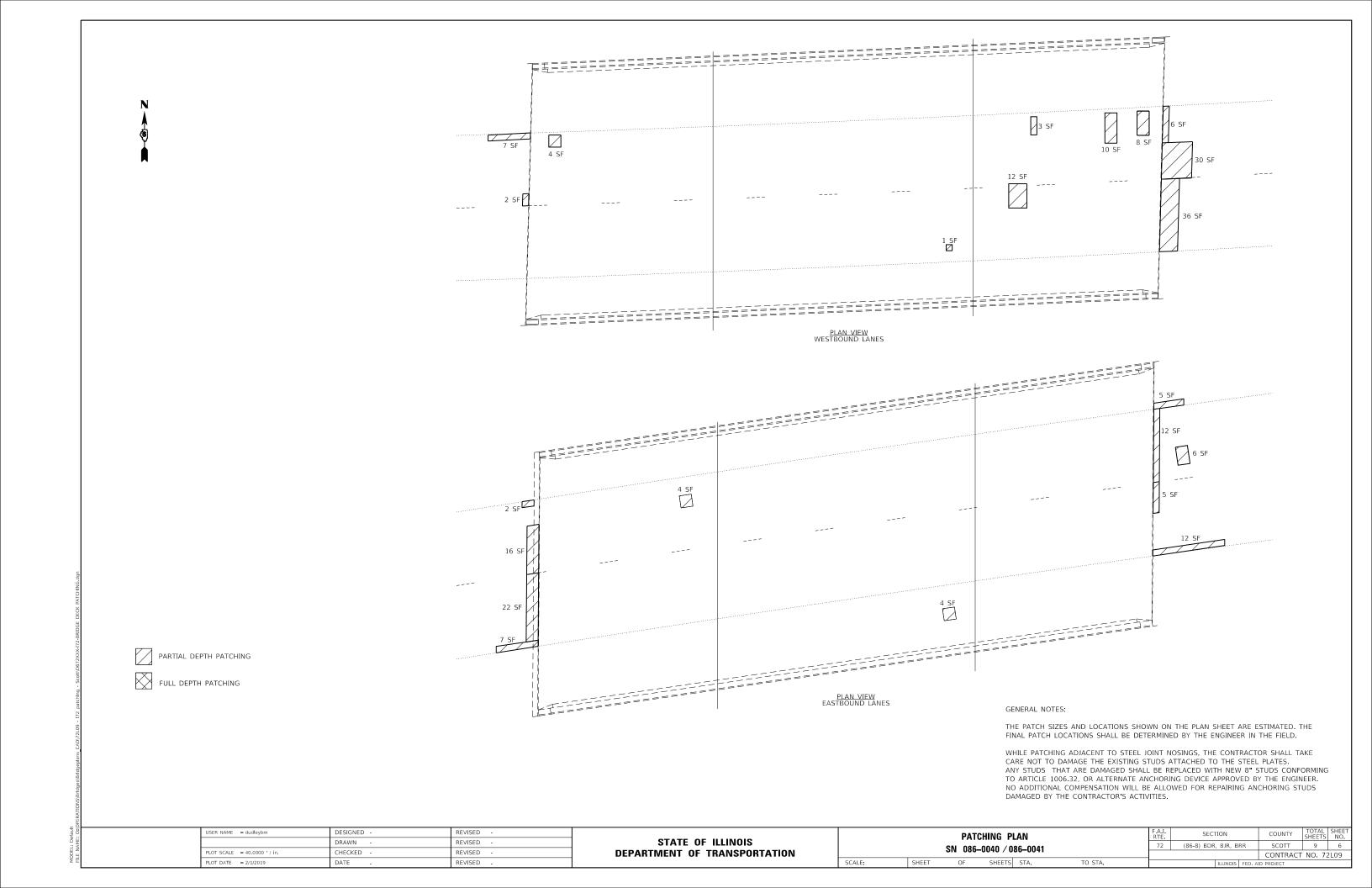
"SETUP B" - WIDTH RESTRICTION SIGN CONVENTIONAL ROADWAYS

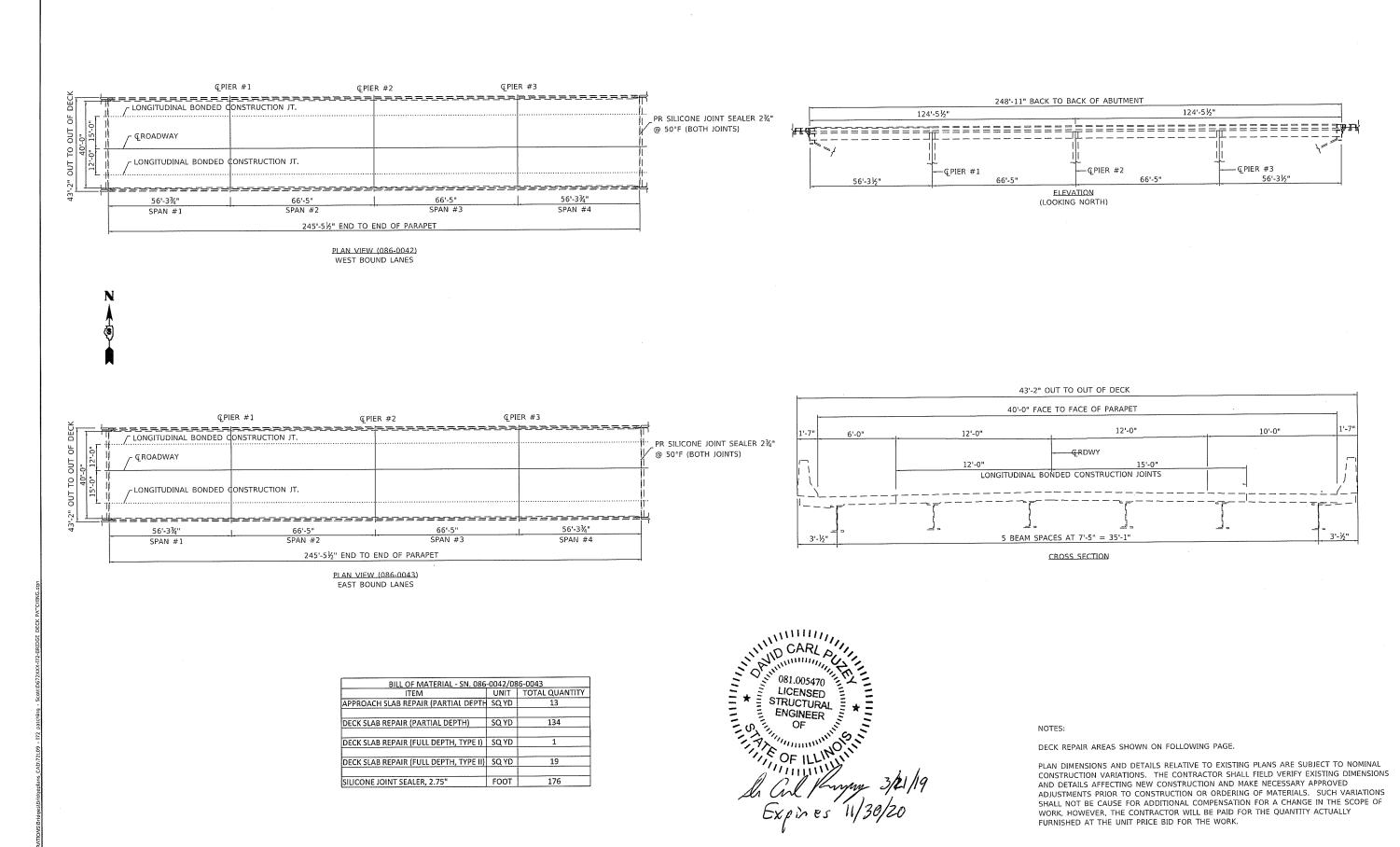
USER NAME = dudleyom	DESIGNED -	KEVISED -	
	DRAWN -	REVISED -	
PLOT SCALE = 40.0000 ' / in.	CHECKED -	REVISED -	
PLOT DATE = 2/1/2019	DATE -	REVISED -	

STATE OF ILLINOIS							
DEPARTMENT	0F	TRANSPORTATION					

						F.A.I. RTE	SECT	ION		COUNTY		SHEET NO.
						72	(86-8) BDR	BJR, B	RR	SCOTT	9	4
						CONTR				ACT NO. 72L09		
SCALE:	SHEET	OF	SHEETS	STA.	TO STA.		ILLINOIS FED. AID PROJECT					
	SCALE:						MAX WIDTH SIGNING DETAIL RTE. 72	MAX WIDTH SIGNING DETAIL RTE. SECT	MAX WIDTH SIGNING DETAIL RTE. SECTION 72 (86-8) BDR, BJR, B	MAX WIDTH SIGNING DETAIL RTE. SECTION 72 (86-8) BDR, BJR, BRR	MAX WIDTH SIGNING DETAIL To be detailed by the contract of	MAX WIDTH SIGNING DETAIL RTE. SECTION COUNTY SHEETS 72 (86-8) BDR, BJR, BRR SCOTT 9 CONTRACT NO. 72







STATE OF ILLINOIS

DEPARTMENT OF TRANSPORTATION

COUNTY TOTAL SHEET NO.

SCOTT 9 7

CONTRACT NO. 72L09

SECTION

ILLINOIS FED. AID PROJECT

GENERAL PLAN, ELEVATION & CROSS SECTION

SN 086-0042 / 086-0043

OF SHEETS STA.

TO STA.

MODEL: Default

DESIGNED -

CHECKED -

DRAWN

DATE

SER NAME = dudleybm

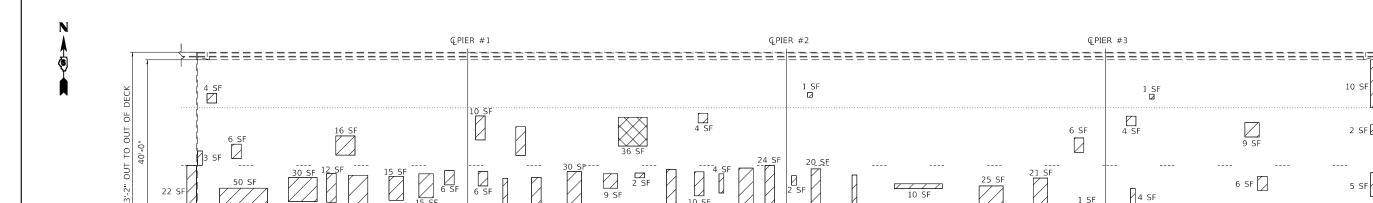
PLOT SCALE = 40.0000 ' / in.

REVISED -

REVISED -

REVISED

REVISED

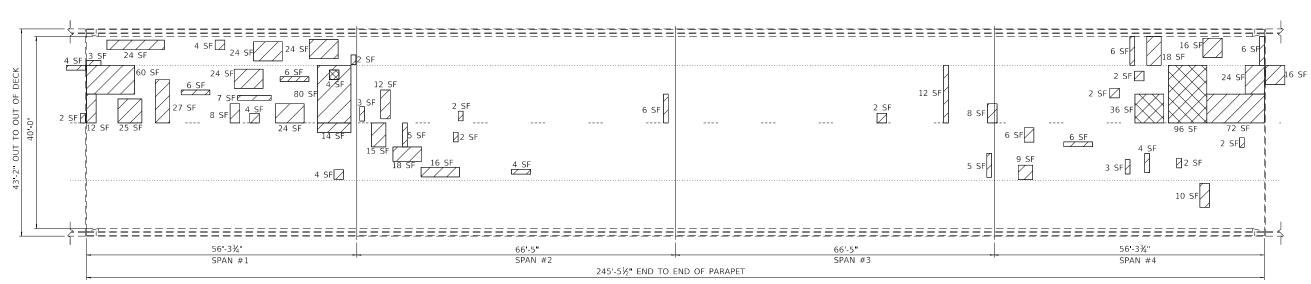


☑ 2 SF

SPAN #2

DECK SURFACE

245'-5½" END TO END OF PARAPET



DECK SURFACE

PARTIAL DEPTH PATCHING FULL DEPTH PATCHING

56'-3¾"

SPAN #1

GENERAL NOTES:

THE PATCH SIZES AND LOCATIONS SHOWN ON THE PLAN SHEET ARE ESTIMATED. THE FINAL PATCH LOCATIONS SHALL BE DETERMINED BY THE ENGINEER IN THE FIELD.

WHILE PATCHING ADJACENT TO STEEL JOINT NOSINGS, THE CONTRACTOR SHALL TAKE CARE NOT TO DAMAGE THE EXISTING STUDS ATTACHED TO THE STEEL PLATES. ANY STUDS THAT ARE DAMAGED SHALL BE REPLACED WITH NEW 8" STUDS CONFORMING TO ARTICLE 1006.32, OR ALTERNATE ANCHORING DEVICE APPROVED BY THE ENGINEER. NO ADDITIONAL COMPENSATION WILL BE ALLOWED FOR REPAIRING ANCHORING STUDS DAMAGED BY THE CONTRACTOR'S ACTIVITIES.

10 SF

2 SF

5 SF

9 SF

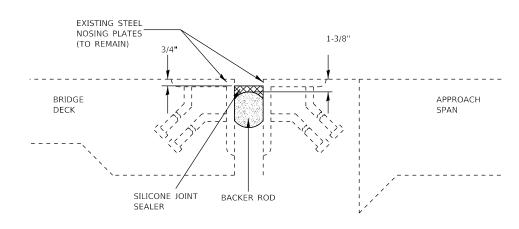
6 SF

56'-3¾"

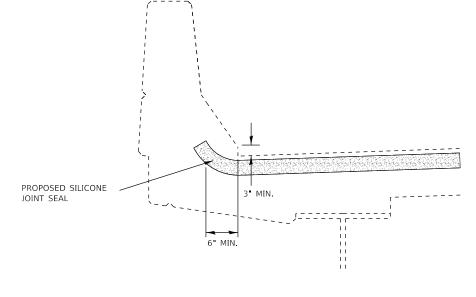
SPAN #4

4 SF

USER NAME = dudleybm	DESIGNED -	REVISED -				ΡΔΤΩ	CHING F	PI AN		F.A.I.	SECTION	COUNTY	TOTAL	SHEET
	DRAWN -	REVISED -	STATE OF ILLINOIS							72	(86-8) BDR. BJR. BRR	SCOTT	9	8
PLOT SCALE = 40.0000 / in.	CHECKED -	REVISED -	DEPARTMENT OF TRANSPORTATION		SN 086-0042 / 086-0043			, , , , ,	CONTRACT	T NO. 72	L09			
PLOT DATE = 2/1/2019	DATE -	REVISED -		SCALE:	SHEET	OF	SHEETS	STA.	TO STA.		ILLINOIS FED. AI	ID PROJECT		



TYPICAL JOINT CROSS SECTION: SILICONE JOINT SEALER (2 3/4")



TYPICAL PARAPET CROSS SECTION: SILICONE JOINT SEALER END TREATMENT

NOTES

JOINT WIDTHS SPECIFIED IN PLANS ARE AT 50 $^{\circ}$ F. THE CONTRACTOR SHALL INSTALL BACKER ROD HAVING A DIAMETER 25 $^{\circ}$ GREATER THAN THE JOINT OPENING AT THE TIME OF INSTALLATION.

THE COST OF REMOVING AND DISPOSING OF EXISTING JOINT SEAL MATERIAL SHALL BE INCLUDED IN THE BID PRICE FOR SILICONE JOINT SEALER.

USER NAME = dudleybm	DESIGNED -	REVISED -	
	DRAWN -	REVISED -	
PLOT SCALE = 40.0000 ' / in.	CHECKED -	REVISED -	
PLOT DATE = 2/1/2019	DATE -	REVISED -	

STATE OF ILLINOIS
DEPARTMENT OF TRANSPORTATION

							F.A.I. RTE	SECTION	COUNTY	TOTAL SHEETS	SHEET NO.		
SN 086-0042 / 086-0043							72	(86-8) BDR, BJR, BRR	SCOTT	9	9		
	311 000-0042 / 000-0043						CONTRACT NO. 72L						
	SCALE:	SHEET	OF	SHEETS	STA.	TO STA.		ILLINOIS FED. AID PROJECT					

:RATIONS\Bridges\Bridgeplans_CAD\72L09 - 172 patching - Scott\D672XXX-172-BRIDGE_DECK_P