04-26-2019 LETTING ITEM 131

3

0

0

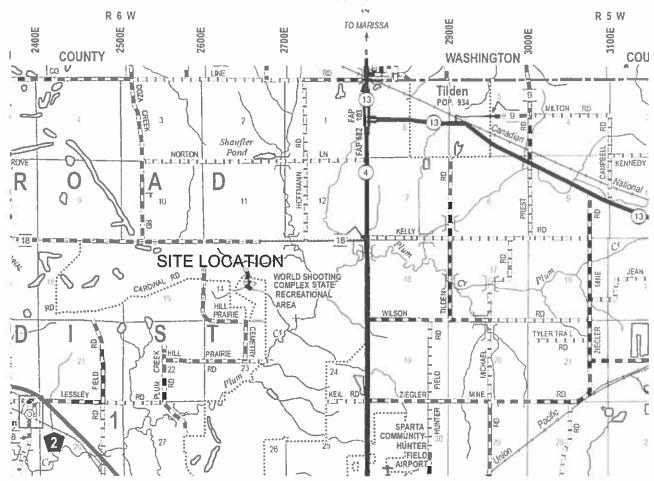
STATE OF ILLINOIS DEPARTMENT OF TRANSPORTATION

FOR INDEX OF SHEETS, SEE SHEET NO. 02

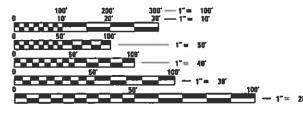
PROPOSED HIGHWAY PLANS

WORLD SHOOTING & RECREATION COMLPEX **SECTION SPARTA 2019**

OIL AND CHIP RANDOLPH COUNTY C-30-003-19



GROSS AND NET LENGTH = APPROX. 3.7 MILES INTERNAL PARK ROADS



FULL SIZE PLANS HAVE BEEN PREPARED USING STANDARD ENGINEERING SCALES. REDUCED SIZED PLANS WILL NOT CONFORM TO STANDARD SCALES. IN MAKING MEASUREMENTS ON REDUCED PLANS, THE ABOVE SCALES MAY BE USED.

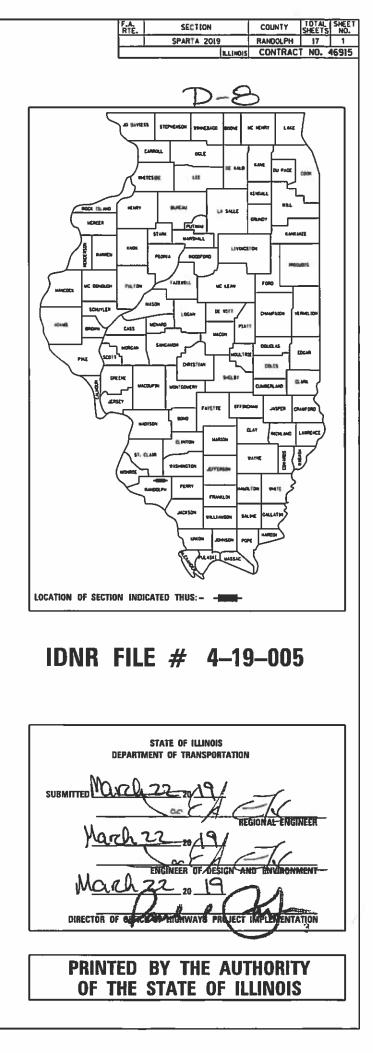
J.U.LI.E. JOINT UTILITY LOCATION INFORMATION FOR EXCAVATION 1-800-892-0123 OR 811

PROJECT ENGINEER VINCE MADONIA 217 /782-4074

0

0

CONTRACT NO. 46915



GENERAL NOTES:

1. ANY REFERENCE TO A STANDARD IN THESE PLANS SHALL BE INTERPRETED TO MEAN THE EDITION AS INDICATED BY THE SUB NUMBER LISTED IN THE INDEX OF SHEETS OR THE COPY OF THE STANDARD INCLUDED IN THESE PLANS.

- 2. IN ADDITION TO FIELD SURVEYS, PLAN DIMENSIONS AND DETAILS RELATIVE TO THE EXISTING FACILITIES HAVE BEEN TAKEN FROM EXISTING PLANS AND ARE SUBJECT TO CONSTRUCTION VARIATIONS. IT SHALL BE THE CONTRACTOR'S RESPONSIBILITY TO VERIFY SUCH DIMENSIONS AND DETAILS IN THE FIELD. SUCH VARIATIONS SHALL NOT BE A CAUSE FOR ADDITIONAL COMPENSATION DUE TO A CHANGE IN THE SCOPE OF WORK; HOWEVER, THE CONTRACTOR WILL BE PAID FOR THE QUANTITY ACTUALLY FURNISHED AT THE UNIT PRICE BID FOR THE WORK.
- 3. THE CONTRACTOR SHALL BE RESPONSIBLE FOR PROTECTING UTILITY PROPERTY FROM CONSTRUCTION OPERATIONS, AS OUTLINED IN ARTICLE 107.31 OF THE STANDARD SPECIFICATIONS. THE J.U.L.I.E. NUMBER IS 1-800-892-0123. A MINIMUM OF 48 HOURS ADVANCE NOTICE IS REQUIRED.

HIGHWAY STANDARDS

701901-08 BLR 17-4 BLR 18-6 BLR 21-9 BLR 22-7

The Following HMA mixture Req applicable to this project:	uirements are	
Locations	Cardinal	Cardinal
	Road	Road
Mixture Uses	Binder Course	Surface Course
PG	PG 64-22	PG 64-22
Design Air Voids	4.0% @ N70	4.0% @ N70
Mixture Composition	IL 19.0	IL 9.5
Friction Aggregate	N/A	Mix C
Quality Management Program	QC/QA	QC/QA
Sublot Size	N/A	N/A

INDEX OF SHEETS

1	COVER SHEET
2	STANDARDS AND GENERAL NOTES
3	SUMMARY OF QUANTITIES
4	SCHEDULES
5	TYPICAL CROSS SECTION
6-12	PLAN MAPS
13-16	STRIPING PLAN
17	ADA DETAILS

								REV MS
FILE NAME =	USER NAME = #USER\$	DESIGNED -	REVISED -		STANDARDS AND GENERAL NOTES	F.A	SECTION	COUNTY TOTAL SHEET
\$FILEL\$		DRAWN -	REVISED -	STATE OF ILLINOIS		100	SPARTA 2019	RANDOLPH 17 2
	PLOT SCALE = #SCALE#	CHECKED -	REVISED -	DEPARTMENT OF TRANSPORTATION				CONTRACT NO. 46915
\$MDDELNAME\$	PLOT DATE = \$DATE\$	DATE	REVISED -		SCALE: SHEET 1 OF 1 SHEETS STA. TO STA.		ILLINOIS FED. A	

					PARK RO 100% S ROAD
	CODE			TOTAL	000
	NO. 20200100	ITEM EARTH EXCAVATION	UNIT CU YD	QUANTITY 4.520	RUR
				4,520	4,52
	21101600	TOPSOIL FURNISH AND PLACE, VARIABLE DEPTH	SQ YD	4,165	4,16
	25000200	SEEDING, CLASS 2	ACRE	1	1
	25000400	NITROGEN FERTILIZER NUTRIENT	POUND	78	78
	25000500	PHOSPHORUS FERTILIZER NUTRIENT	POUND	78	78
	25000600	POTASSIUM FERTILIZER NUTRIENT	POUND	78	78
	25000700	AGRICULTURAL GROUND LIMESTONE	TON	1.8	1.8
	25100115	MULCH, METHOD 2	ACRE	1	1
	35100100	AGGREGATE BASE COURSE, TYPE A	TON	6,920	6,92
	35800100	PREPARATION OF BASE	SQ YD	4,600	4,60
	40200100	AGGREGATE SURFACE COURSE, TYPE A	TON	524	524
	40300200	BITUMINOUS MATERIALS (PRIME COAT)	TON	3.9	3.9
	40300400	BITUMINOUS MATERIALS (COVER AND SEAL COATS)	TON	125.7	125.
	40300500	COVER COAT AGGREGATE	TON	600	600
	40300600	SEAL COAT AGGREGATE	TON	543	54
	40600275	BITUMINOUS MATERIALS (PRIME COAT)	POUND	11,138	11,13
	40600290	BITUMINOUS MATERIALS (TACK COAT)	POUND	14,850	14,8
	40603085	HOT-MIX ASPHALT BINDER COURSE, IL-19.0, N70	TON	624	624
	40603315	HOT-MIX ASPHALT SURFACE COURSE, MIX "C", N70	TON	416	416
	44000100	PAVEMENT REMOVAL	SQ YD	4,950	4,95
	45100200	CRACK FILLING	POUND	4,000	4,00
	67100100	MOBILIZATION	LSUM	1	1
*	72000100	SIGN PANEL, TYPE 1	SQ FT	60	60
*	72900100	METAL POST, TYPE A	FT	360	360
*	78001100	PAINT PAVEMENT MARKING - LETTERS AND SYMBOLS	SQ FT	93	93
*	78001110	PAINT PAVEMENT MARKING - LINE 4"	FOOT	40,975	40,9
	X0325800	PARKING LOT SEAL COAT	SQ YD	71,200	71,2
		•		·I	

* SPECIALTY ITEM

FILE NAME =	USER NAME = \$USER\$	DESIGNED -	REVISED -	STATE OF ILLINOIS			F.A.	SECTION	COUNTY TOTAL SHEET SHEETS NO.
\$FILEL\$		DRAWN -	REVISED -	STATE OF ILLINOIS		SUMMARY OF QUANTITIES		SPARTA 2019	RANDOLPH 17 3
	PLOT SCALE = #SCALE#	CHECKED -	REVISED -	DEPARTMENT OF TRANSPORTATION					CONTRACT NO. 46915
\$MDDELNAME\$	PLOT DATE = \$DATE\$	DATE -	REVISED -		SCALE:	SHEET 1 OF 1 SHEETS STA. TO S	TA.	ILLINOIS FED.	AID PROJECT

	1			
ROADS STATE				
OWAY	_			
05 RAL				
520				
165				
1				
8				
8				
'8				
.8				
1				
920				
500				
24				
.9				
5.7				
00				
43				
138				
850				
24				
16				
950				
000				
1				
0				
60				
3				
975				
200				
			REV	MS

Application Rates:	Prime Coat	0.40	gal/SY	Prime Densit
	Bit Cove	0.35	gal/SY	Cov. Coat Densit
	Agg Cov	25	lb/SY	Bit Seal Coat Dei
	Bit Cove	0.30	gal/SY	Agg Base Repa
	Agg Cov	25	lb/SY	
	Bit Seal Coat	0.30	gal/SY	
	Bit Seal Coat Agg	25	lb/SY	

					Existing		Prime	Bit Cover	Agg Cover	Bit Cover	Agg Cover	Bit Seal	Seal	Prep	Agg Surf
	Length	Width	Area	Area	Surface	Treatment	Coat	Coat 1	Coat 1	Coat 2	Coat 2	Coat	Coat Agg	Of Base	Cse T-A
Location	(Feet)	(Feet)	(SQFT)	(SQYD)			(Tons)	(Tons)	(Tons)	(Tons)	(Tons)	(Tons)	(Tons)	(SQYD)	(Tons)
Main Event Center Lane	1,250	20	25,000	2,777.8	0&C	A-2	-	4.13	34.72	-	-	3.54	34.72	-	-
Cardinal Road	16,200	20	324,000	36,000.0	O&C	A-2	-	53.55	450.00	-	-	45.90	450.00	-	-
Cart Path West	750	12	9,000	1,000.0	AGG	A-3	0.85	1.49	12.50	1.28	12.50	1.28	12.50	1,000.0	113.89
Cart Path Middle	900	12	10,800	1,200.0	AGG	A-3	1.02	1.79	15.00	1.53	15.00	1.53	15.00	1,200.0	136.67
Cart Path East	1,800	12	21,600	2,400.0	AGG	A-3	2.04	3.57	30.00	3.06	30.00	3.06	30.00	2,400.0	273.33
Totals				43,378			3.9	64.5	542.2	5.9	57.5	55.3	542.2	4,600	524

Parking Lot Seal Coat Schedule											
Crack Parking Lot											
	Area	Filling	Seal Coat								
Location	(SQYD)	(Pound)	(SQYD)								
Parking Lot	71,200.0	4,000.0	71,200.0								

Measured 4,500 linear feet of cracks with variable depths and widths Assume 4,000 pound crack filling

		Pa	int	Paint	Paint	Signage	Posts
		4	t "	4"	L&S		
		(†	(ft)		(sq ft)	(sq ft)	(ft)
		parking	ADA edge	ADA hash			
Location	number	White	Yellow	Yellow			
General Parki	ng	37,660					
ADA Parking			1200	2,115			
ADA Symbol	30				93		
ADA signage	30					60	
Posts	30						360
		38,	860	2,115	93	60	360

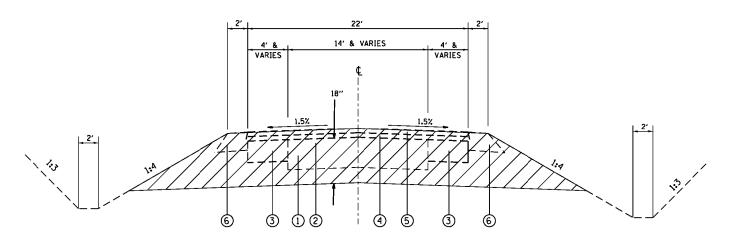
Cardinal Road Reconstruction

					Bit.	Bit.			Agg.					
			HMA	HMA	Matl's	Matl's	Pavement	Earth	Base	Fertilizer			Ag.	Mulch
Length	Are	ea	Binder	Surface	Prime	Tack	Removal	Excavation	Cse, Ty A	N, P, K	Seeding	Topsoil	Limestone	Method 2
FT	SQ FY	SQ YD	TON	TON	POUND	POUND	SQ YD	CU YD	TON	POUND	ACRE	SQ YD	TON	ACRE
2,025	44,550	4,950	623.7	415.8	11,138	14,850	4,950	4,520	6,920	78	0.86	4,165	1.75	0.86

FILE NAME =	USER NAME = \$USER\$	DESIGNED -	REVISED -				F.A. RTF	SECTION	COUNTY I	TOTAL SHEET SHEETS NO.	
\$FILEL\$		DRAWN -	REVISED -	STATE OF ILLINOIS SCHEDULE OF QUANTITIES					SPARTA 2019	RANDOLPH	17 4
	PLOT SCALE = #SCALE#	CHECKED -	REVISED -	DEPARTMENT OF TRANSPORTATION						CONTRACT	NO. 46915
\$MODELNAME\$	PLOT DATE = \$DATE\$	DATE -	REVISED -		SCALE:	SHEET 1 OF 1 SHEETS STA.	TO STA.	ILLINOIS FED. AI			

sity	8.5	lb/ga	
		-	

- sity 8.5 lb/gal Den. 8.5 lb/gal Dair 2.05 Tons/CUYD

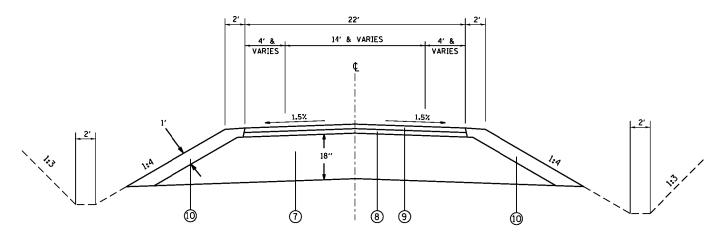


EXISTING CARDINAL ROAD

PAVEMENT RECONSTRUCTION AREA (APPROX. 2,025')

LEGEND

- EXISTING PAVEMENT/AGGREGATE BASE
 EXISTING BASE
 EXISTING AGGREGATE BASE COURSE, TYPE A 8"
 EXISTING LEVELING BINDER 11/2"
- $\overline{(5)}$ EXISTING BITUMINOUS CONCRETE SURFACE COURSE $1\frac{1}{2}$ "
- 6 EXISTING AGGREGATE SHOULDERS 6"

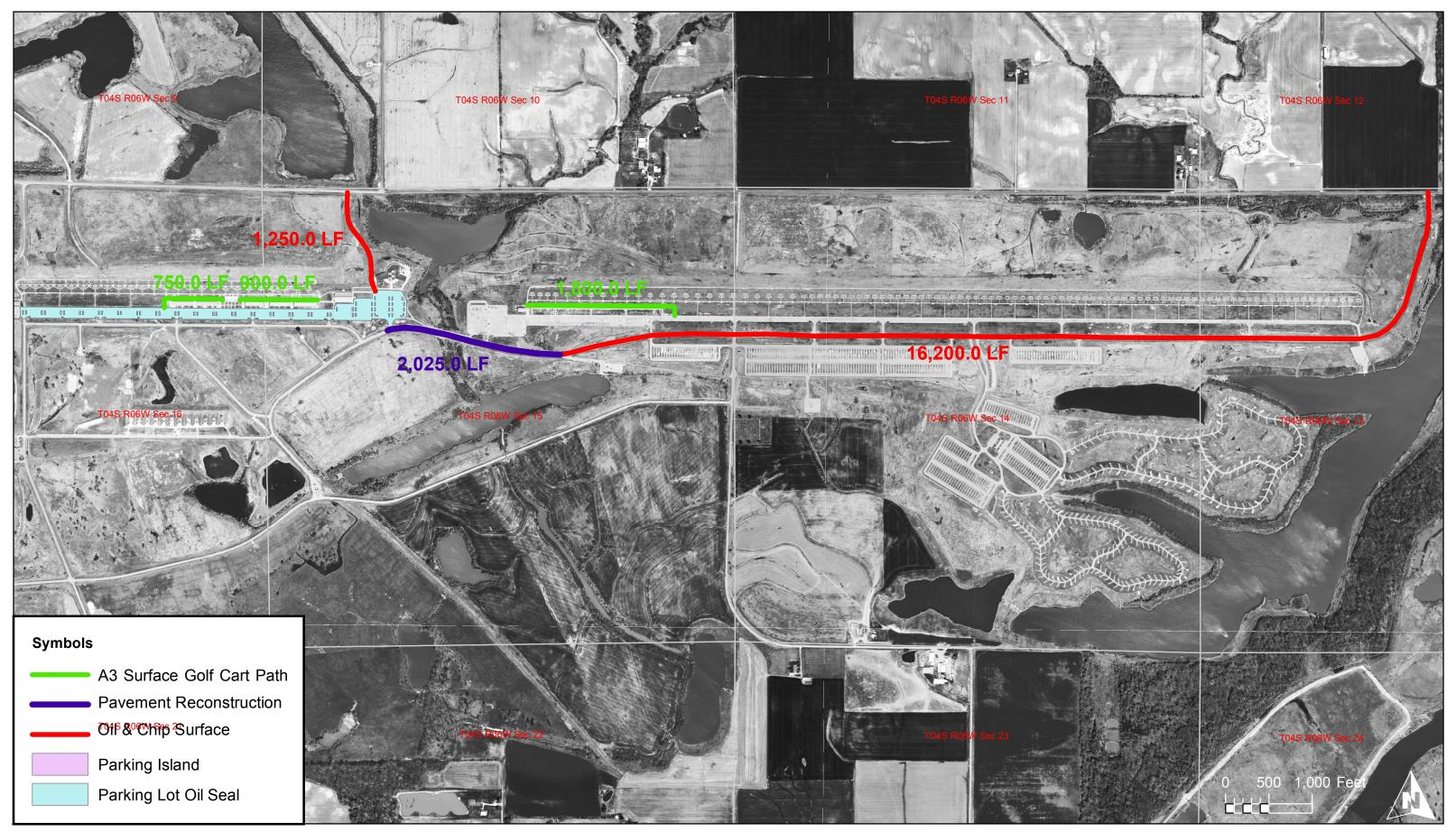


PROPOSED CARDINAL ROAD PAVEMENT RECONSTRUCTION AREA (APPROX, 2,025')

LEGEND

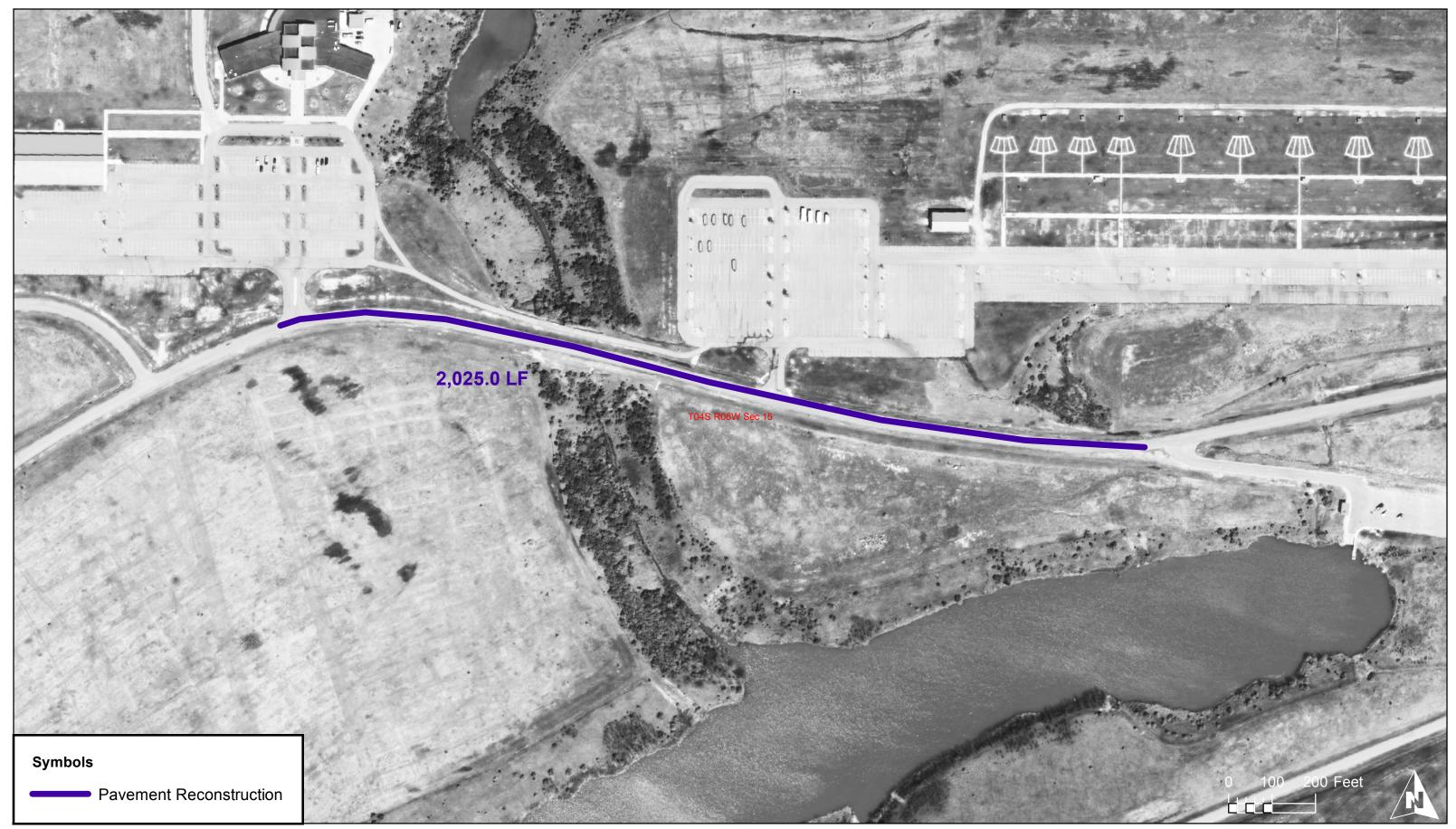
- (7) PROPOSED AGGREGATE BASE COURSE, TYPE A 18"
- (8) PROPOSED HMA BINDER 2¹/₄"
 (9) PROPOSED HMA SURFACE COURSE 1¹/₂"
- 0 PROPOSED TOPSOIL

USER NAME = \$USER\$	DESIGNED -	REVISED -		CARDINAL ROAD RECONSTRUCTION					F.A. BTE	SECTION	COUNTY TOTAL SI
	DRAWN -	REVISED -	STATE OF ILLINOIS	TYPICAL CROSS SECTION				SPARTA 2019	RANDOLPH 17		
PLOT SCALE = \$SCALE\$	CHECKED -	REVISED -	DEPARTMENT OF TRANSPORTATION			TTFICE	AL CHU33 SECTION		_		CONTRACT NO. 469
PLOT DATE = \$DATE\$	DATE -	REVISED -		SCALE:	SHEET	OF	SHEETS STA.	TO STA.		ILLINOIS FED. A	ID PROJECT




Plan View - World Shooting and Recreation Complex - Cardinal Road Oil & Chip

Contract 46915 Section: Main Entrance Road RANDOLPH COUNTY SHEET 6 of 17



Plan View - World Shooting and Recreation Complex - Cardinal Road Reconstruction

Contract 46915 Section: Road Reconstruction RANDOLPH COUNTY SHEET 7 of 17



Plan View - World Shooting and Recreation Complex - Event Center Entrance Oil & Chip

Contract 46915 Section: Road Reconstruction RANDOLPH COUNTY SHEET 8 of 17




Plan View - World Shooting and Recreation Complex - Cardinal Road Oil & Chip

Contract 46915 Section: Main Entrance Road RANDOLPH COUNTY SHEET 9 of 17




Plan View - World Shooting and Recreation Complex - Cart Paths

Contract 46915 Section: Golf Cart Path Oil & Chip RANDOLPH COUNTY SHEET 10 of 17



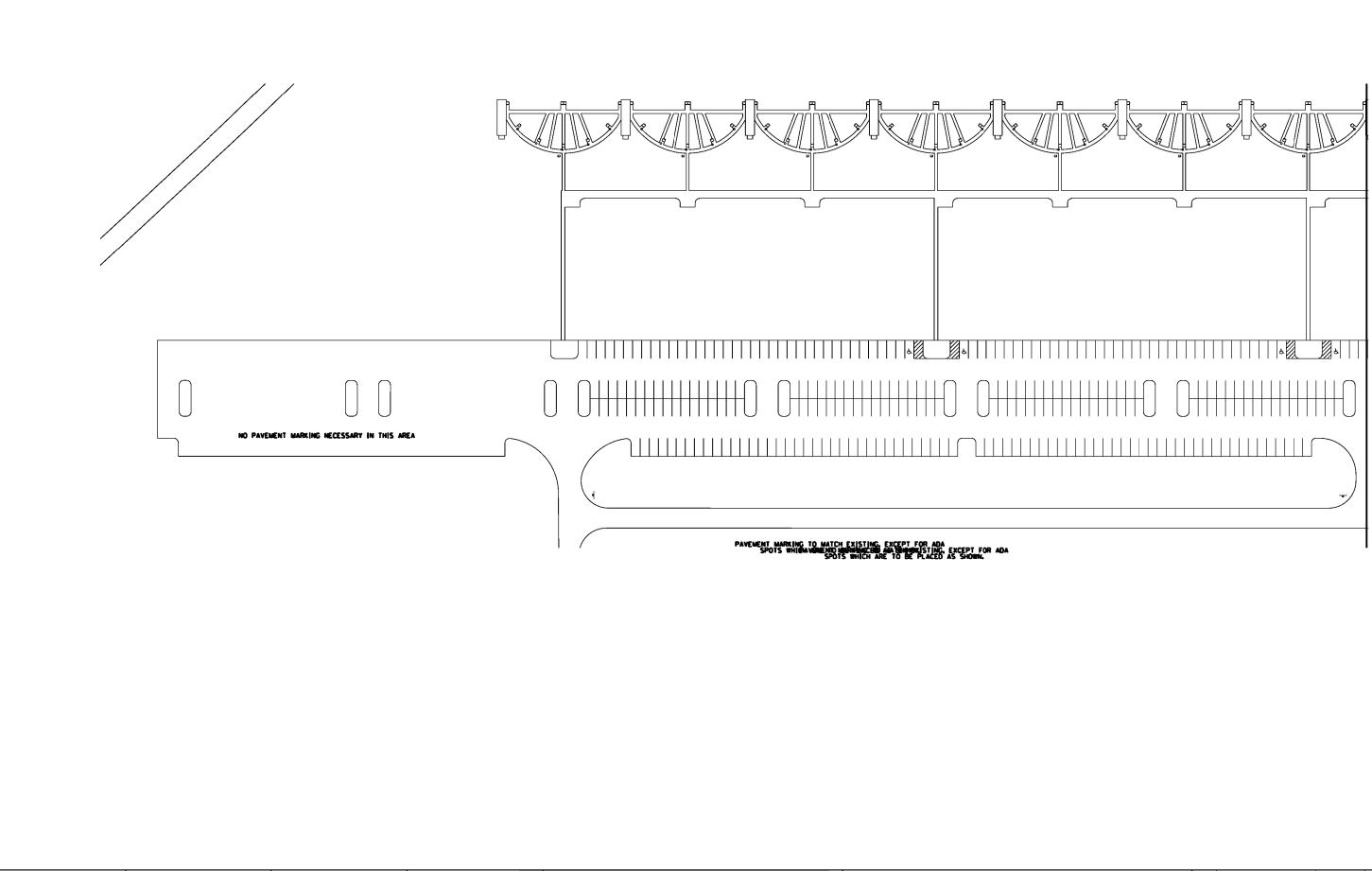
Plan View - World Shooting and Recreation Complex - Cart Paths

Contract 46915 Section: Golf Cart Path Oil & Chip RANDOLPH COUNTY SHEET 11 of 17



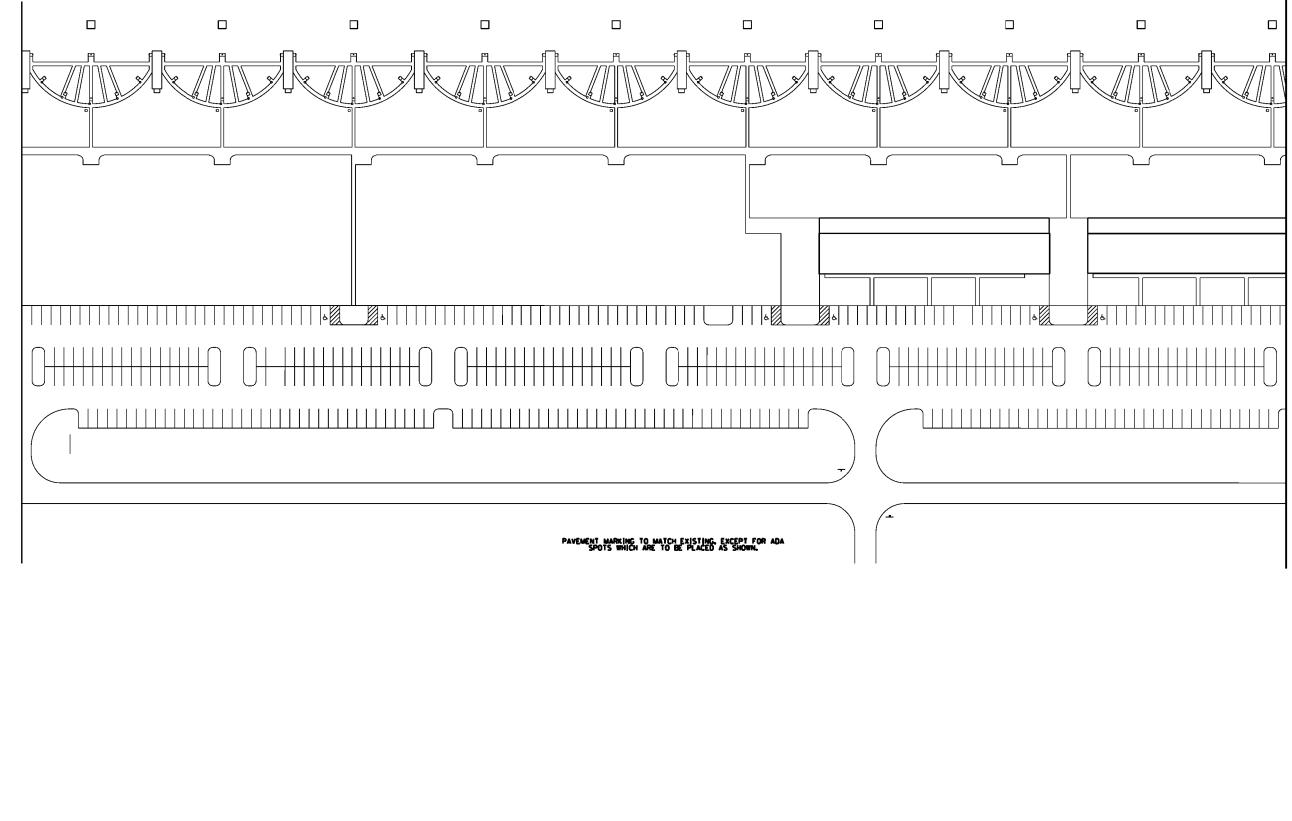
Plan View - World Shooting and Recreation Complex - Parking lot to be sealed

Contract 46915 Section: Plan Parking Lot RANDOLPH COUNTY SHEET 12 of 17



DDEL: \$MODELNAN F NAMF: \$FILF1\$

USER NAME = \$USER\$	DESIGNED -	REVISED -	STATE OF HUNDLO				F.A. BTE	SECTION	COUNTY	TOTAL SHEET			
	DRAWN -	REVISED -	STATE OF ILLINOIS			0111		AIGOI			SPARTA 2019	RANDOLPH	17 13
PLOT SCALE = \$SCALE\$	CHECKED -	REVISED -	DEPARTMENT OF TRANSPORTATION									CONTRACT	NO. 46915
PLOT DATE = \$DATE\$	DATE -	REVISED -		SCALE:	SHEET 01	OF 04	SHEETS	STA.	TO STA.		ILLINOIS FEE	. AID PROJECT	



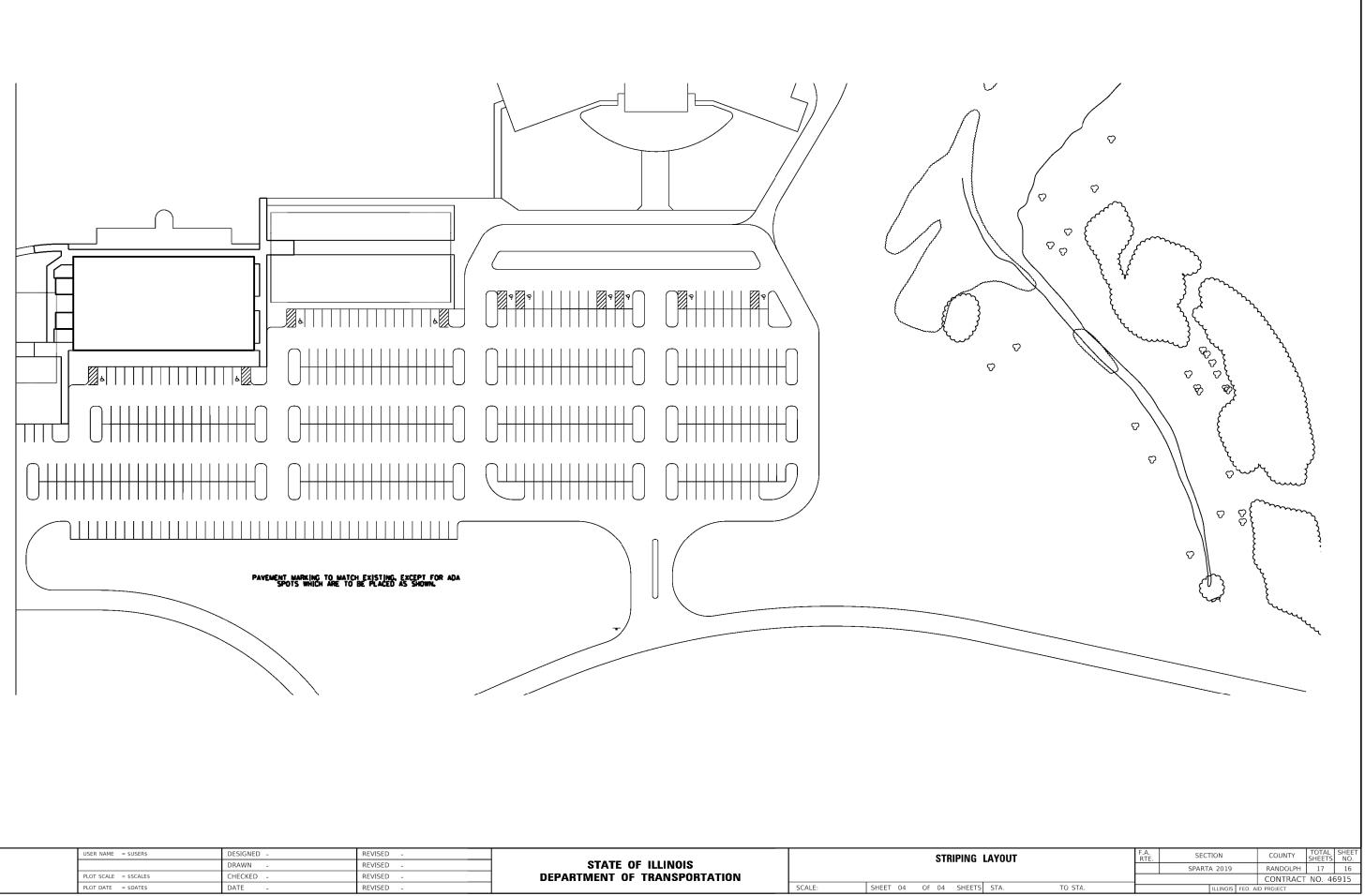
USER NAME = \$USER\$	DESIGNED -	REVISED -		STRIPING LAYOUT		F.A. BTE	SECTION	COUNTY	TOTAL SHEET	
	DRAWN -	REVISED -	STATE OF ILLINOIS					SPARTA 2019	RANDOLPH	17 14
PLOT SCALE = \$SCALE\$	CHECKED -	REVISED -	DEPARTMENT OF TRANSPORTATION						CONTRACT	NO. 46915
PLOT DATE = \$DATE\$	DATE -	REVISED -		SCALE:	SHEET 02 OF 04 SHEETS STA.	TO STA.		ILLINOIS FED.	AID PROJECT	

DEL: \$MODELNAN : NAMF: \$FILE! \$

PAVEMENT MARKING TO MATCH EXISTING, EXCEPT FOR ADA SPOTS WHICH ARE TO BE PLACED AS SHOWN,	

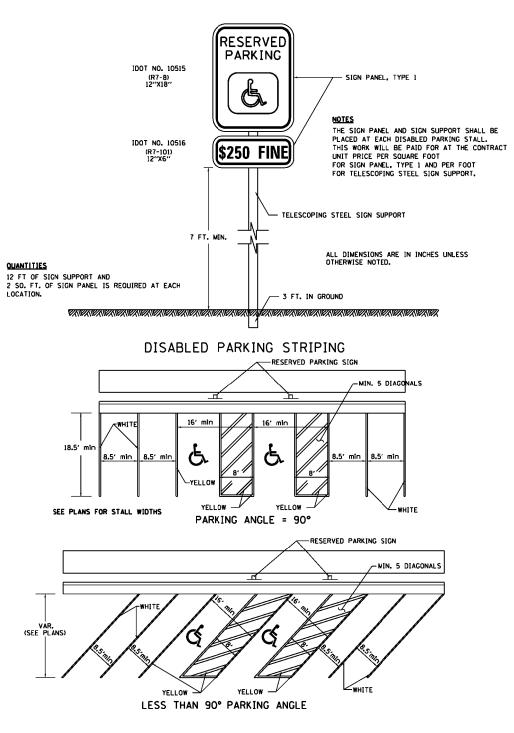
	USER NAME = \$USER\$	DESIGNED -	REVISED -			STRIPING LAYOUT	F.A. BTE	SECTION	COUNTY TO)TAL SHEET
		DRAWN -	REVISED -	STATE OF ILLINOIS				SPARTA 2019	RANDOLPH 1	17 15
_ F	PLOT SCALE = \$SCALE\$	CHECKED -	REVISED -	DEPARTMENT OF TRANSPORTATION					CONTRACT NO	0. 46915
1	PLOT DATE = \$DATE\$	DATE -	REVISED -		SCALE:	SHEET 03 OF 04 SHEETS STA. TO STA.		ILLINOIS FED. AID	PROJECT	

LAYOUT	F.A. RTE.	SECTION	COUNT



USER NAME = \$USER\$	DESIGNED -	REVISED -				стри	PING L	.AYO
	DRAWN -	REVISED -	STATE OF ILLINOIS			Jim	ING L	AIU
PLOT SCALE = \$SCALE\$	CHECKED -	REVISED -	DEPARTMENT OF TRANSPORTATION					
PLOT DATE = \$DATE\$	DATE -	REVISED -		SCALE:	SHEET 04	OF 04 5	SHEETS	STA.

RESERVED PARKING SIGN DETAIL



FILE NAME = USER NAME = #USER\$ DESIGNED - VJM REVISED -	
	SECTION COUNTY SHEET
opsilizels DRAWN - VJM REVISED STATE OF ILLINOIS	SPABIA_2019RANDOLPH1717
PLOT SCALE = \$SCALE\$ CHECKED - REVISED - DEPARTMENT OF TRANSPORTATION	CONTRACT NO. <u>46915</u>
\$MODELMAME\$ PLOT DATE : \$DATE \$ DATE - REVISED - SCALE: NIS SHEET _QI OF QISHEETS STA TO STA	ILLINOIS FED. AID PROJECT