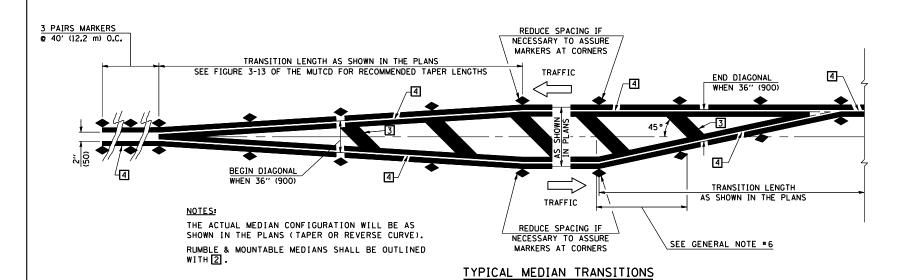
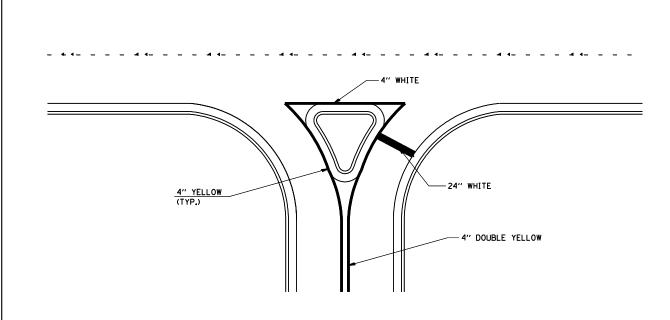
F.A.P. RTE.	SECTION	COUNTY	TOTAL SHEETS	SHE
332	47RS-12	VERMILION	24	2

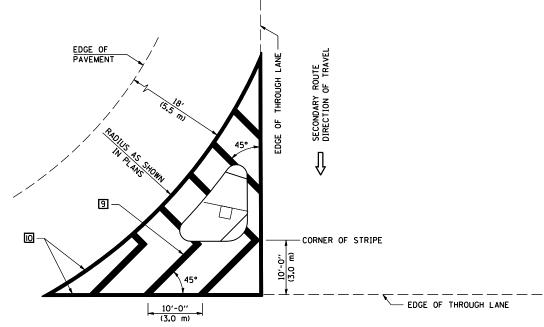


## GENERAL NOTES

- 1. WHEN MEDIANS ARE PRESENT, PAVEMENT MARKINGS ARE TO BE PLACED ADJACENT TO MEDIANS.
- SOME OF THE INFORMATION INCLUDED WITH THIS DETAIL MAY NOT BE APPLICABLE TO THIS IMPROVEMENT.
- 3. PAVEMENT MARKINGS ARE TO BE EXTENDED THROUGH OMISSIONS WHEN APPLICABLE.
- 4. A STRIPING KEY IS AVAILABLE ELSEWHERE AND SHALL BE SHOWN WHERE THE QUANTITIES ARE LISTED.
- 5. FINAL PAVEMENT MARKINGS SHALL BE IN PLACE PRIOR TO PLACING ANY RAISED REFLECTIVE PAVEMENT MARKERS.
- 6. THE FOLLOWING CRITERIA SHALL BE USED FOR SELECTING THE DIAGONAL PAVEMENT MARKING SPACING, <30 MPH USE 15' (<50 km/h USE 4.5 m) 30-45 MPH USE 20' (50-75 km/h USE 6.0 m) >45 MPH USE 30' (>75 km/h USE 9.0 m)



RIGHT IN - RIGHT OUT ACCESS



PRIMARY ROUTE DIRECTION OF TRAVEL

## <u>ISLAND</u>

Note: All dimensions are in INCHES (millimeters) unless otherwise shown.

O6	REVISIONS	NAME	ILLINOIS DEPARTMENT OF TRANSPORTATION	
06	REPLACED DETAIL F-5.25	TJB	TELINOIS DEI ANTIMENT OF TRANSPORTATION	
			PAVEMENT MARKING AND MARKERS (RURAL & URBAN APPLICATIONS)	
			DISTRICT 5 DETAIL NO. 7800AAAA	
			DISTILIOI S DEIAIE NO. 7000AAAA	