COUNTY TOTAL SHEET NO.

| F.A.P. | SECTION | SECTION | | SECTION | | SECTION | | SECTION | SECTION

STATE OF ILLINOIS

DEPARTMENT OF TRANSPORTATION

SANGAMON COUNTY C-96-542-07

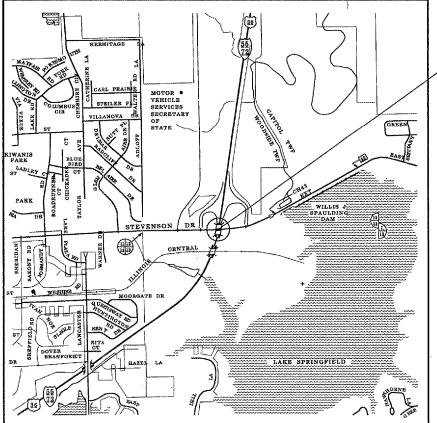
LAKE SPRINGFIELD

LOCATION MAP (SPRINGFIELD. IL)

DIVISION OF HIGHWAYS


PROPOSED HIGHWAY PLANS

FAP 663 (STEVENSON DRIVE) OVER FAI 55 SECTION (84-3HB-2)J



AVERAGE DAILY TRAFFIC = 10,606 (2003)

PROJECT ENGINEER: SAL MADONIA (217)-782-4761 PROJECT TECHNICIAN: TIM SLAGLE (217)-524-0946



INDEX OF SHEETS

3 SUMMARY OF QUANTITIES 4-6 GUARD RAIL DETAIL SHEETS

1 COVER SHEET 2 GENERAL NOTES

STANDARDS

001006 420001-06

606001-03 606301-03 630001-07

631031-06 635006-02 635011-01 701601-04 701801-03

702001-06 701101-01

CONFORM TO STANDARD SCALES. IN MAKING MEASUREMENTS

JOINT UTILITY LOCATION INFORMATION FOR EXCAVATION 1-800-892-0123

CONTRACT NO. 72A92

SANGAMON COUNTY


SECTION (84-3HB-2)J

FAI 55 / STEVENSON DRIVE

D-96-520-07

PROJECT LOCATION





PRINTED BY THE AUTHORITY OF THE STATE OF ILLINOIS

GENERAL NOTES

ANY REFERENCE TO A STANDARD IN THESE PLANS SHALL BE INTERPRETED TO MEAN THE EDITION AS INDICATED BY THE SUB NUMBER CALLED OUT IN THE STANDARDS LIST ON THE COVER SHEET OR THE COPY OF THE STANDARD INCLUDED IN THESE PLANS.

IN ADDITION TO FIELD SURVEYS, PLAN DIMENSIONS AND DETAILS RELATIVE TO THE EXISTING FACILITIES HAVE BEEN TAKEN FROM EXISTING PLANS AND ARE SUBJECT TO CONSTRUCTION VARIATIONS, IT SHALL BE THE CONTRACTOR'S RESPONSIBILITY TO VERIFY SUCH DIMENSIONS AND DETAILS IN THE FIELD. SUCH VARIATIONS SHALL NOT BE A CAUSE OF ADDITIONAL COMPENSATION DUE TO A CHANGE IN THE SCOPE OF WORK; HOWEVER, THE CONTRACTOR WILL BE PAID FOR THE QUANTITY ACTUALLY FURNISHED AT THE UNIT PRICE BID FOR THE WORK.

REMOVED CONCRETE OR BITUMINOUS PAVEMENT AND CONCRETE OR STONE CURB SHALL BE DISPOSED OF OUTSIDE THE LIMITS OF THE RIGHT-OF-WAY AT THE CONTRACTOR'S OWN EXPENSE AT LOCATIONS PROVIDED BY THE CONTRACTOR AND APPROVED BY THE ENGINEER.

EXISTING PAVEMENT, SIDEWALK, DRIVEWAY PAVEMENT, CURB, CURB AND GUTTER, ETC. DAMAGED DUE TO THE CONTRACTOR'S OPERATIONS AND NOT OTHERWISE NECESSARY TO REPLACE SHALL BE REPLACED AT THE EXPENSE OF THE CONTRACTOR.

ALL EXISTING DRAINAGE STRUCTURES, NOT BEING REMOVED BY THE CONTRACTOR, THAT ARE DAMAGED DURING CONSTRUCTION SHALL BE REPLACED AT THE CONTRACTOR'S EXPENSE.

THE LOCATION OF UNDERGROUND UTILITIES SHOWN ON THE PLANS REPRESENTS THE BEST KNOWLEDGE OF THE DEPARTMENT AND THE INDICATED ADJUSTMENTS OR RECONSTRUCTION ARE CONSIDERED TO BE REASONABLY ACCURATE. IT SHALL BE THE CONTRACTOR'S RESPONSIBILITY, AS DETAILED IN SECTION 563 OF THE STANDARD SPECIFICATIONS FOR ROAD AND BRIDGE CONSTRUCTION TO VERIFY LOCATIONS OF UNDERGROUND INSTALLATIONS BEFORE STARTING CONSTRUCTION OPERATIONS. THE CONTRACTOR SHALL INDEMNIFY THE DEPARTMENT, ITS OFFICERS, AND EMPLOYEES AGAINST ALL CLAIMS DUE TO DAMAGE TO CORPORATE OR PRIVATE PROPERTY RESULTING FROM THIS CONSTRUCTION OPERATIONS AS DESCRIBED IN ARTICLE 107.20 AND 107.26 OF THE STANDARD SPECIFICATIONS FOR ROAD AND BRIDGE CONSTRUCTION.

THE CONTRACTOR SHALL BE RESPONSIBLE FOR PROTECTING UTILITY PROPERTY FROM CONSTRUCTION OPERATIONS, AS OUTLINED IN ARTICLE 107.31 OF THE STANDARD SPECIFICATIONS. THE J.U.L.I.E. NUMBER IS 1-800-892-0123. A MINIMUM OF 48 HOURS ADVANCE NOTICE IS REQUIRED.

WHERE SECTION OR SUB-SECTION MONUMENTS ARE ENCOUNTERED, THE ENGINEER SHALL BE NOTIFIED BEFORE SUCH MONUMENTS ARE REMOVED. THE CONTRACTOR SHALL PROTECT AND CAREFULLY PRESERVE ALL MONUMENTS UNTIL AN AUTHOREIZED SURVEYOR OR AGENT HAS WITNESSED OR OTHERWISE REFERENCED. THEIR LOCATION. THE CONTRACTOR SHALL BE RESPONSIBLE FOR HAVING AN AUTHORIZED SURVEYOR RE-ESTABLISH ANY SECTION OR SUB-SECTION MONUMENTS DESTROYED BY HIS OPERATIONS.

RTE. SECTION COUNTY SHEETS NO.

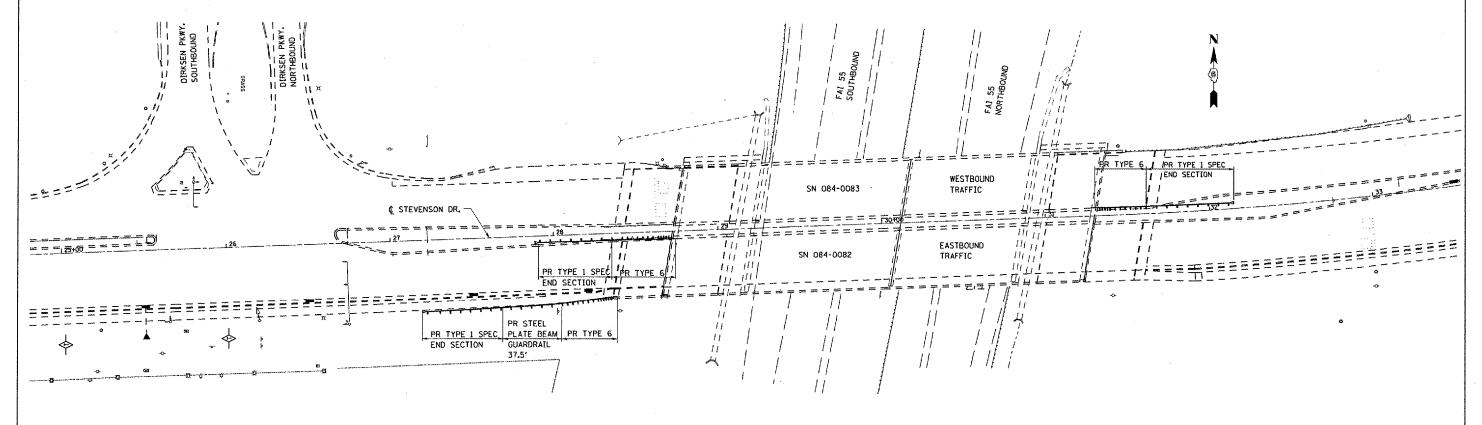
663 (84-3HB-2)J SANGAMON 6 2

STA. TO STA.

FED. ROAD DIST. NO. | ILLINOIS FED. AID PROJECT

COMMITMENTS

THERE ARE NO COMMITMENTS INVOLVED WITH THIS PROJECT.



GENERAL LOCATION FOR PROPOSED GUARDRAIL

ILLINOIS DEPARTMENT OF TRANSPORTATION

GENERAL NOTES

FAP 663 (STEVENSON DR.) OVER FAI 55 SECTION (84-3HB-2)J

SANGAMON COUNTY

SCALE: VERT. HORIZ.

DRAWN BY RTS CHECKED BY

CONTRACT NO. 72A92

	SUMMARY OF QUANTIT	IES		
	STEVENSON DRIVE CONSTRUCTION TYPE CODE SFTY-3J			
PAYCODE	PAY ITEM DECRIPTION	UNITS	TOTAL QUANTITY	URBAN 100%, STATE
44003700	MEDIAN REMOVAL SPECIAL	SQ FT	16	16
44000500	COMBINATION CONCRETE CURB AND GUTTER REMOVAL	FOOT	27.5	27.5
44000600	CONCRETE SIDEWALK REMOVAL	SQ FT	7. 5	7. 5
44002020	CONCRETE MEDIAN SURFACE REMOVAL	SQ FT	39. 4	39. 4
60600105	CONCRETE CURB,	FOOT	8	8
60604300	COMBINATION CONCRETE CURB & GUTTER, TYPE B-6.12 (VARIABLE WIDTH GUTTER FLAG)	FOOT	27. 5	27. 5
63000000	STEEL PLATE BEAM GUARDRAIL, TYPE A	FOOT	37.5	37.5
63100085	TRAFFIC BARRIER TERMINAL, TYPE 6	EACH	3	3
63100167	TRAFFIC BARRIER TERMINAL, TYPE 1 (SPECIAL) TANGENT	EACH	3	3
67100100	MOBILIZATION	L SUM	1	1
70102630	TRAFFIC CONTROL AND PROTECTION, STANDARD 701601	L SUM	1	1
70102640	TRAFFIC CONTROL AND PROTECTION, STANDARD 701801	L SUM	1	1
	`			

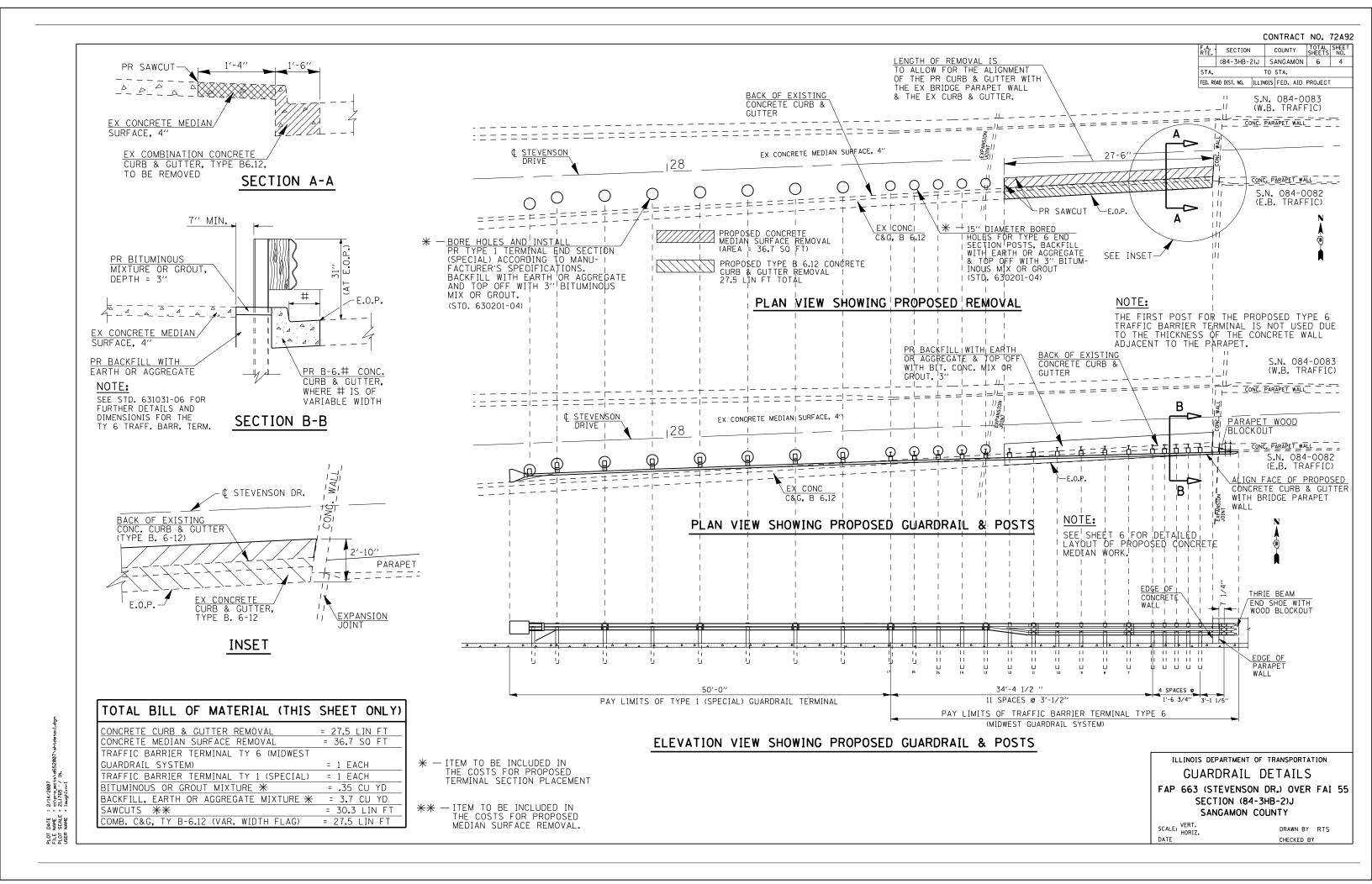
DISTRICT SIX	
EXAMINED 7 cm 30 OPERATIONS ENGINEER	20 <u>0</u> 7
EXAMINED 30	20 💍
PROGRAM IMPLEMENTATION ENGIN	EER
EXAMINED Jan 30	20 5]
PROGRAM DEVELOPMENT ENGINEER	

ILLINOIS DEPARTMENT OF TRANSPORTATION SUMMARY OF QUANTITIES FAP 663 (STEVENSON DR.) OVER FAI 55 SECTION (84-3HB-2)J SANGAMON COUNTY

Rev.

SCALE: VERT. HORIZ. DATE

DRAWN BY RTS CHECKED BY





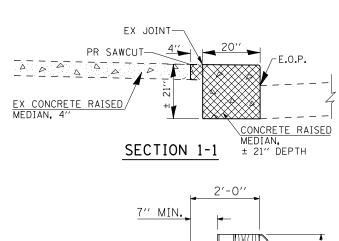
SECTION COUNTY TOTAL SHEETS

(84-3HB-2)J SANGAMON 6

TO STA.

FED. ROAD DIST. NO. ILLINOIS FED. AID PROJECT

STA.



PR BITUMINOUS

MIXTURE OR GROUT,

DEPTH = 3"

PR BACKFILL WITH

EARTH OR AGGREGATE

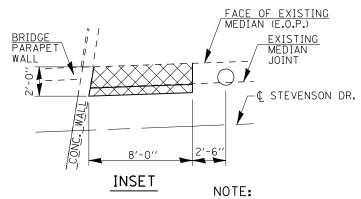
NOTE:

PR CONCRETE

CURB, 8" WIDTH

SEE STD. 631031-06 FOR FURTHER DETAILS AND DIMENSIONIS FOR THE TY 6 TRAFF. BARR. TERM.

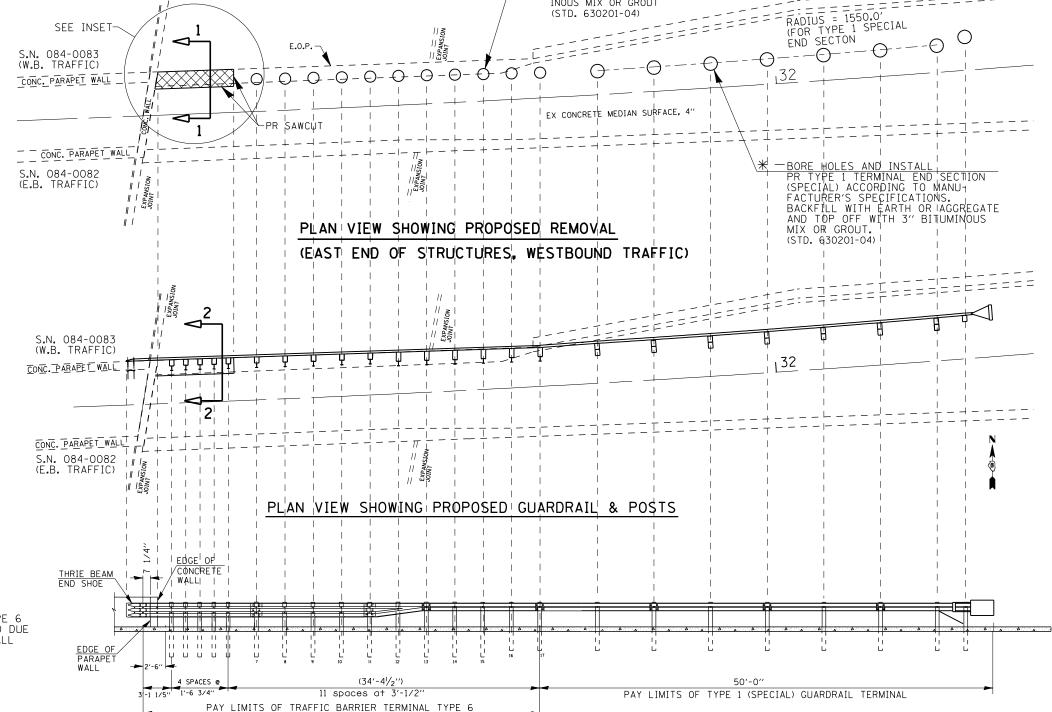
SECTION 2-2



THE FIRST POST FOR THE PROPOSED TYPE 6 TRAFFIC BARRIER TERMINAL IS NOT USED DUE TO THE THICKNESS OF THE CONCRETE WALL ADJACENT TO THE PARAPET.

TOTAL	BILL	OF	MATERIAL	(THIS	SHEET	ONLY)
CONCDETE	CLIDD	0// 1/	VIDIL		- 0 0 1	TNI ET

CONCRETE CURB, 8" WIDTH	= 8.0 LIN FT
MEDIAN REMOVAL SPECIAL (20" DEPTH) =	16.0 SQ FT
TRAFFIC BARRIER TERMINAL TY 6 (MIDWEST	
GUARDRAIL SYSTEM)	= 1 EACH
TRAFFIC BARRIER TERMINAL TY 1 (SPECIAL)	= 1 EACH
BITUMINOUS OR GROUT MIXTURE *	= .11 CU YD
BACKFILL, EARTH OR AGGREGATE MIXTURE *	= 2.4 CU YD
SAWCUTS **	= 9.7 LIN FT
CONCRETE MEDIAN SURFACE REMOVAL	= 2.7 FT YD



PROPOSED CONCRETE RAISED MEDIAN REMOVAL SPECIAL

(AREA = 16.0 SQ FT)

(MIDWEST GUARDRAIL SYSTEM)

ELEVATION VIEW SHOWING PROPOSED GUARDRAIL & POSTS

EXPANS JOINT 15" DIAMETER BORED
HOLES FOR TYPE 6 END
SECTION POSTS, BACKFILL
WITH EARTH OR AGGREGATE
& TOP OFF WITH 3" BITUMINOUS MIX OR GROUT

— ITEM TO BE INCLUDED IN THE COSTS FOR PROPOSED TERMINAL PLACEMENT

— ITEM TO BE INCLUDED IN THE COSTS FOR PROPOSED MEDIAN REMOVAL SPECIAL. ILLINOIS DEPARTMENT OF TRANSPORTATION
GUARDRAIL DETAILS

FAP 663 (STEVENSON DR.) OVER FAI 55
SECTION (84-3HB-2)J
SANGAMON COUNTY

SCALE: VERT. HORIZ.


DRAWN BY RTS
CHECKED BY

PLOT DATE = 2/14/2007 FILE NAME = ciyro,jects/d652007\shtde PLOT SCALE = 21,1765 '/ IN, USER NAME = loughlinrl

(84-3HB-2)J SANGAMON 6 6

STA. TO STA.

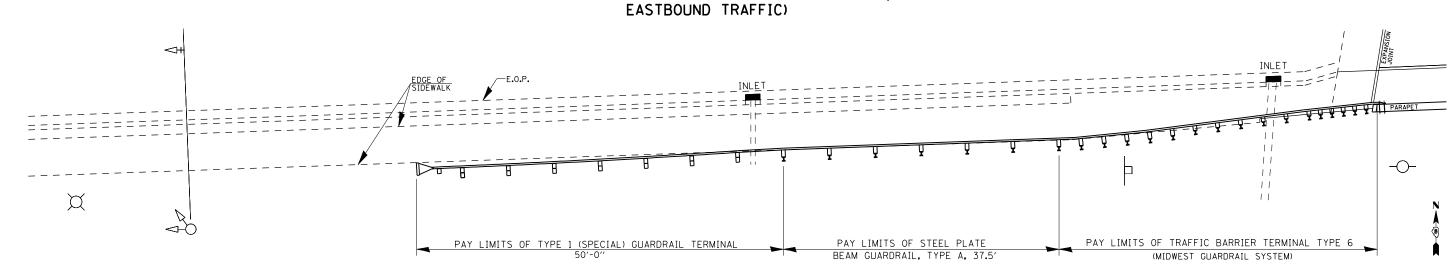
FED. ROAD DIST. NO. | ILLINOIS | FED. AID | PROJECT





PLAN VIEW SHOWING PROPOSED REMOVAL

(WEST END OF SOUTH STRUCTURE,



TOTAL BILL OF MATERIAL (THIS SHEET ONLY)

CONCRETE SIDEWALK REMOVAL (4" DEPTH)	= 7.50 SQ FT
TRAFFIC BARRIER TERMINAL TY 6 (MIDWEST	
GUARDRAIL SYSTEM)	= 1 EACH
TRAFFIC BARRIER TERMINAL TY 1 (SPECIAL)	= 1 EACH
STEEL PLATE BEAM GUARDRAIL, TYPE A	= 37.5 FOOT
SAWCUTS **	= 15.0 LIN FT
STEEL PLATE BEAM GUARDRAIL, TYPE A	

** — ITEM TO BE INCLUDED IN
THE COSTS FOR PROPOSED
CONCRETE SIDEWALK REMOVAL.

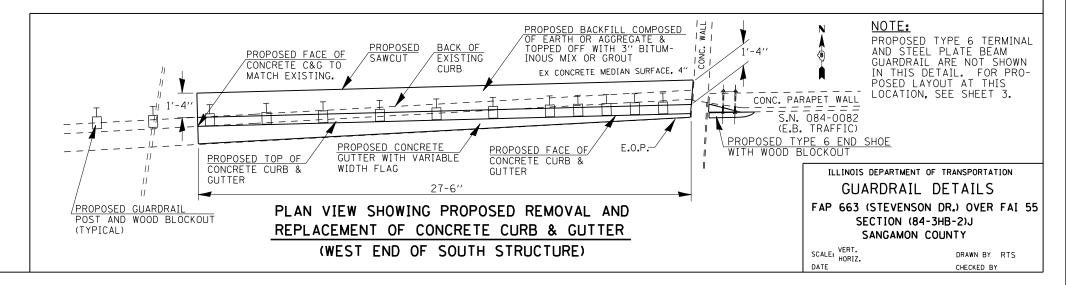
-E.O.P. INLET

15'-0''

INSET

SIDEWALK

PLAN VIEW SHOWING PROPOSED GUARDRAIL AND POSTS (WEST END OF SOUTH STRUCTURE, EASTBOUND TRAFFIC)



PLOT DATE = 2/14/2007 FILE NAME = c:\pro_jects\d652007\shtdetail PLOT SCALE = 2.1/765 \times\ny N. USER NAME = laughlinrl