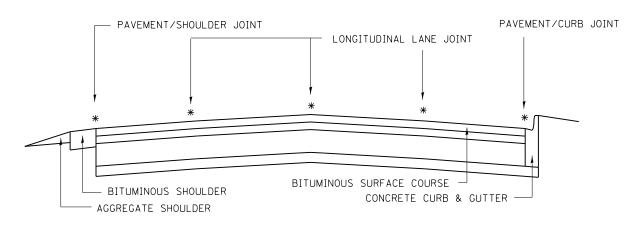
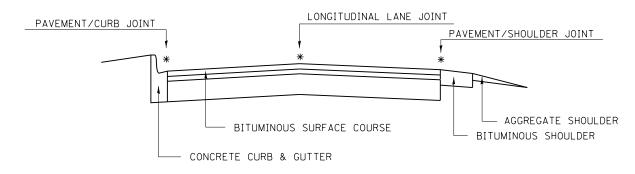


## MULTI-LANE DIVIDED PAVEMENT



## MULTI-LANE UNDIVIDED PAVEMENT

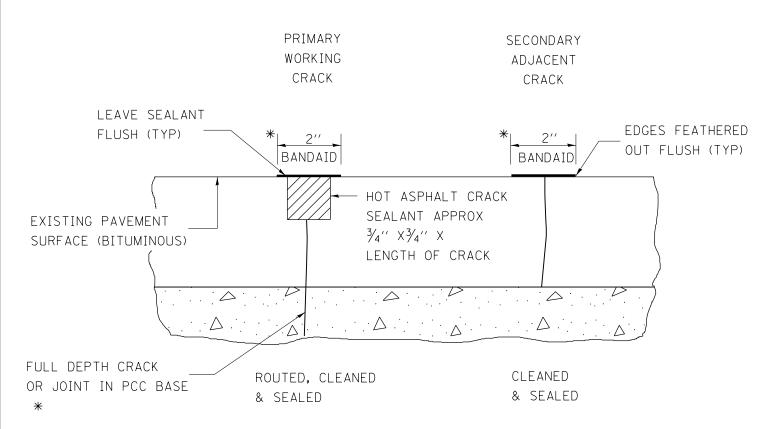


## TWO-LANE PAVEMENT

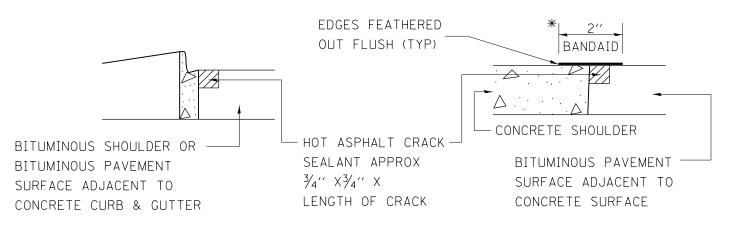
PROPOSED TRANSVERSE CRACK ROUTING (PAVEMENT) & CRACK FILLING LOCATIONS NOT SHOWN

\* PROPOSED LONGITUDINAL CRACK ROUTING (PAVEMENT) & CRACK FILLING LOCATIONS

GENERAL EXISTING TYPICAL SECTIONS



## LONGITUDINAL JOINT



CRACK & JOINT SEALING DETAIL

FILE NAME =	USER NAME = hamdanah	DESIGNED -	REVISED -
P123612-sht-plan.dgn		DRAWN -	REVISED -
	PLOT SCALE = 100.3059 '/ in.	CHECKED -	REVISED -
	PLOT DATE = 2/10/2012	DATE -	REVISED -

STATE OF ILLINOIS
DEPARTMENT OF TRANSPORTATION

CRACK & JOINT SEALING DETAIL									
	I-55	(NO	RTH	0F I-	80 T	O WI	EBER	RD.)	
	SHEET	NΩ	ΩF	SHE	FTS	STA		TO 4	S T

SCALE:

A.I. RTE.	SECTION	COUNTY	TOTAL SHEETS	SHEET NO.
55	2011-226-I	WILL	38	31
		CONTRACT	NO. 6	OR89
	ILLINOIS FED. A	ID PROJECT		