


 \circ

0


 \bigcirc

 \bigcirc





DESCRIPTION: THIS PROJECT CONSISTS OF APPLYING PAINT **PAVEMENT MARKING ON VARIOUS ROUTES IN VARIOUS COUNTIES OF DISTRICT 4**



| | | | | | | | | - I |
|-------------------|-------------|--------------|--------------------|----|---------------------------------------|------|-------------------|--------------|
| | CODE NO. | | | | ITEM | UNIT | TOTAL QUANTITY | |
| | | | - - | | · · · | | | + |
| | 67100100 | MOBILIZATION | 1 | | · · · · · · · · · · · · · · · · · · · | LSUM | 1 | + |
| | | | | | | | | \downarrow |
| | 78001110 | PAINT PAVEME | INT MARKING - LINE | 4" | | FOOT | 7550379 | 4 |
| | 78001130 | PAINT PAVEME | NT MÁRKING - LINE | 6" | | FOOT | 155207 | + |
| | | | | | | | | + |
| | 78001140 | PAINT PAVEME | ENT MARKING - LINE | 8" | | FOOT | 146453 | |
| | | | | | | | | - |
| | | | | | | | | |
| | | | | | | | | |
| | | | | | | | | |
| | | | | | · · · · · · · · · · · · · · · · · · · | | | |
| | | | | | | | | |
| | | | | | | | | |
| | | | | | | | | _ |
| | | | | | | | | |
| | | | | | | | | |
| | | | | | · · · · · · · · · · · · · · · · · · · | | | |
| | | | | | | | | |
| | | | | | | | | \downarrow |
| | | | | | | | | - |
| | | | | | | | | + |
| | | | | | | | | + |
| | | | | | · | | | 1 |
| Ŋ | | | | | | | | |
| methida | DESIGNED - | | REVISED - | | | | | _ |
| | DRAWN - | | REVISED - | | STATE OF ILLINOIS | CLIR | MARY OF QU | 1.4 |
| = 42.8000 ' / 10. | CHECKED - | | REVISED - | | DEPARTMENT OF TRANSPORTATION | 301 | | 1 |
| = 2/6/2018 | DATE - | | REVISED - | | | | | |
| | | | | | | | | _ |

| TITIES | F.A. RTE- VAR | SECTION D4 PAVEMENT MARKING 2018 | COUNTY TOTAL SHEETS VARIOUS 5 CONTRACT NO. | SHEET NO. |
|---------|--|---|--|---|
| | IF.A. | | 50111/J T07AI | SHFFT |
| | | · | | |
| | | | | |
| | | · · | | |
| | | · · | | |
| | | | | |
| | | | | |
| | | | | |
| | | | | |
| | | | | |
| | | | | |
| | | | | |
| | | | | |
| | | | | |
| | | | | |
| | | | | |
| | | | | |
| | | | | |
| | | | | |
| | | | | |
| | | | | |
| | | | | |
| | | | | |
| | | | | |
| | | | | |
| | | | | |
| 146453 | | | | |
| | | | | |
| 155207 | | | | |
| | | | | |
| 7550379 | | | | |
| | | | | |
| 1 | | | | |
| | | | | |
| 0021 | | | | |
| | | | | |
| VARIOUS | | | | |
| | COUNTIES 100% STATE 0021 1 7550379 155207 | VARIOUS COUNTIES 100% STATE 0021 1 7550379 155207 | VARIOUS COUNTIES 100% STATE 0021 1 1 7550379 155207 | VARIOUS COUNTIES 100% STATE 0021 1 7550379 155207 |

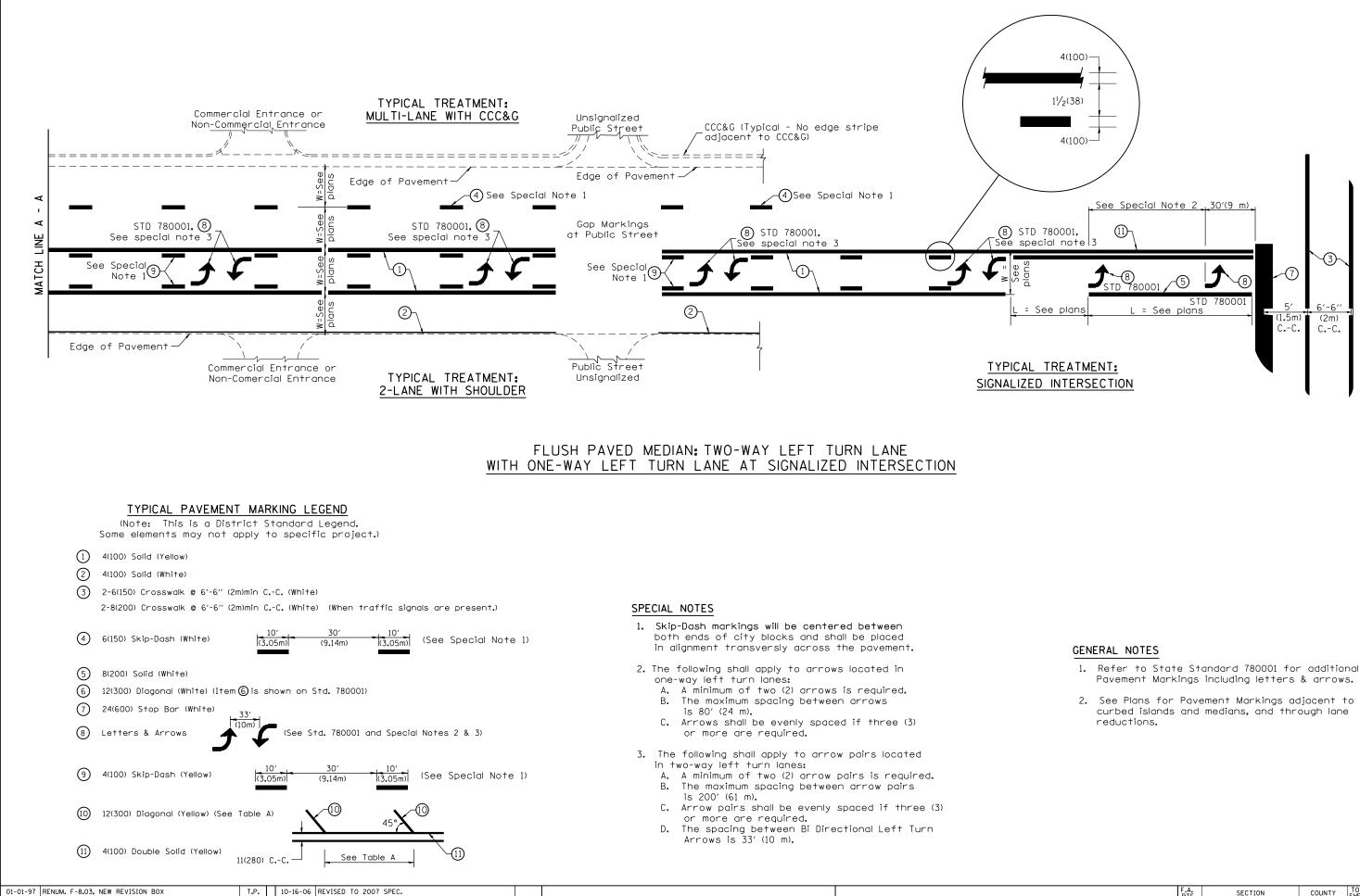
| | PAINT | PAVEMENT MARKINGS | | |
|---------------|-----------|-------------------|---------|---------|
| COUNTY | 4 | " | 6″ | 8″ |
| COUNTY | WHITE | YELLOW | WHITE | WHITE |
| FULTON | 1,555,940 | 752,335 | 0 | 6,262 |
| HENDERSON | 162,299 | 94,902 | 4,562 | 4,346 |
| HENRY | 55,416 | 13,939 | 0 | 0 |
| KNOX | 622,757 | 369,879 | 15,548 | 23,465 |
| MARSHALL | 194,761 | 84,935 | 0 | 2,351 |
| MCDONOUGH | 741,437 | 283,422 | 0 | 223 |
| MERCER | 0 | 0 | 0 | 0 |
| PEORIA | 665,273 | 599,760 | 93,388 | 64,052 |
| SCHUYLER | 46,900 | 23,079 | 0 | 0 |
| STARK | 56,310 | 29,473 | 0 | 0 |
| TAZEWELL | 444,793 | 297,921 | 25,480 | 23,227 |
| WARREN | 0 | 0 | 0 | 0 |
| WOODFORD | 204,263 | 101,396 | 0 | 1,527 |
| MISCELLANEOUS | 86,456 | 62,733 | 16,229 | 21,000 |
| SUB-TOTAL | 4,836,605 | 2,713,774 | 155,207 | 146,453 |
| TOTAL | 7,550 |),379 | 155,207 | 146,453 |

| MOBILIZATION | | | | | | | |
|------------------|-------|--|--|--|--|--|--|
| LOCATION | L SUM | | | | | | |
| VARIOUS COUNTIES | 1 | | | | | | |

| USER NAME = lababidism | DESIGNED - | REVISED - | | | | | |
|------------------------------|------------|-----------|------------------------------|--------|-------|---------|--------|
| | DRAWN - | REVISED - | STATE OF ILLINOIS | SCH | | UANTITI | ES & J |
| PLOT SCALE = 40.0000 ' / in. | CHECKED - | REVISED - | DEPARTMENT OF TRANSPORTATION | 1 | | | |
| PLOT DATE = 2/6/2018 | DATE - | REVISED - | | SCALE: | SHEET | OF | SHEETS |

FOR PAVEMENT MARKING LOCATIONS CONTACT: BILL HARRMAN 309–693–5176 OR DARRYL HOLMES 309-734-3721

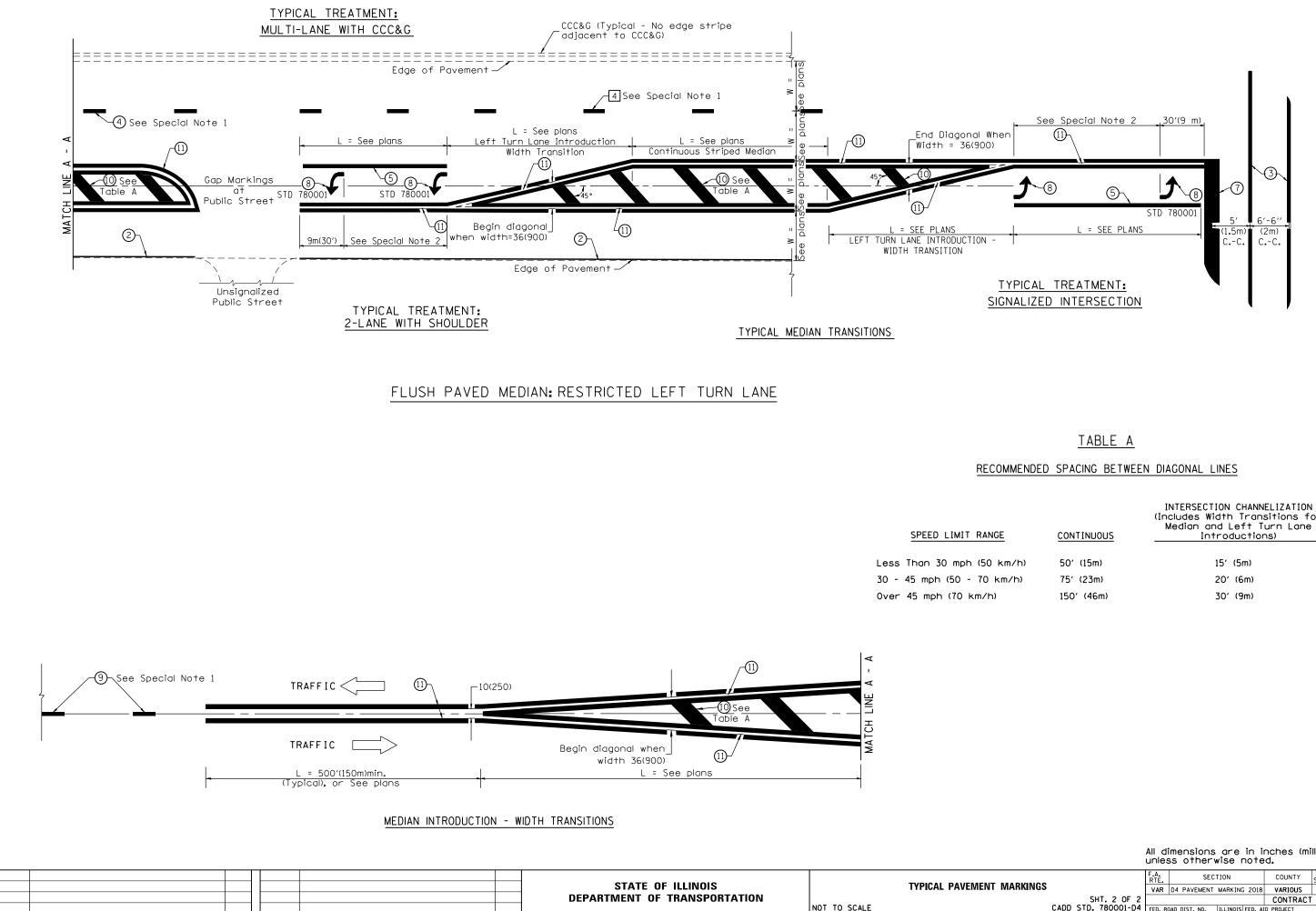
| JOB SPECIFIC NOTES | | | SECTION | | | COUNTY | TOTAL SHEETS | SHEET NO. |
|--------------------|--|----|----------|----------|---------|------------|-----------------|--------------|
| | | D4 | PAVEMENT | MARKING | G 2018 | VARIOUS | 5 | 3 |
| 1 | | | | | | CONTRACT | NO. 68 | 3E07 |
| STA. TO STA. | | | | ILLINOIS | FED. AI | ID PROJECT | | |



DESIGNER

STATE OF ILLINOIS 02-07-97 ADD BI DIRECTIONAL DIMENSION J.A. TYPICAL PAVEMENT 10-97 CORRECT BI DIRECTIONAL DIMENSION J.A. **DEPARTMENT OF TRANSPORTATION** NOT TO SCALE 08-02 ADD CROSSWALK DMNS. WITH T.S. M.A.

| | | | F.A. RTE. | SECTION | | | COUNTY | TOTAL SHEETS | SHEET NO. | | |
|-------------|------|------|--------------|---------|-----|-----------|----------|-----------------|--------------|-------|------|
| T MARKINGS | | | | | | PAVEMENT | MARKING | 2018 | VARIOUS | 5 | 4 |
| SHT. 1 OF 2 | | | | | | | | | CONTRACT | NO. 6 | 8E07 |
| | CADD | STD. | 780001-D4 | FED. R | DAD | DIST. NO. | ILLINOIS | FED. AI | D PROJECT | | |



| NGE | CONTINUOUS | (Includes Width Transitions for Median and Left Turn Lane Introductions) |
|---------|------------|--|
|) km/h) | 50' (15m) | 15′ (5m) |
| km/h) | 75' (23m) | 20' (6m) |
| h) | 150' (46m) | 30' (9m) |
| | | |

All dimensions are in inches (millimeters) unless otherwise noted.

| | | | F.A. SECTION | | | | | | COUNTY | TOTAL SHEETS | SHEET NO. |
|-----------|------|------|--------------|---------|-----|-----------|----------|---------|-----------|-----------------|--------------|
| T MARKING | 5 | | | VAR | D4 | PAVEMENT | MARKING | 2018 | VARIOUS | 5 | 5 |
| | | | HT. 2 OF 2 | | | | | | CONTRACT | NO. 6 | 8E07 |
| | CADD | STD. | 780001-D4 | FED. RO | DAD | DIST. NO. | ILLINOIS | FED. AI | D PROJECT | | |
| | CADD | 510. | 780001-04 | FED. RO | DAD | DIST. NO. | ILLINOIS | FED. AI | D PROJECT | | |