04-27-2018 LETTING ITEM 096

STATE OF ILLINOIS **DEPARTMENT OF TRANSPORTATION**

SECTION (34)RS-2 VERMILION 12



CURRENT TRAFFIC DATA

FOR INDEX OF SHEETS, SEE SHEET NO. 2

FOR SUMMARY OF QUANTITIES, SEE SHEET NO. 4

E.A.U. 7009

2017 A.D.T. = 3450 P.U.& P.C. = 3184 = 176 MU = 90

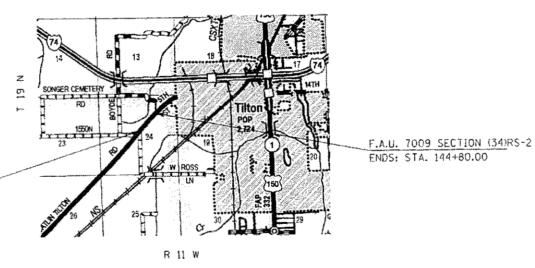
DESIGN DESIGNATION

MAJOR COLLECTOR

PROPOSED HIGHWAY PLANS

F.A.U. 7009 (CATLIN-TILTON RD.) SECTION (34)RS-2 **PROJECT RESURFACING VERMILION COUNTY**

C-95-029-18 **WEST OF TILTON**



F.A.U. 7009 SECTION (34)RS-2 BEGINS: STA. 135+00.00

FULL SIZE PLANS HAVE BEEN PREPARED USING STANDARD ENGINEERING SCALES. REDUCED SIZED PLANS WILL NOT CONFORM TO STANDARD SCALES. IN MAKING MEASUREMENTS ON REDUCED PLANS, THE ABOVE SCALES MAY BE USED.

JOINT UTILITY LOCATION INFORMATION FOR EXCAVATION 1-800-892-0123 OR 811

TOWNSHIP

: CATLIN

PROJECT ENGINEER : JASON STULTS

SQUAD LEADER

: GREG EAGLIN

DESIGNER

: MATTHEW MURPHY

PHONE: 217-465-4181 CONTRACT NO. 70D06

GROSS LENGTH = 980.00 FT. = 0.186 MILE NET LENGTH = 980.00 FT. = 9.186 MILE

STATE OF ILLINOIS DEPARTMENT OF TRANSPORTATION

> PRINTED BY THE AUTHORITY OF THE STATE OF ILLINOIS

INDEX OF SHEETS

LIST OF STANDARDS

SHEET NO.	DESCRIPTION	STANDARD NO.	NAME_OF_STANDARD
1	COVER SHEET	000001-06	STANDARD SYMBOLS, ABBREVIATIONS AND PATTERNS
2	INDEX OF SHEETS	001006	DECIMAL OF AN INCH AND OF A FOOT
2	LIST OF STANDARDS	701301-04	LANE CLOSURE, 2L, 2W, SHORT TIME OPERATIONS
3	GENERAL NOTES	701311-03	LANE CLOSURE, 2L, 2W MOVING OPERATIONS - DAY ONLY
4	SUMMARY OF QUANTITIES	701501-06	URBAN LANE CLOSURE, 2L, 2W, UNDIVIDED
5-6	EXISTING AND PROPOSED TYPICAL CROSS SECTIONS	701502-08	URBAN LANE CLOSURE, 2L, 2W, WITH BIDIRECTIONAL LEFT TURN LANE
7	SCHEDULE OF QUANTITIES	701901-07	TRAFFIC CONTROL DEVICES
8	PAVEMENT MARKING PLAN	780001-05	TYPICAL PAVEMENT MARKINGS
9-12	DETAIL FOR PAVEMENT MARKING AND MARKERS (RURAL & URBAN APPLICATIONS)		

USER NAME = eaglinga	DESIGNED -	REVISED -	
	DRAWN -	REVISED -	
PLOT SCALE = 40.0000 ' / in.	CHECKED -	REVISED -	
PLOT DATE = 2/2/2018	DATE -	REVISED -	- 1

STATE OF ILLINOIS
DEPARTMENT OF TRANSPORTATION

		INDEX	OF SH	EETS
		LIST OF	STANI	DARDS
SCALE: 20	SHEET	OF	SHEETS	STA.

GENERAL NOTES

G.N.-100

ENGLISH UNITS OF MEASUREMENT SHALL GOVERN OVER AND SUPERSEDE ANY METRIC UNITS SHOWN IN THIS CONTRACT. WHERE INCLUDED, METRIC UNITS ARE FOR INFORMATION ONLY.

G.N.-100A

ELECTRONIC FILES AND/OR ELECTRONIC SURVEY INFORMATION INCLUDING CADD FILES WILL NOT BE AVAILABLE TO THE CONTRACTOR.

G.N.-105.09A

ALL ELEVATIONS SHOWN IN THE PLANS ARE BASED ON NORTH AMERICAN VERTICAL DATUM OF 1988, (NAVD 88)

G.N.-406

THE QUANTITIES INCLUDED IN THE PLANS FOR HOT-MIX ASPHALT RESURFACING ARE INTENDED TO GIVE THE COVERAGE SHOWN ON THE TYPICAL CROSS SECTIONS. IT IS NOT INITENDED TO INCREASE THE THICKNESS OF THE HOT-MIX ASPHALT MIXTURES IN ORDER TO USE ALL OF THE QUANTITIES INCLUDED IN THE CONTRACT.

G.N.- 406H Mixture Requirements

THE FOLLOWING MIXTURE REQUIREMENTS ARE APPLICABLE FOR THIS PROJECT.

Location	Catlin-Tilton Rd
Mixture Use	Surface
AC/PG	PG 64-22
Design Air Voids	4.0% @ Ndes=50
Mix Comp(Gradation)	IL 9.5
Friction Aggregate	Mix C
Mixture Weight	112
Quality Management Program	QC/QA
Sublot Size	N.A.

G.N.-703A

SHORT TERM PAVEMENT MARKING SHALL BE APPLIED TO THE PAVEMENT AFTER ANY OF THE FOLLOWING: COLD MILLING AND / OR PLACING BITUMINOUS MATERIALS (TACK COAT), LEVELING BINDER (MACHINE METHOD), BINDER AND SURFACE COURSES. SHORT TERM PAVEMENT MARKING PLACED ON THE SURFACE SHALL COINCIDE WITH THE FINAL PAVEMENT STRIPING. SHORT TERM PAVEMENT MARKINIG PLACED PRIOR TO THE SURFACE SHALL COINCIDE WITH THE EXISTING PAVEMENT MARKINGS. USE 4 FEET PER 40 FEET OR (OR 10% PER STATION).

G.N.-1004.01

COARSE AGGREGATE GRADATION CA-10 MAY BE USED WHENEVER COARSE AGGREGATE CA-6 IS SPECIFIED IN THE STANDARD SPECIFICATIONS.

COMMITMENTS

THERE ARE NO COMMITMENTS FOR THIS CONTRACT.

USER NAME = eaglinga	DESIGNED -	REVISED -								F.A.U.	SECTION	COUNT	TOTAL	SHEET
	DRAWN -	REVISED -	STATE OF ILLINOIS	GENERAL NOTES				7009	(34)RS-2	VERMILIO	M 12	3 110.		
PLOT SCALE = 40.0000 ' / in.	CHECKED -	REVISED -	DEPARTMENT OF TRANSPORTATION							7003	(34)(3-2	VC10-11C1	ACT NO. 7	70006
PLOT DATE = 2/2/2018	DATE -	REVISED -		SCALE: 20	SHEET	OF	SHEETS	STA.	TO STA.		ILLINO			10000

SUMMARY OF QUANTITIES

LOCATION OF WORK:

FAU 7009

URBAN / 2 LANE

COUNTY:

VERMILION

STA. 135+00.00

STA. 144+80.00

FUNDING BREAKOUT:

100% STATE

CONSTRUCTION CODE:

0005

CODE #

ITEM

UNIT TOTAL QUANTITY

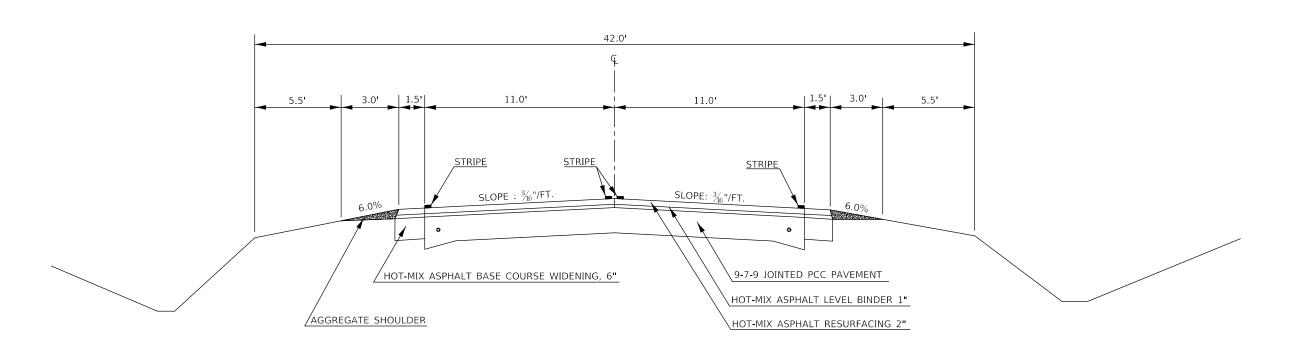
			
40600290	BITUMINOUS MATERIALS (TACK COAT)	POUND	1458.0
40600990	TEMPORARY RAMP	SO YD	68.0
40603310	HOT-MIX ASPHALT SURFACE COURSE, MIX "C", N50	TON	545.0
44000161	HOT-MIX ASPHALT SURFACE REMOVAL, 3"	SQ YD	3240.0
48102100	AGGREGATE WEDGE SHOULDER, TYPE B	TON	54.0
67100100	MOBILIZATION	LSUM	1.0
70102620	TRAFFIC CONTROL AND PROTECTION, STANDARD 701501	LSUM	1.0
70102622	TRAFFIC CONTROL AND PROTECTION, STANDARD 701502	LSUM	1.0
70300100	SHORT TERM PAVEMENT MARKING	FOOT	196.0
70300150	SHORT TERM PAVEMENT MARKING REMOVAL	SQ FT	33. 0
78001100	PAINT PAVEMENT MARKING - LETTERS & SYMBOLS	SQ FT	32.0
78001110	PAINT PAVEMENT MARKING - LINE 4"	FOOT	3731.0
78001150	PAINT PAVEMENT MARKING - LINE 12"	FOOT	136.0

SPECIATY ITEMS

USER NAME = eaglinga	DESIGNED -	REVISED -		SUMMARY OF QUANTITIES					F.A.U. RTF	SECTION	COUNTY	TOTAL SHEET
	DRAWN -	REVISED -	STATE OF ILLINOIS					7009	(34)RS-2	VERMILION	12 4	
PLOT SCALE = 40.0000 ' J in.	CHECKED -	REVISED -	DEPARTMENT OF TRANSPORTATION	DEPARTMENT OF TRANSPORTATION				1-1,	CONTRACT	NO. 70D06		
PLOT DATE = 2/2/2018	DATE -	REVISED -		SCALE: 20	SHEET 1 OF 1	SHEETS	STA.	TO STA.		ILLINOIS FED. A	D PROJECT	

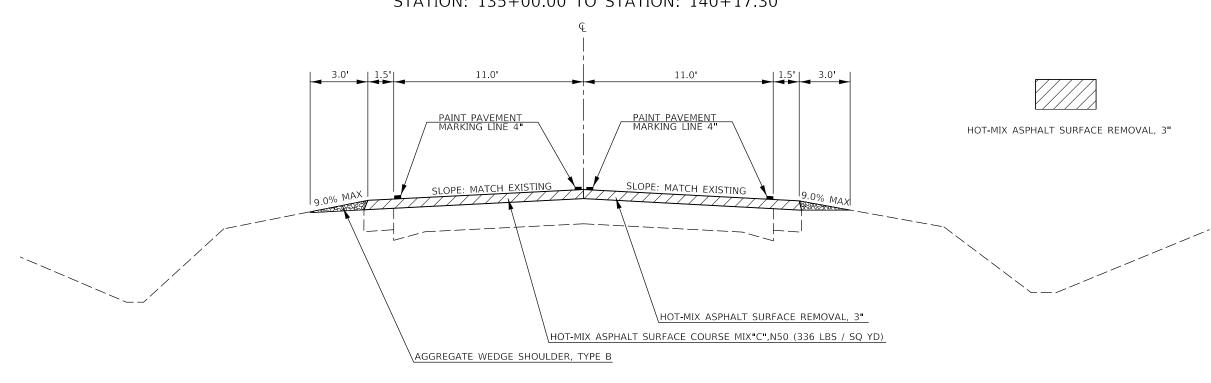
EXISTING TYPICAL CROSS SECTION

STATION: 135+00.00 TO STATION: 140+17.30



PROPOSED TYPICAL CROSS SECTION

STATION: 135+00.00 TO STATION: 140+17.30



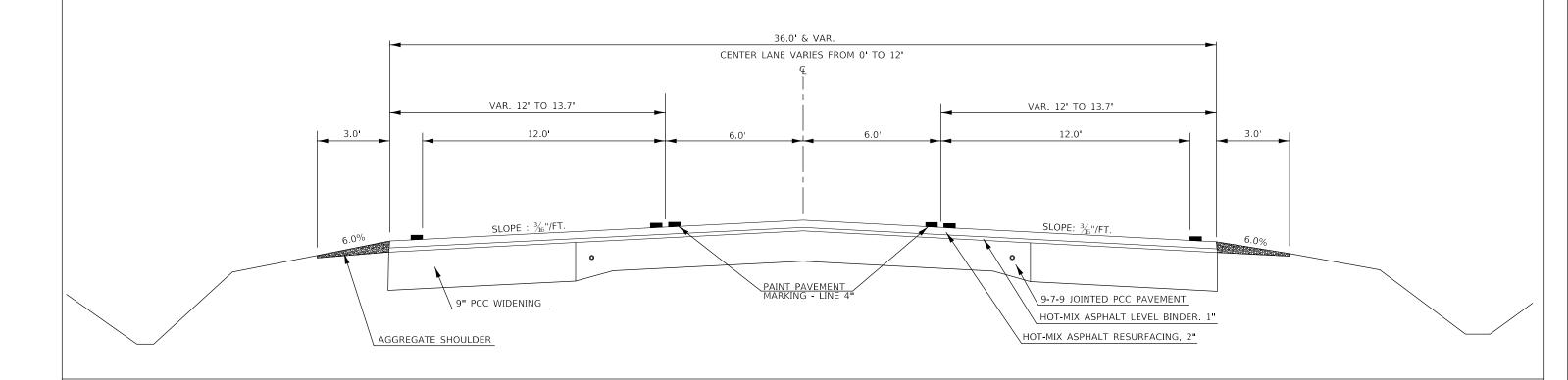
oben none cogningo	BESIGNED	MEVISED	
	DRAWN -	REVISED -	STATE OF ILLINOIS
PLOT SCALE = 40.0000 ' / in.	CHECKED -	REVISED -	DEPARTMENT OF TRANSPORTATION
PLOT DATE = 2/2/2018	DATE -	REVISED -	

	Т	YPICAL	CROSS S	ECTIONS	S
SCALE: NONE	SHEET 1	OF 2	SHEETS	STA.	TO STA.

RTE	SECTION			COUNTY	SHEETS	NO.		
7009	(34)	VERMILION	12	5				
				CONTRACT	NO. 70	D06		
		ILLINOIS	FED. AID PROJECT					

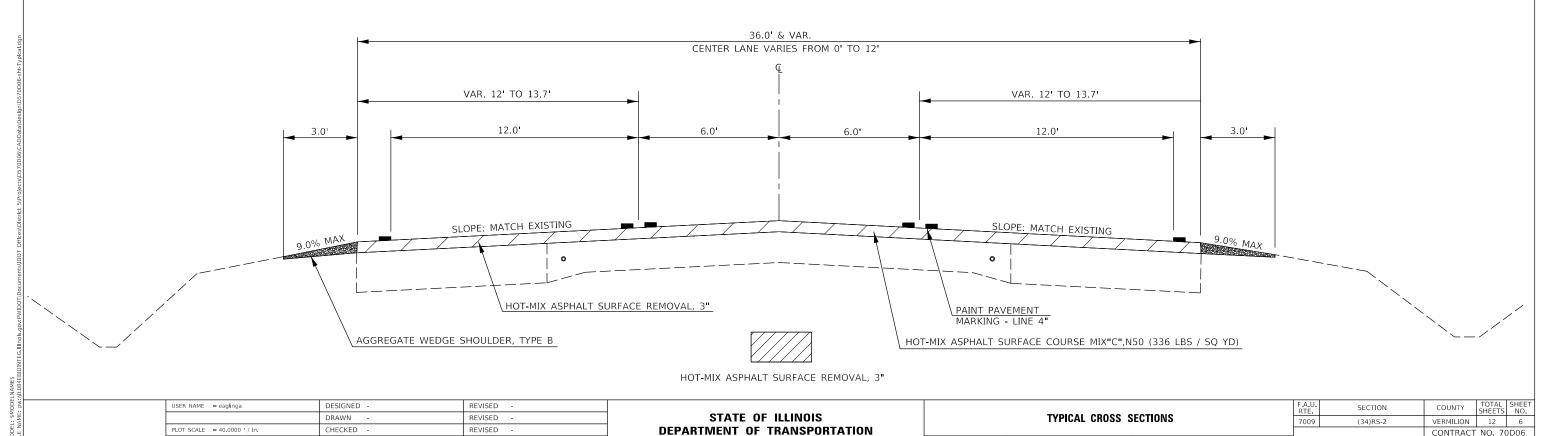


STATION: 140+17.30 TO STATION: 144+80.00



PROPOSED TYPICAL CROSS SECTION

STATION: 140+17.30 TO STATION: 144+80.00



SCALE: NONE

SHEET 2 OF 2 SHEETS STA.

CONTRACT NO. 70D06

SCHEDULE OF QUANTITIES

10600290	BITUMINIOUS	MATEDIAL	$T \land C \lor$	$C \cap A T$
400000790	BI HIMHINI UHS	MAIFRIAL	IAUN	CUAL

 STATION
 TO
 STATION
 POUND

 135+00.00
 144+80.00
 1457.8

 TOTAL:
 1458.0

40600990 TEMPORARY RAMP

 STATION
 TO
 STATION
 WIDTH
 SQ_YD

 135+00.00
 135+06.00
 24.5
 27.22

 144+74.00
 144+80.00
 36.0
 40.00

 TOTAL:
 67.22

 USE:
 68.00

40603310 HOT-MIX ASPHALT SURFACE COURSE, MIX "C", N50

 STATION
 TO
 STATION
 TONS

 135+00.00
 144+80
 544.3

 TOTAL:
 545.0

44000161 HOT-MIX ASPHALT SURFACE REMOVAL 3.0

 STATION
 TO
 STATION
 SQ YD

 135+00.00
 144+80.00
 3239.4

 TOTAL:
 3240.0

48102100 AGGREGATE WEDGE SHOULDERS TYPE B

 STATION
 OFFSET
 TO
 STATION
 OFFSET
 TON

 135+00.00
 13.0'
 LT.
 144+80.00
 18.0'
 LT.
 29.40

 135+00.00
 13.0'
 RT.
 142+62.00
 17.0'
 RT.
 22.86

 144+19.50
 17.0'
 RT.
 144+80.00
 18.0'
 RT.
 1.74

 TOTAL:
 54.00

70300100 SHORT TERM PAVEMENT MARKING

<u>STATION</u> TO <u>STATION</u> <u>FOOT</u> 135+00.00 144+80.00 <u>196.00</u> SKIP DASH CENTER LINE TOTAL: 196.00

70300150 SHORT TERM PAVEMENT MARKING REMOVAL

<u>STATION</u> TO <u>STATION</u> 135+00.00 144+80.00 <u>SQ. FT.</u> 32.34 SKIP DASH CENTER LINE TOTAL: 32.34 USE: 33.00

78001100 PAINT PAVEMENT MARKING-LETTERS & SYMBOL

 STATION
 OFFSET
 SO FT

 143+44.50
 CENTER
 32.0

78001110 PAINT PAVEMENT MARKING-LINE 4

/ // 1 1 / / 4 1 / 1 1 1 1 1 1 1 1	_ 1 4 1 1417 11 11	VIIIO EIIIE					
				4	4" Double	4" Yellow	
STATION	ΤO	STATION	<u>4" White</u>	<u>4" Yellow</u>	<u>Yellow</u>	<u>Skip Dash</u>	
135+00.00		144+80.00	1960.0				
135+00.00		139+84.50				121.10	
143+02.30		144+80.00				88.90	
139+84.50		140+17.30			65.60		
140+17.30		143+02.30			1140.00		
143+02.30		144+80.00		355.40			TOTAL
			1960.00	355.40	1205.60	210.00	3731.00
						USE:	3731.00

78001150 PAINT PAVEMENT MARKING-LINE 12

STATION 140+41.40 140+61.40 140+81.40 141+01.40 141+21.40 141+41.40 141+81.40 141+81.40 142+01.40 142+21.40 142+41.40 142+61.40		FOOT 2.7 3.8 4.9 5.9 7.0 8.1 9.2 10.2 11.3 12.4 13.4
142+41.40	TOTAL: USE:	13.4

SCALE:

 USER NAME
 = eaglinga
 DESIGNED
 REVISED

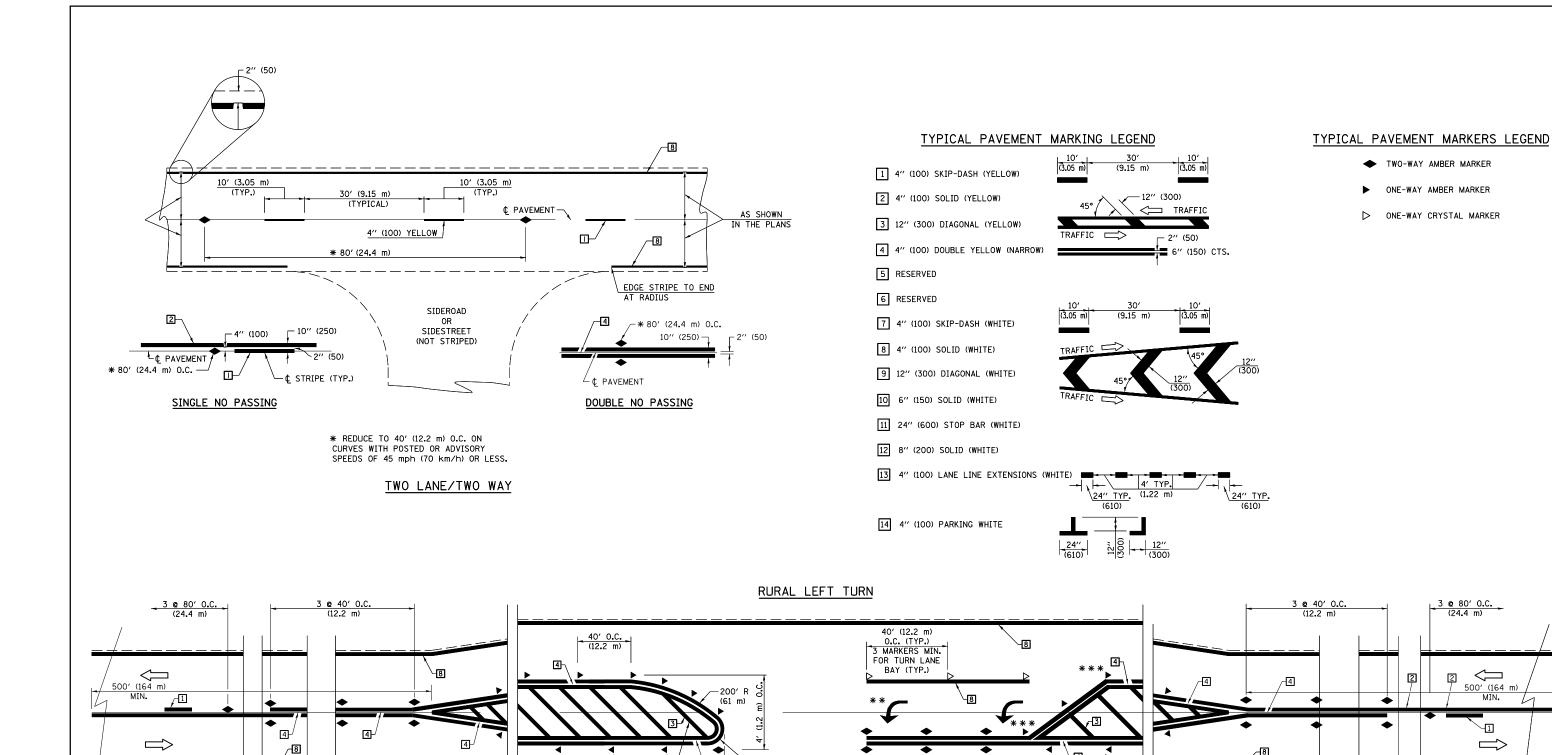
 DRAWN
 REVISED

 PLOT SCALE
 = 40.0000 '/ in.
 CHECKED
 REVISED

 PLOT DATE
 = 2/2/2018
 DATE
 REVISED

STATE OF ILLINOIS
DEPARTMENT OF TRANSPORTATION

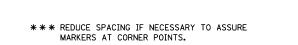
PAVING AND PAVEMENT MARKING PLAN 4" WHITE PROJECT BEGINS: EXISTING BUTT JOINT STA. 135+00.00 STA. 139+84.50 STA. 140+00.00 30.0 FAU 7009 (CATLIN-TILTON RD) 135+00 (CATLIN-TILTON RD) MATCH LINE 4" YELLOW 4" WHITE 4" WHITE SKIP DASH PROJECT ENDS: STA. 144+80.00 4" WHITE 4" WHITE _20'-0" 4" YELLOW 140+00.00 O.C. FAU 7009 (CATLIN-TILTON RD) MATCH LINE 4" YELLOW SKIP DASH 4" WHITE 12" YELLOW DOUBLE 4" YELLOW NO PROPOSED WORK AT 143+42 00 SCHOOL ENTRANCE WEST ELEMENTARY SCHOOL ENTRANCE JSER NAME = eaglinga DESIGNED -REVISED SECTION COUNTY SHEETS NO. VERMILION 12 8 STATE OF ILLINOIS **PAVEMENT MARKING PLAN** DRAWN REVISED (34)RS-2 CHECKED REVISED **DEPARTMENT OF TRANSPORTATION** CONTRACT NO. 70D06 PLOT DATE = 2/2/2018 DATE SHEET 1 OF 1 SHEETS STA. 139+84.30 TO STA. 147+73.00



— 2' (600 mm) R

SEE GENERAL NOTE #6 15' - 25' (4.6 m - 7.6 m) OR AS SHOWN IN PLANS

> STRIPED SIDEROAD OR SIDESTREET

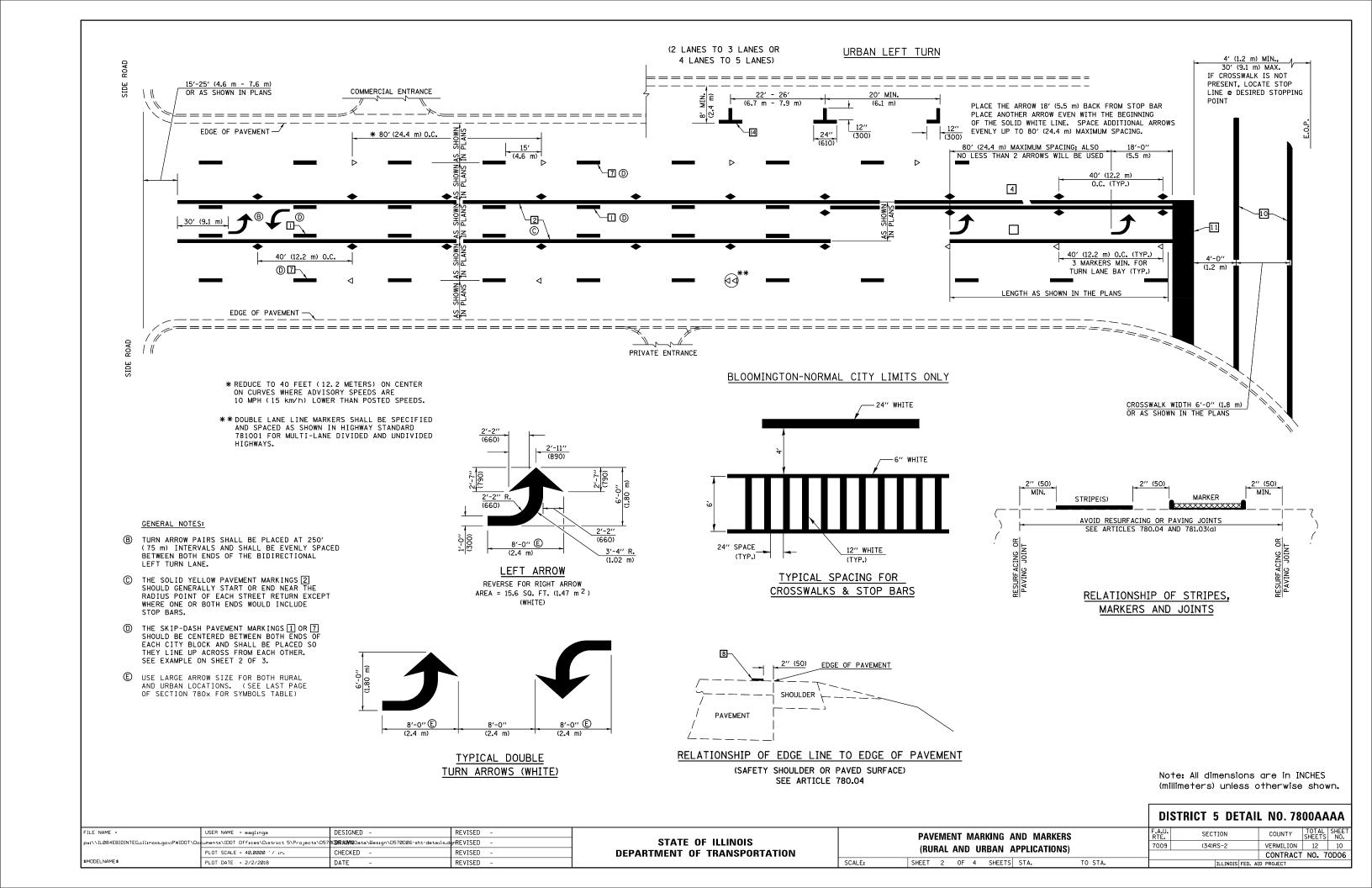


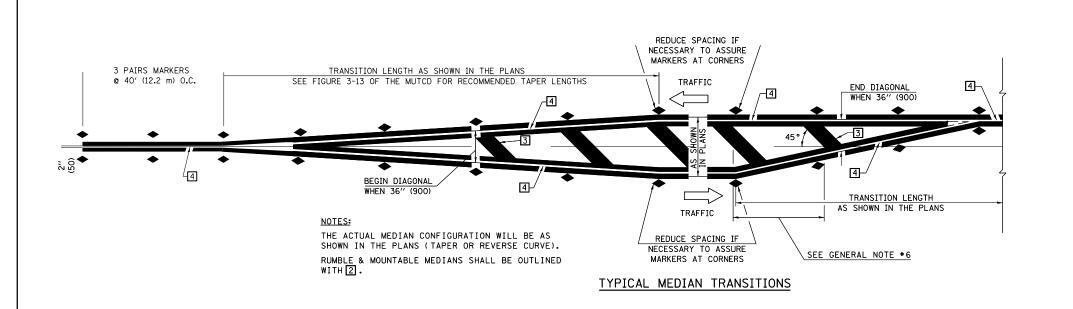
40′ 0.C. (12.2 m)

** TURN ARROWS SHALL BE PLACED AS SHOWN ON SHEET *2.

Note: All dimensions are in INCHES (millimeters) unless otherwise shown.

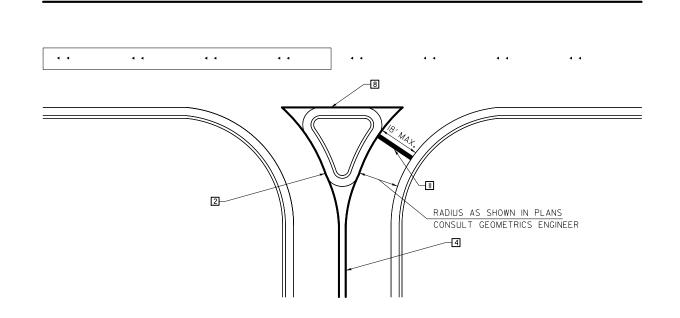
					DISTRICT 5 [ETAIL NO. 7800AAAA			
FILE NAME =	USER NAME = eaglinga	DESIGNED -	REVISED -			PAVEMENT MARKING AND MARKERS	F.A.U. RTE.	SECTION	COUNTY TOTAL SHEET SHEETS NO.			
pw:\\ L084EBIDINTEG.: ll:nois.gov:PWIDOT\ Documents\ DOT Offices\ District 5\ Projects\ D578CBRAWMNData\ Design\ D570D06-sht-details.dgrREVISED - PLOT SCALE = 40.0000 '/ in. CHECKED - REVISED -		STATE OF ILLINOIS	(RURAL AND URBAN APPILICATIONS)			(34)RS-2	VERMILION 12 9					
	PLOT SCALE = 40.0000 ' / in.	CHECKED -	REVISED -	DEPARTMENT OF TRANSPORTATION	,				CONTRACT NO. 70D06			
\$MODELNAME\$	PLOT DATE = 2/2/2018	DATE -	REVISED -		SCALE: SHEET 1 OF 4 SHEETS STA. TO STA.			ILLINOIS FED.	AID PROJECT			



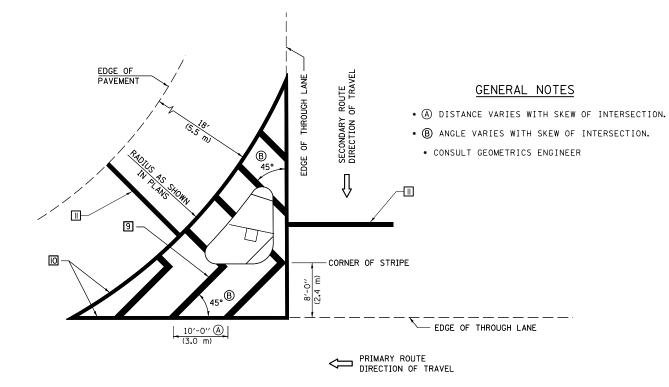


GENERAL NOTES

- 1. WHEN MEDIANS ARE PRESENT, PAVEMENT MARKINGS ARE TO BE PLACED ADJACENT TO MEDIANS.
- SOME OF THE INFORMATION INCLUDED WITH THIS DETAIL MAY NOT BE APPLICABLE TO THIS IMPROVEMENT.
- PAVEMENT MARKINGS ARE TO BE EXTENDED THROUGH OMISSIONS WHEN APPLICABLE.
- 4. A STRIPING KEY IS AVAILABLE ELSEWHERE AND SHALL BE SHOWN WHERE THE QUANTITIES ARE LISTED.
- 5. FINAL PAVEMENT MARKINGS SHALL BE IN PLACE PRIOR TO PLACING ANY RAISED REFLECTIVE PAVEMENT MARKERS.
- 6. THE FOLLOWING CRITERIA SHALL BE USED FOR SELECTING THE DIAGONAL PAVEMENT MARKING SPACING, (30 MPH USE 15' (<50 km/h USE 4.5 m) 30-45 MPH USE 20' (50-75 km/h USE 6.0 m) >45 MPH USE 30' (>75 km/h USE 9.0 m)



RIGHT IN - RIGHT OUT ACCESS

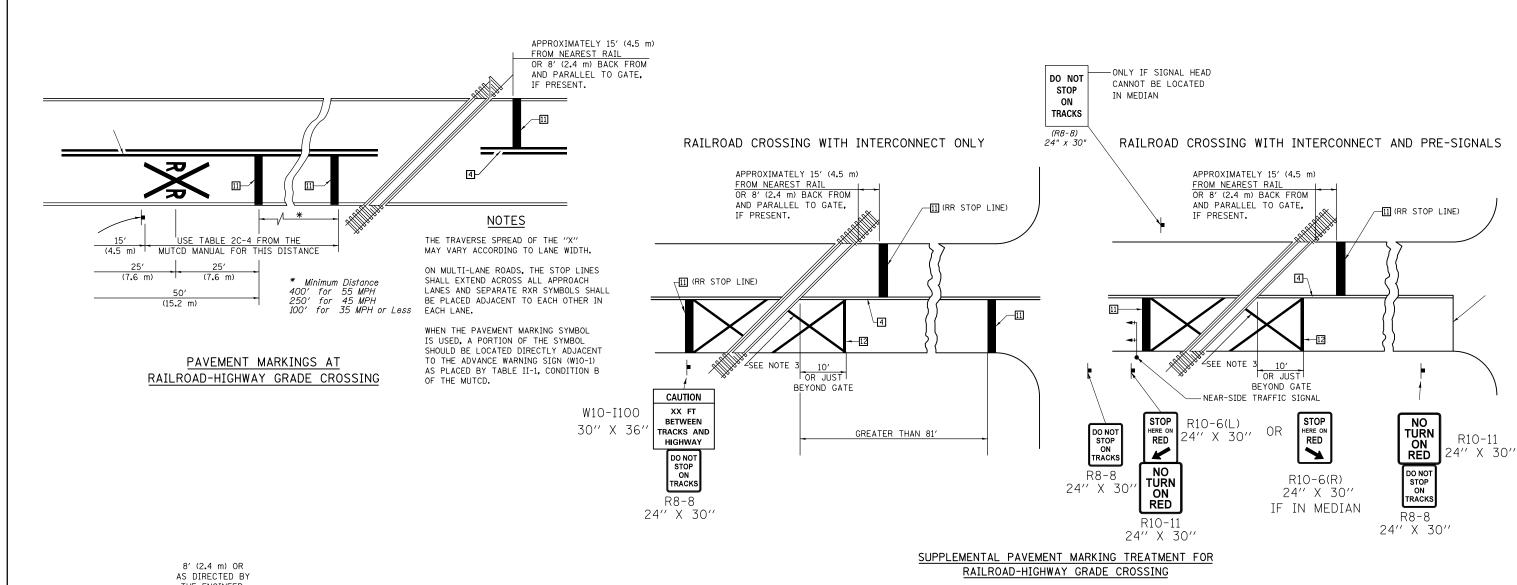


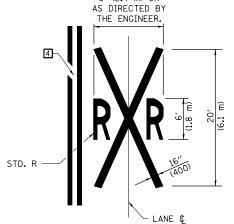
<u>ISLAND</u>

Note: All dimensions are in INCHES (millimeters) unless otherwise shown.

DISTRICT 5	DETAIL	NO.	7800AAAA
------------	--------	-----	-----------------

FILE NAME =	USER NAME = eaglinga	DESIGNED -	REVISED -			PAVEMENT MARKING AND MARKERS	F.A.U.	SECTION	COUNTY	TOTAL SHEET
pw:\\ILØ84EBIDINTEG.:lll:no:s.gov:PWIDOT\Do	cuments\IDOT Offices\District 5\Projects\D57	OCDRAMMData\Design\D570D06-sht-details.c	REVISED -	STATE OF ILLINOIS			7009	(34)RS-2	VERMILION	12 11
	PLOT SCALE = 40.0000 ' / in.	CHECKED -	REVISED -	DEPARTMENT OF TRANSPORTATION		(RURAL AND URBAN APPLICATIONS)				NO. 70D06
\$MODELNAME\$	PLOT DATE = 2/2/2018	DATE -	REVISED -		SCALE:	SHEET 3 OF 4 SHEETS STA. TO STA.		ILLINOIS FED. AID	D PROJECT	





ALTERNATE SIGNS



STOP HERE ON RED

R10-6a(L) R10-6a(R) 24" X 30" 24" X 30"

GENERAL NOTES

- 1. SUPPLEMENTAL PAVEMENT MARKINGS TO BE INSTALLED ONLY ON APPROACHES TO INTERSECTIONS CONTROLLED BY TRAFFIC SIGNALS WHICH ARE INTERCONNECTED WITH THE RAILROAD WARNING SIGNALS.
- 2. EXTEND PAVEMENT MARKINGS TO THE INTERSECTION ONLY WHERE NEAR-SIDE TRAFFIC SIGNALS ARE USED.
- 3. 6" WHITE PAVEMENT MARKINGS AT 45° TO PAVEMENT, 8' CENTER TO CENTER.
- 4. XX DISTANCE TO BE SHOWN ON SIGN MEASURED FROM A POINT 6 FEET FROM THE RAIL CLOSEST TO THE INTERSECTION OR FROM THE CLOSEST POINT ALONG THE EXIT GATE IF PRESENT OVER THE ROADWAY WHEN IN THE LOWERED POSITION TO THE STOP BAR OR CROSSWALK, WHICH EVER IS CLOSEST, ROUNDED DOWN TO NEAREST 5 FEET. WHERE THERE IS NO STOP LINE, MEASURE TO POINT WHERE DRIVER HAS A VIEW OF APPROACHING TRAFFIC.
- 5. THE CLEARANCE SIGN IS ALSO TO BE USED AS AN INTERIM MEASURE AT LOCATIONS WITH INTERCONNECTED INTERSECTION TRAFFIC SIGNALS WHERE IT IS PLANNED TO CHANGE THEM TO NEAR-SIDE SIGNALS AT A FUTURE TIME. IN THIS CASE, THE DISTANCE TO BE SHOWN ON THE SIGN IS MEASURED FROM THE EDGE OF THE STRIPED-OUT AREA INSTEAD OF 6 FEET FROM THE RAIL. THE SIGN IS TO BE REMOVED WHEN THE NEAR-SIDE SIGNALS ARE INSTALLED AND THE PAVEMENT MARKINGS EXTENDED TO THE INTERSECTION.

Note: All dimensions are in INCHES (millimeters) unless otherwise shown.

							DISTRICT !	5 DETAIL	NO. 780	AAAA0(
FILE NAME =	USER NAME = eaglinga	DESIGNED -	REVISED -			PAVEMENT MARKING AND MARKERS	F.A.U. SECT	ΓΙΟΝ	COUNTY	TOTAL SHEET
pw:\\ILØ84EBIDINTEG.:ll:nois.gov:PWIDOT\De	ocuments\IDOT Offices\District 5\Projects\	\D57 000R\A045 0Data\ D esign\D570D06-sht-details.	derREVISED -	STATE OF ILLINOIS			7009 (34)F	RS-2	VERMILION	12 12
	PLOT SCALE = 40.0000 '/ 10.	CHECKED -	REVISED -	DEPARTMENT OF TRANSPORTATION		(RURAL AND URBAN APPLICATIONS)			CONTRACT	NO. 70D06
\$MODELNAME\$	PLOT DATE = 2/2/2018	DATE -	REVISED -		SCALE:	SHEET 4 OF 4 SHEETS STA. TO STA.		ILLINOIS FED. AID	PROJECT	