0

0

STATE OF ILLINOIS

DEPARTMENT OF TRANSPORTATION

SECTION PERE MARQUETTE 2018 JERSEY

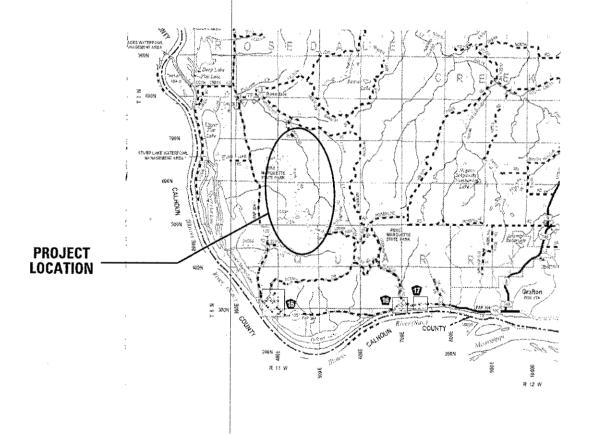
ILLINOIS CONTRACT NO. 46912

FOR INDEX OF SHEETS, SEE SHEET NO. 02

PROPOSED HIGHWAY PLANS

PERE MARQUETTE STATE PARK **SECTION PERE MARQUETTE 2018 PROJECT** OIL AND CHIP JERSEY COUNTY

C-30-027-18



GROSS AND NET LENGTH = xx MILES INTERNAL PARK ROADS

ENGINEERING SCALES. REDUCED SIZED PLANS WILL NOT CONFORM TO STANDARD SCALES, IN MAKING MEASUREMENTS ON REDUCED PLANS, THE ABOVE SCALES MAY BE USED.

JOINT UTILITY LOCATION INFORMATION FOR EXCAVATION 1-800-892-0123


OR 811

PROJECT ENGINEER VINCE MADONIA 217 /782-4074

CONTRACT NO. 46912

LOCATION OF SECTION INDICATED THUS: --

IDNR FILE # 4-17-037



PRINTED BY THE AUTHORITY OF THE STATE OF ILLINOIS

GENERAL NOTES:

- 1. ANY REFERENCE TO A STANDARD IN THESE PLANS SHALL BE INTERPRETED TO MEAN THE EDITION AS INDICATED BY THE SUB NUMBER LISTED IN THE INDEX OF SHEETS OR THE COPY OF THE STANDARD INCLUDED IN THESE PLANS.
- 2. IN ADDITION TO FIELD SURVEYS, PLAN DIMENSIONS AND DETAILS RELATIVE TO THE EXISTING FACILITIES HAVE BEEN TAKEN FROM EXISTING PLANS AND ARE SUBJECT TO CONSTRUCTION VARIATIONS. IT SHALL BE THE CONTRACTOR'S RESPONSIBILITY TO VERIFY SUCH DIMENSIONS AND DETAILS IN THE FIELD. SUCH VARIATIONS SHALL NOT BE A CAUSE FOR ADDITIONAL COMPENSATION DUE TO A CHANGE IN THE SCOPE OF WORK; HOWEVER, THE CONTRACTOR WILL BE PAID FOR THE QUANTITY ACTUALLY FURNISHED AT THE UNIT PRICE BID FOR THE WORK.
- 3. THE CONTRACTOR SHALL BE RESPONSIBLE FOR PROTECTING UTILITY PROPERTY FROM CONSTRUCTION OPERATIONS, AS OUTLINED IN ARTICLE 107.31 OF THE STANDARD SPECIFICATIONS. THE J.U.L.I.E. NUMBER IS 1-800-892-0123. A MINIMUM OF 48 HOURS ADVANCE NOTICE IS REQUIRED.
- 4. COVER AND SEAL AGGREGATE SHALL BE CRUSHED LIMESTONE

INDEX OF SHEETS

- 1 COVER SHEET
- 2 STANDARDS AND GENERAL NOTES
- 3 SUMMARY OF QUANTITIES
- 4-5 SCHEDULES
- 6 OVERALL SITE PLAN

HIGHWAY STANDARDS

000001-06 701901-07 BLR 18-6 BLR 17-4 BLR 21-9 BLR 22-7

The Following HMA mixture Requirements are									
applicable to this project:									
Locations Location J Throughout Project									
	(Camp Potawatomi Rd.)								
Mixture Uses	Binder Course	Patching							
PG	PG 64-22	PG 64-22							
Design Air Voids	4.0% @ N50	4.0% @ N50							
Mixture Composition	IL 19.0	IL 9.5							
Friction Aggregate	N/A	Mix C							
Quality Management Program	QC/QA	QC/QA							
Sublot Size	N/A	N/A							

FILE NAME =	USER NAME = \$USER\$	DESIGNED -	REVISED -		STANDARDS AND GENERAL NOTES F.A. SECTION COUNTY SHEETS		SECTION	COUNTY	TOTAL SHEET SHEETS NO.		
\$FILEL\$		DRAWN -	REVISED -	STATE OF ILLINOIS			6 2				
	PLOT SCALE = \$SCALE\$	CHECKED -	REVISED -	DEPARTMENT OF TRANSPORTATION							T NO. 46912
\$MDDELNAME\$	PLOT DATE = \$DATE\$	DATE	REVISED -		SCALE: SHEET 1 OF 1 SHEETS STA. TO STA. ILLINOIS FED. AID PROJECT						

			PARK ROADS 100% STATE ROADWAY
	LIAME	TOTAL	0005
			RURAL 125.0
BITOIVIIINOUS IVIATERIALS (COVER AIND SEAL COATS)			*
COVER COAT AGGREGATE	TON	417	417
SEAL COAT AGGREGATE	TON	417	417
BITUMINOUS MATERIALS (TACK COAT)	POUND	925.0	925.0
HOT-MIX ASPHALT BINDER COURSE, IL-19.0, N50	TON	346	346
MOBILIZATION	LSUM	1	1
HOT-MIX ASPHALT FOR MAINTENANCE	TON	151.0	151.0
	SEAL COAT AGGREGATE BITUMINOUS MATERIALS (TACK COAT) HOT-MIX ASPHALT BINDER COURSE, IL-19.0, N50 MOBILIZATION	BITUMINOUS MATERIALS (COVER AND SEAL COATS) COVER COAT AGGREGATE TON SEAL COAT AGGREGATE TON BITUMINOUS MATERIALS (TACK COAT) POUND HOT-MIX ASPHALT BINDER COURSE, IL-19.0, N50 TON MOBILIZATION LSUM	ITEM BITUMINOUS MATERIALS (COVER AND SEAL COATS) COVER COAT AGGREGATE TON 417 SEAL COAT AGGREGATE TON 417 BITUMINOUS MATERIALS (TACK COAT) HOT-MIX ASPHALT BINDER COURSE, IL-19.0, N50 MOBILIZATION LSUM 1

	FILE NAME =	USER NAME = \$USER\$	DESIGNED -	REVISED -					F.A. RTE.	SECTION	COUNTY	TOTAL SHEET SHEETS NO.
	FILEL		DRAWN -	REVISED -	STATE OF ILLINOIS		SUMMARY OF QUA	ANTITIES		PERE MARQUETTE 2018	JERSEY	6 3
- 1		PLOT SCALE : *SCALE*	CHECKED -	REVISED -	DEPARTMENT OF TRANSPORTATION						CONTRAC	CT NO. 46912
L	MDDELNAMES	PLOT DATE = *DATE*	DATE -	REVISED -		SCALE:	SHEET I OF I SHEETS	STA. TO STA.		ILLINDIS FED. A	ID PROJECT	

40300400 - BITUMINOUS MATERIALS (COVER AND SEAL COATS)

LETTER	NAME	LENGTH (FT.)	WIDTH (FT.)	TON
A	UPPER CAMPGROUND	RD 15840	11	58.1
В	CAMP PIASA RD.	913	10	3.0
C	CAMP PIASA RD.	782	10	2.6
D	CAMP PIASA RD.	2035	10	6.8
E	CAMP PIASA RD.	1406	10	4.7
F	CAMP OUATOGA RD.	6938	10	23.1
G	CAMP OUATOGA RD.	878	10	2.9
н	CAMP OUATOGA RD.	943	10	3.1
1	CAMP OUATOGA RD.	586	10	2.0
J	CAMP PATAWATOMI R	D 5544	10	18.5
			TOTAL TON	124.8

40300500 - COVER COAT AGGREGATE

LETTER	NAME	LENGTH (FT.)	WIDTH (FT.)	TON
Α	UPPER CAMPGROUND	RD 15840	11	193.6
В	CAMP PIASA RD.	913	10	10.1
С	CAMP PIASA RD.	782	10	8.7
D	CAMP PIASA RD.	2035	10	22.6
Е	CAMP PIASA RD.	1406	10	15.6
F	CAMP OUATOGA RD.	6938	10	77.1
G	CAMP OUATOGA RD.	878	10	9.8
Н	CAMP OUATOGA RD.	943	10	10.5
I	CAMP OUATOGA RD.	586	10	6.5
J	CAMP PATAWATOMI R	D 5544	10	61.6
			TOTAL TON	416.1

40300600 - SEAL COAT AGGREGATE

LETTER	NAME	LENGTH (FT.)	WIDTH (FT.)	TON
Α	UPPER CAMPGROUND	RD 15840	11	193.6
В	CAMP PIASA RD.	913	10	10.1
С	CAMP PIASA RD.	782	10	8.7
D	CAMP PIASA RD.	2035	10	22.6
Ε	CAMP PIASA RD.	1406	10	15.6
F	CAMP OUATOGA RD.	6938	10	77.1
G	CAMP OUATOGA RD.	878	10	9.8
Н	CAMP OUATOGA RD.	943	10	10.5
I	CAMP OUATOGA RD.	586	10	6.5
J	CAMP PATAWATOMI RI	D 5544	10	61.6
			TOTAL TON	416.1

LEVEL BINDER

CAMP POTAWATOMI RD. (J)									
1									
LENGTH (FT.)	WIDTH (FT.)	TONS							
1850	10	345.3							
TOTAL 345.3									

BITUMINOUS MATERIALS (TACK COAT)

CAMP POTAWATOMI RD. (J)									
LENGTH (FT.)	WIDTH (FT.)	POUNDS							
1850	10	925.0							
	TOTAL	925.0							

FILE NAME =	USER NAME = \$USER\$	DESIGNED -	REVISED -					F.A.	SECTION	COUNTY	TOTAL SHEET
sFILEL\$		DRAWN -	REVISED -	STATE OF ILLINOIS		SCHEDULE OF QUANTITIES		11123	PERE MARQUETTE 2018	JERSEY	6 4
	PLOT SCALE = *SCALE*	CHECKED -	REVISED -	DEPARTMENT OF TRANSPORTATION						CONTRAC	T NO. 46912
\$MODELNAME\$	PLOT DATE = \$DATE\$	DATE -	REVISED -		SCALE:	SHEET 1 OF 2 SHEETS STA.	TO STA.		ILLINOIS FED. AI	D PROJECT	

HOT MIX ASPHALT FOR MAINTENANCE

CAMP PIASA RD. (B)								
WIDTH (FT.)	LENGTH (FT.)	TON						
10	10	1.9						
	Sub Total	1.9						

CAMP PIASA RD. (C)									
WIDTH (FT.)	LENGTH (FT.)	TON							
4	4	0.3							
10	50	9.3							
4	30	2.2							
	Sub Total	11.9							

CAMP PIASA RD. (D)						
WIDTH (FT.)	LENGTH (FT.)	TON				
2	8	0.3				
3	15	0.8				
3	40	2.2				
3	75	4.2				
3	20	1.1				
	Sub Total	8.7				

CAMP PIASA RD. (E)							
WIDTH (FT.)	LENGTH (FT.)	TON					
5	2.8						
5 30 2.8 5 20 1.9							
Sub Total 4.7							

CAMP OUATOGA RD. (F)								
•								
WIDTH (FT.)	LENGTH (FT.)	TON						
3	10	0.6						
4	4	0.3						
3	10	0.6						
3	30	1.7						
	Sub Total	3.1						

CAMP OUATOGA RD. (G)							
WIDTH (FT.) LENGTH (FT.) TON							
4	25	1.9					
	Sub Total	1.9					

CAMP POTAWATOMI RD. (J)						
WIDTH (FT.)	LENGTH (FT.)	TON				
5	5	0.5				
5	5	0.5				
6	6	0.7				
6	6	0.7				
5	50	4.7				
4	8	0.6				
4	8	0.6				
3	3	0.2				
4	4	0.3				
4	20	1.5				
5	30	2.8				
3	20	1.1				
3	20	1.1				
10	36	6.7				
4	12	0.9				
5	5	0.5				
4	25	1.9				
3	10	0.6				
4	15	1.1				
3	3	0.2				
3	3	0.2				
6	15	1.7				
10	35	6.5				
5	5	0.5				
10	10	1.9				
	Sub Total	37.7				

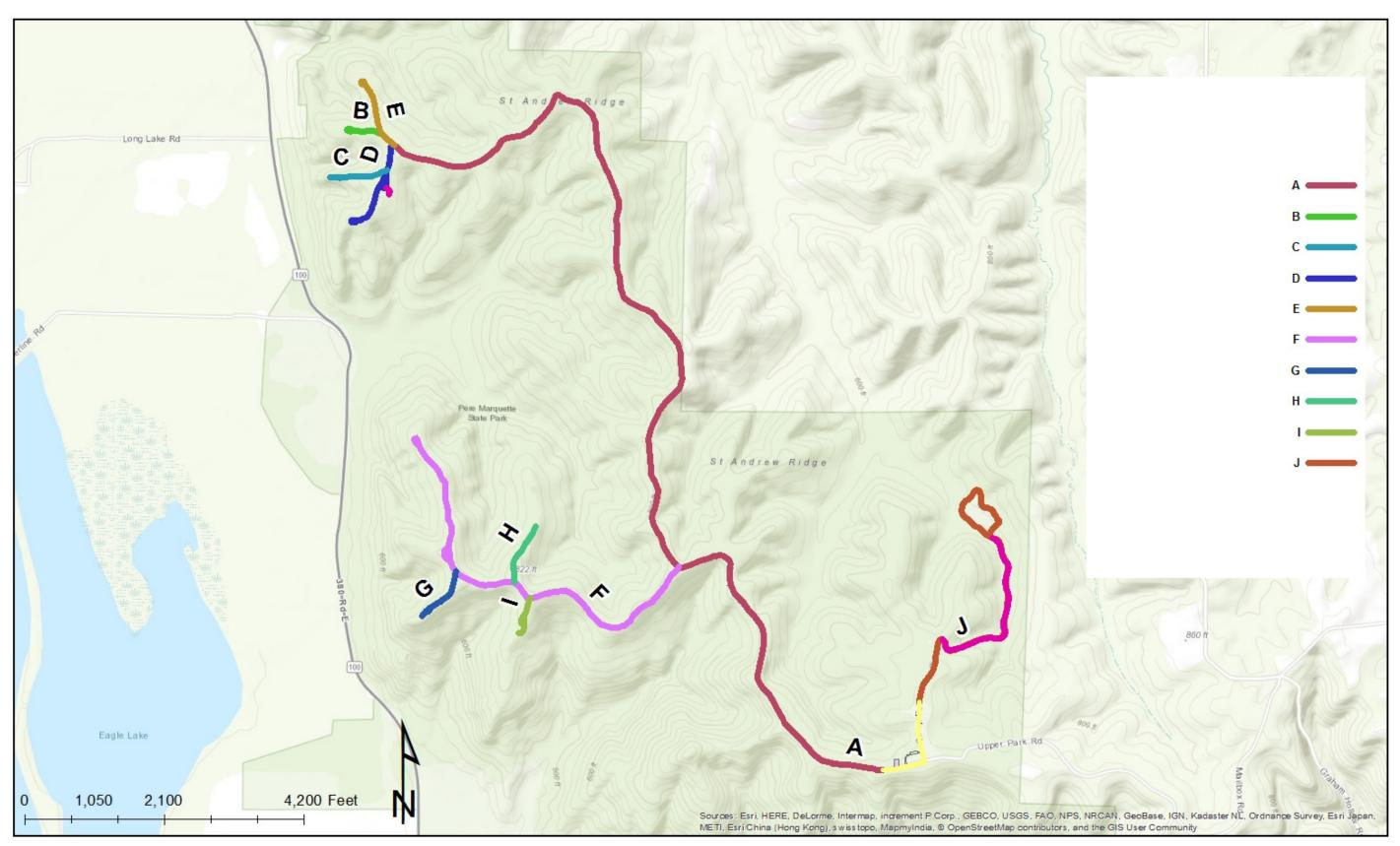
CAMP POTAWATOMI RD. (J)				UPPER CA	MPGROUND RE	D. (A)
WIDTH (FT.)	LENGTH (FT.)	TON		WIDTH (FT.)	LENGTH (FT.)	TON
5	5	0.5		3	3	0.2
5	5	0.5		4	6	0.4
6	6	0.7		2	4	0.1
6	6	0.7		3	3	0.2
5	50	4.7		4	15	1.1
4	8	0.6		4	10	0.7
4	8	0.6		4	10	0.7
3	3	0.2		3	15	0.8
4	4	0.3		2	6	0.2
4	20	1.5		3	30	1.7
5	30	2.8		3	3	0.2
3	20	1.1		3	4	0.2
3	20	1.1		3	4	0.2
10	36	6.7		3	8	0.4
4	12	0.9		2	6	0.2
5	5	0.5		2	10	0.4
4	25	1.9		5	8	0.7
3	10	0.6		3	30	1.7
4	15	1.1		5	50	4.7
3	3	0.2		3	30	1.7
3	3	0.2		3	20	1.1
6	15	1.7		3	135	7.6
10	35	6.5		5	10	0.9
5	5	0.5		3	4	0.2
10	10	1.9		3	4	0.2
				3	100	5.6
	Sub Total	37.7		5	100	9.3
	·			4	15	1.1
				4	20	1.5
				3	35	2.0
				2	2	0.1

UPPER CA	MPGROUND RI	D. (A)
WIDTH (FT.)	LENGTH (FT.)	TON
5	9	0.8
4	8	0.6
3	20	1.1
3	25	1.4
10	100	18.7
3	30	1.7
2	2	0.1
3	10	0.6
4	20	1.5
3	20	1.1
2	2	0.1
3	10	0.6
2	50	1.9
2	2	0.1
4	15	1.1
3	5	0.3
3	15	0.8
3	10	0.6
4	4	0.3
3	8	0.4
4	4	0.3
2	20	0.7
	Sub Total	81.1

FILE NAME =	USER NAME = \$USER\$	DESIGNED -	REVISED -
SFILEL\$		DRAWN -	REVISED -
	PLOT SCALE = *SCALE*	CHECKED -	REVISED -
\$MODELNAME\$	PLOT DATE = \$DATE\$	DATE -	REVISED -

STATE OF ILLIN	IOIS
DEPARTMENT OF TRANS	SPORTATION

CONTROLLE OF CHANTETED							F.A. RTE.	SECTION	COUNTY	TOTAL SHEETS	SHEET NO.
SCHEDULE OF QUANTITIES						PERE MARQUETTE 2018	JERSEY	6	5		
								CONTRAC	T NO. 4	16912	
SCALE:	SHEET	2	OF	2	SHEETS	STA.	TO STA.	ILLINOIS FED. AID PROJECT			



Overall Site Plan-Pere Marquette State Park