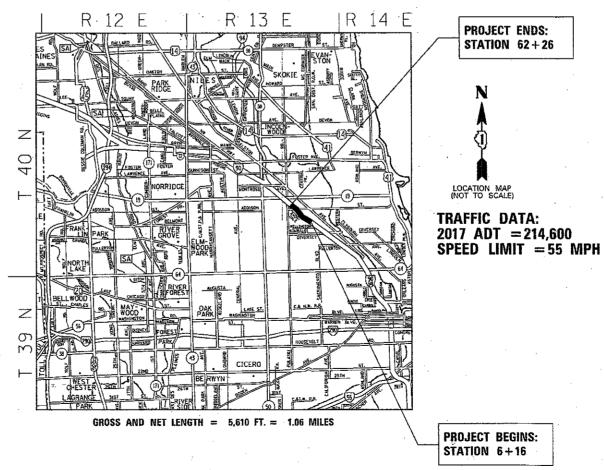
04-27-2018 LETTING ITEM 216

STATE OF ILLINOIS **DEPARTMENT OF TRANSPORTATION**

PROPOSED **HIGHWAY PLANS**

ROUTE: FAI 94: I-90 /94 (KENNEDY EXPRESSWAY) **SECTION 2017-043** S/O KIMBALL AVENUE TO N/O ADDISON STREET **DIAMOND GROOVING PROJECT: HSIP-SMER(913) COOK COUNTY**

C-91-038-18



FOR INDEX OF SHEETS, SEE SHEET NO. 2

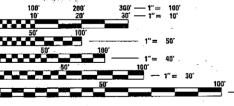
PROJECT IS LOCATED IN: THE CITY OF CHICAGO

O

0

Ο

Ο

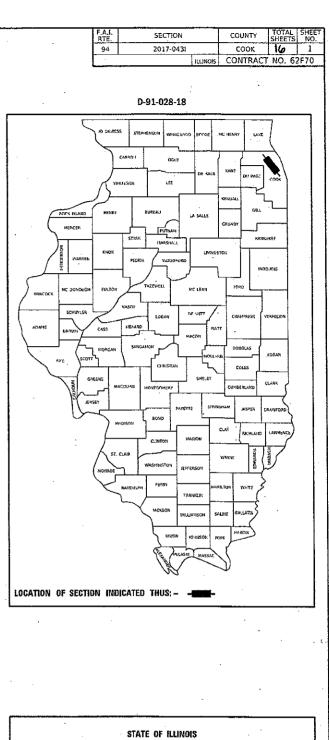



HAVE BEEN PREPARED LISING STANDAR ENGINEERING SCALES. REDUCED SIZED PLANS WILL NOT CONFORM TO STANDARD SCALES. IN MAKING MEASUREMENTS ON REDUCED PLANS, THE ABOVE SCALES MAY BE USED.

C.U.A.N. CHICAGO UTILITY ALERT NETWORK (312)744-7000

PROJECT ENGINEER; DAN WILGREEN (847)705-4240 PROJECT MANAGER: FAWAD AQUEEL (847)705-4247

CONTRACT NO. 62F70





INDEX OF SHEETS

ON FREEWAYS/EXPRESSWAYS (TC-18)

FREEWAY/EXPRESSWAY SIGNING FOR FLAGGING OPERATIONS AT WORK ZONE OPENINGS

16

ļ			STA	TE STANDARDS	1.	IT SHALL
	SHEET NO.	DESCRIPTION	STANDARD NO.	DESCRIPTION		AND CON OF MATE
	1	COVER SHEET	000001-06	TYPICAL SYMBOLS, ABBREVIATIONS AND PATTERNS	2.	THE CON ON STAT
l	2	INDEX OF SHEETS, STATE STANDARDS, AND GENERAL NOTES	701400-09	APPROACH TO LANE CLOSURE, FREEWAY/EXPRESSWAY	3.	THE RES
l	3	SUMMARY OF QUANTITIES	701401-11	LANE CLOSURE, FREEWAY/EXPRESSWAY		BUREAU IN ADVAN
	4	EXISTING AND PROPOSED TYPICAL SECTIONS	701411-09	LANE CLOSURE, MULTILANE, AT ENTRANCE OR EXIT RAMP, FOR SPEEDS \geq 45 MPH		WITHIN F
	5-8	ROADWAY PLANS	701428-01	TRAFFIC CONTROL SETUP AND REMOVAL FREEWAY/EXPRESSWAY	4.	THE CON AT (847)
L	9-12	EXISTING ELECTRICAL SYSTEM SHEETS (FOR INFORMATION ONLY)	701446-09	TWO LANE CLOSURE, FREEWAY/EXPRESSWAY	5.	THE CON
L	13	ENTRANCE AND EXIT RAMP CLOSURE DETAILS (TC-08)	701901-07	TRAFFIC CONTROL DEVICES	51	ITEMS WI
L	14	TRAFFIC CONTROL DETAILS FOR FREEWAY SINGLE AND MULTIPLE LANE WEAVE (TC-09)				
	15	TRAFFIC CONTROL DETAILS FOR FREEWAY SHOULDER CLOSURES AND PARTIAL RAMP CLOSURES (TC-17)			6.	DO NOT

-

1.

- 2.
- 3.

FILE NAME =	USER NAME = pancepl	DESIGNED - PLP	REVISED -		INDEX	OF SHEETS, S	TATE ST		
pw1\\ILØ84EBIDINTEG.1111nots.gov;P¥IDDT\Do	umenta\IDD1 Offices\District 1\Projects\D102	SIRANData/DesignREB2818-sht-gennote.dg	REVISED -	STATE OF ILLINOIS					
	PLOT SCALE = 100,0000 1/ 10-	CHECKED -	REVISED -	DEPARTMENT OF TRANSPORTATION	1–90⁄94 (KENNED	DT EXPTI- SA	AIMBA	ALL AVE	.N
Befeult	PLDT DATE = 12/6/2017	DATE -	REVISED -		SCALE:	SHEET ()F S	SHEETS	STA

GENERAL NOTES

HALL BE THE CONTRACTOR'S RESPONSIBILITY TO VERIFY ALL DIMENSIONS CONDITIONS EXISTING IN THE FIELD PRIOR TO CONSTRUCTION AND ORDERING ATERIALS.

CONTRACTOR WILL NOT BE ALLOWED TO SET UP A YARD OR FIELD OFFICE TATE PROPERTY WITHOUT THE WRITTEN PERMISSION OF THE DEPARTMENT.

RESIDENT ENGINEER SHALL CONTACT JOSEPH WALTER GAYTON 111 OF DISTRICT 1 AU OF TRAFFIC ELECTRICAL OPERATIONS AT (847) 705-4390 A MINIMUM OF 72 HOURS WANCE OF BEGINNING WORK TO COORDINATE GAP LOCATIONS OF ELECTRICAL EQUIPMENT IN PROJECT LIMITS.

CONTRACTOR SHALL CONTACT THE DISTRICT ONE TRAFFIC CONTROL SUPERVISOR 47) 705-4155 A MINIMUM OF 72 HOURS IN ADVANCE OF BEGINNING WORK.

CONTRACTOR SHALL USE CARE WHEN PAVEMENT GROOVING NEAR ANY EXISTING S WHICH WILL REMAIN. ANY DAMAGE DONE BY THE CONTRACTOR TO EXISTING S TO REMAIN, INCLUDING PAVEMENT MARKINGS, LOOPS, AND SENSORS, SHALL BE ACED AT THE CONTRACTOR'S EXPENSE.

OT SCALE PLANS FOR CONSTRUCTION DIMENSIONS.

CITY OF CHICAGO NOTES

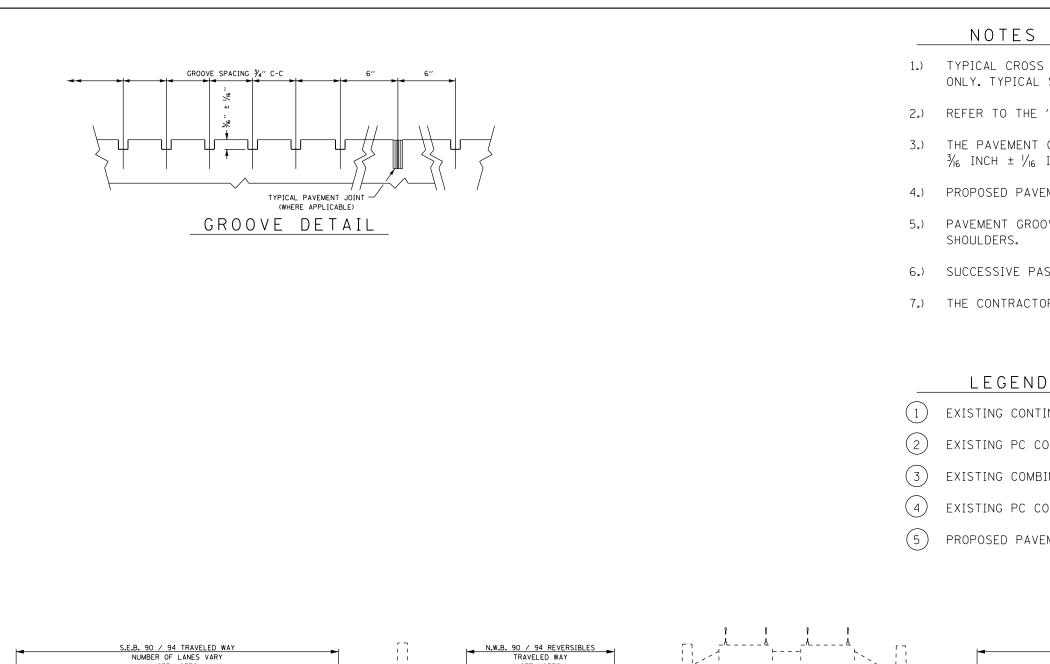
BEFORE STARTING ANY EXCAVATION, THE CONTRACTOR SHALL CALL "C.U.A.N." (CHICAGO UTILITY ALERT NETWORK) AT (312)744-7000 FOR FIELD LOCATIONS OF BURIED ELECTRIC, TELEPHONE AND GAS UTILITIES. (48 HOUR NOTIFICATION REQUIRED).

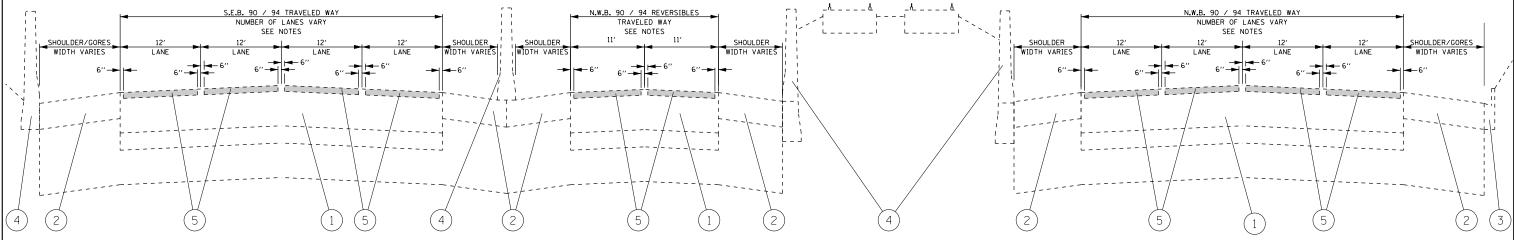
THE CONTRACTOR SHALL COORDINATE CONSTRUCTION ACTIVITIES WITH UTILITY COMPANIES AND THE CITY OF CHICAGO.

OPEN LID DRAINAGE STRUCTURES SHALL NOT BE CLOSED, COVERED OR OTHERWISE OBSTRUCTED DURING CONSTRUCTION OF THIS ROADWAY WITHOUT THE WRITTEN PERMISSION FROM THE CITY OF CHICAGO.

DS, & GENERAL NOTES	F.A.I. RTE.	SECTION	COUNTY	TOTAL SHEETS	SHEET NO.
NUE TO NO ADDISON STREET	94	2017-0431	COOK	16	2
			CONTRACT	NO. 6	2F70
STA. TO STA.		ILLINOIS FED. A	D PROJECT		

	SUMMARY OF QUANTITIES	~~~~~~~~~~~~~~~~~~~~~~~~~~~~~~~~~~~~~~~	URBAN		CO	NSTRUCTIO	N TYPE C	ODE			SUM	MARY OF QUANTITIES				CONS	TRUCTION	TYPE CODE	
CODE NO	ITEM		TOTAL QUANTITIES	90% FEDERAL 10% STATE						CODE NO		ITEM	UNIT	TOTAL QUANTITIES					
			000000000000000	0021			-												
67000400	ENGINEER'S FIELD OFFICE, TYPE A	CAL MO	6	6						1									
67100100	MOBILIZATION	LSUM	1	1															
x7011015	TRAFFIC CONTROL AND PROTECTION	LSUM	1	1															
	(EXPRESSWAYS)																		
x7015005	CHANGEABLE MESSAGE SIGN	CAL DA	30	30			<u>.</u>												
Z0037300	PAVEMENT GROOVING	SQ YD	70325	70325				-											
									<u> </u>					· · ·					
	<u></u>							· · · · · · · · · · · · · · · · · · ·											
											<u> </u>								
														· · · ·					
															-				
									ļ										
				s 			_												
FILE NAME =	USER NAME = gencepi DE Illinolsgon-PWIDOT-Documents/VDOT Offices-District AProjects/Dia28/BACADData/Design/Di028/B	SIGNED -		REVISED REVISED			1	י גרצ	ATE OF	ILLINOIS	1	SUMM	ARY OF QUANT	TTIES	11.	F.A.I. RTE.	SECTION 2017-043		UNTY TOTAL SHEET SHEETS NO. OOK 16 3
	PLOT SCALE = 100,0000 1/ 1a, CH	ECKED -		REVISED	-		D	EPARTME	NT OF 1	RANSPORT	ATION	I-90/94 (KENNEDY EXPY)- S/O SCALE: SHEET NO. OF	SHEETS ST	UE TO N/O A	DDISON STRI				NTRACT NO. 62F70
1						ł											and a second second		





I-90 /94 (KENNEDY EXPRESSWAY) TYPICAL SECTION

FILE NAME =		USER NAME = pencepl	DESIGNED - PLP	REVISED -			FXISTING		ROPOSED TYPICAL	SECTIONS	F.A.I. RTF	SECTION	COUNTY	TOTAL SHEET SHEETS NO.
pw:\\ILØ84EBI	IDINTEG.1111no15.gov:PWIDOT\Doc	cuments\IDOT Offices\District 1\Projects\D102	810R0440Nata\DesignR01102818-sht-typical.dgr	REVISED -	STATE OF ILLINOIS						94	2017-043I	СООК	16 4
		PLOT SCALE = 100.0000 '/ in.	CHECKED -	REVISED -	DEPARTMENT OF TRANSPORTATION	1-90/94 (K	(ENNEDY EXPY)	– S/U KI	INBALL AVENUE I	0 N/O ADDISON STREE		2010 0.01	CONTRAC	T NO. 62F70
Default		PLOT DATE = 12/6/2017	DATE -	REVISED -		SCALE:	SHEET	OF	SHEETS STA.	TO STA.		ILLINOIS FED.	AID PROJECT	

1.) TYPICAL CROSS SECTION AND GROOVE DETAIL IS FOR INFORMATION ONLY. TYPICAL SECTION VARIES THROUGHOUT IMPROVEMENT AREA.

2.) REFER TO THE "PAVEMENT GROOVING" SPECIAL PROVISION.

3.) THE PAVEMENT GROOVING PATTERN SHOULD BE $\frac{1}{8}$ INCH WIDE AND $\frac{3}{16}$ INCH ± $\frac{1}{16}$ INCH DEEP AT $\frac{3}{4}$ INCH CENTERS.

4.) PROPOSED PAVEMENT GROOVING (SEE GROOVE DETAIL)

PAVEMENT GROOVING LIMITS DO NOT INCLUDE GORE AREAS OR

6.) SUCCESSIVE PASSES OF THE GROOVING MACHINE SHALL NOT OVERLAP.

7.) THE CONTRACTOR SHALL MAINTAIN THE EXISTING CROSS SLOPES.

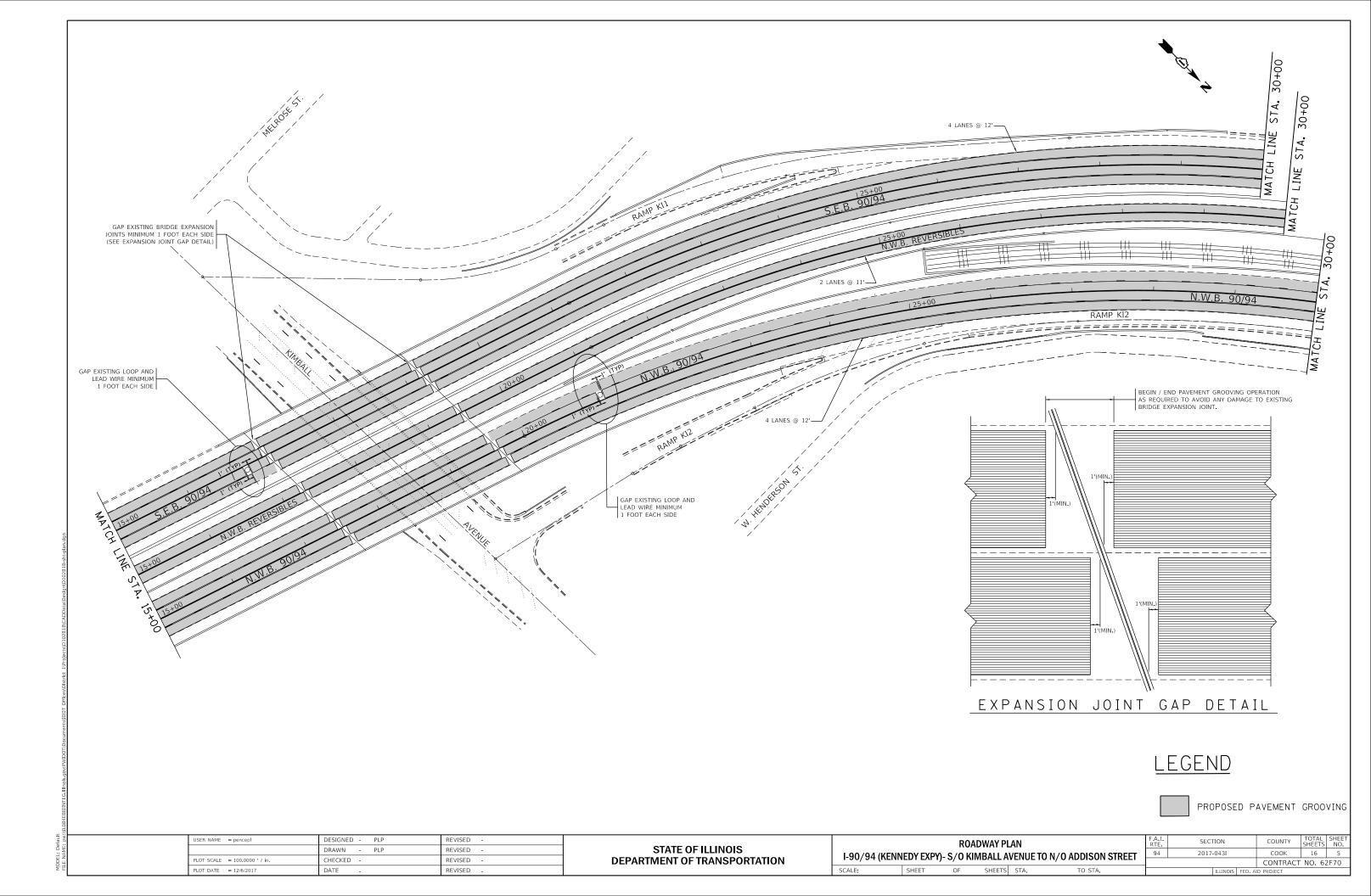
EXISTING CONTINUOUSLY REINFORCED CONCRETE PAVEMENT

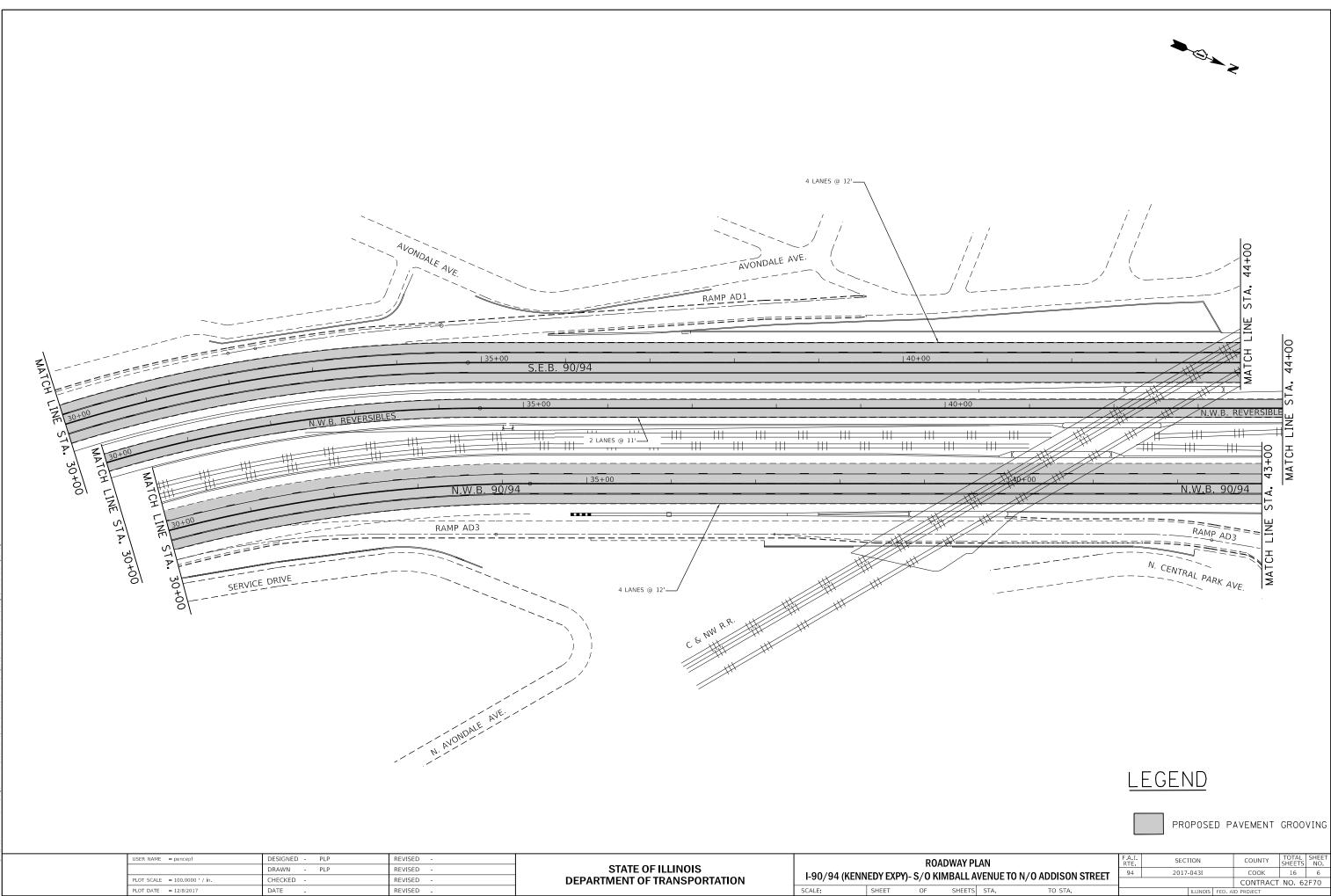
EXISTING PC CONCRETE SHOULDER

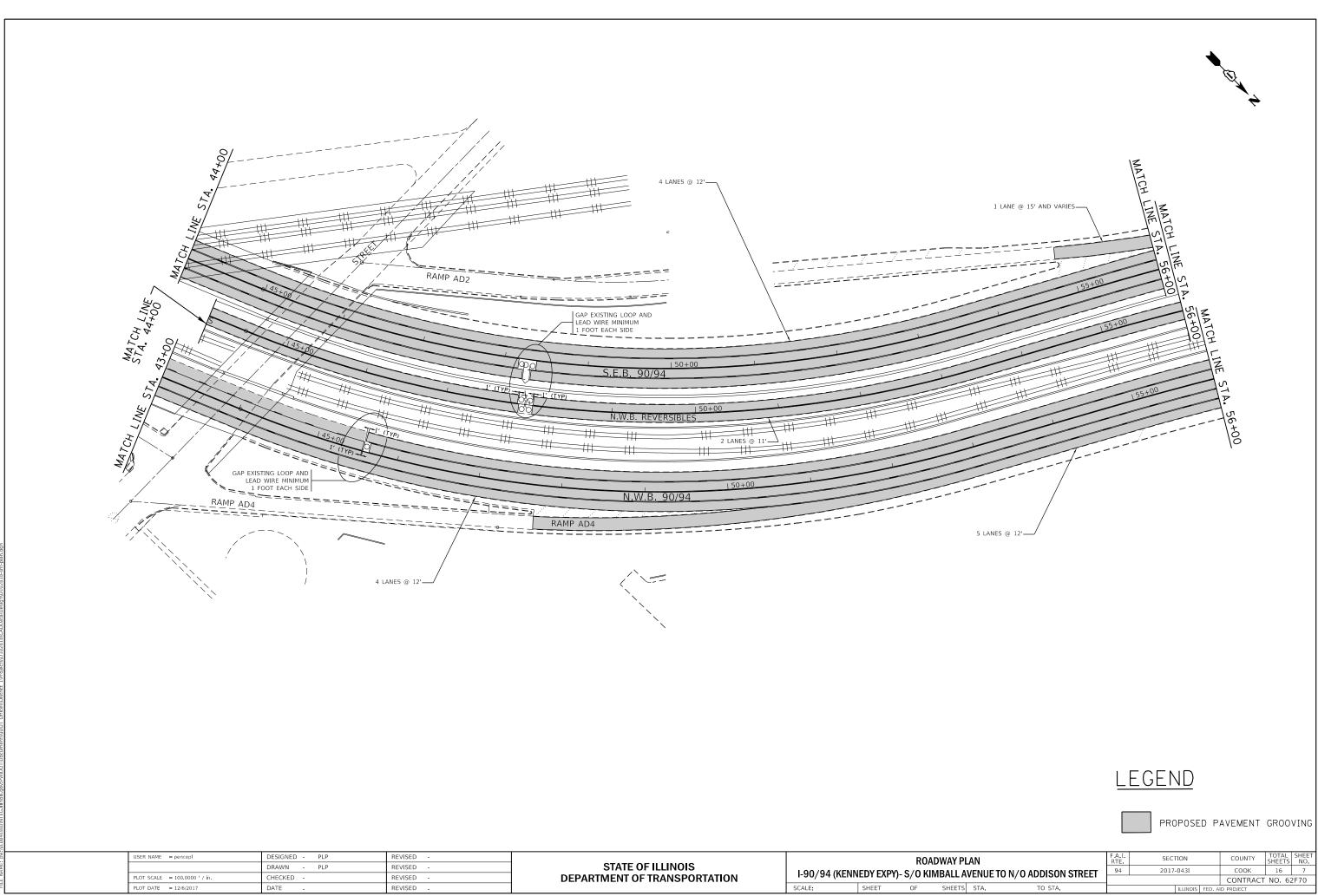
EXISTING COMBINATION CONCRETE CURB & GUTTER

EXISTING PC CONCRETE BARRIER WALL, WIDTH VARIES

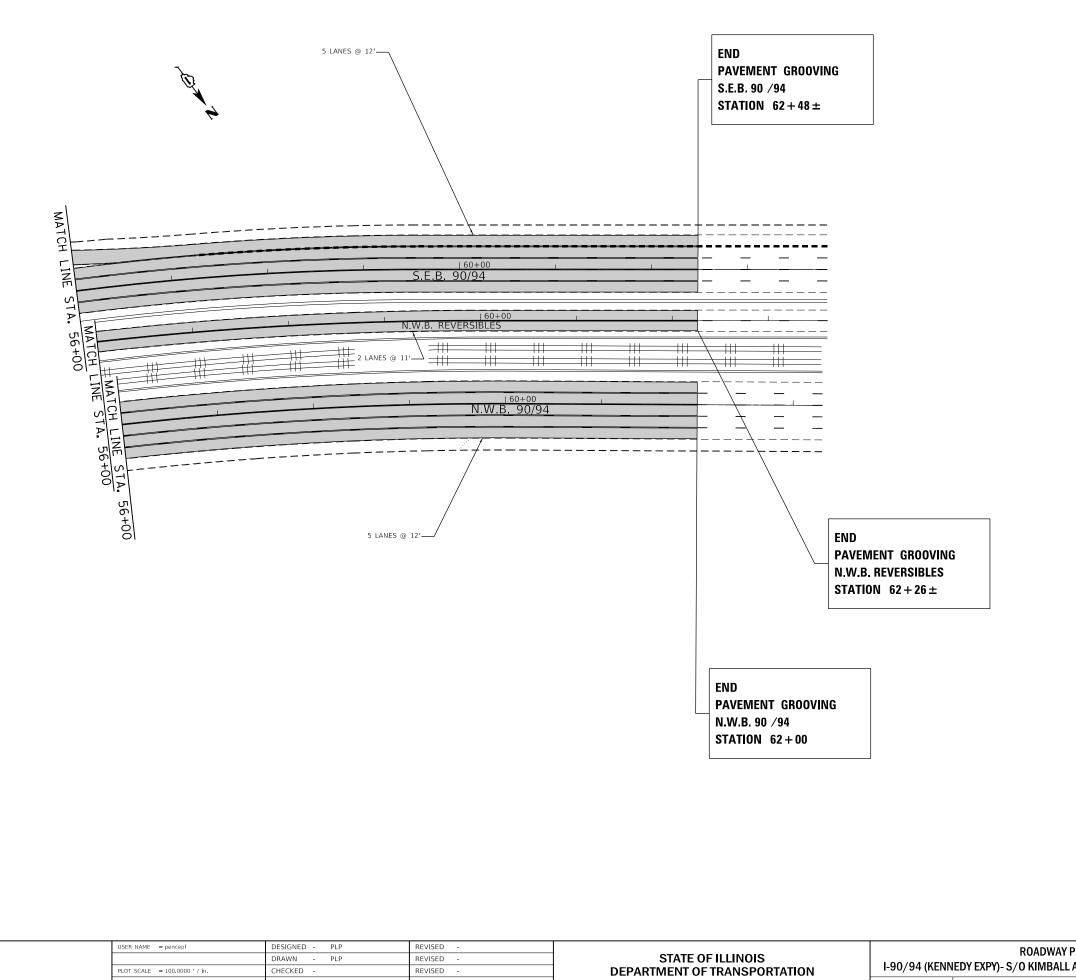
PROPOSED PAVEMENT GROOVING (SEE GROOVE DETAIL)







PL	AN		RTE.	SECTION		COUNTY	SHEETS	N
Δ١	/ENLIET	O N/O ADDISON STREET	94	2017-043I		СООК	16	5
. ~ 1		ON/ O ADDISON SINCEI				CONTRACT	NO. 6	2F70
ΓS	STA.	TO STA.		ILLINOIS	FED. A	ID PROJECT		



PLOT DATE = 12/6/2017

DATE

REVISED

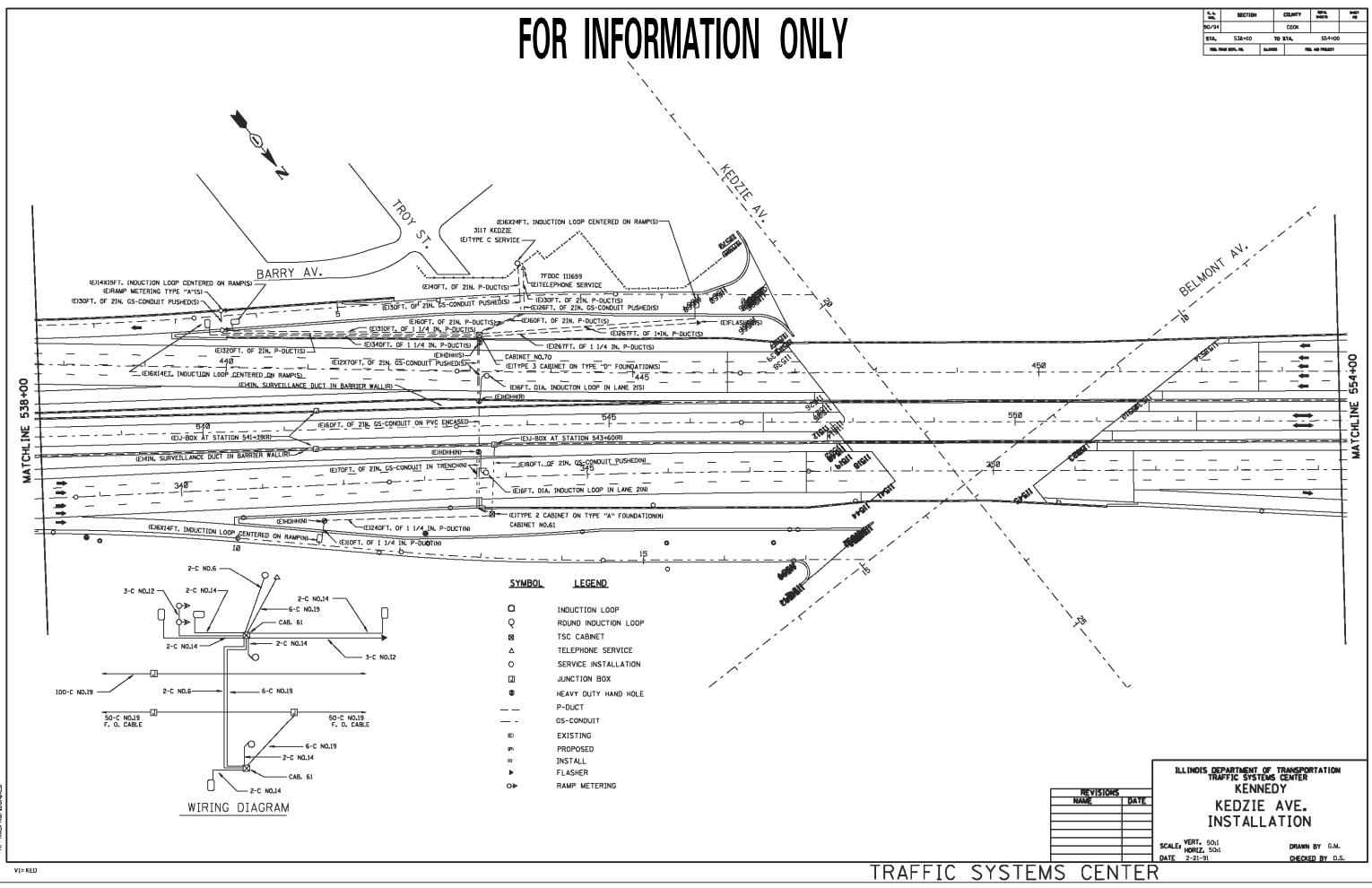
SCALE: SHEET OF SHEETS

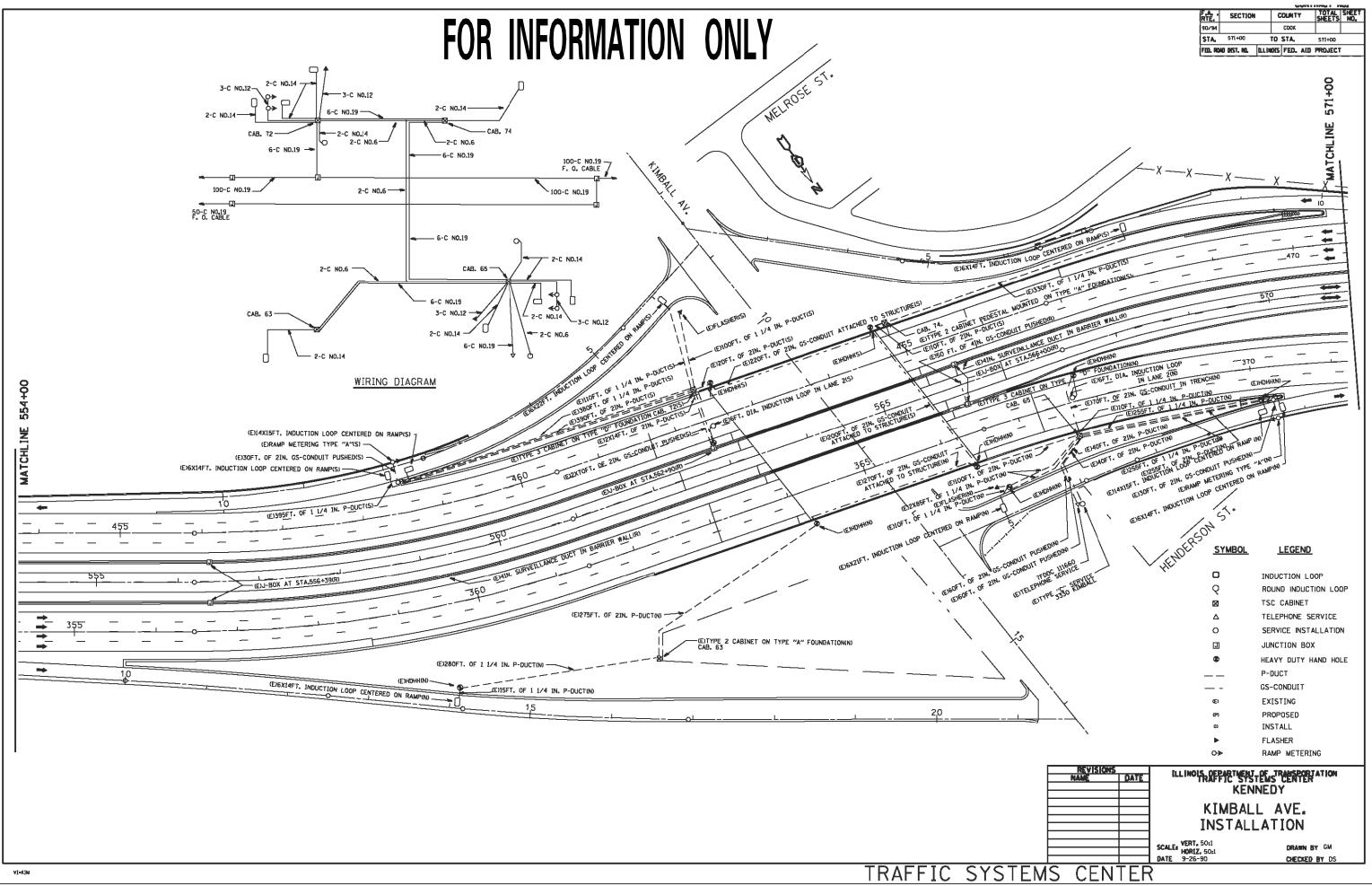


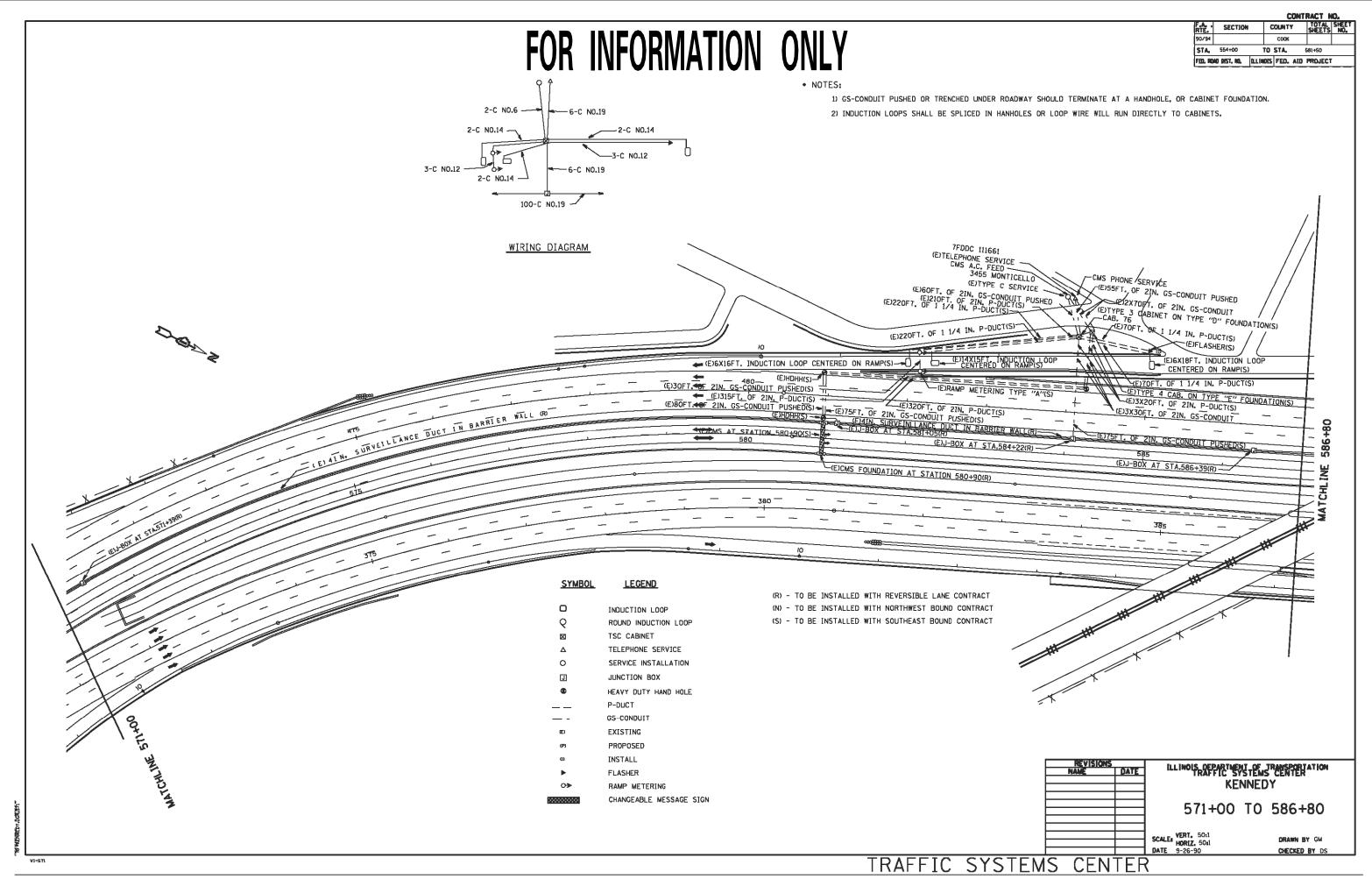


PROPOSED PAVEMENT GROOVING

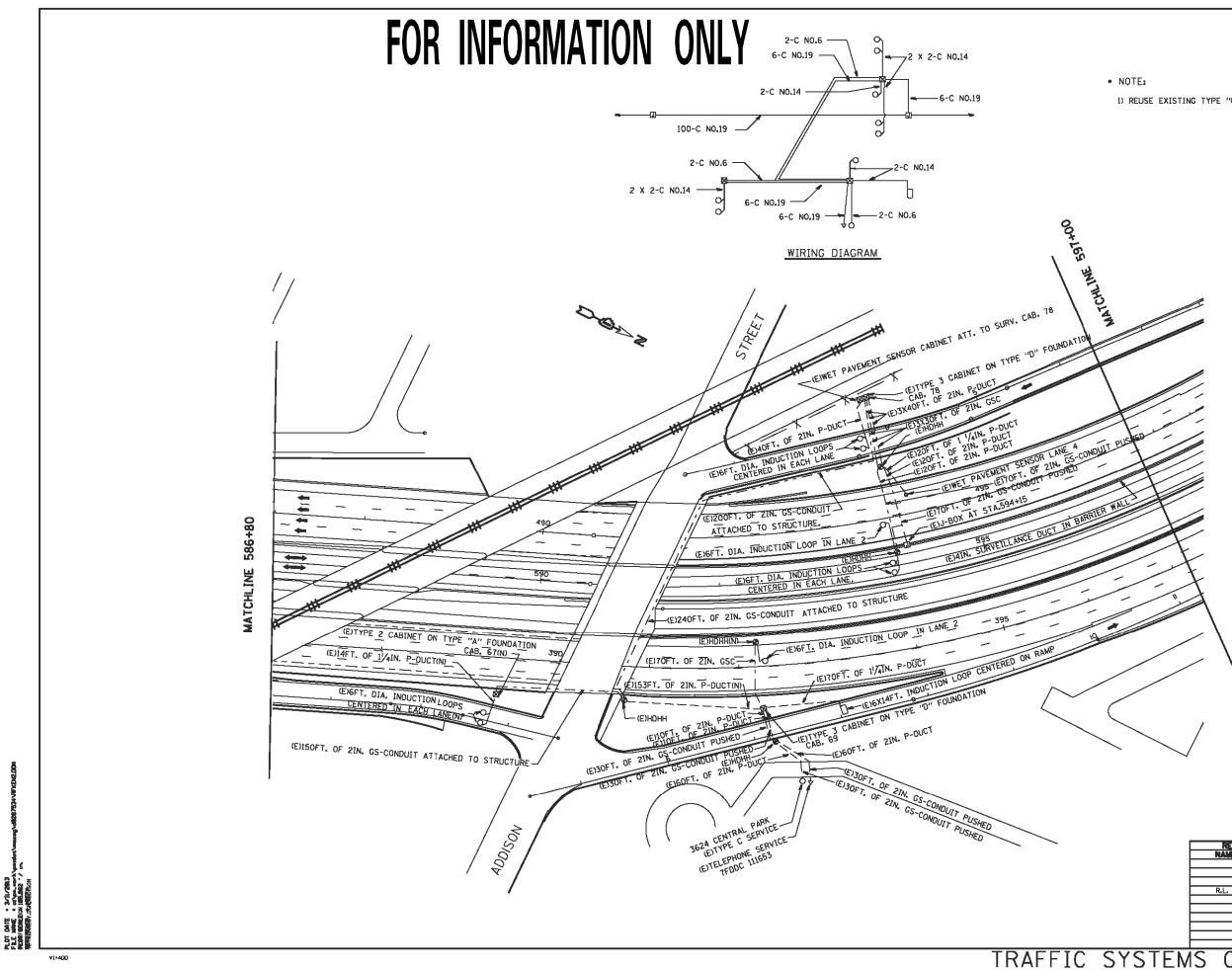
ROA	DWAY PL	AN		F.A.I. RTE	SECT	ION		COUNTY	TOTAL SHEETS	SHEET NO.
:/О KI			94	2017-043I			СООК	16	8	
<i>,</i> 0 Ki			TO N/O ADDISON STREET					CONTRACT	NO. 62	2F70
OF	SHEETS	STA.			ILLINOIS	FED. AI	D PROJECT			







SHEET 110F 16

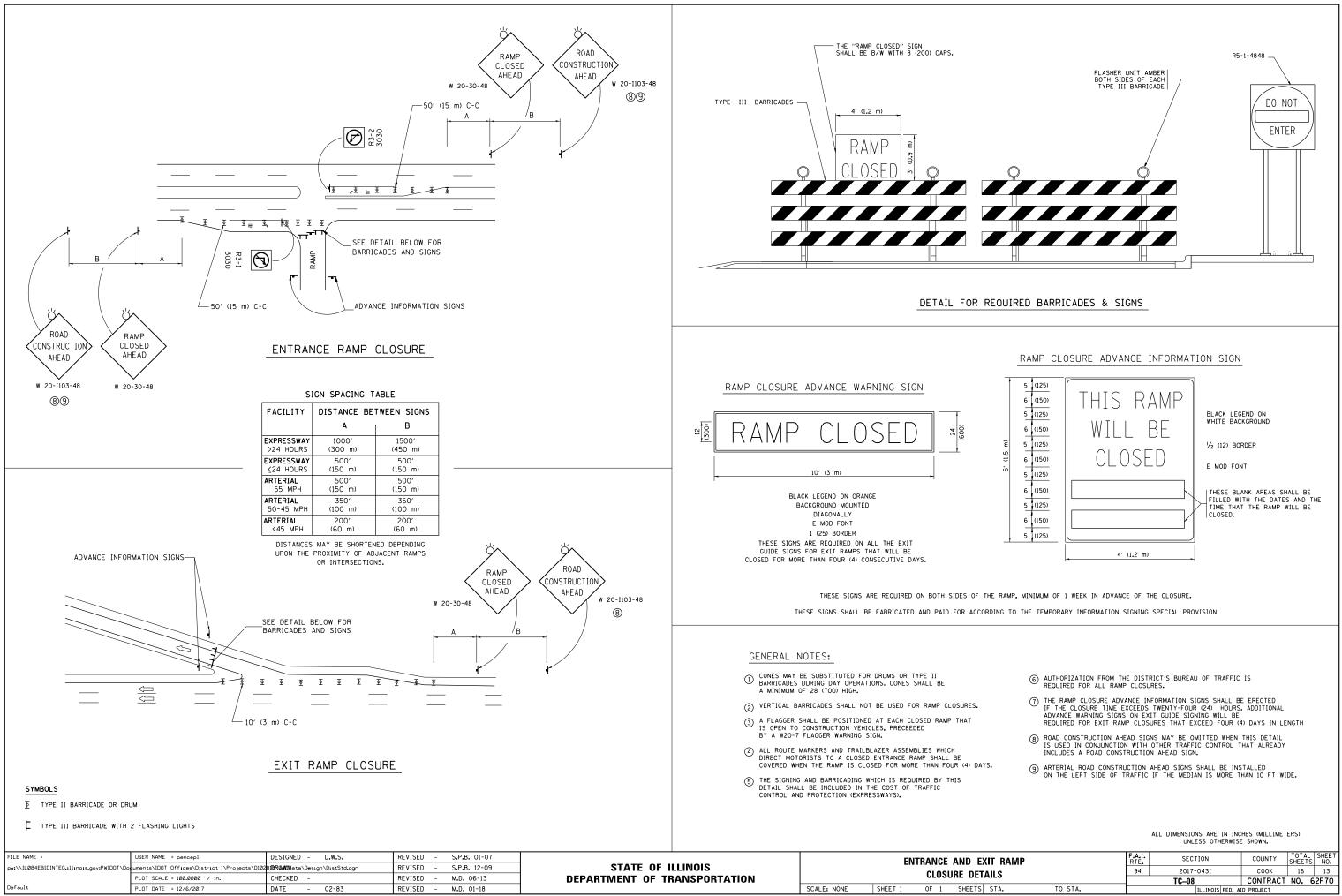


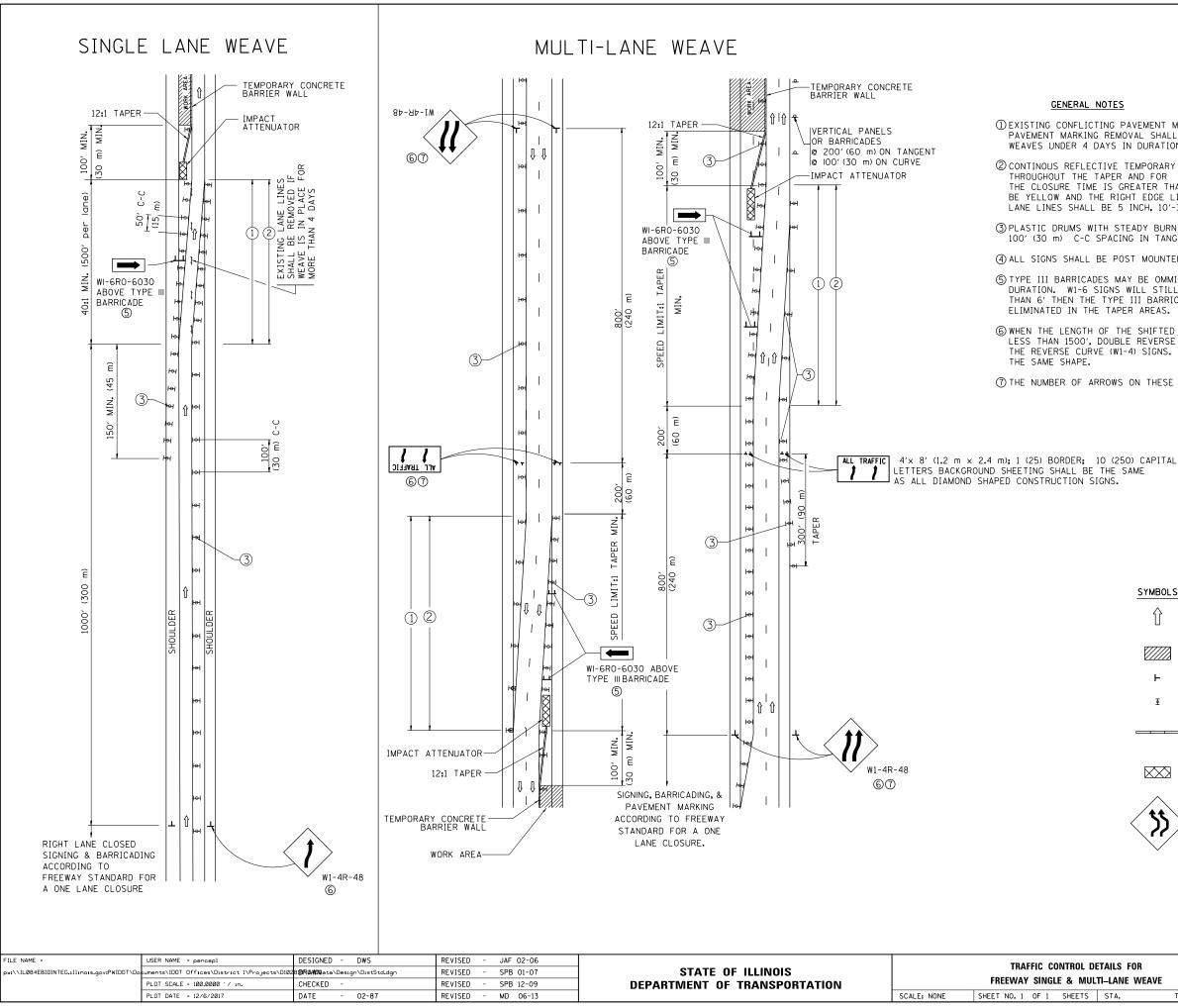
371/28

				CO	NTRACT N	
	F.A RTE,	SECTION		COLINTY	TOTAL SHEETS	SHEET
	90/94			COOK		
	STA.	561+50	TO	STA.	597+00	
	FED. RC	NO PIST. NO.	ILLINOIS	FED. A	(D PROJECT	
E:						
EUSE EXISTING TYPE "C" SERVICE, AND TELEPHO	NE SERVI	ICE IF POS	SSIBLE			

SYMBOL	LEGEND
0	INDUCTION LOOP
Q	ROUND INDUCTION LOOP
×	TSC CABINET
Δ	TELEPHONE SERVICE
0	SERVICE INSTALLATION
J	JUNCTION BOX
۲	HEAVY DUTY HAND HOLE
	P-DUCT
	GS-CONDUIT
(E)	EXISTING
(P)	PROPOSED
ø	INSTALL
•	FLASHER
0≯	RAMP METERING

	REVISIONS NAME	DATE								
			KENN	EDY						
	- Di	6 00 04		л ст 🛛						
	K.L.	6-26-04								
			INSTALL	ATION						
			SCALE VERT. 50:1 HORIZ. 50:1	DRAWN BY GM						
			DATE 9-26-90	CHECKED BY DS						
NAME DATE ILLINGTRAFFIC SYSTEMS CENTER ATON R.L. 6-28-04 ADDISON ST. INSTALLATION SCALES VERT, 50:1 DRAWN BY GM										





① EXISTING CONFLICTING PAVEMENT MARKING LINES SHALL BE REMOVED. PAVEMENT MARKING REMOVAL SHALL NOT BE REQUIRED FOR SINGLE LANE WEAVES UNDER 4 DAYS IN DURATION.

② CONTINOUS REFLECTIVE TEMPORARY PAVEMENT MARKING TAPE SHALL BE PLACED THROUGHOUT THE TAPER AND FOR 300' (90 m) ALONG SIDE THE WORK AREA WHERE THE CLOSURE TIME IS GREATER THAN FOURTEEN DAYS. THE LEFT EDGE LINE SHALL BE YELLOW AND THE RIGHT EDGE LINE SHALL BE WHITE. FOR MULTI-LANE WEAVES LANE LINES SHALL BE 5 INCH, 10'-30' (3 m-9 m) SKIP DASH, WHITE.

(3) PLASTIC DRUMS WITH STEADY BURN LIGHTS AT 50' (15 m) C-C SPACING IN TAPERS AND 100' (30 m) C-C SPACING IN TANGENTS.

(4) ALL SIGNS SHALL BE POST MOUNTED IF THE CLOSURE TIME EXCEEDS FOUR DAYS.

(5) TYPE III BARRICADES MAY BE OMMITTED FOR SINGLE-LANE WEAVES UNDER 24-HOURS IN DURATION. W1-6 SIGNS WILL STILL BE REQUIRED. IF THE WIDTH OF OFFSET IS LESS THAN 6' THEN THE TYPE III BARRICADE WITH ATTACHED ARROW SIGN PANEL CAN BE

(6) WHEN THE LENGTH OF THE SHIFTED SEGMENT (DISTANCE BETWEEN WEAVE POINTS) IS THE REVERSE CURVE (W1-4) SIGNS. ARROWS ON THE 4'X8' "ALL TRAFFIC" SIGNS SHALL BE

(7) THE NUMBER OF ARROWS ON THESE SIGNS SHALL MATCH THE NUMBER OF LANES OPEN TO TRAFFIC.

SYMBOLS

- **î**₽ DIRECTION OF TRAFFIC
- WORK AREA
- SIGN ON PORTABLE OR PERMANENT SUPPORT
- TYPE II BARRICADE OR DRUM WITH MONO-DIRECTIONAL ₫ STEADY BURNING LIGHT

TEMPORARY CONCRETE BARRIER WALL

 \mathbb{X}

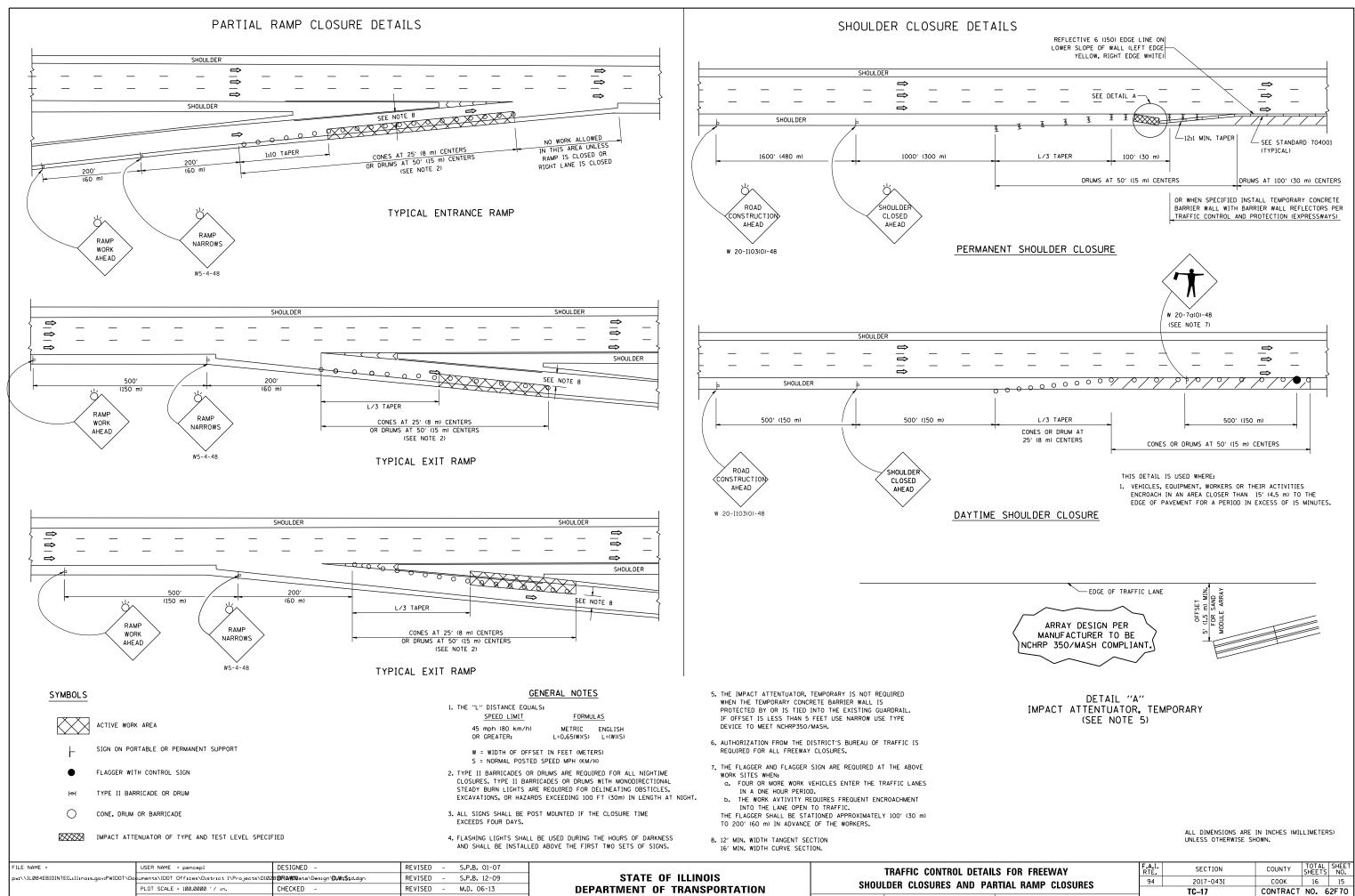
IMPACT ATTENUATOR

W24-1-48

7

ALL DIMENSIONS ARE IN INCHES (MILLIMETERS) UNLESS OTHERWISE SHOWN

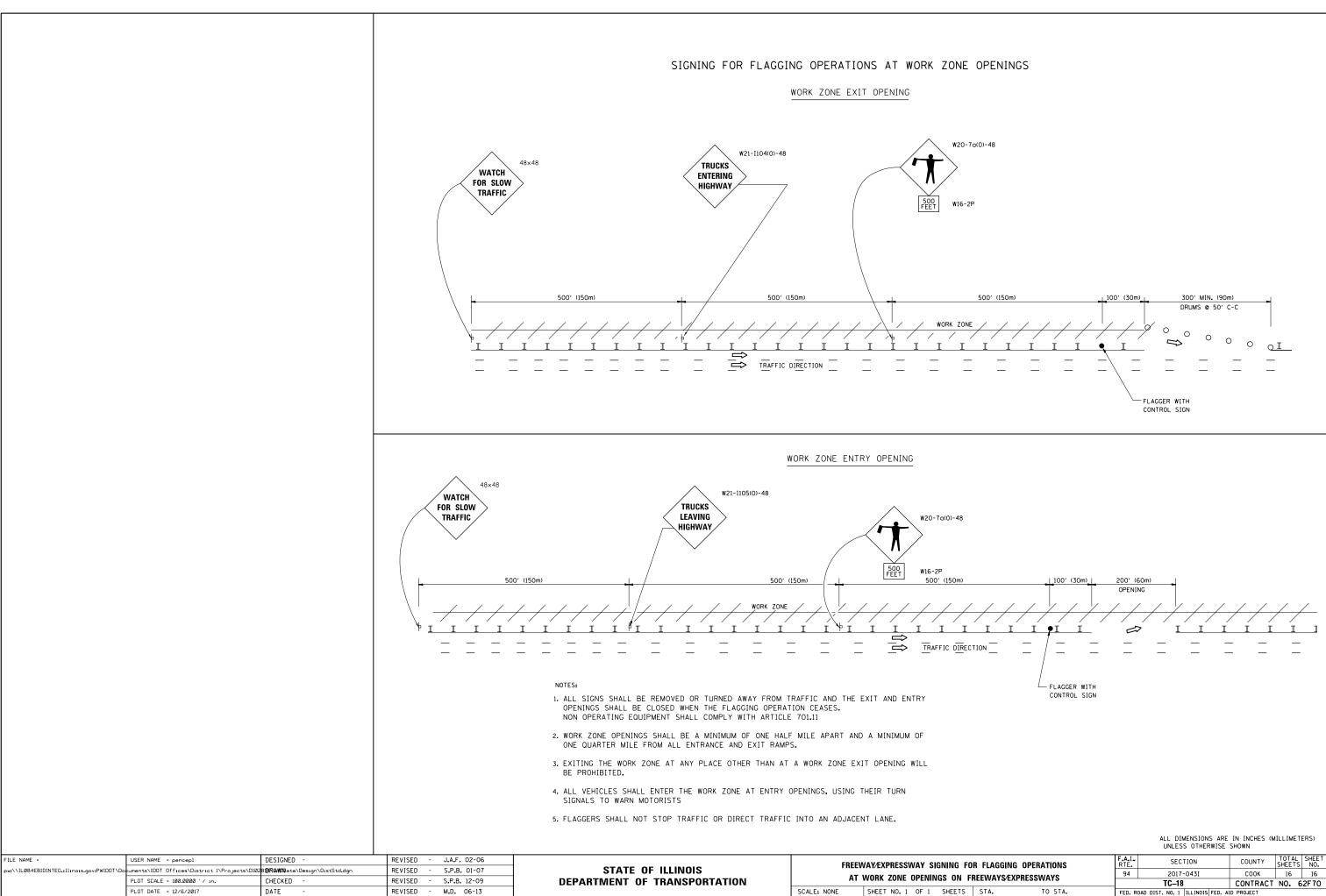
DE	TAILS FOR		F.A.I. RTE.	SECTION	COUNTY	TOTAL SHEETS	SHEET NO.
	LTI-LANE WEAVE			2017-0431	COOK	16	14
				TC-09	CONTRACT	NO. 6	2F 70
	STA.	TO STA.	FED. R	DAD DIST. NO. 1 ILLINOIS FED. A	D PROJECT		



TO STA.

ILLINOIS FED. AID PROJECT

FILE NAME = pw:\\IL084EBIDINTEG.1111no1s.gov:PWIDOT\Do	USER NAME = pencepl cuments\IDOT Offices\District 1\Projects\D102	DESIGNED - 818Rf4MDNata\Design\DjWtStd.dgn	REVISED - REVISED -	S.P.B. 01-07 S.P.B. 12-09	STATE OF ILLINOIS			ONTROL		
	PLOT SCALE = 100.0000 ' / 10.	CHECKED -	REVISED -	M.D. 06-13	DEPARTMENT OF TRANSPORTATION	SHOU	LDER CLOSU	RES AP	VU PAR	TIAL
Default	PLOT DATE = 12/6/2017	DATE - 11-96	REVISED -	M.D. 01-18		SCALE: NONE	SHEET 1	0F 1	SHEETS	STA.



			UNLESS OTHERWISE SHOWN				
FOR FLAGGING OPERATIONS FREEWAYS/EXPRESSWAYS		5 F	A.I. RTE	SECTION	COUNTY	TOTAL SHEETS	SHEET NO.
			94	2017-0431	СООК	16	16
			TC-18		CONTRACT	NO. 6	2F 70
	STA. TO STA		FED. ROAD DIST. NO. 1 ILLINOIS FED. AID PROJECT				