## **CONSTRUCTION PLANS - 100% REVIEW, ISSUED MARCH 3, 2023**

# **CONSTRUCT NEW ENTRANCE ROAD AND PARKING LOT**

**CITY OF MONMOUTH MONMOUTH MUNICIPAL AIRPORT (C66)** MONMOUTH, WARREN COUNTY, ILLINOIS

**IDA PROJECT NO. C66-5009 MARCH 3, 2023 100% SUBMITTAL** 

### SCOPE OF WORK:

THIS PROJECT CONSISTS OF CONSTRUCTING A NEW WESTERN ENTRANCE ROAD FROM 6TH STREET AND AN AUTO PARKING LOT; INCLUDING LIGHTING, FENCING AND UTILITIES.

### NOTICE TO CONTRACTORS AND BIDDERS

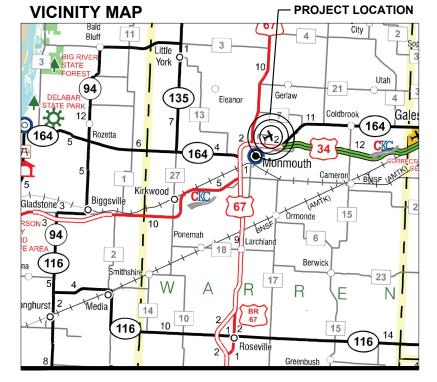
THESE CONSTRUCTION PLANS RELY UPON THE SPECIAL PROVISIONS AND THE SPECIFICATIONS TO PROVIDE FOR A COMPLETE DESCRIPTION OF THE WORK AND CONSTRUCTION REQUIREMENTS. THE PLANS SHALL ONLY BE USED IN COMBINATION WITH ALL CONTRACT DOCUMENTS.

No.	Issue/Description	Sheets Changed	Date	By

Jan Menn	1/30/23 POFESSIONA HERNDON 062.069664
/// /	03/03/2023
Jayceo R. Herndon, P.E.	D
Civil Engineer	

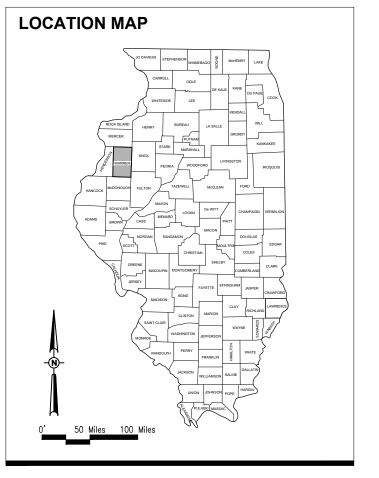
ENP.

Date



<b>C</b> HANSON	
HANSON PROFESSIONAL SERVICES INC.	
1525 South Sixth Street	
Springfield, Illinois 62703-2886	
Telephone: 217.788.2450	
Fax: 217.788.2503	
/// Com	
CPI CTO	03/03/2023
Jeffrey M. Olsen, P.E.	Date
Project Manager	

### **MO007 TOTAL SHEETS = 13**



### Monmouth Municipal Airport

CITY OF MONMOUTH 100 E. Broadway Monmouth, Illinois 61462-1764 Telephone: 309.734.2141

Annetto Se Ledge Annette St. Ledger

3/2/23

SUMMARY OF QUANTITIES						
ITEM NO.	DESCRIPTION	UNIT	TOTAL QUANTITY	AS-BUILT QUANTITY		
AR150510	ENGINEER'S FIELD OFFICE	L SUM	1			
AR150520	MOBILIZATION	L SUM	1			
AR152410	UNCLASSIFIED EXCAVATION	C.Y.	220			
AR156531	EROSION CONTROL BLANKET	SQ YD	912			
AR209608	CRUSHED AGG. BASE COURSE - 8"	SQ YD	1,175			
AR401613	BIT. SURF. CSEMETHOD I, SUPERPAVE	TON	247			
AR401655	BUTT JOINT CONSTRUCTION	SQ YD	20			
AR401900	REMOVE BITUMINOUS PAVEMENT	SQ YD	133			
AR403613	BIT. BASE CSEMETHOD I, SUPERPAVE	TON	120			
AR501604	4" PCC SIDEWALK	S.F.	769			
AR602510	BITUMINOUS PRIME COAT	GALLON	371			
AR603510	BITUMINOUS TACK COAT	GALLON	321			
AR620520	PAVEMENT MARKING-WATERBORNE	S.F.	100			
AR701515	15" RCP, CLASS IV	FOOT	24			
AR701900	REMOVE PIPE	FOOT	23			
AR800424	INSTALL INFORMATION SIGN	EACH	1			
AR901510	SEEDING	ACRE	0.19			
AR910410	PARKING BLOCK	EACH	10			

	INDEX TO SHEETS
SHEET NUMBER	SHEET TITLE
1	COVER SHEET
2	SUMMARY OF QUANTITIES AND INDEX TO SHEET
3	SCOPE OF WORK
4	CONSTRUCTION SAFETY AND PHASING PLAN
5	CONSTRUCTION SAFETY AND PHASING DETAILS
6	TYPICAL SECTIONS - SHEET 1
7	TYPICAL SECTIONS - SHEET 2
8	PROPOSED ALIGNMENT DATA AND REMOVAL PL
9	PROPOSED CONSTRUCTION PLAN
10	PROPOSED WATERMAIN INSTALLATION SHEET -
11	PROPOSED PLAN AND PROFILE
12	PROPOSED MARKING PLAN
13	PROPOSED CROSS SECTIONS

AS800579	WATER MAIN INSTALLATION - COMPLETE	L SUM	1	

ITEM NO. DESCRIPTION

SUMMARY OF QUANTITIES (ADDITIVE ALTERNATE BID #1)

TOTAL

QUANTITY

UNIT

AS-BUILT

QUANTITY

EARTHWORK QUANTITY SUMMARY						
WORK AREA	CUT (CY)	FILL (CY)	FILL + 20% (CY)	NET (CY)		
ACCESS ROAD	143	184	220**	77 (BORROW)		
** USED TO CALCULATE AR152410 PAY ITEM QUANTITIES						

#### EARTHWORK NOTES:

- EARTHWORK QUANTITIES (CUT/FILL VOLUMES) SHOWN ABOVE WERE CALCULATED UTILIZING AUTODESK CIVIL3D SOFTWARE THROUGH AUTOCAD. THE CALCULATION METHOD WAS BY A COMPARISON OF SURFACE 1 PAVEMENT SECTION AS COMPARED TO THE EXISTING SUBGRADE DATUM, AND THE CUT/FILL VOLUMES OF THESE TWO PARTS ADDED TOGETHER FOR CLARITY
- 2. LAYOUT
- 3. PROFILE SHEET. COORDINATE WITH THE AIRPORT MANAGER AND RESIDENT ENGINEER/TECHNICIAN.

### GENERAL NOTES:

QUANTITIES PAYMENT WILL BE MADE UNDER THE ITEM NUMBERS, DESCRIPTIONS AND UNITS NOTED IN THE ABOVE TABLE IN ACCORDANCE WITH THE BASIS OF PAYMENT FOR EACH RESPECTIVE WORK ITEM COMPLETED AND ACCEPTED BY THE ENGINEER

CERITIFIED PAYROLLS THE RESIDENT ENGINEER/TECHNICIAN CANNOT FORWARD CONSTRUCTION REPORTS TO THE ILLINOIS DIVISION OF AERONAUTICS FOR PROCESSING UNTIL ALL CERTIFIED PAYROLLS FOR THE PERIOD HAVE BEEN RECEIVED.

#### MATERIAL CERTIFICATIONS

MATERIALS TO BE INCORPORATED INTO THE PROJECT CANNOT BE USED WITHOUT PRIOR APPROVAL. ALL MATERIALS TO BE USED IN THE PROJECT MUST BE SUBMITTED TO THE RESIDENT ENGINEER/TECHNICIAN FOR APPROVAL. USE OF MATERIALS WITHOUT PRIOR APPROVAL AND ULTIMATELY DETERMINED TO BE UNACCEPTABLE BY THE ILLINOIS DIVISION OF AERONAUTICS ARE SUBJECT TO REMOVAL AND/OR NON-PAYMENT

ETS
LS AND NOTES
PLAN
T - ADD ALT 1

MODELS CREATED WITH EXISTING SURVEY DATA AND PROPOSED DESIGN GRADES. THE VOLUMES WERE CALCULATED IN TWO PARTS: THE CUT/FILL VOLUME REQUIRED TO CORE OUT AND FILL FOR THE PROPOSED REQUIRED FOR PROPOSED GRADING WORK OUTSIDE OF THE PROPOSED PAVEMENT LIMITS AS COMPARED TO THE EXISTING GROUND SURFACE. THE NUMBERS IN THE SUMMARY TABLES ABOVE REPRESENT A TOTAL

FOLLOWING THE PROJECT AWARD, THE ENGINEER CAN PROVIDE THE RELEVANT AUTOCAD AND CIVIL 3D SURFACE MODEL FILES TO THE AWARDED CONTRACTOR UPON REQUEST TO ASSIST WITH CONSTRUCTION

BORROW MATERIAL IS ANTICIPATED TO COME FROM A STOCKPILE IN A LOCATION SHOWN ON THE PLAN AND





Engineering | Planning | Allied S

Hanson Professional Services Inc. 1525 S. 6th Street Springfield, IL 62703 phone: 217-788-2450 fax: 217-788-2503

Offices Nationwide www.hanson-inc.com

Illinois Licensed Professional Service Corporation #184-001084

Monmouth Municipal Airport

City of Monmouth 100 E. Broadway Monmouth, IL 61462-1764 Telephone: 309.734.2141



### CONSTRUCT NEW ENTRANCE ROAD AND PARKING LOT

IDA NO: C66-5009

CONTRACT NO: MO007

NO.	DATE	DES	CRIPT	ION			
NO.	DAIL	DES	DWN	REV			
ISSUE:	JANUAF	RY 10,	2023				
PROJEC	CT NO: 2	2A007	7				
CAD FIL	CAD FILE: G-002-FLP.DWG						
DESIGN	DESIGN BY: JRH 1/10/2023						
DRAWN	BY: JRH	1/10	/2023				
REVIEW	/ED BY:	JMO	03/03/	2023			

SHEET TITLE

### SUMMARY OF QUANTITIES AND INDEX TO SHEETS

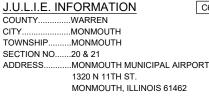
### GENERAL NOTES

- THE SCOPE OF WORK SHEET IS INTENDED ONLY AS A GENERAL DESCRIPTION OF WORK ITEMS AND THEIR APPROXIMATE LOCATIONS AND LIMITS, FOR THE PURPOSE OF UNDERSTANDING THE SCOPE OF THE PROJECT. THIS SHEET SHALL NOT BE USED AS A CONSTRUCTION PLAN. REFER TO THE FOLLOWING PLAN SHEETS FOR DETAILED CONSTRUCTION REQUIREMENTS, LOCATIONS, AND ITEMS OF WORK.
- WORK FOR THIS PROJECT SHALL CONSIST OF, BUT IS NOT LIMITED TO, CONSTRUCTING A NEW WESTERN ENTRANCE ROAD FROM 6TH STREET AND AN AUTO PARKING LOT, INCLUDING PAVEMENT MILLING, BITUMINOUS PAVING, PAVEMENT MARKING, LIGHTING, FENCING AND OTHER ASSOCIATED ITEMS.
- 3. THE CONTRACTOR SHALL FURNISH ALL LABOR, MATERIAL, EQUIPMENT, AND TRANSPORTATION NECESSARY TO CONSTRUCT ALL ELEMENTS OF THE PROJECT AS DESCRIBED IN THE CONSTRUCTION PLANS AND SPECIFICATIONS. THE PROJECT PAY ITEMS ARE INTENDED TO BE INCLUSIVE OF ALL WORK TO BE PERFORMED AS SHOWN IN THESE PLANS. ALL INCIDENTAL WORK REQUIRED TO COMPLETE THE PROJECT TO THE SATISFACTION OF THE RESIDENT ENGINEER/TECHNICIAN IS TO BE INCLUDED IN THE COSTS OF PERFORMING THESE ITEMS.
- 4. THE RULES, REGULATIONS, AND SPECIFICATIONS ENUMERATED HEREIN SHALL BE CONSIDERED AS MINIMUM REQUIREMENTS. THEY SHALL NOT PROHIBIT THE CONTRACTOR FROM FURNISHING AND INSTALLING HIGHER GRADES OF MATERIAL THAN ARE SPECIFIED HEREIN.
- 5. THE CONSTRUCTION ENTRANCE AS SHOWN ON THE SCOPE OF WORK AND/OR SAFETY PHASING PLAN ARE ONLY TO BE USED FOR THE PROJECT. ACCESS TO THE PROJECT FOR ALL HAULING OF MATERIALS AND EQUIPMENT SHALL BE RESTRICTED TO THE DESIGNATED CONSTRUCTION ENTRANCE.
- 6. IT SHALL BE THE RESPONSIBILITY OF THE CONTRACTOR TO PROTECT, PRESERVE AND REPAIR THE EXISTING AIRFIELD AND ROADWAY PAVEMENTS AT ALL TIMES. THE CONTRACTOR SHALL REPAIR ANY DAMAGE TO EXISTING ELECTRICAL, DRAINAGE, AND PAVEMENT STRUCTURES AT NO ADDITIONAL COST TO THE CONTRACT.
- 7. NO EQUIPMENT SHALL BE PERMITTED TO CROSS OR USE ANY EXISTING PAVEMENT OUTSIDE THE CONSTRUCTION LIMITS, GENERAL PROJECT AREA OR HAUL ROUTE.
- 8. CONTRACTOR IS REQUIRED TO PROVIDE THEIR OWN RESTROOM FACILITIES.
- 9. UNLESS OTHERWISE NOTED, ALL DISTURBED AREAS OUTSIDE OF THE PROPOSED CONSTRUCTION LIMITS SHALL BE GRADED, SEEDED AND MULCHED, OR HYDROMULCH SEEDED, AT NO ADDITIONAL COST TO THE CONTRACT.
- 10. EXCESS EXCAVATION MATERIAL SHALL BE PLACED AT A LOCATION ON AIRPORT PROPERTY TO BE DETERMINED BY THE AIRPORT MANAGER. ALL OTHER WASTE MATERIAL SHALL BE HAULED FROM THE AIRPORT AND PROPERLY DISPOSED OF UNLESS OTHERWISE SPECIFIED HEREIN.
- 11. THE CONTRACTOR SHALL BE RESPONSIBLE FOR OBTAINING PERMITS FOR HAULING ON PUBLIC ROADS, AS APPLICABLE. THE CONTRACTOR SHALL BE RESPONSIBLE FOR CORRECTING ANY DAMAGES TO ANY PAVEMENTS (PUBLIC OR PRIVATE) CAUSED BY THEIR CONSTRUCTION EQUIPMENT OR PERSONNEL.
- 12. THE OWNER SHALL HAVE THE RIGHT OF FIRST REFUSAL FOR ALL SALVAGEABLE MATERIAL REMOVED ON THE PROJECT.
- 13. THE CONTRACTOR SHALL COORDINATE WITH THE RESIDENT ENGINEER/TECHNICIAN SO THEY MAY DEVELOP ONE SET OF RELINED AS-BUILT DRAWINGS AT THE COMPLETION OF THE PROJECT.
- 14. CONTRACTOR SHALL NOTE THAT ALL AREAS WITHIN THE AIRPORT PROPERTY LINE AND OUTSIDE THE CONSTRUCTION LIMITS MAY BE USED FOR AGRICULTURAL PURPOSES. THE CONSTRUCTION LIMITS SHALL BE RESTRICTED TO AREAS THAT ARE ABSOLUTELY NECESSARY TO DISTURB TO COMPLETE THE REQUIRED WORK ITEMS. LIMITS SHALL BE COORDINATED WITH THE RESIDENT ENGINEER PRIOR TO BEGINNING ANY WORK. ALL AREAS WHICH HAVE BEEN FARMED AND/OR DESIGNATED TO BE FARMED AFTER THE PROJECT COMPLETION, AND HAVE BEEN DISTURBED BY CONSTRUCTION ACTIVITY, SHALL BE CHISEL PLOWED (36" MAX.) OR OTHERWISE SCARIFIED TO RETURN THE AREA TO A REASONABLE TILLABLE CONDITION (IF SO PERMITTED BY THE AIRPORT MANAGER.)
- 15. CONTRACTOR SHALL RESTORE TO ORIGINAL CONDITION ALL GRASS, STONE, OR PAVEMENT DISTURBED BY CONTRACTOR'S CONSTRUCTION OPERATIONS, STAGING, AND CONSTRUCTION ACCESS ROUTES. DISTURBED AREAS TO BE REPAIRED, GRADED, AND MULCHED SEEDED UNLESS OTHERWISE NOTED. STAGING AREA AND SITE ACCESS RESTORATION SHALL BE INCLUDED IN THE COST OF THE HAUL ROUTE.
- 16. APPROXIMATE LOCATIONS OF UNDERGROUND UTILITIES ARE SHOWN THROUGHOUT THESE PLANS. THE CONTRACTOR SHALL DETERMINE EXACT LOCATIONS AND PROTECT THESE UTILITIES DURING CONSTRUCTION. ANY UTILITIES DAMAGED DURING CONSTRUCTION SHALL BE REPAIRED AT THE CONTRACTOR'S EXPENSE. CONTRACTOR SHALL COORDINATE WITH THE PROPER PERSONS FOR THE PURPOSE OF LOCATING AND PROTECTING EXISTING UNDERGROUND UTILITIES.
- 17. THE CONTRACTOR MUST AT ALL TIMES MAINTAIN PROPER DRAINAGE FOR ALL AREAS AFFECTED BY THEIR WORK.

### UTILITY NOTE

THE LOCATION SIZE AND TYPE OF MATERIAL OF EXISTING UNDERGROUND AND/OR ABOVEGROUND UTILITIES INDICATED ON THE PLANS ARE NOT REPRESENTED AS BEING ACCURATE, SUFFICIENT OR COMPLETE. NEITHER THE OWNER NOR THE ENGINEER ASSUMES ANY RESPONSIBILITY WHATSOEVER IN RESPECT TO THE ACCURACY, COMPLETENESS, OR SUFFICIENCY OF THE INFORMATION. THERE IS NO GUARANTEE, EITHER EXPRESSED OR IMPLIED, THAT THE LOCATIONS, SIZE AND TYPE OF MATERIAL OF EXISTING UNDERGROUND UTILITIES INDICATED ARE REPRESENTATIVE OF THOSE TO BE ENCOUNTERED IN THE CONSTRUCTION. IT SHALL BE THE CONTRACTOR'S RESPONSIBILITY TO DETERMINE THE ACTUAL LOCATION OF ALL SUCH FACILITIES, INCLUDING SERVICE CONNECTIONS TO UNDERGROUND UTILITIES. PRIOR TO CONSTRUCTION, THE CONTRACTOR SHALL NOTIFY THE UTILITY COMPANIES OF THEIR OPERATIONAL PLANS AND SHALL OBTAIN FROM THE RESPECTIVE UTILITY COMPANIES DETAILED INFORMATION AND ASSISTANCE RELATIVE TO THE LOCATION OF THEIR FACILITIES AND THE WORKING SCHEDULE OF THE COMPANIES FOR REMOVAL OR ADJUSTMENT WHERE REQUIRED. IN THE EVENT AN UNEXPECTED UTILITY INTERFERENCE IS ENCOUNTERED DURING CONSTRUCTION, THE CONTRACTOR SHALL IMMEDIATELY NOTIFY THE UTILITY COMPANY OF JURISDICTION. THE OWNER'S REPRESENTATIVE AND/OR THE RESIDENT ENGINEER SHALL ALSO BE IMMEDIATELY NOTIFIED. ANY DAMAGE TO SUCH MAINS AND SERVICES SHALL BE RESTORED TO SERVICE AT ONCE AND PAID FOR BY THE CONTRACTOR AT NO ADDITIONAL COST TO THE CONTRACT. ALL UTILITY CABLES AND LINES SHALL BE LOCATED BY THE RESPECTIVE UTILITY. CONTACT JULIE (JOINT UTILITY LOCATION INFORMATION FOR EXCAVATORS) FOR UTILITY INFORMATION, PHONE: 1-800-892-0123. CONTACT THE FAA (FEDERAL AVIATION ADMINISTRATION) FOR ASSISTANCE IN LOCATING FAA CABLES AND UTILITIES. LOCATION OF FAA POWER, CONTROL, AND COMMUNICATION CABLES SHALL BE COORDINATED WITH AND/OR LOCATED BY THE FAA. ALSO CONTACT AIRPORT DIRECTOR/MANAGER AND AIRPORT PERSONNEL FOR ASSISTANCE IN LOCATING UNDERGROUND AIRPORT CABLES AND/OR UTILITIES. ALSO COORDINATE WORK WITH ALL ABOVEGROUND UTILITIES.

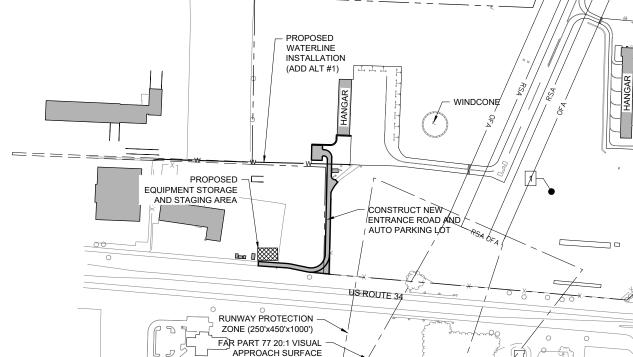
#### C66 CTAF/UNICOM FREQUENCY = 122.80 MHz

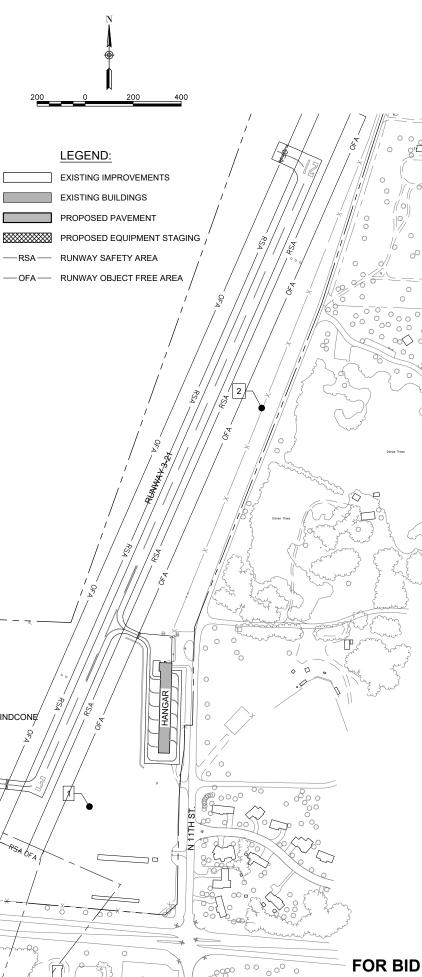


SURVEY CONTROL POINT DATA							
POINT #	DESCRIPTION	LATITUDE	LONGITUDE	ELEVATION			
1	NGS MONPORT AZ MK	N040° 55' 33.35"	W090° 37' 56.56"	751.66			
2	NGS MONPORT	N040° 55' 49.80"	W090° 37' 47.33"	748.52			

#### SURVEY NOTES

- 1. ALL COORDINATE VALUES SHOWN IN TABLE ARE BASED ON ILLINOIS STATE PLANE - WEST ZONE NAD-83 (2007).
- 2. REFER TO IDOT STANDARD SPECIFICATIONS 50-06, CONSTRUCTION LAYOUT STAKES, FOR ADDITIONAL INFORMATION.







Engineering | Planning | Allied Services

Hanson Professional Services Inc. 1525 S. 6th Street Springfield, IL 62703 phone: 217-788-2450 fax: 217-788-2503

Offices Nationwide www.hanson-inc.com

Illinois Licensed Professional Service Corporation #184-001084

#### Monmouth Municipal Airport

City of Monmouth 100 E. Broadway Monmouth, IL 61462-1764 Telephone: 309.734.2141



#### CONSTRUCT NEW ENTRANCE ROAD AND PARKING LOT

IDA NO: C66-5009

### CONTRACT NO: MO007

	1					
NO.	DATE	DES	CRIPT	ION		
NO.	DATE	DES	DWN	REV		
ISSUE:	JANUA	RY 10,	2023			
PROJE	CT NO: 2	2A007	7			
CAD FIL	E: G-003-S	OW.DWG	;			
DESIGN	BY: JR	H 1/1	0/2023			
	DRAWN BY: JRH 1/10/2023 REVIEWED BY: JMO 03/03/2023					
REVIEW		JIVIO	03/03/	2023		
SHEET	TITLE					

### SCOPE OF WORK


THE PROPOSED CONSTRUCTION WILL NOT NECESSITATE CLOSING THIS RUNWAY

AIRPORT THEY SHALL BE PROPERLY MARKED WITH THREE (3') FOOT SQUARE CHECKERED FLAGS (INTERNATIONAL ORANGE AND WHITE). THE CONTRACTOR WILL ALSO PROVIDE WORKERS WITH SOME TYPE OF TAG OR GARMENT TO IDENTIFY THE PERSON AS BEING PART OF THE CONSTRUCTION CREW.

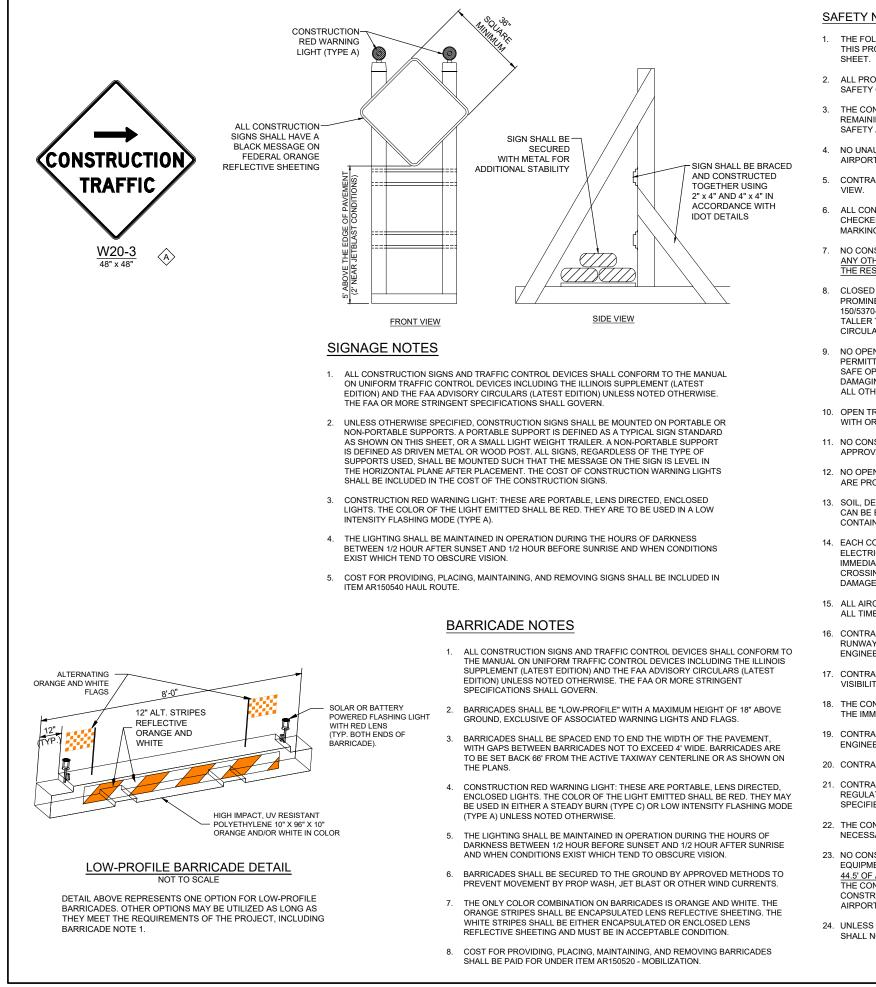
PRIOR TO THE ISSUANCE OF A CONSTRUCTION NOTICE-TO-PROCEED (NTP), THE CONTRACTOR SHALL BE RESPONSIBLE FOR PREPARING AND SUBMITTING A SAFETY PLAN COMPLIANCE DOCUMENT IN ACCORDANCE WITH FAA ADVISORY CIRCULAR 150/5370-2G, PARAGRAPH 2.4.2, OR EQUIVALENT SECTION IN SUBSEQUENT/CURRENT ISSUE. THE AIRPORT DIRECTOR SHALL APPROVE THIS DOCUMENT AND SUBMIT TO THE AIRPORT AUTHORITY FOR APPROVAL PRIOR TO THE NTP ISSUANCE.

WILL PROVIDE A CABLE AND 2 POSTS OR OTHER APPROVED METHOD TO PREVENT READY ACCESS TO THE HAUL ROUTE AND AIRFIELD PAVEMENTS.

- DISRUPTION TO AIRPORT TRAFFIC.
- CONTRACTOR SHALL BE RESTRICTED TO THE DESIGNATED WORK AREAS. THE CONTRACTOR SHALL ENSURE THAT ACCESS POINTS USED BY CONSTRUCTION USE TO PREVENT UNAUTHORIZED ACCESS TO THE AIRPORT MOVEMENT AREA.
- CONSTRUCTION EQUIPMENT PARKING AREA SHALL BE RESTORED TO
- 5. PAID FOR UNDER ITEM AR150520 MOBILIZATION.
- PAID FOR UNDER ITEM AR150520 MOBILIZATION.
- PROPOSED CONSTRUCTION WILL NOT NECESSITATE CLOSING RUNWAY 3-21.
- CONTRACTS. ANY POTENTIAL DELAYS OR CONFLICTS SHALL BE IMMEDIATELY BROUGHT TO THE ATTENTION OF THE RESIDENT ENGINEER/TECHNICIAN.



NO.	DATE	DES	CRIPT	ION
NO.	DATE	DES	DWN	REV
ISSUE:	JANUAF	RY 10,	2023	
PROJEC	CT NO: 2	2A007	7	
CAD FIL	E: G-004-S	FY.DWG		
DESIGN	BY: JR	H 1/10	)/2023	
DRAWN	BY: JRH	1/10	/2023	
REVIEW	ED BY:	JMO	03/03/2	2023



#### SAFETY NOTES

- THE FOLLOWING NOTES ARE THE CONSTRUCTION SAFETY PROCEDURES THAT THE CONTRACTOR SHALL FOLLOW THROUGHOUT THIS PROJECT. ADDITIONAL REQUIREMENTS ARE SHOWN ON THE CONSTRUCTION SAFETY AND PHASING PLAN SHEET AND THIS
- 2. ALL PROVISIONS OF THE LATEST EDITION OF FAA ADVISORY CIRCULAR AC 150/5370-2G (CURRENT EDITION), "OPERATIONAL SAFETY ON AIRPORTS DURING CONSTRUCTION", APPLY TO THIS CONTRACT.
- THE CONTRACTORS SHALL MINIMIZE DISRUPTION OF STANDARD OPERATING PROCEDURES FOR AERONAUTICAL ACTIVITY BY REMAINING WITHIN THE PRESCRIBED STAGING, CONSTRUCTION, AND PHASING AREAS PRESENTED ON THE CONSTRUCTION SAFETY AND PHASING PLAN SHEETS.
- 4. NO UNAUTHORIZED PERSONNEL SHALL ENTER ANY AREA OF THE AIRPORT THAT COULD POTENTIALLY BE HAZARDOUS. THE AIRPORT MANAGER RESERVES THE RIGHT TO SUSPEND OPERATIONS IN ORDER TO MAINTAIN SAFETY AT THE AIRPORT.
- 5. CONTRACTOR EQUIPMENT, VEHICLES, AND PROJECT MATERIALS SHALL BE STORED AT THE STAGING AREA SHOWN ON THE PLAN
- 6. ALL CONSTRUCTION EQUIPMENT OPERATING IN THE PRESCRIBED CONSTRUCTION AREA IS REQUIRED TO DISPLAY A CHECKERBOARD FLAG PROPERLY LOCATED OR A ROTATING BEACON (STROBE) AS SPECIFIED IN AC 150/5210-5D, "PAINTING, MARKING, AND LIGHTING OF VEHICLES USED ON AN AIRPORT" LATEST EDITION.
- 7. NO CONSTRUCTION MATERIAL STOCKPILES SHALL BE LOCATED WITHIN <u>125' OF ANY ACTIVE RUNWAY CENTERLINE, WITHIN 44.5' OF ANY OTHER ACTIVE AIRPORT OPERATIONS AREA (EX. TAXIWAY), OR PENETRATE A PART 77 IMAGINARY SURFACE (PROVIDED BY</u> THE RESIDENT ENGINEER/TECHNICIAN) EXTENDING OUT AND UPWARDS FROM ALL SIDES OF AN ACTIVE RUNWAY.
- CLOSED AIRFIELD PHASING AREAS, OPEN TRENCHES, AND STOCKPILED MATERIALS AT THE CONSTRUCTION SITE SHALL BE PROMINENTLY MARKED WITH LIGHTED BARRICADES WITH STEADY BURNING OR FLASHING RED LIGHTS AS SPECIFIED IN 150/5370-2G, "OPERATIONAL SAFETY ON AIRPORT DURING CONSTRUCTION, LATEST EDITION. LIGHTED BARRICADES MUST BE NO TALLER THAN 18" (EXCLUSIVE OF SUPPLEMENTARY LIGHTS AND FLAGS) ON THE TAXIWAYS AND COMPLY WITH ADVISORY CIRCULAR 150/5370-2G, LATEST EDITION, CONTRACTOR SHALL NIGHT CHECK BARRICADES DAILY FOR PROPER OPERATION.
- NO OPEN TRENCHES WITHIN 125' OF AN ACTIVE RUNWAY CENTERLINE OR WITHIN 44.5' OF ANY TAXIWAY CENTERLINE WILL BE PERMITTED UNLESS APPROPRIATELY BACKFILLED OR COVERED. COVERING FOR OPEN TRENCHES MUST BE DESIGNED TO ALLOW SAFE OPERATIONS OF THE HEAVIEST AIRCRAFT OPERATING ON THE RUNWAY/TAXIWAY ACROSS THE TRENCH WITHOUT DAMAGING THE AIRCRAFT. OTHER TRENCHES SHALL BE MAINTAINED SAFE, I.E., BARRICADED OR COVERED WITH STEEL PLATES II ALL OTHER AREAS
- 10 OPEN TRENCHES EXCAVATIONS AND STOCKPILED MATERIALS AT THE CONSTRUCTION SITE SHOULD BE PROMINENTLY MARKED WITH ORANGE FLAGS AND LIGHTED WITH FLASHING RED LIGHTS DURING HOURS OF RESTRICTED VISIBILITY AND/OR DARKNESS.
- 11. NO CONSTRUCTION EQUIPMENT GREATER THAN 25' TALL WILL BE PERMITTED ON THE AIRPORT UNLESS PERMITTED WITH THE APPROVAL OF THE AIRPORT MANAGER AND AIRSPACE APPROVAL BY THE FAA.
- 12. NO OPEN FLAME WELDING OR TORCH CUTTING OPERATION IS PERMITTED UNLESS ADEQUATE FIRE AND SAFETY PRECAUTIONS ARE PROVIDED AND HAVE BEEN APPROVED BY THE AIRPORT MANAGER NO FLARE POTS ARE ALLOWED ON THE PROJECT.
- 13. SOIL, DEBRIS, AND LOOSE MATERIAL DROPPED OR TRACKED ONTO AIRPORT ROADS, TAXIWAYS, AND SOD SURFACES, OR WHICH CAN BE BLOWN ONTO SUCH SURFACES, SHALL BE IMMEDIATELY SWEPT, PICKED UP AND REMOVED, OR PLACED INTO CLOSED CONTAINERS. ANY DAMAGE TO AIRPORT PROPERTY SHALL BE REPAIRED IMMEDIATELY AT NO COST TO THE OWNER.
- 14. EACH CONTRACTOR SHALL BE RESPONSIBLE FOR LOCATING AND MAINTAINING AIRPORT LIGHTING AND NAVIGATIONAL ELECTRICAL SYSTEMS DURING CONSTRUCTION, A CONTACT PERSON AND TELEPHONE NUMBER FOR 24 HOUR EMERGENCY IMMEDIATE REPAIR SHALL BE SUBMITTED TO THE AIRPORT MANAGER AND RESIDENT ENGINEER/TECHNICIAN HAUL ROLLES CROSSING PAVEMENT, DRAINAGE, MISCELLANEOUS. STRUCTURES AND/OR AIRFIELD CABLES SHALL BE PROTECTED FROM DAMAGE
- 15. ALL AIRCRAFT AND AIRPORT OPERATIONS HAVE THE RIGHT-OF-WAY. CONTRACTOR TO YIELD TO VEHICLES AND REMAIN CLEAR AT ALL TIMES.
- 16. CONTRACTOR SHALL PLACE, SECURE, AND MAINTAIN LIGHTED BARRICADES AND CLOSURE CROSSES WHEN A RUNWAY/TAXIWAY/APRON IS CLOSED OR AS REQUIRED BY THE PLANS AND DESIGNATED BY THE RESIDENT ENGINEER/TECHNICIAN
- 17. CONTRACTOR SHALL MARK HAZARDOUS AREA WITH STEADY-BURNING OR FLASHING RED LIGHTS DURING PERIODS OF LOW VISIBILITY AS REQUIRED
- 18 THE CONTRACTOR SHALL PERIODICALLY PERFORM ONSITE INSPECTIONS THROUGHOUT THE DURATION OF THE PROJECT WITH THE IMMEDIATE REMEDY OF ANY DIFFERENCES. WHETHER CAUSED BY NEGLIGENCE. OVERSIGHT, OR PROJECT SCOPE CHANGE
- 19. CONTRACTOR SHALL MOVE MAINTENANCE OF TRAFFIC COMPONENTS AT THE WRITTEN DIRECTION OF THE RESIDENT ENGINEER/TECHNICIAN AT NO ADDITIONAL COST.
- 20. CONTRACTOR SHALL NOT REMOVE THE BARRICADES WITHOUT THE APPROVAL BY THE RESIDENT ENGINEER/TECHNICIAN.
- 21. CONTRACTOR SHALL MAINTAIN FLASHERS, SIGNS AND/OR BARRICADES AS REQUIRED BY THE PLANS, CITY OR COUNTY REGULATIONS OR CONTRACTOR ACTIVITIES. CONTRACTOR SHALL OBTAIN ANY AND ALL REQUIRED LOCAL PERMITS UNLESS SPECIFIED OTHERWISE
- 22. THE CONTRACTOR SHALL UTILIZE WATER AND/OR CHEMICALS APPROVED BY THE RESIDENT ENGINEER/TECHNICIAN AS NECESSARY TO CONTROL DUST
- 23 NO CONSTRUCTION VEHICLES SHALL BE DRIVEN ACROSS ANY ACTIVE RUNWAY, INCLUDING TURE RUNWAYS, CONSTRUCTION EQUIPMENT OR CONSTRUCTION ACTIVITY WILL NOT BE PERMITTED WITHIN 125' OF ANY ACTIVE RUNWAY CENTERLINE OR WITHIN 44.5' OF ANY OTHER ACTIVE AIRPORT TAXIWAY OR APRON. HOWEVER, CONSTRUCTION MAY BE PERMITTED IN THESE AREAS IF THE CONTRACTOR HAS GAINED APPROVAL FROM THE AIRPORT MANAGER AT LEAST 7 DAYS IN ADVANCE OF THE SCHEDULED CONSTRUCTION PERIOD AND THE OPERATIONAL AREA IS CLOSED TO TRAFFIC AND PROPER NOTAMS ARE ISSUED BY THE AIRPORT MANAGER TO THE APPROPRIATE FLIGHT SERVICE STATION.
- 24. UNLESS SPECIFIED OTHERWISE, COST FOR THE ABOVE IS TO BE CONSIDERED INCIDENTAL TO THE PROJECT. SEPARATE PAYMENT SHALL NOT BE MADE





Hanson Professional Services Inc 1525 S. 6th Street Springfield, IL 62703 phone: 217-788-2450 fax: 217-788-2503

Offices Nationwide www.hanson-inc.com

Illinois Licensed Professional Service Corporation #184-001084

Monmouth Municipal Airport

City of Monmouth 100 E. Broadway Monmouth, IL 61462-1764 Telephone: 309.734.2141



SIGNE EXPIRES

CONSTRUCT NEW ENTRANCE ROAD AND PARKING LOT

IDA NO: C66-5009

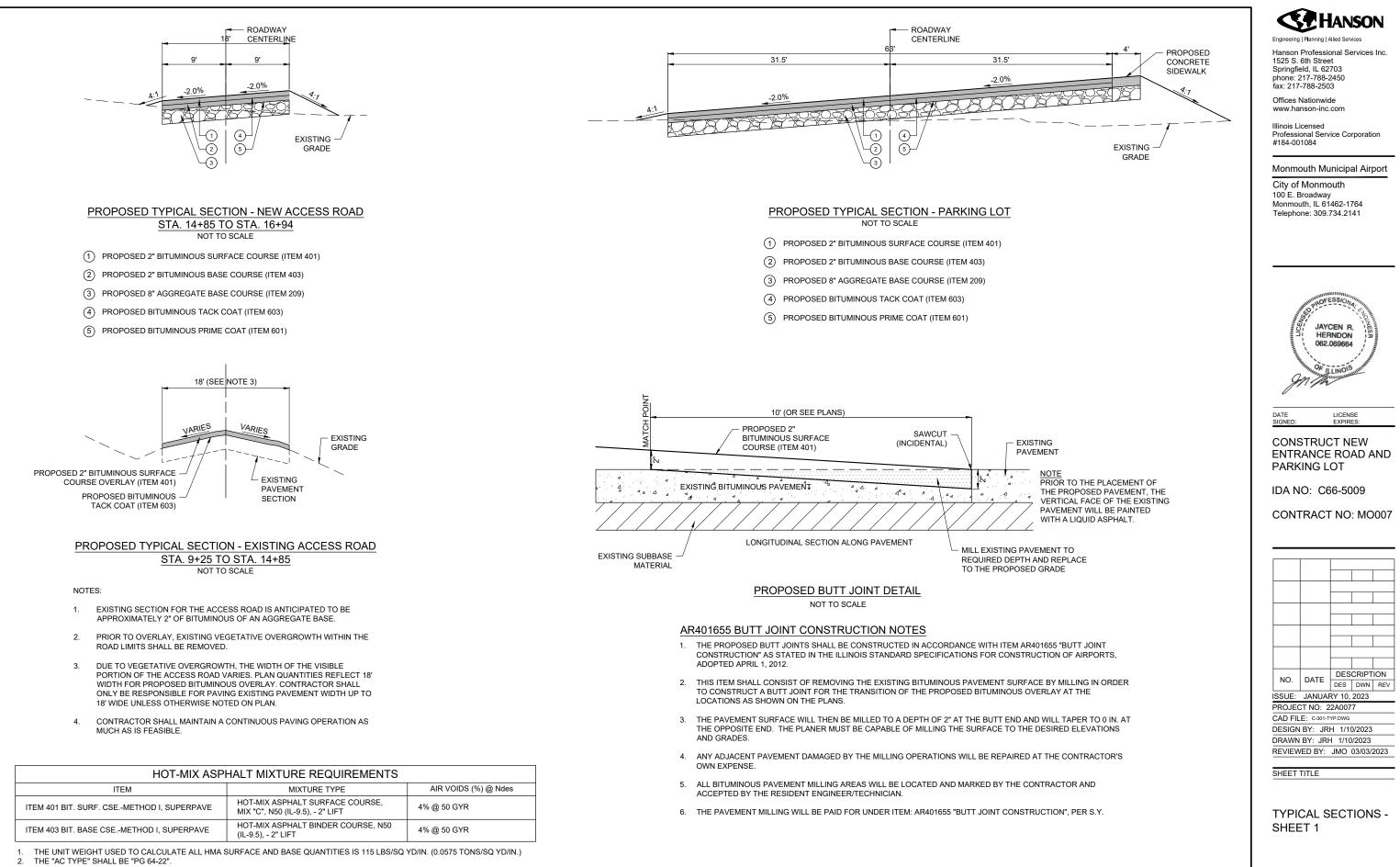
CONTRACT NO: MO007

NO.	DATE	DESCRIPTION		
NO.	DAIL	DES	DWN	REV
ISSUE:	JANUAF	RY 10,	2023	
PROJEC	CT NO: 2	2A007	7	
CAD FIL	.E: G-004-S	FY.DWG		
DESIGN	BY: JR	H 1/1	)/2023	
DRAWN	BY: JRH	H 1/10	/2023	

REVIEWED BY: JMO 03/03/2023

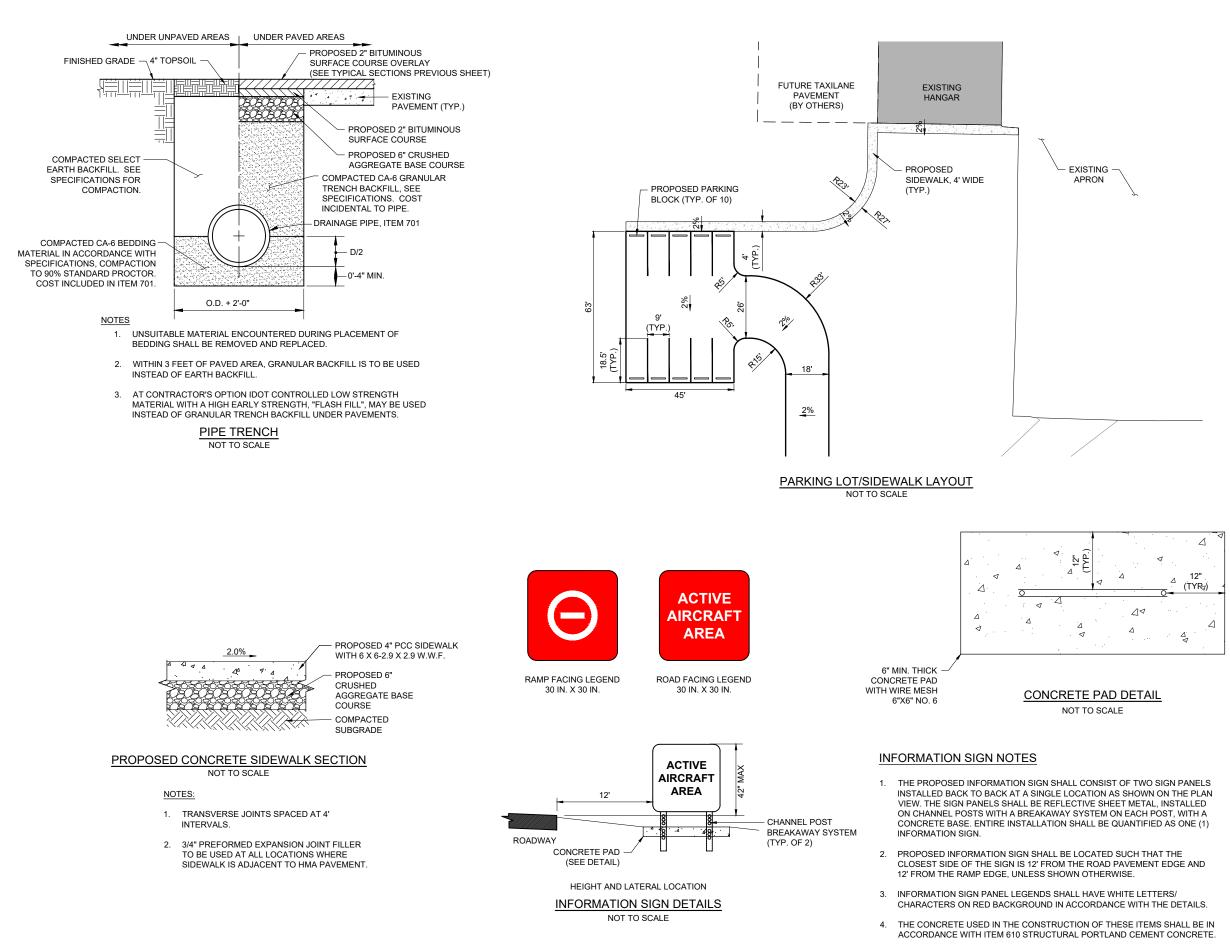
SHEET TITLE

CONSTRUCTION SAFETY AND PHASING DETAILS AND NOTES



SECTION 406 OF THE "STANDARD SPECIFICATIONS FOR ROAD AND BRIDGE CONSTRUCTION," ADOPTED JANUARY 1, 2022 SHALL GOVERN ALL MATERIAL REQUIREMENTS FOR THIS ITEM.

FOR BID





Engineering | Planning | Allied Se

Hanson Professional Services Inc. 1525 S. 6th Street Springfield, IL 62703 phone: 217-788-2450 fax: 217-788-2503

Offices Nationwide www.hanson-inc.com

Illinois Licensed Professional Service Corporation #184-001084

Monmouth Municipal Airport

City of Monmouth 100 E. Broadway Monmouth, IL 61462-1764 Telephone: 309.734.2141



SIGNED

CONSTRUCT NEW ENTRANCE ROAD AND PARKING LOT

EXPIRES

IDA NO: C66-5009

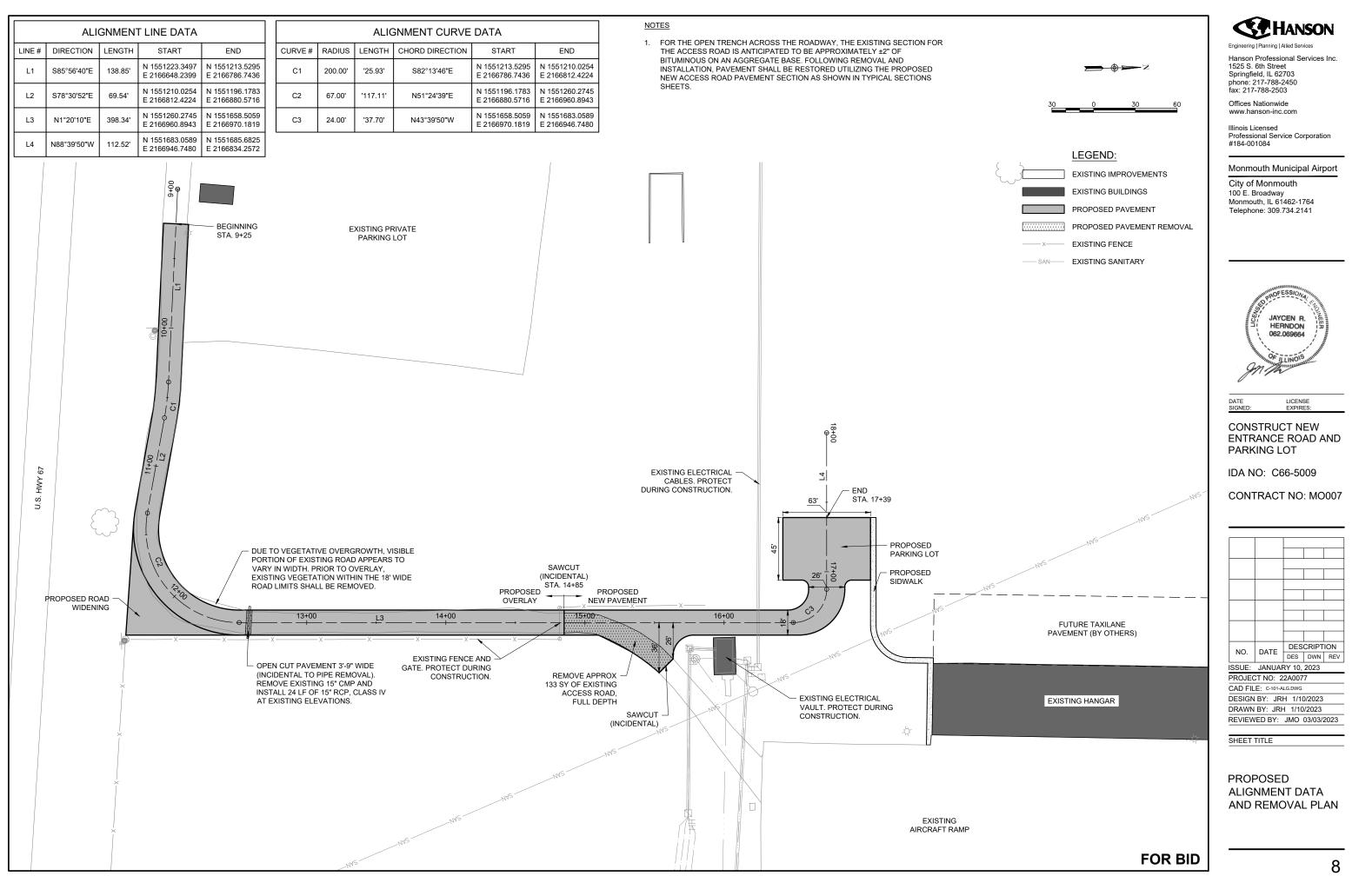
CONTRACT NO: MO007

NO		DATE	DESCRIPTION			
	NO.	DATE	DES	DWN	REV	
ISSU	E:	JANUA	RY 10,	2023		
PRO	JEC	CT NO: 2	2A007	7		
CAD	FIL	E: C-301-T	YP.DWG			
DESI	GN	BY: JR	H 1/1	0/2023		
DRAV	٧N	BY: JR	H 1/10	)/2023		
REVI	ΕW	ED BY:	JMO	03/03/2	2023	

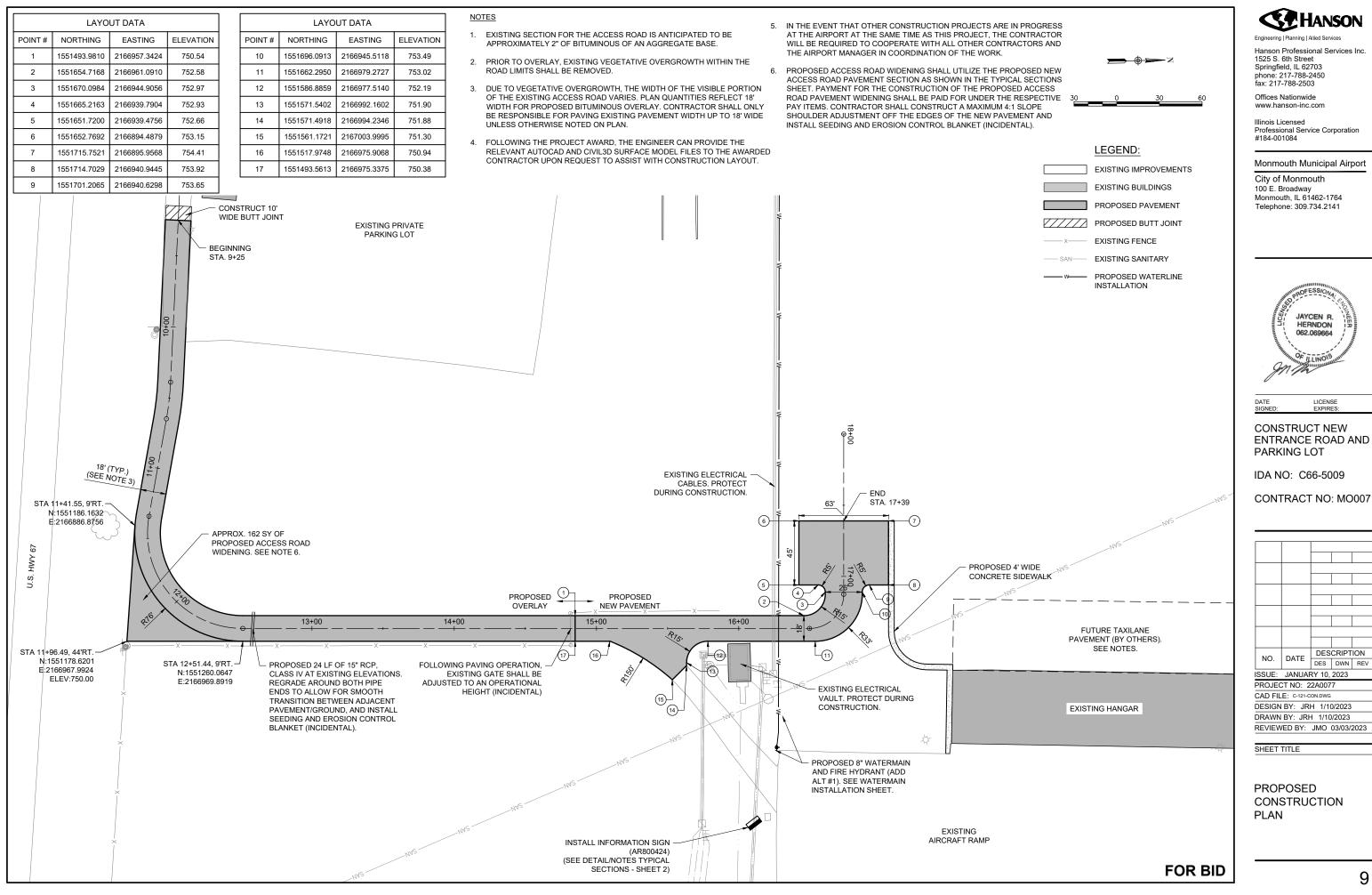
SHEET TITLE

**TYPICAL SECTIONS -**SHEET 2

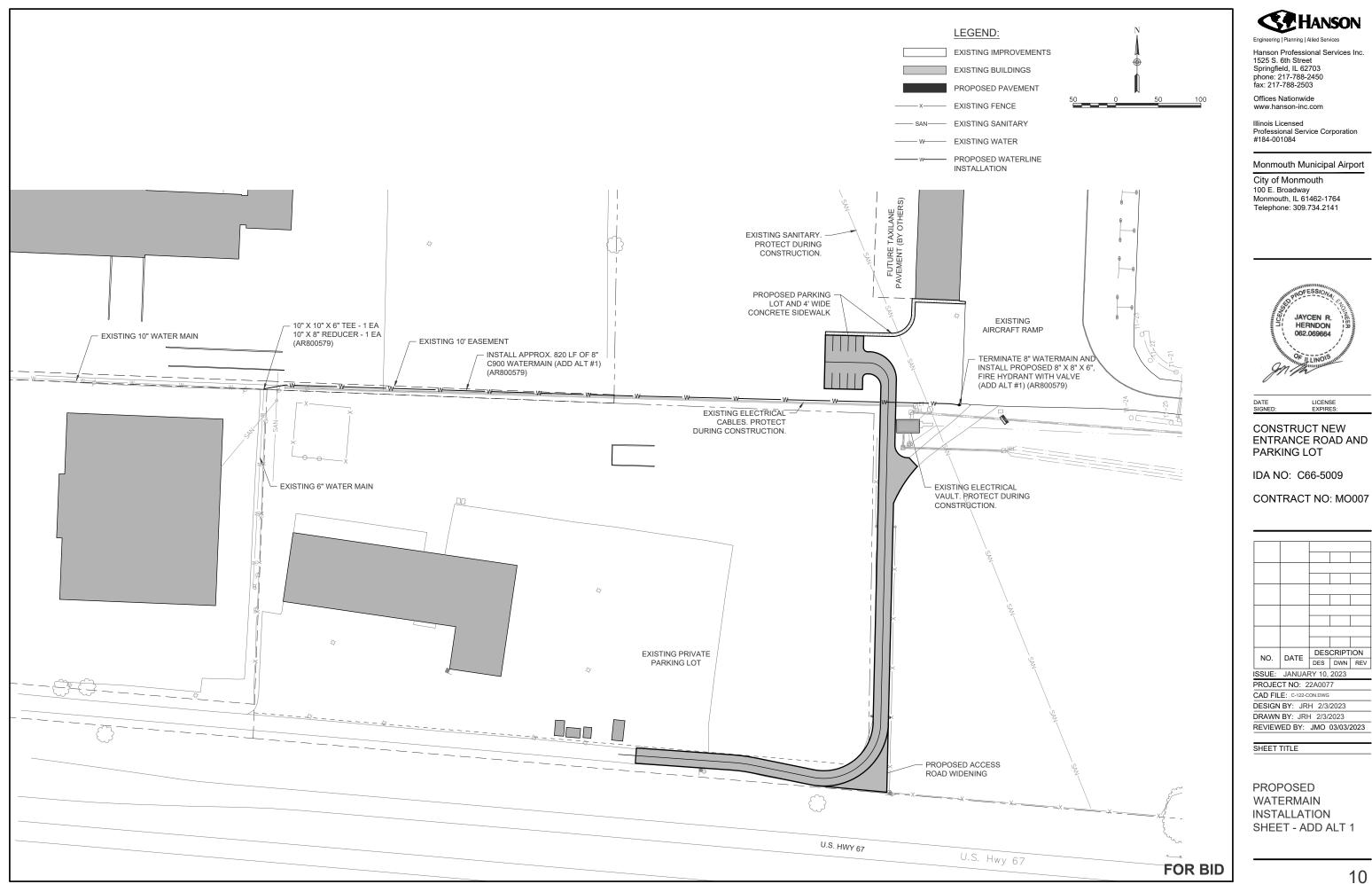
FOR BID



4R 16, 2023 9:53 AM DUDAS01944 22JOBS/22A0077D/CAD/AIRPORT/SHEET/C-1

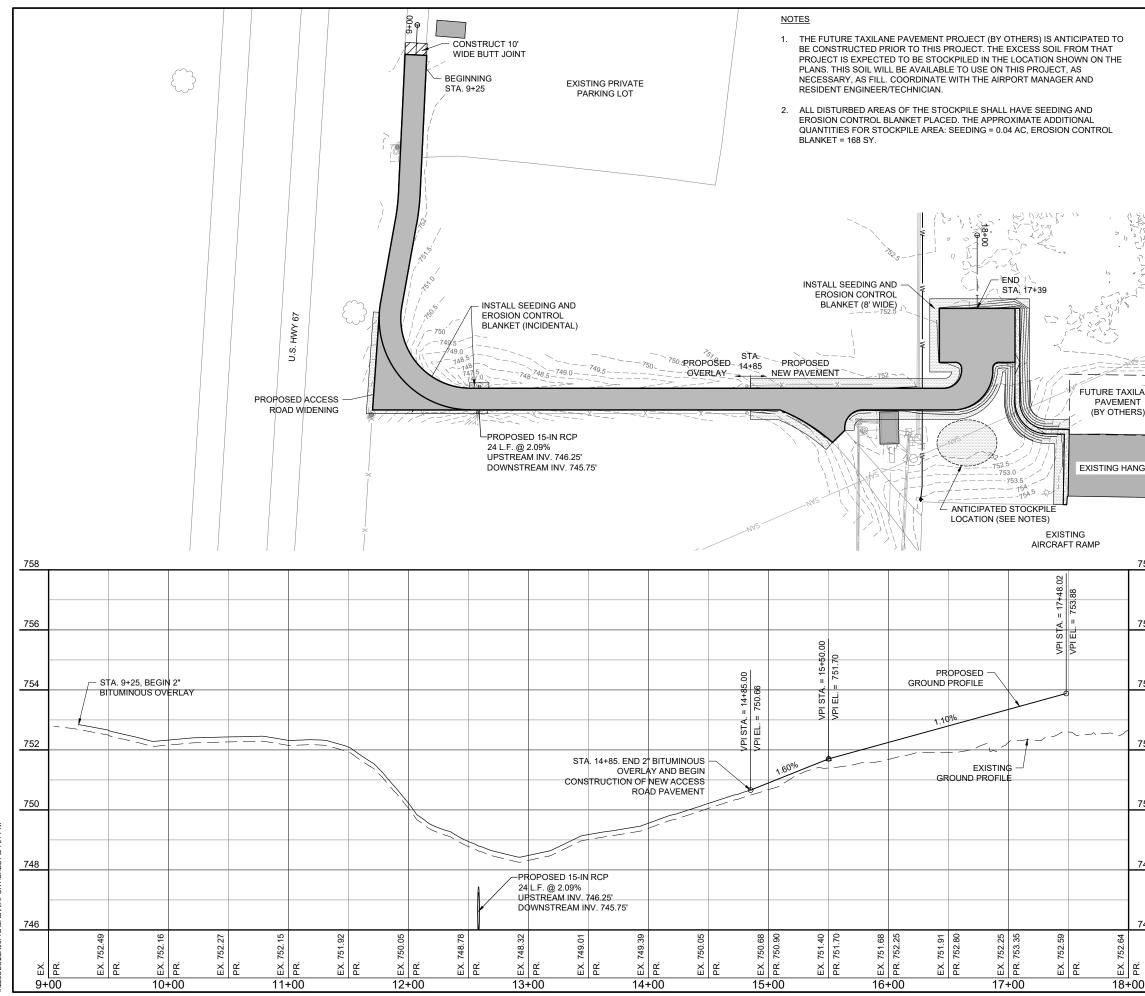


AR 16, 2023 9:54 AM DUDAS01944 22JOBS\2240077D\CADMIRPORT\SHEET\C



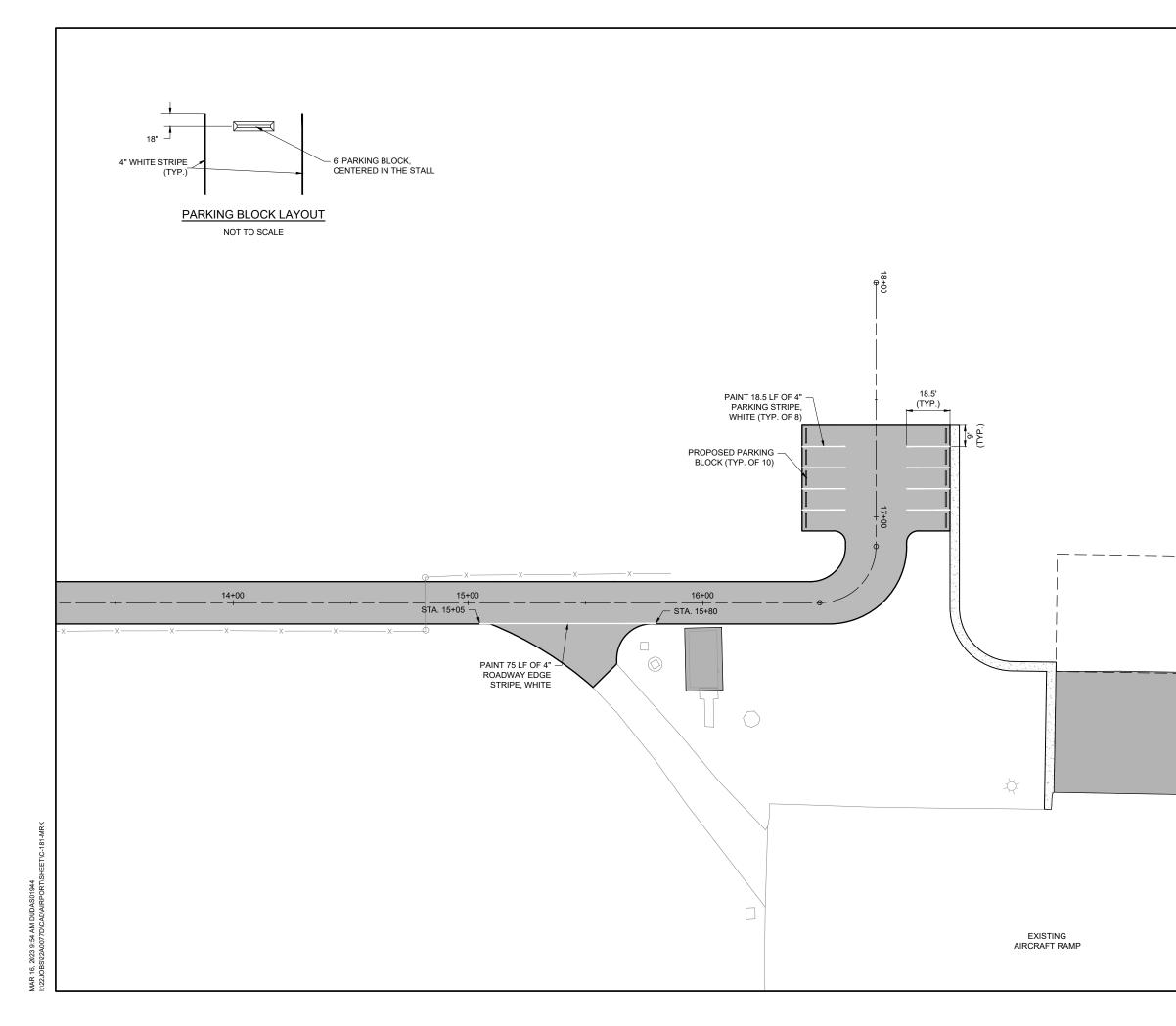
944 F AP.

Z



MAR 16, 2023 9:54 AM DUDAS01944 1:\22.IOBS\2240077D\CAD\AIRPORT\SHEFT

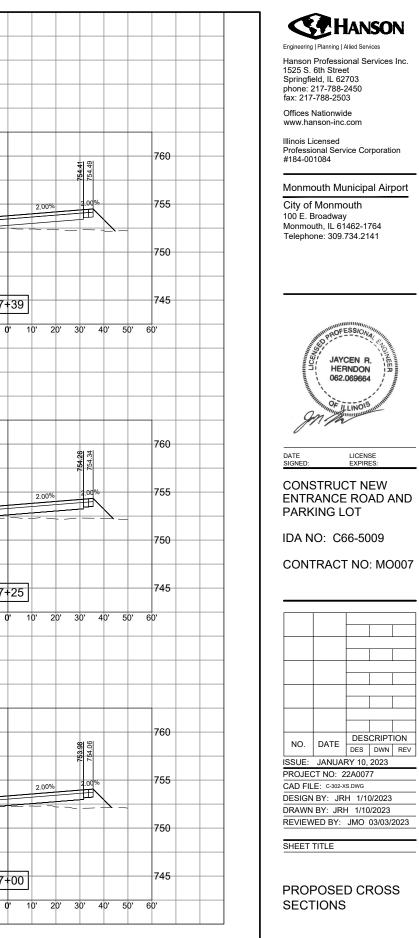
		<b></b>		Hanson Professional Services Inc 1525 S. 6th Street Springfield, IL 62703 phone: 217-788-2450 fax: 217-788-2503	
	40	0 40	80	Offices Nationwide www.hanson-inc.com	
				Illinois Licensed Professional Service Corporation #184-001084	
		LEGEND:		- Monmouth Municipal Airpor	t
		EXISTING IMPROVEM	ENTS	City of Monmouth	-
SI		EXISTING BUILDINGS		100 E. Broadway Monmouth, IL 61462-1764	
15,70		PROPOSED PAVEMEN	IT	Telephone: 309.734.2141	
190		PROPOSED BUTT JOI	NT		
-7 4		PROPOSED SEEDING	/ECB		
-12" .	X	EXISTING FENCE			_
	SAN	EXISTING SANITARY			
1	W	PROPOSED WATERLIN	NE	NUMPROFESSION 4	
				JAYCEN R.	
				1 HERNDON	
NE				THINN ILLINOIS	
)				In the second	
				DATE LICENSE	
GAR				SIGNED: EXPIRES:	_
				CONSTRUCT NEW ENTRANCE ROAD ANI PARKING LOT	D
				IDA NO: C66-5009	
50				CONTRACT NO: MO00	)7
58					
56					
54					
<u> </u>					
52				NO. DATE DESCRIPTION	_
52				ISSUE: JANUARY 10, 2023	V
				PROJECT NO: 22A0077 CAD FILE: C-701-PNP.DWG	_
50				DESIGN BY: JRH 1/10/2023	_
50				DRAWN BY: JRH 1/10/2023 REVIEWED BY: JMO 03/03/2023	3
				SHEET TITLE	_
48					
				PROPOSED PLAN AND PROFILE	
46					
					_
)		F	OR BID	1	1



	HANSON
	Engineering   Planning   Allied Services Hanson Professional Services Inc. 1525 S. 6th Street Springfield, IL 62703 phone: 217-788-2450 fax: 217-788-2503
20 0 20 40	Offices Nationwide www.hanson-inc.com
	Illinois Licensed Professional Service Corporation #184-001084
LEGEND:   EXISTING IMPROVEMENTS   EXISTING BUILDINGS   PROPOSED PAVEMENT   PROPOSED MARKING	Monmouth Municipal Airport City of Monmouth 100 E. Broadway Monmouth, IL 61462-1764 Telephone: 309.734.2141
	AND
	DATE LICENSE SIGNED: EXPIRES:
	CONSTRUCT NEW ENTRANCE ROAD AND PARKING LOT
	IDA NO: C66-5009
	CONTRACT NO: MO007
FUTURE TAXILANE PAVEMENT (BY OTHERS)	
EXISTING HANGAR	NO. DATE DESCRIPTION DES DWN REV ISSUE: JANUARY 10, 2023 PROJECT NO: 22A0077 CAD FILE: c-181-MRK.DWG
	DESIGN BY: JRH 1/10/2023 DRAWN BY: JRH 1/10/2023 REVIEWED BY: JMO 03/03/2023
	SHEET TITLE
	PROPOSED MARKING PLAN
FOR BID	12

MAR 16, 2023 9:54 AM DUDAS01944 I:\22JOBS\22A0077D\CAD\AIRPORT\SHEET\C

60		760							
55	761.30	755	760		760	760		760	760
50	1.76% 0.02% -3.23%	750	755	2.00% 2.00%	755	755	2.00% 2.00%	755	755
45		745	750		750	750		750	750
40	<u>15+25</u> 20' -10' 0' 10' 20'	740	745	16+00 20' -10' 0' 10' 20	745	745	16+75 0' -10' 0' 10' 20'	745	-50' -40' -30'
60		760							
55	750 73 750 73	755	760		760	760	22.61	760	760
50		750	755	2-00% 2.00%	755	755	2.00% 2.00%	755	755
45		745	750		750	750		750	750
40	15+00	740	745	15+75	745	745	16+50	745	745
-30' -2	20' -10' <b>0'</b> 10' 20'	30'		20' -10' <b>0'</b> 10' 20		30'20	0' -10' <b>0'</b> 10' 20'	30	-50' -40' -30'
60		760							
55	750.54	755	760		760	760		760	760
50	1.36% -3.14%	750	755	2.00% 2.00% 2.32% 2.01		755	2.00% 2.00%	755	755
45		745	750	- 2.00% 2.00% 2.32% 01	72.99%	750		750	750
40	14+85	740	745	15+50	745	745	16+25	745	745



FOR BID