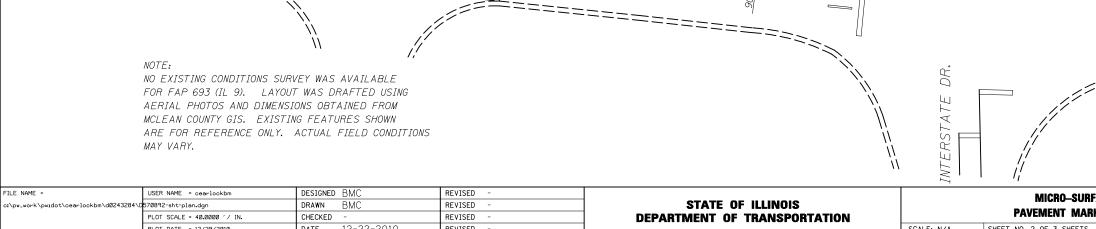
								** (129)I-2, (1,2)I, & (FAP 10)I			
FILE NAME =	USER NAME = cearlockbm	DESIGNED BMC	REVISED -		MICRO-SURFACING &		F.A.P.	SECTION	COUNTY TOTAL SHEET		
c:\pw_work\pw1dot\cearlockbm\d0243284\D	570892-sht-plan.dgn	DRAWN BMC	REVISED -	STATE OF ILLINOIS	PAVEMENT MARKING DETAILS SCALE: N/A SHEET NO. 2 OF 3 SHEETS STA. 900+00.00 TO STA. 910+00.00			*	**	MCLEAN 55 34	
	PLOT SCALE = 40.0000 ' / IN.	CHECKED -	REVISED -	DEPARTMENT OF TRANSPORTATION					ILLINOIS FED. AID PROJECT		
	PLOT DATE = 12/29/2010	DATE 12-22-2010	REVISED -								


====



♪ FAP 693 (IL 9) ♪

14

10



-(3)

(5) = MICRO-SURFACING LINE, EPOXY PAVEMENT MARKING LINE - 4" LANE LINE EXTENSION SKIP-DASH (WHITE).

==

- ④ = MICRO-SURFACING LINE, EPOXY PAVEMENT MARKING LINE 4" SOLID (WHITE) WITH RAISED REFLECTIVE PAVEMENT MARKERS 40' O.C.

===

- ③ = MICRO-SURFACING LINE, NO EPOXY PAVEMENT MARKING LINE
- REFLECTIVE MARKERS 40' O.C.
- ② = MICRO-SURFACING LINE, EPOXY PAVEMENT MARKING LINE, 4" SKIP-DASH (YELLOW) AND 4" SOLID (YELLOW) WITH RAISED
- ① = MICRO-SURFACING LINE, EPOXY PAVEMENT MARKING LINE, 4" SKIP-DASH (WHITE) WITH RAISED REFLECTIVE MARKERS 80' O.C.

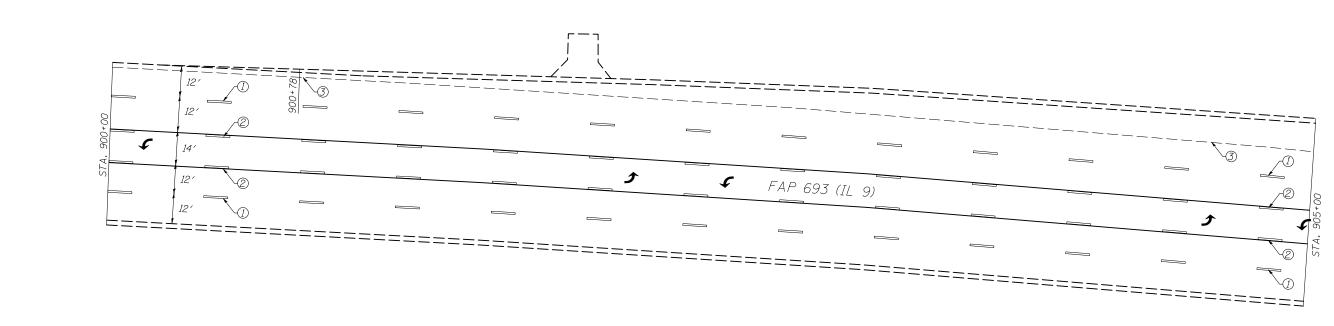


~1)

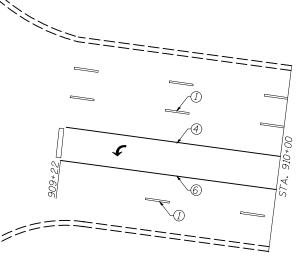
-(2

-2

-17



N



* 693 & 704