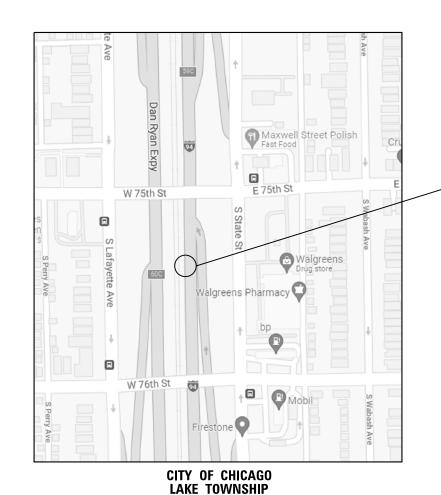
	CHMMARY OF CHANTITIES				CO	NSTRUCTIO	ON TYPE CC	DDE 0013				MMARY OF QUANTITIES		T		СО	NSTRUCTIO	N TYPE CO	DE 0013	
	SUMMARY OF QUANTITIES		URBAN TOTAL	100%			T					MMARY OF QUANTITIES		TOTAL	1000/					
CODE NO	ITEM	UNIT	QUANTITIES							CODE NO	I	ITEM	UNIT	QUANTITIES	100% STATE					
															_					
Z0012754	STRUCTURAL REPAIR OF CONCRETE (DEPTH	SO FT	30	30																
	EQUAL TO OR LESS THAN 5 INCHES)																			
																				ĺ
	DEBRIS REMOVAL	L SUM	1	1	3 🛕						1									
Z0030850	TEMPORARY INFORMATION SIGNING	SO FT	411.2	411.2																<u> </u>
Z0048665	RAILROAD PROTECTIVE LIABILITY INSURANCE	L SUM	1	1											]					
Z0050100	REMOVE AND RE-ERECT EXISTING HANDRAIL	FOOT	139	139																
											,									
Z0076604	TRAINEES - TRAINING PRORAM GRADUATE	HOURS	500	500																
															1					
5																				
															]					
			1																	
																	$\triangle$	REVISED	SHEET 4	15/2022
	I	COMED																	, 32	Ø 0042
	USER NAME         = hassann         DESIGNED         -         REVISED         -           DRAWN         -         REVISED         -           PLOT SCALE         = 100,0000 ' / in.         CHECKED         -         REVISED         -			C	STATE OF ILLINOIS DEPARTMENT OF TRANSPORTATION				SUMMARY OF QUANTITIES		F.A. RTE. VAR	F.A.   SECTION   COUNTY   TOTAL   SHEET								
PLOT DATE = 2/10/2022 DATE - REVISED -				_				SCALE: NONE SHEET OF SHEETS STA. TO STA.     ILLINOIS   FED. AID PROJECT				PROJECT	REV-SEP							




COOK COUNTY

EXISTING REINFORCEMENT TO REMAIN

LOCATION 5 DAN RYAN NORTH OF 76th ST LEFT SIDE CTA WALL



LOCATION 5. HALF DEPTH BARRIER WALL REPAIR REPLACE APPROXIMATELY 16 FT OF BARRIER WALL LOCATED AT NB I-90/94 (DAN RYAN) NORTH OF 76th ST LEFT SIDE CTA WALL



## **BILL OF MATERIALS**

		_	
ITEM	UNIT	QUANTITY	
CONCRETE REMOVAL	CU. YDS	1.5	
CONCRETE STRUCTURES	CU. YDS	1.5	
TIE BARS	EACH	11	
SAW CUT	FOOT	5.5	
DEBRIS REMOVAL	L SUM	1	
PROTECTIVE COAT	SQ. YDS	6.5	
CTA FENCE	F00T	100	
RPLI	L SUM	0.25	

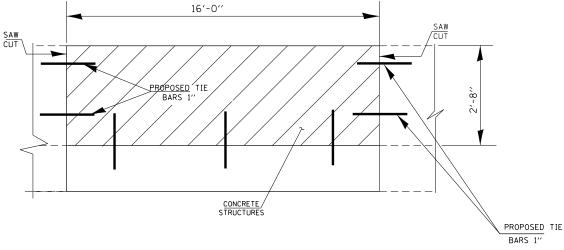
TRAFFIC DATA I-90⁄94 2019 ADT = 259700 SPEED LIMIT = 55 MPH

-			

1" STAGGERED, 30" SPACING

**SECTION THRU BARRIER WALL** 

TYP.



**ELEVATION** 

## NOTE

EXISTING REINFORCEMENT BARS EXTENDING INTO REMOVAL SHALL BE CLEANED, STRAIGHTENED AND INCORPORATED INTO THE NEW CONSTRUCTION.

GUARDRAIL SECTION TO BE RETURN TO DISTRICT BRIDGE YARD. REMOVAL OF EXISTING BROKEN CONCRETE FROM THE BARRIER WALL SHALL BE DISPOSED AS CONCRETE REMOVAL.

REVISED SHEET 4/15/2022

REVISED - 2 04/15/2022 NH REVISED - 3 04/15/2022 NH DESIGNED -DRAWN PLOT SCALE = 99.5593 / in. REVISED CHECKED REVISED

STATE OF ILLINOIS **DEPARTMENT OF TRANSPORTATION** 

LOCATION 5 NB I-90/94 (DAN RYAN) NORTH OF 76th ST SHEET 1 OF 1 SHEETS STA.

COUNTY COOK 52 21 CONTRACT NO. 62R39