**ITEM NO: 1A IDOT LETTING: APRIL 29, 2022** 

**CONSTRUCTION PLANS** 

# **MAINTAIN RUNWAY 11-29: APPLY ASPHALT PRESERVATION TREATMENT AND REMARK**

**COLES COUNTY AIRPORT AUTHORITY COLES COUNTY MEMORIAL AIRPORT (MTO)** MATTOON-CHARLESTON, COLES COUNTY, ILLINOIS

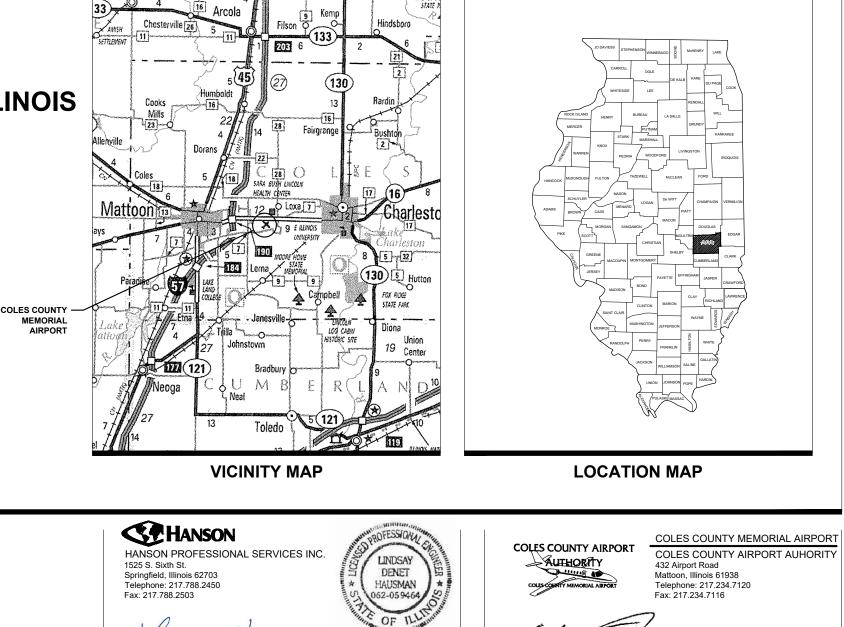
**IDA PROJECT NO. MTO-4887** SBG PROJECT NO. 3-17-SBGP-171

**MARCH 4, 2022** 

NOTICE TO CONTRACTORS AND BIDDERS

THESE CONSTRUCTION PLANS RELY UPON THE SPECIAL PROVISIONS AND THE SPECIFICATIONS TO PROVIDE FOR A COMPLETE DESCRIPTION OF THE WORK AND CONSTRUCTION REQUIREMENTS. THE PLANS SHALL ONLY BE USED IN COMBINATION WITH ALL CONTRACT DOCUMENTS.

2					
V.DV					
ŝ					
9-001					
ETIG					
SHE					
ORT					
VAIRF					
g					
\21JOBS\2140091D\CAD\AIRPORT\SHEET\G-001-COV.DWG					
21A00					
BS/					
0,110	No.	Issue/Description	Sheets Changed	Date	By



Andrew J. Airport M

HANSON PROFESSI 1525 S. Sixth St. Springfield, Illinois 62703 Telephone: 217.788.2450 Fax: 217.788.2503	<b>N</b> ONAL SERVICES INC.	PROFESSIONAL CHART
Luci	L	OF ILLING
Lindsay Hausman, P.E.	Lic. Exp. 11/30/2023	03/04/22 Date
Project Engineer		

# CO069 TOTAL SHEETS = 9

03/04/22

Date

	INDEX OF SHEETS		
SHEET NUMBER	SHEET TITLE		
1	COVER SHEET		
2	SUMMARY OF QUANTITIES AND INDEX TO SHEETS		
3	SCOPE OF WORK PLAN		
4	CONSTRUCTION PHASING PLAN		
5	SAFETY NOTES AND DETAILS		
6	MARKING & CONSTRUCTION PLAN - RWY 11-29 SHEET 1		
7	MARKING & CONSTRUCTION PLAN - RWY 11-29 SHEET 2		
8	MARKING & CONSTRUCTION PLAN - RWY 11-29 SHEET 3		
9	MARKING DETAILS		

SUMMARY OF QUANTITIES					
ITEM NO.	DESCRIPTION	UNIT	TOTAL QUANTITY	AS-BUILT QUANTITY	
AR150510	ENGINEER'S FIELD OFFICE	L SUM	1.0		
AR150520	MOBILIZATION	L SUM	1.0		
AR201661	CLEAN & SEAL BITUMINOUS CRACKS	FOOT	5,000.0		
AR608510	EXISTING ASPHALT SURFACE TREATMENT	SQ. YD.	108,358.0		
AR608530	FRICTION TESTING	L SUM	1.0		
AR620520	PAVEMENT MARKING-WATERBORNE	SQ FT	104,703.0		
AR620525	PAVEMENT MARKING-BLACK BORDER	SQ FT	20,196.0		
AR620900	PAVEMENT MARKING REMOVAL	SQ FT	100.0		

MARKING QUANTITIES					
WHITE					
DESCRIPTION	UNIT AREA	NO. REQUIRED	TOTAL AREA		
11/29 RUNWAY CENTERLINES	360.0	30	10,800		
RUNWAY DESIGNATOR NUMERAL 1	318.0	2	636		
RUNWAY DESIGNATOR NUMERAL 2	651.5	1	652		
RUNWAY DESIGNATOR NUMERAL 9	712.0	1	712		
RUNWAY EDGE STRIPE	19,385.0	2	38,770		
RUNWAY TOUCHDOWN ZONE STRIPE	450.0	28	12,600		
AIMING POINT	4,500.0	4	18,000		
THRESHOLD STRIPE	862.5	24	20,700		
	ł	TOTAL WHITE	102,870		
	YELLO	W			
TAXIWAY LEAD-IN LINES	SEE PLANS	SEE PLANS	1,833		
	ł	TOTAL YELLOW	1,833		
	BLAC	ĸ			
11/29 RUNWAY CENTERLINES	124.0	30	3,720		
RUNWAY DESIGNATOR NUMERAL 1	67.5	2	135		
RUNWAY DESIGNATOR NUMERAL 2	106.0	1	106		
RUNWAY DESIGNATOR NUMERAL 9	114.0	1	114		
RUNWAY EDGE STRIPE	7,472.6	1	7,473		
RUNWAY TOUCHDOWN ZONE STRIPE	82.0	28	2,296		
AIMING POINT	181.0	4	724		
THRESHOLD STRIPE	156.8	24	3,762		
TAXIWAY CENTERLINES	SEE PLANS	SEE PLANS	1,839		
		TOTAL BLACK	20,169		

## UTILITY NOTE

THE LOCATION, SIZE, AND TYPE OF MATERIAL OF EXISTING UNDERGROUND AND/OR ABOVEGROUND UTILITIES INDICATED ON THE PLANS ARE NOT REPRESENTED AS BEING ACCURATE. SUFFICIENT OR COMPLETE. NEITHER THE OWNER NOR THE ENGINEER ASSUMES ANY RESPONSIBILITY WHATEVER IN RESPECT TO THE ACCURACY, COMPLETENESS, OR SUFFICIENCY OF THE INFORMATION. THERE IS NO GUARANTEE, EITHER EXPRESSED OR IMPLIED, THAT THE LOCATIONS, SIZE AND TYPE OF MATERIAL OF EXISTING UNDERGROUND UTILITIES INDICATED ARE REPRESENTATIVE OF THOSE TO BE ENCOUNTERED IN THE CONSTRUCTION. IT SHALL BE THE CONTRACTOR'S RESPONSIBILITY TO DETERMINE THE ACTUAL LOCATION OF ALL SUCH FACILITIES, INCLUDING SERVICE CONNECTIONS TO UNDERGROUND UTILITIES. PRIOR TO CONSTRUCTION, THE CONTRACTOR SHALL NOTIFY THE UTILITY COMPANIES OF HIS OPERATIONAL PLANS AND SHALL OBTAIN FROM THE RESPECTIVE UTILITY COMPANIES DETAILED INFORMATION AND ASSISTANCE RELATIVE TO THE LOCATION OF THEIR FACILITIES AND THE WORKING SCHEDULE OF THE COMPANIES FOR REMOVAL OR ADJUSTMENT WHERE REQUIRED. IN THE EVENT AN UNEXPECTED UTILITY INTERFERENCE IS ENCOUNTERED DURING CONSTRUCTION, THE CONTRACTOR SHALL IMMEDIATELY NOTIFY THE UTILITY COMPANY OF JURISDICTION. THE OWNER'S REPRESENTATIVE AND/OR THE RESIDENT ENGINEER SHALL ALSO BE IMMEDIATELY NOTIFIED. ANY DAMAGE TO SUCH MAINS AND SERVICES SHALL BE RESTORED TO SERVICE AT ONCE AND PAID FOR BY THE CONTRACTOR AT NO ADDITIONAL COST TO THE CONTRACT. ALL UTILITY CABLES AND LINES SHALL BE LOCATED BY THE RESPECTIVE UTILITY. CONTACT JULIE (JOINT UTILITY LOCATION INFORMATION FOR EXCAVATORS) FOR UTILITY INFORMATION, PHONE: 1-800-892-0123. CONTACT THE FAA (FEDERAL AVIATION ADMINISTRATION) FOR ASSISTANCE IN LOCATING FAA CABLES AND UTILITIES. LOCATION OF FAA POWER, CONTROL, AND COMMUNICATION CABLES SHALL BE COORDINATED WITH AND/OR LOCATED BY THE FAA. ALSO CONTACT AIRPORT DIRECTOR/MANAGER AND AIRPORT PERSONNEL FOR ASSISTANCE IN LOCATING UNDERGROUND AIRPORT CABLES AND/OR UTILITIES. ALSO COORDINATE WORK WITH ALL ABOVEGROUND UTILITIES.

### GENERAL NOTES

- AND SPECIFICATIONS.
- ENGINEER.
- THE GENERAL PROJECT AREA.
- ADDITIONAL COST TO THE CONTRACT.
- FACILITIES.
- 6 THE PRE-CONSTRUCTION MEETING.
- 7.
- 8. PFRSONNEL
- DRAWINGS HE WILL PREPARE.
- EXISTING UNDERGROUND UTILITIES.

- THAT PERIOD HAVE BEEN RECEIVED.

# J.U.L.I.E. INFORMATION

COUNTY
CITY
TOWNSHIP
SECTION NO.
ADDRESS

THE PROJECT PAY ITEMS ARE INTENDED TO BE INCLUSIVE OF ALL WORK TO BE PERFORMED AS SHOWN IN THESE PLANS. ALL INCIDENTAL WORK REQUIRED TO COMPLETE THE PROJECT TO THE SATISFACTION OF THE RESIDENT ENGINEER IS TO BE INCLUDED IN THE COSTS OF PERFORMING THESE ITEMS. THE CONTRACTOR SHALL FURNISH ALL LABOR. MATERIAL EQUIPMENT, AND TRANSPORTATION NECESSARY TO CONSTRUCT ALL ELEMENTS OF THE PROJECT AS DESCRIBED IN THE CONSTRUCTION PLANS

2. THE RULES, REGULATIONS, AND SPECIFICATIONS ENUMERATED HEREIN SHALL BE CONSIDERED AS MINIMUM REQUIREMENTS. THEY SHALL NOT PROHIBIT THE CONTRACTOR FROM FURNISHING AND INSTALLING HIGHER GRADES OF MATERIAL THAN ARE SPECIFIED HEREIN, IF APPROVED BY THE

3. ACCESS TO THE SITE SHALL BE RESTRICTED EXCLUSIVELY TO THE DESIGNATED CONSTRUCTION ENTRANCE, STAGING AREA, AND HAUL ROUTE. NO EQUIPMENT OR PERSONNEL SHALL BE PERMITTED OUTSIDE

4. IT SHALL BE THE RESPONSIBILITY OF THE CONTRACTOR TO PROTECT AND KEEP CLEAN OF DEBRIS ALL EXISTING AIRFIELD AND ROADWAY PAVEMENTS AT ALL TIMES. ANY DAMAGE TO EXISTING ELECTRICAL, DRAINAGE, AND PAVEMENT STRUCTURES SHALL BE IMMEDIATELY REPAIRED AT NO

5. CONTRACTOR IS REQUIRED TO PROVIDE THEIR OWN RESTROOM

THE LOCATION OF THE ENGINEER'S FIELD OFFICE WILL BE DETERMINED AT

THE OWNER SHALL HAVE THE RIGHT OF FIRST REFUSAL FOR ALL SALVAGEABLE MATERIAL REMOVED ON THE PROJECT.

THE CONTRACTOR SHALL BE RESPONSIBLE FOR OBTAINING PERMITS FOR HAULING ON PUBLIC ROADS, AS APPLICABLE. THE CONTRACTOR SHALL BE RESPONSIBLE FOR CORRECTING ANY DAMAGES TO ANY PAVEMENTS (PUBLIC OR PRIVATE) CAUSED BY HIS/HER CONSTRUCTION EQUIPMENT OR

9. THE CONTRACTOR SHALL PROVIDE ONE SET OF PRELIMINARY REDLINED RECORD DRAWINGS TO THE RESIDENT ENGINEER AT THE COMPLETION OF THE PROJECT FOR INCORPORATION INTO THE OFFICIAL RECORD

10. APPROXIMATE LOCATIONS OF UNDERGROUND UTILITIES ARE SHOWN THROUGHOUT THESE PLANS. THE CONTRACTOR SHALL DETERMINE EXACT LOCATIONS AND PROTECT THESE UTILITIES DURING CONSTRUCTION. ANY UTILITIES DAMAGED DURING CONSTRUCTION SHALL BE REPAIRED AT THE CONTRACTOR'S EXPENSE. CONTRACTOR SHALL COORDINATE WITH THE PROPER AUTHORITIES FOR THE PURPOSE OF LOCATING AND PROTECTING

11. NPDES PERMIT - THIS PROJECT DOES NOT REQUIRE AN NPDES PERMIT.

12. <u>MATERIAL CERTIFICATIONS</u> - MATERIALS <u>CANNOT</u> BE INSTALLED UNTIL <u>ALL</u> THE MATERIAL CERTIFICATIONS FOR THAT ITEM HAVE BEEN RECEIVED, REVIEWED AND ACCEPTED BY THE RESIDENT ENGINEER. MATERIALS INSTALLED WITHOUT APPROVAL ARE SUBJECT TO REMOVAL AND REPLACEMENT AT THE CONTRACTOR'S EXPENSE.

13. <u>CERTIFIED PAYROLLS</u> - THE RESIDENT ENGINEER <u>CANNOT</u> FORWARD A CONSTRUCTION REPORT FOR PAYMENT TO THE IDOT-DIVISION OF AERONAUTICS FOR PROCESSING UNTIL ALL CERTIFIED PAYROLLS FOR

> COLES MATTOON LAFAYETTE 14,15,22,23 COLES COUNTY MEMORIAL AIRPORT 432 AIRPORT ROAD MATTTON, ILLINOIS 61938



Offices Nationwide www.hanson-inc.com

Hanson Professional Services Inc. 1525 S. 6th Street Sprinafield, IL 62568 phone: 217-788-2450 fax: 217-788-2503

Illinois Licensed Professional Service Corporation #184-001084



MAINTAIN RUNWAY 11-29: APPLY ASPHALT PRESERVATION TREATMENT AND REMARK

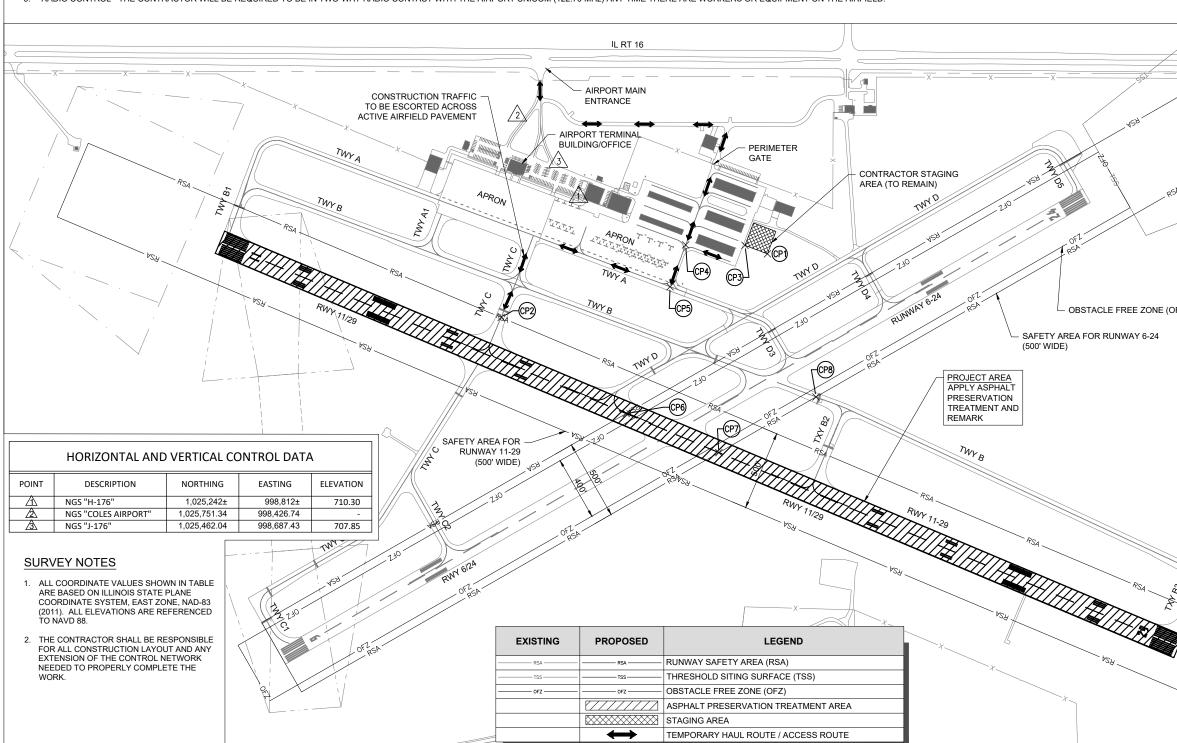
IDA PROJECT NO. MTO-4887 SBG PROJECT NO. 3-17-SBGP-171 CONTRACT NO. CO069

1				
NO.	DATE	DESCRIPTION		
NO.	DATE	LAY	DWN	REV
ISSUE: MARCH 4, 2022				
ISSUE:				
	CT NO: 2	21A009		
PROJEC				
PROJEC CAD FIL	CT NO: 2	OQ.DWG	91D	
PROJEC CAD FIL LAYOUT	CT NO: 2 .E: G-002-S	ioq.dwg H 1/2	91D 5/2022	
PROJEC CAD FIL LAYOUT DRAWN	CT NO: 2 .E: G-002-S F BY: LD	oq.dwg H 1/2 E 1/25	91D 5/2022 5/2022	
PROJEC CAD FIL LAYOUT DRAWN REVIEW	CT NO: 2 E: G-002-S F BY: LD BY: HLE	oq.dwg H 1/29 E 1/25 .DH 2/4	91D 5/2022 5/2022 4/2022	

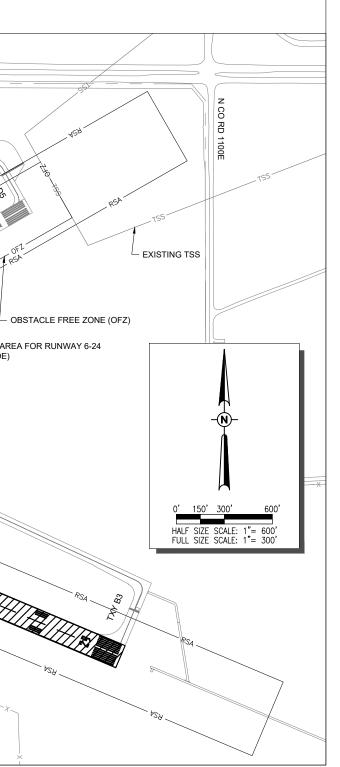
SUMMARY OF QUANTITIES AND INDEX TO SHEETS

#### CONSTRUCTION SAFETY PLAN

- 1. SCOPE OF WORK THE PROPOSED WORK CONSISTS OF APPLYING AN ASPHALT SURFACE TREATMENT TO EXISTING ASPHALT PAVEMENT RUNWAY 11-29. WORK WILL ALSO INCLUDE PAVEMENT MARKING, MARKING REMOVAL AS NEEDED, AND CRACK SEALING.
- 2. <u>GENERAL</u> THE COLES COUNTY MEMORIAL AIRPORT IS A FAA PART 139, NON-TOWER CONTROLLED, GENERAL AVIATION AIRPORT COMPRISED OF TWO PAVED RUNWAYS AND ONE SOD SHORT TAKEOFF AND LANDING (STOL) RUNWAY. THE PROPOSED CONSTRUCTION WILL NECESSITATE THE CLOSING OF RUNWAY 11-29 FOR THE DURATION OF THE WORK, AND THE PERIODIC CLOSURE OF RUNWAY 6-24.
- 3. <u>PROEJCT SCHEDULE</u> THE CONTRACTOR MUST HAVE THE PROJECT SITE RESTORED TO AN ACCEPTABLE CONDITION TO REOPEN ALL PAVEMENTS TO AIRFIELD TRAFFIC THE WEEK BEFORE, DURING, AND FOLLOWING THE AIRPORT'S BIENNIAL AIRSHOW ON AUGUST 20, 2022.
- 3. AT NO TIME MAY RUNWAY 11/29 AND 6/24 BE CLOSED CONCURRENTLY, EXCEPT DURING PHASE 2 WHILE WORKING WITHIN THE RUNWAY INTERSECTION.
- 4. <u>AIRFIELD SAFETY ASSURANCE</u> AIRFIELD SAFETY SHALL BE HELD PARAMOUNT AT ALL TIMES. ANY INDIVIDUALS RESPONSIBLE FOR INCURSIONS OR POTENTIAL INCURSIONS WITH AIR TRAFFIC DUE TO NON-COMPLIANCE WITH REQUIREMENTS SET FORTH IN THESE PLANS, SPECIFICATIONS, SPECIAL PROVISIONS, AND FAA ADVISORY CIRCULAR 150/5370-2 (CURRENT EDITION) WILL BE SUBJECT TO AN IMMEDIATE SUSPENSION OF DRIVING PRIVILEGES ON THE AIRPORT OR A COMPLETE RESTRICTION FROM ENTERING THE AIR OPERATIONS AREA ALTOGETHER. THE AIRPORT MANAGER OR RESIDENT ENGINEER/TECHNICIAN MAY STOP THE WORK AT ANY TIME THEY BELIEVE AIRFIELD SAFETY IS BEING COMPROMISED.
- 5. AIRPORT SECURITY WILL BE MAINTAINED AT ALL TIMES. ONLY CONTRACTOR EMPLOYEES SHALL BE ALLOWED WITHIN THE PROJECT LIMITS. GATES SHALL BE CLOSED AT ALL TIMES UNLESS THE CONTRACTOR IS IN A CONTINUOUS HAULING OPERATIONS, DURING WHICH TIME HE WILL PROVIDE A PERSON TO MONITOR THE GATE AREA.
- 6. RADIO CONTROL THE CONTRACTOR WILL BE REQUIRED TO BE IN TWO-WAY RADIO CONTACT WITH THE AIRPORT UNICOM (122.70 MHz) ANY TIME THERE ARE WORKERS OR EQUIPMENT ON THE AIRFIELD.



CONTROL POINTS					
POINT #	DESCRIPTION	LATITUDE	LONGITUDE	GROUND (MSL)	HEIGHT (AGL)
1	CONST. EQUIP.	039° 28' 51.81"	-088° 16' 39.24"	703.00	25'
2	BARRICADE	039° 28' 47.89"	-088° 17' 00.47"	712.00	2'
3	CONST. EQUIP.	039° 28' 52.33"	-088° 16' 41.03"	705.00	25'
4	HAUL ROUTE	039° 28' 52.36"	-088° 16' 45.76"	706.00	25'
5	HAUL ROUTE	039° 28' 49.78"	-088° 16' 47.01"	709.00	25'
6	BARRICADE	039° 28' 41.95"	-088° 16' 50.51"	716.00	2'
7	BARRICADE	039° 28' 39.53"	-088° 16' 43.12"	717.00	2'
8	BARRICADE	039° 28' 42.97"	-088° 16' 35.38"	713.00	2'





Offices Nationwide www.hanson-inc.com

Hanson Professional Services Inc. 1525 S. 6th Street Springfield, IL 62568 phone: 217-788-2450 fax: 217-788-2503

Illinois Licensed Professional Service Corporation #184-001084

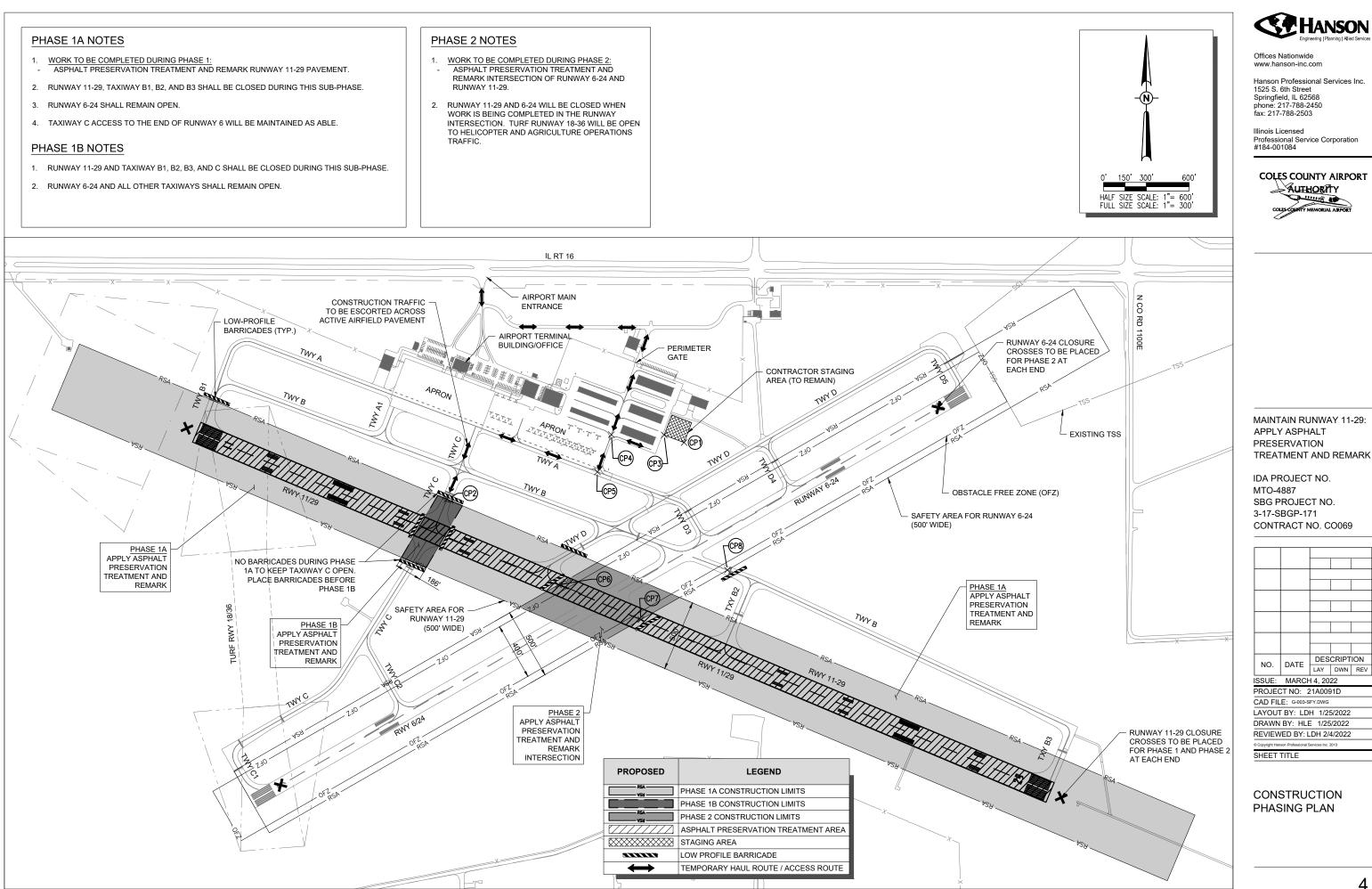


MAINTAIN RUNWAY 11-29: APPLY ASPHALT PRESERVATION TREATMENT AND REMARK

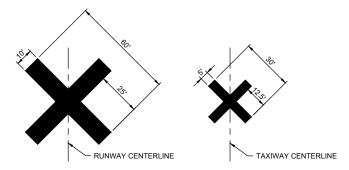
IDA PROJECT NO. MTO-4887 SBG PROJECT NO. 3-17-SBGP-171 CONTRACT NO. CO069

NO.	DATE	DESCRIPTION		
NO.	DATE	LAY	DWN	REV
ISSUE:	MARCH	4, 20	22	
PROJEC	CT NO: 2	21A009	91D	
CAD FIL	E: G-003-S	FY.DWG		
LAYOUT	BY: LD	H 1/2	5/2022	
DRAWN	BY: HLE	E 1/25	/2022	
REVIEW	/ED BY: L	DH 2/4	4/2022	
Copyright Har	son Professional S	Services Inc. 2	2013	
SHEET	TITLE			

# SCOPE OF WORK PLAN

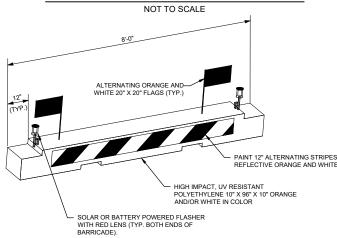






- 1. TEMPORARY "CLOSED RUNWAY" AND "CLOSED TAXIWAY" MARKINGS SHALL BE 'AVIATION YELLOW'
- 2. TEMPORARY "CLOSED RUNWAY" AND "CLOSED TAXIWAY" MARKINGS SHALL BE CONSTRUCTED OF PLYWOOD, DOUBLE-LAYERED SNOW FENCE OR APPROVED FABRIC AND SHALL BE SECURED TO PAVEMENT BY SANDBAGS OR OTHER APPROVED METHOD
- TEMPORARY "CLOSED RUNWAY" MARKINGS SHALL BE PLACED OVER THE RUNWAY DESIGNATION NUMBERS UNLESS OTHERWISE DIRECTED BY THE RESIDENT ENGINEER/TECHNICIAN.
- COST FOR PROVIDING, PLACING, MAINTAINING, RELOCATING AND REMOVING "CLOSED RUNWAY" AND "CLOSED TAXIWAY" MARKINGS SHALL BE INCLUDED AS AN INCIDENTAL COST TO THE CONTRACT, UNLESS OTHERWISE NOTED.

## **TEMPORARY CLOSURE CROSS DETAIL**



#### LOW PROFILE AIRCRAFT BARRICADE DETAIL

#### **BARRICADE NOTES**

- ALL CONSTRUCTION SIGNS AND TRAFFIC CONTROL DEVICES SHALL CONFORM TO THE MANUAL ON UNIFORM TRAFFIC CONTROL DEVICES INCLUDING THE ILLINOIS SUPPLEMENT (LATEST EDITION) AND THE FAA ADVISORY CIRCULARS (LATEST EDITION) UNLESS NOTED OTHERWISE. THE FAA OR MORE STRINGENT SPECIFICATIONS SHALL GOVERN
- 2 BARRICADES SHALL BE INTERLOCKED END TO END OVER THE LENGTH OF THE PAVEMENT WHERE PROTECTING OPEN RUNWAYS, AND SPACED END TO END A MAXIMUM OF 4 FEET IN OTHER ALL OTHER AREAS. BARRICADES ARE TO BE SET BACK FROM THE ACTIVE RUNWAY OR TAXIWAY CENTERLINE THE DISTANCE AS SHOWN ON THE PLANS.
- CONSTRUCTION RED WARNING LIGHT. THESE ARE PORTABLE LENS DIRECTED 3 ENCLOSED LIGHTS THE COLOR OF THE LIGHT EMITTED SHALL BE RED. THEY MAY BE USED IN EITHER A STEADY BURN (TYPE C) OR LOW INTENSITY FLASHING MODE (TYPE A) UNLESS NOTED OTHERWISE
- THE LIGHTING SHALL BE MAINTAINED IN OPERATION DURING THE HOURS OF DARKNESS BETWEEN 1/2 HOUR AFTER SUNSET AND 1/2 HOUR BEFORE SUNRISE AND WHEN CONDITIONS EXIST WHICH TEND TO OBSCURE VISION
- BARRICADES SHALL BE SECURED TO THE GROUND BY APPROVED METHODS TO PREVENT MOVEMENT BY PROP WASH, JET BLAST OR OTHER WIND CURRENTS.
- THE ONLY COLOR COMBINATION ON BARRICADES IS ORANGE AND WHITE. THE ORANGE STRIPES SHALL BE ENCAPSULATED LENS REFLECTIVE SHEETING. THE WHITE STRIPES SHALL BE EITHER ENCAPSULATED OR ENCLOSED LENS REFLECTIVE SHEETING AND MUST BE IN ACCEPTABLE CONDITION.
- 7. COST FOR PROVIDING, PLACING, MAINTAINING, RELOCATING AND REMOVING BARRICADES SHALL BE INCLUDED AS AN INCIDENTAL COST TO THE CONTRACT, UNLESS OTHERWISE NOTED.

# SAFETY NOTES

- ALL PROVISIONS OF THE LATEST EDITION OF FAA ADVISORY CIRCULAR AC 150/5370-2 (CURRENT EDITION), "OPERATIONAL SAFETY ON AIRPORTS DURING CONSTRUCTION", APPLY TO THIS CONTRACT, EXCEPT AS MODIFIED BY THIS SAFETY PLAN, OR AS MODIFIED BY THE OWNER THROUGH THE RESIDENT ENGINEER/TECHNICIAN AT THE PRECONSTRUCTION CONFERENCE, OR DURING THE COURSE OF THE CONTRACT.
- THE CONTRACTORS SHALL MINIMIZE DISRUPTION OF STANDARD OPERATING 2 PROCEDURES FOR AFRONAUTICAL ACTIVITY BY REMAINING WITHIN THE PRESCRIBED. STAGING, CONSTRUCTION, AND PHASING AREAS PRESENTED ON THE CONSTRUCTION SAFETY AND PHASING PLAN SHEETS.
- 3. NO UNAUTHORIZED PERSONNEL SHALL ENTER ANY AREA OF THE AIRPORT THAT COULD POTENTIALLY BE HAZARDOUS. THE AIRPORT MANAGER RESERVES THE RIGHT TO SUSPEND OPERATIONS IN ORDER TO MAINTAIN SAFETY AT THE AIRPORT.
- 4. PRIOR TO ACCESSING THE AIRFIELD, ANY DESIGNATED CONTRACTOR OR SUBCONTRACTOR EMPLOYEES WHO WILL BE OPERATING OR ESCORTING A VEHICLE ON AN ACTIVE AREA OF THE AIRFIELD MUST ATTEND A 1 HOUR AIRFIELD SAFETY TRAINING AND ORIENTATION PROVIDED BY THE AIRPORT. PRIOR TO THE TRAINING, THE EMPLOYEES MUST BE FAMILIAR WITH THE "FAA GUIDE TO GROUND VEHICLE OPERATIONS", AND KEEP A HARD COPY IN THE VEHICLE FOR REFERENCE. THE GUIDE CAN BE FOUND AT
- https://www.faa.gov/airports/runway\_safety/media/Ground\_Vehicle\_Guide\_Proof\_Final.pdf
- NO CONSTRUCTION VEHICLES SHALL BE DRIVEN ACROSS ANY ACTIVE AIRFIELD PAVEMENT AREA WITHOUT AN APPROPRIATE ESCORT. CONSTRUCTION EQUIPMENT OR CONSTRUCTION ACTIVITY WILL NOT BE PERMITTED WITHIN 250' OF ANY ACTIVE RUNWAY CENTERLINE OR WITHIN 93' OF ANY OTHER ACTIVE AIRPORT TAXIWAY OR APRON
- CONTRACTOR FOUIPMENT, VEHICLES, AND PROJECT MATERIALS SHALL BE STORED AT 6 THE STAGING AREA SHOWN ON THE PLAN VIEW, EXCEPT AS OTHERWISE PROVIDED FOR AT THE PRECONSTRUCTION CONFERENCE.
- ALL CONSTRUCTION EQUIPMENT OPERATING IN THE PRESCRIBED CONSTRUCTION AREA 7. IS REQUIRED TO DISPLAY A CHECKERBOARD FLAG PROPERLY LOCATED OR A ROTATING BEACON (STROBE) AS SPECIFIED IN AC 150/5210-5, "PAINTING, MARKING, AND LIGHTING OF VEHICLES USED ON AN AIRPORT" LATEST EDITION.
- NO CONSTRUCTION MATERIAL STOCKPILES SHALL BE LOCATED WITHIN 500' OF ANY 8. ACTIVE RUNWAY, WITHIN 93' OF ANY OTHER ACTIVE AIRPORT OPERATIONS AREA, OR PENETRATE A PART 77 IMAGINARY SURFACE (PROVIDED BY THE RESIDENT ENGINEER/TECHNICIAN) EXTENDING OUT AND UPWARDS FROM ALL SIDES OF AN ACTIVE
- CLOSED AIRFIELD PHASING AREAS, OPEN TRENCHES, AND STOCKPILED MATERIALS AT 9. THE CONSTRUCTION SITE SHALL BE PROMINENTLY MARKED WITH LIGHTED BARRICADES WITH STEADY BURNING OR FLASHING RED LIGHTS AS SPECIFIED IN 150/5370-2, "OPERATIONAL SAFETY ON AIRPORT DURING CONSTRUCTION", LATEST EDITION LIGHTED BARRICADES MUST BE NO TALLER THAN 18" (EXCLUSIVE OF SUPPLEMENTARY LIGHTS AND FLAGS) ON THE TAXIWAYS AND COMPLY WITH ADVISORY CIRCULAR 150/5370-2, LATEST EDITION. CONTRACTOR SHALL NIGHT CHECK BARRICADES DAILY FOR PROPER OPERATION.
- 10. OPEN TRENCHES, EXCAVATIONS, AND STOCKPILED MATERIALS AT THE CONSTRUCTION SITE SHOULD BE PROMINENTLY MARKED WITH ORANGE FLAGS AND LIGHTED WITH FLASHING RED LIGHTS DURING HOURS OF RESTRICTED VISIBILITY AND/OR DARKNESS.
- 11. NO CONSTRUCTION EQUIPMENT GREATER THAN 25' TALL WILL BE PERMITTED ON THE AIRPORT WITHOUT THE APPROVAL OF THE AIRPORT MANAGER AND ADDITIONAL AIRSPACE APPROVAL BY THE FAA. AIRSPACE APPROVALS REQUIRE CONSIDERABLE LEAD TIME AND SHOULD BE REQUESTED WELL IN ADVANCE
- 12. NO OPEN FLAME WELDING OR TORCH CUTTING OPERATION IS PERMITTED UNLESS ADEQUATE FIRE AND SAFETY PRECAUTIONS ARE PROVIDED AND HAVE BEEN APPROVED BY THE AIRPORT MANAGER NO FLARE POTS ARE ALLOWED ON THE PROJECT
- 13. SOIL DEBRIS, AND LOOSE MATERIAL DROPPED OR TRUCKED ONTO AIRPORT ROADS. TAXIWAYS, AND SOD SURFACES, OR WHICH CAN BE BLOWN ONTO SUCH SURFACES, SHALL BE IMMEDIATELY SWEPT, PICKED UP AND REMOVED, OR PLACED INTO CLOSED CONTAINERS. ANY DAMAGE TO AIRPORT PROPERTY SHALL BE REPAIRED IMMEDIATELY AT NO COST TO THE OWNER.

- IN WORK METHODS HAS BEEN PROVIDED.
- LIGHTING AND NAVIGATIONAL ELECTRICAL SYSTEMS DURING CONSTRUCTION. A REPAIR SHALL BE SUBMITTED TO THE AIRPORT MANAGER AND RESIDENT ENGINEER/TECHNICIAN. HAUL ROUTES CROSSING PAVEMENT, DRAINAGE DAMAGE
- YIELD TO VEHICLES AND REMAIN CLEAR AT ALL TIMES
- 17. CONTRACTOR SHALL PLACE, SECURE, AND MAINTAIN LIGHTED BARRICADES AND THE PLANS AND DESIGNATED BY THE RESIDENT ENGINEER/TECHNICIAN
- RED LIGHTS DURING PERIODS OF LOW VISIBILITY AS REQUIRED.
- WHETHER CAUSED BY NEGLIGENCE, OVERSIGHT, OR PROJECT SCOPE CHANGE.
- DIRECTION OF THE RESIDENT ENGINEER/TECHNICIAN AT NO ADDITIONAL COST.
- 21. CONTRACTOR SHALL NOT REMOVE THE BARRICADES WITHOUT THE APPROVAL BY THE RESIDENT ENGINEER/TECHNICIAN.
- BY THE PLANS, CITY OR COUNTY REGULATIONS OR CONTRACTOR ACTIVITIES. CONTRACTOR SHALL OBTAIN ANY AND ALL REQUIRED LOCAL PERMITS UNLESS SPECIFIED OTHERWISE
- RESIDENT ENGINEER/TECHNICIAN AS NECESSARY TO CONTROL DUST.
- OR AVOID CREATING ATTRACTANTS TO WILDLIFE. MEASURES MAY INCLUDE CONTINUOUSLY REMOVING ANY WASTE OR LOOSE MATERIALS, PLACEMENT OF THE SITE
- 25. UNLESS SPECIFIED OTHERWISE, COST FOR SAFETY, STAGING. AND TRAFFIC PAYMENT SHALL NOT BE MADE.
- ISSUED "NOTICE TO PROCEED".
- 27. ALL RUNWAY/TAXIWAY CLOSURES SHALL BE COORDINATED WITH AIRPORT IN DETERMINING WHEN THE RUNWAY/TAXIWAY MAY BE CLOSED.
- 28. RUNWAY/TAXIWAY CLOSURE PROCEDURES: OF 7 DAYS BEFORE THE DESIRED CLOSING TIME. • ISSUANCE OF NOTAM AND DEACTIVATION OF THE APPLICABLE AIRFIELD LIGHTING AND NAVAIDS BY THE AIRPORT MANAGEMENT AND/OR FAA. • PLACEMENT OF CROSSES AND BARRICADES. • ONLY AT THE TIME THAT ALL OF THE ABOVE ARE COMPLETED MAY ANY CONSTRUCTION OPERATIONS BEGIN WITHIN THE RUNWAY/TAXIWAY AIR OPERATIONS AREA.
  - RUNWAY/TAXIWAY RE-OPENING PROCEDURES OPERATIONS AREA.
  - OPEN TRENCHES.
  - THE AREA REMOVE BARRICADES AND CROSSES
  - NOTAM BY THE AIRPORT MANAGEMENT AND/OR FAA.

14. CONTRACTOR SHALL TAKE MEASURES TO AVOID TRACKING BITUMINOUS TACK COAT ASSOCIATED WITH PAVING PROJECTS ONTO ADJACENT PAVEMENT AREAS, ESPECIALLY GROOVED RUNWAY PAVEMENTS, UNLESS SUFFICIENT PROTECTION HAS BEEN APPLIED. HEAVY TRACKING OR DAMAGE TO ADJACENT PAVEMENTS AND GROOVED SURFACES MAY BE CAUSE FOR STOPPING THE WORK UNTIL ACCEPTABLE PROTECTION OR CHANGE

15. EACH CONTRACTOR SHALL BE RESPONSIBLE FOR LOCATING AND MAINTAINING AIRPORT CONTACT PERSON AND TELEPHONE NUMBER FOR 24 HOUR EMERGENCY IMMEDIATE MISCELLANEOUS. STRUCTURES AND/OR AIRFIELD CABLES SHALL BE PROTECTED FROM

16. ALL AIRCRAFT AND AIRPORT OPERATIONS HAVE THE RIGHT-OF-WAY. CONTRACTOR TO

CLOSURE CROSSES WHEN A RUNWAY/TAXIWAY/APRON IS CLOSED OR AS REQUIRED BY

18. CONTRACTOR SHALL MARK HAZARDOUS AREA WITH STEADY-BURNING OR FLASHING

19. THE CONTRACTOR SHALL PERIODICALLY PERFORM ONSITE INSPECTIONS THROUGHOUT THE DURATION OF THE PROJECT WITH THE IMMEDIATE REMEDY OF ANY DIFFERENCES,

20. CONTRACTOR SHALL MOVE MAINTENANCE OF TRAFFIC COMPONENTS AT THE WRITTEN

22. CONTRACTOR SHALL MAINTAIN FLASHERS, SIGNS AND/OR BARRICADES AS REQUIRED

23. THE CONTRACTOR SHALL UTILIZE WATER AND/OR CHEMICALS APPROVED BY THE

24 THE CONTRACTOR WILL BE RESPONSIBLE FOR IMPLEMENTING MEASURES TO CONTROL MATERIALS IN APPROPRIATE STORAGE CONTAINERS, PROPERLY MAINTAINING FENCES AND GATES TO PREVENT ACCESS, AND PREVENTING PONDING OF WATER THROUGHOUT

MAINTENANCE ITEMS IS TO BE CONSIDERED INCIDENTAL TO THE PROJECT. SEPARATE

26. THE CONTRACTOR SHALL HAVE THE SAFETY PLAN COMPLIANCE DOCUMENT (SPCD), AS DETAILED IN THE SPECIAL PROVISIONS, SUBMITTED AND APPROVED PRIOR TO BEING

MANAGEMENT A MINIMUM OF 7 DAYS BEFORE THE DESIRED CLOSING TIME TO ALLOW FOR THE PROPER COORDINATION. AIRPORT MANAGEMENT HAS COMPLETE AUTHORITY

• CONTACT THE AIRPORT MANAGEMENT OR ASSIGNED REPRESENTATIVE A MINIMUM

• ENSURE ALL PERSONNEL, EQUIPMENT AND MATERIALS ARE CLEAR OF THE AIR

• INSPECT THE AREA FOR LOOSE OR TRACKED DEBRIS, PAVEMENT DROP-OFFS, AND

• CONTACT AIRPORT MANAGEMENT OR REPRESENTATIVE FOR FINAL INSPECTION OF

• ACTIVATION OF THE AIRFIELD LIGHTING AND NAVAIDS AND CANCELLATION OF THE



Offices Nationwide www.hanson-inc.com

Hanson Professional Services Inc. 1525 S. 6th Street Springfield, IL 62568 hone: 217-788-2450 fax: 217-788-2503

Illinois Licensed Professional Service Corporation #184-001084


**COLES COUNTY AIRPORT** AUTHORITY

MAINTAIN RUNWAY 11-29: APPLY ASPHALT PRESERVATION TREATMENT AND REMARK

IDA PROJECT NO. MTO-4887 SBG PROJECT NO. 3-17-SBGP-171 CONTRACT NO. CO069

NO.	DATE	DESCRIPTION		
NO.	DATE	LAY	DWN	REV
ISSUE:	MARCH	14,20	22	
PROJEC	CT NO: 2	21A009	91D	
CAD FIL	E: G-003-S	FY.DWG		
LAYOUT	BY: LD	H 1/2	5/2022	
DRAWN	DRAWN BY: HLE 1/25/2022			
REVIEW	REVIEWED BY: LDH 2/4/2022			
Copyright Han	son Professional S	Services Inc. 2	2013	
SHEET	TITLE			

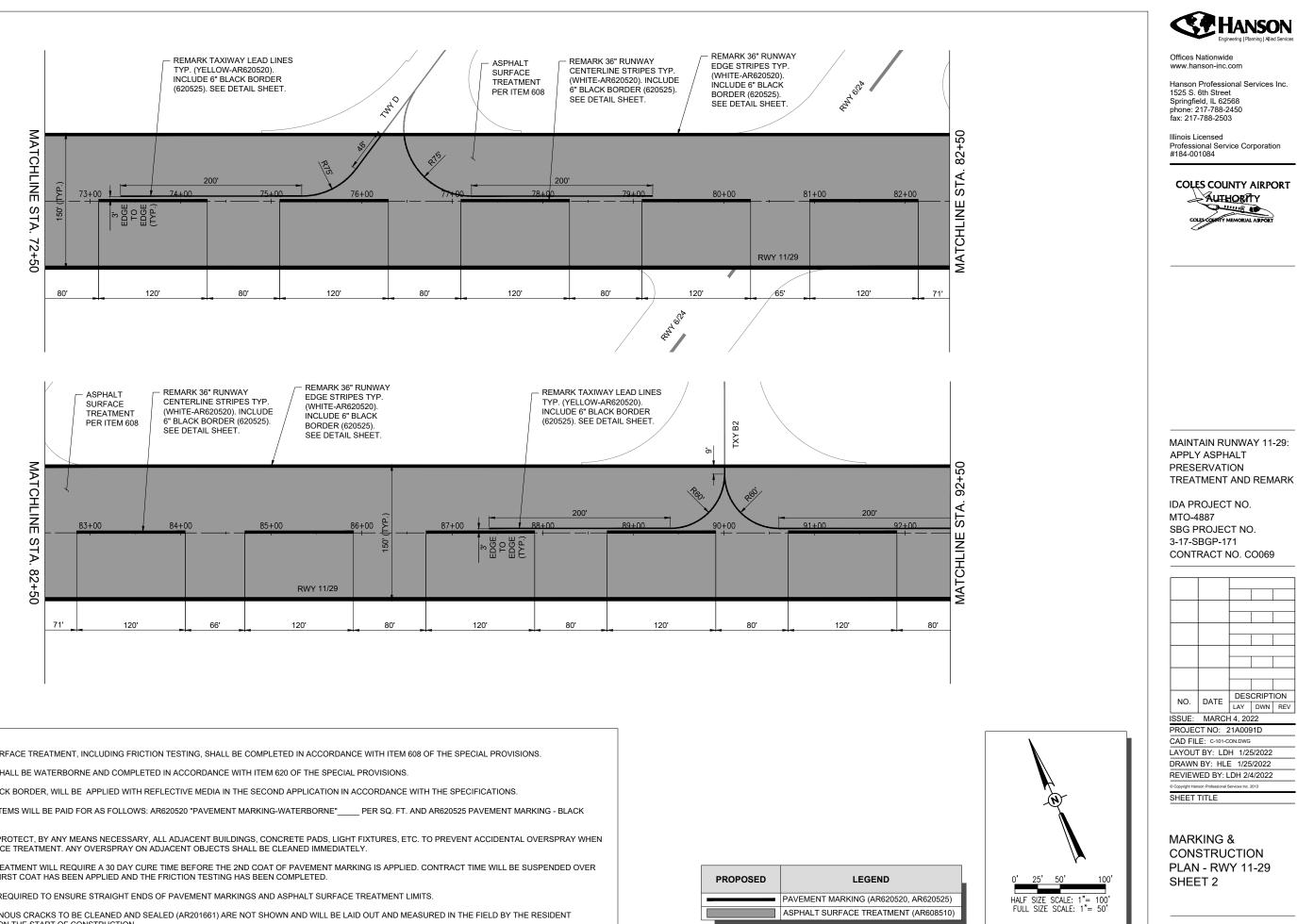
# SAFETY NOTES AND DETAILS



- 3. ALL MARKING, EXCEPT BLACK BORDER, WILL BE APPLIED WITH REFLECTIVE MEDIA IN THE SECOND APPLICATION IN ACCORDANCE WITH THE SPECIFICATIONS.

- 8.


PROPOSED	LEGEND
	PAVEMENT MARKING (AR620520, A
	ASPHALT SURFACE TREATMENT (



# CONSTRUCTION NOTES

- 1. THE EXISTING ASPHALT SURFACE TREATMENT, INCLUDING FRICTION TESTING, SHALL BE COMPLETED IN ACCORDANCE WITH ITEM 608 OF THE SPECIAL PROVISIONS.
- 2. ALL PAVEMENT MARKING SHALL BE WATERBORNE AND COMPLETED IN ACCORDANCE WITH ITEM 620 OF THE SPECIAL PROVISIONS.
- 3. ALL MARKING, EXCEPT BLACK BORDER, WILL BE APPLIED WITH REFLECTIVE MEDIA IN THE SECOND APPLICATION IN ACCORDANCE WITH THE SPECIFICATIONS.
- 4. ALL PROPOSED MARKING ITEMS WILL BE PAID FOR AS FOLLOWS: AR620520 "PAVEMENT MARKING-WATERBORNE" PER SQ. FT. AND AR620525 PAVEMENT MARKING BLACK BORDER PER SQ. FT.
- 5. THE CONTRACTOR SHALL PROTECT, BY ANY MEANS NECESSARY, ALL ADJACENT BUILDINGS, CONCRETE PADS, LIGHT FIXTURES, ETC. TO PREVENT ACCIDENTAL OVERSPRAY WHEN APPLYING ASPHALT SURFACE TREATMENT, ANY OVERSPRAY ON ADJACENT OBJECTS SHALL BE CLEANED IMMEDIATELY.
- 6. THE ASPHALT SURFACE TREATMENT WILL REQUIRE A 30 DAY CURE TIME BEFORE THE 2ND COAT OF PAVEMENT MARKING IS APPLIED. CONTRACT TIME WILL BE SUSPENDED OVER THAT PERIOD AFTER THE FIRST COAT HAS BEEN APPLIED AND THE FRICTION TESTING HAS BEEN COMPLETED.
- 7. CUT-OFF SHEETS WILL BE REQUIRED TO ENSURE STRAIGHT ENDS OF PAVEMENT MARKINGS AND ASPHALT SURFACE TREATMENT LIMITS.
- LOCATIONS OF THE BITUMINOUS CRACKS TO BE CLEANED AND SEALED (AR201661) ARE NOT SHOWN AND WILL BE LAID OUT AND MEASURED IN THE FIELD BY THE RESIDENT 8. ENGINEER/TECHNICIAN UPON THE START OF CONSTRUCTION.

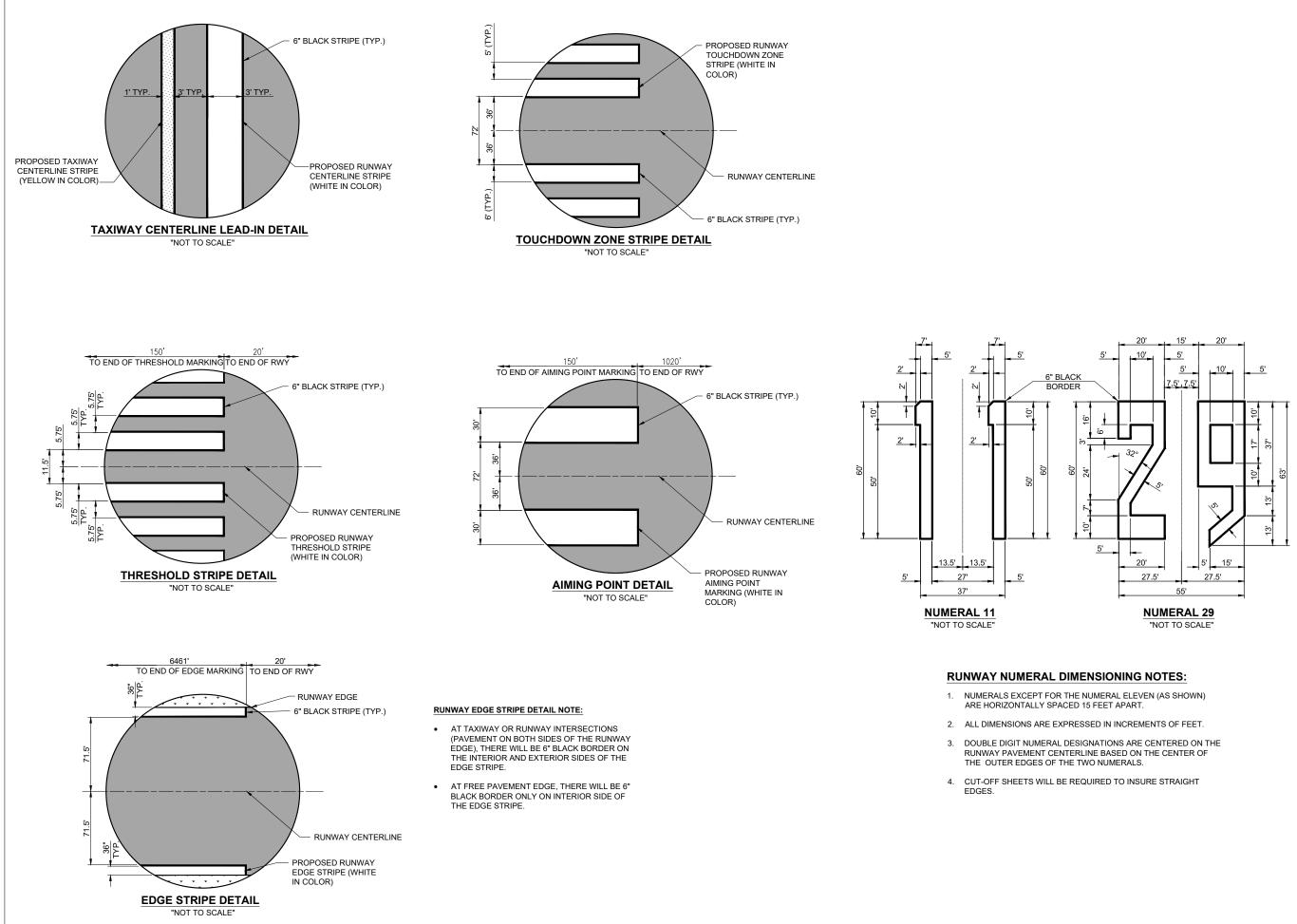
PROPOSED	LEGEND
	PAVEMENT MARKING (AR620520, A
	ASPHALT SURFACE TREATMENT (A



- 7. CUT-OFF SHEETS WILL BE REQUIRED TO ENSURE STRAIGHT ENDS OF PAVEMENT MARKINGS AND ASPHALT SURFACE TREATMENT LIMITS.
- LOCATIONS OF THE BITUMINOUS CRACKS TO BE CLEANED AND SEALED (AR201661) ARE NOT SHOWN AND WILL BE LAID OUT AND MEASURED IN THE FIELD BY THE RESIDENT 8. ENGINEER/TECHNICIAN UPON THE START OF CONSTRUCTION.

PROPOSED	LEGEND
	PAVEMENT MARKING (AR620520, AR620525)
	ASPHALT SURFACE TREATMENT (AR608510)

HALF SIZE SCALE: FULL SIZE SCALE:





Offices Nationwide www.hanson-inc.com


Hanson Professional Services Inc. 1525 S. 6th Street Springfield, IL 62568 phone: 217-788-2450 fax: 217-788-2503

Illinois Licensed Professional Service Corporation #184-001084



MAINTAIN RUNWAY 11-29: APPLY ASPHALT PRESERVATION TREATMENT AND REMARK

IDA PROJECT NO. MTO-4887 SBG PROJECT NO. 3-17-SBGP-171 CONTRACT NO. CO069



# MARKING DETAILS

9