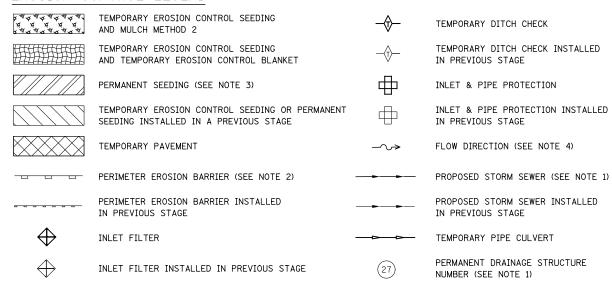
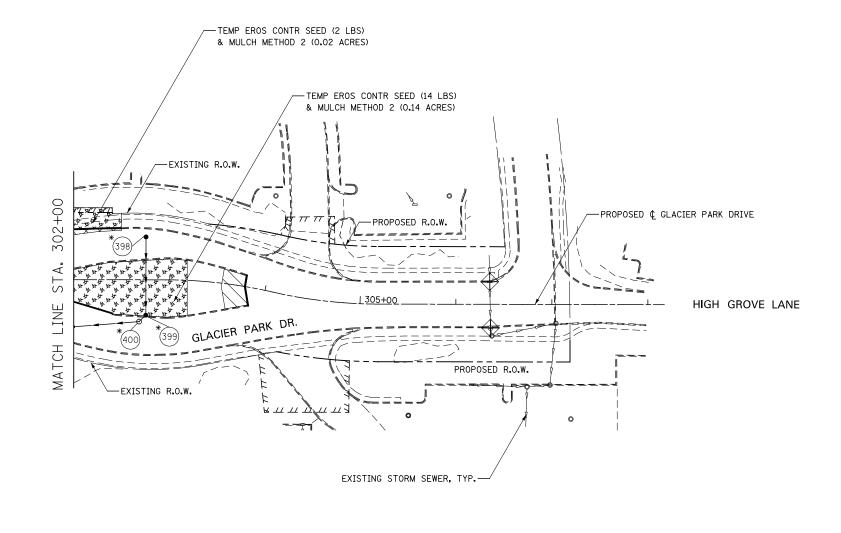
EROSION CONTROL LEGEND

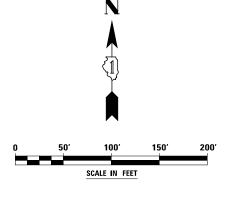


(*) - SEE NOTE 5

NOTES

- 1. SEE PROPOSED DRAINAGE PLANS FOR STORM SEWER INFORMATION.
- PERIMETER EROSION BARRIER SHALL BE ERECTED ADJACENT TO R.O.W., EASEMENT, AND CONSTRUCTION LIMITS AND AS DIRECTED BY THE ENGINEER.
- 3. SEE LANDSCAPING PLANS FOR LANDSCAPING REQUIREMENTS.
- 4. SEE STAGE 1 CROSS SECTIONS FOR GRADING INFORMATION.
- 5. PROPOSED STRUCTURE SHALL BE BURIED AND TEMPORARILY COVERED/CLOSED WITH STEEL PLATE OF THICKNESS SPECIFIED AND APPROVED BY THE ENGINEER. PAYMENT FOR THIS TEMPORARY COVER INSTALLATION AND REMOVAL SHALL BE CONSIDERED INCLUDED IN THE COST OF THE PROPOSED STRUCTURE.





	DESIGNED PJO	REVISED -	STATE OF ILLINOIS DEPARTMENT OF TRANSPORTATION	EROSION CONTROL – STAGE 1, 1A AND 1B	F.A.P. RTE.	SECTION	COUNTY	TOTAL SHEET SHEETS NO.
	DRAWN KES	REVISED -		GLACIER PARK DRIVE	338	(112 & 113) WRS-7	DUPAGE	1156 716
	CHECKED <i>JCM</i>	REVISED -		ULACIEN FANK DNIVE		CONTRA		ACT NO. 60R30
	DATE 12/14/2012	REVISED -		SCALE: AS SHOWN SHEET NO. 26 OF 70 SHEETS STA. 302+00 TO STA. 308+00		ILLINOIS FED. AID PROJECT		