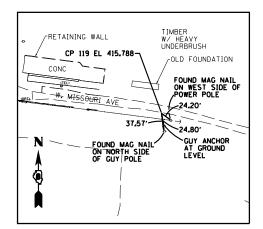


## **CONTROL POINT #100**

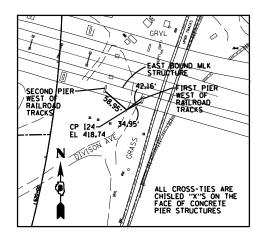
FOUND IRON ROD WITH IDOT CAP

N 14045283.692 E 2451478.950 EL 409.23



# CONTROL POINT #119 FOUND IRON PIN WITH IDOT CAP

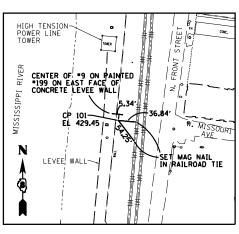
N 14041018.908 E 2448351.921 EL 415.79



### **CONTROL POINT #124**

SET 5/8" REBAR W/ CAP FLUSH WITH GROUND

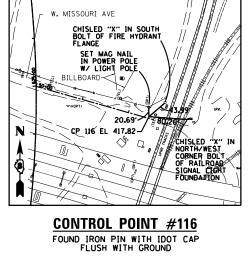
N 14040176.350 E 2450396.257 EL 418.74



## CONTROL POINT #101

FOUND IRON PIN WITH IDOT CAP

N 14041174.100 EL 429.45



N 14040412.250 E 2450497.479 EL 417.82

GRASS

30.08

TOP CENTER OF 39.98' BOLT OF LIGHTPOLE FOUNDATION (SOUTHWEST BOLT)

CP 121 EL 424.65

GRVL PARKING AREA

**CONTROL POINT #121** 

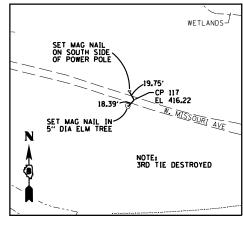
SET 5/8" REBAR W/ CAP FLUSH WITH GROUND

N 14039679.270 E 2449374.533 EL 424.65

SET MAG NAIL ON EAST SIDE OF 10" DIA TREE

RIVER PARK DRIVE

CHISLED "X" ON ON TOP OF CURB (ON EAST SIDE OF INLET)



## CONTROL POINT #117

FOUND IRON PIN WITH IDOT CAP

FOUND MAG NAIL ON SOUTH SIDE OF POWER POLE

TOP CENTER OF TOP CENTER OF LIGHTPOLE 7.53' FOUNDATION (SOUTHEAST BOLT)

RIVER PARK DRIVE

N 14040721.310 E 2449459.781 EL 416.22

19.91

GRASS

CONTROL POINT #122

SET 5/8" REBAR W/ CAP FLUSH WITH GROUND

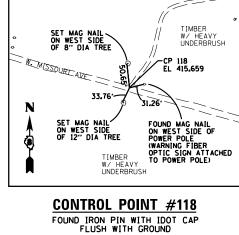
ROAD

GRASS

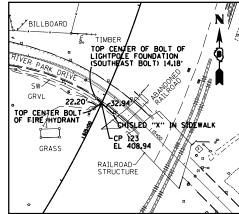
BÎLLBOÂR

CHISLED "X"

PARKING AREA



N 14040899.709 E 2448839.233 EL 415.66



## CONTROL POINT #123

SET 5/8" REBAR W/ CAP FLUSH WITH GROUND

N 14039584.170 E 2450075.058 EL 408.94

# EL 426.59 SET CHISLED "X" ON THE SOUTH HEX BOLT ON A FIRE HYDRANT LOCATED ON THE INTERSECTION OF RIVER PARK DRIVE AND ENTRANCE RAMP OF EADS

BENCHMARK #132 EL 422.17

**BENCHMARK #101** 

FOUND CUT "X" ON THE SOUTH HEX BOLT ON A HYDRANT LOCATED ON THE NORTH SIDE OF MISSOURI AVENUE, ALONG THE WEST SIDE OF THE TRIPLE AMTRAK TRACKS, JUST NORTH OF THE MLK BRIDGE, 0.6 MILES EAST OF FRONT STREET

BENCHMARK #130

SET CHISLED "X" ON THE NORTH HEX BOLT ON A FIRE HYDRANT LOCATED ON THE SOUTH SIDE OF RIVER PARK DRIVE, AT THE INTERSECTION OF RIVER PARK

BENCHMARK #131

EL 426.66

DRIVE AND DIVISION STREET

EL 419.30

SET CHISLED "X" ON THE SOUTH HEX BOLT ON A FIRE HYDRANT LOCATED ±225' SOUTH OF THE INTERSECTION OF RIVER PARK DRIVE AND NORTH B TREET, ON THE EAST SIDE OF NORTH B CTDEET

## BENCHMARK #133

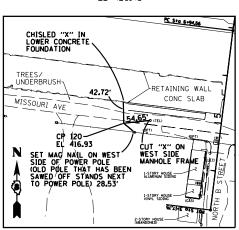
EL 418.37

SET RAILROAD SPIKE IN 2ND POWER POLE WEST OF THE INTERSECTION OF MISSOURI AVE AND NORTH B STREET ON THE SOUTH SIDE OF MISSOURI AVENUE, SET ON NORTH SIDE OF POWER POLE.

## BENCHMARK #103

EL 419.23

FOUND CUT "X" ON WEST RIM OF A MANHOLE AT THE INTERSECTION OF FRONT STREET AND SPARSELY TRAVELED WEST END OF MISSOURI

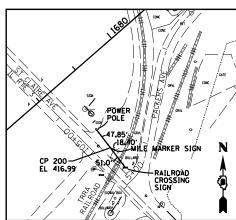


# CONTROL POINT #120

SET 5/8" REBAR W/ CAP FLUSH WITH GROUND

N 14041089.920 E 2447821.011 EL 416.93

SET MAG NAIL ON SOUTH SIDE OF POWER POLE



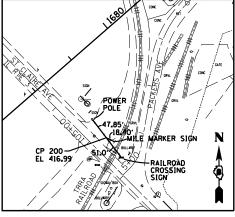
## CONTROL POINT #125

N

GUY ANCHOR AT

SET 5/8" REBAR W/ CAP FLUSH WITH GROUND

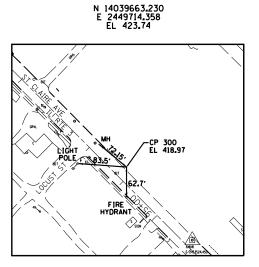
N 14040462.940 E 2450349.614 EL 416.78



### **CONTROL POINT #200**

FOUND IRON ROD WITH IDOT CAP

N 14044316.431 E 2452780.630 EL 416.99




## **CONTROL POINT #300**

FOUND IRON ROD WITH IDOT CAP

SCALE:

N 14043700.040 E 2453387.437 EL 418.97



## STATE OF ILLINOIS **DEPARTMENT OF TRANSPORTATION**

ALIGNMENTS, TIES, AND						F.A.P. RTE.	SECTION		COUNTY	TOTAL SHEETS	SHEET NO.
			TIES, AND	BENCHMARKS			520-1-2HVB,	520-1-2HVB-1	ST. CLAIR	237	23
									CONTRACT	NO. 7	6848
	SHEET NO.	OF	SHEETS	STA.	TO STA.	ILLINOIS FED. AID PROJECT					