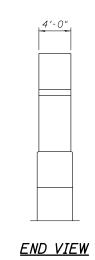


(Looking West)



Area of pier repairs shown are estimated based on inspections performed in July 2012. The Engineer shall record the actual pier repair areas in the "As Built" plans. Changes in repair areas shall not be cause for additional compensation for a change in scope of the work, however, the Contractor will be paid for the quantity furnished at the unit bid price for the work.

### <u>LEGEND</u>

Structural Repair of Concrete
(Depth equal to or less than 5 Inches)

Structural Repair of Concrete (Depth greater than 5 Inches)

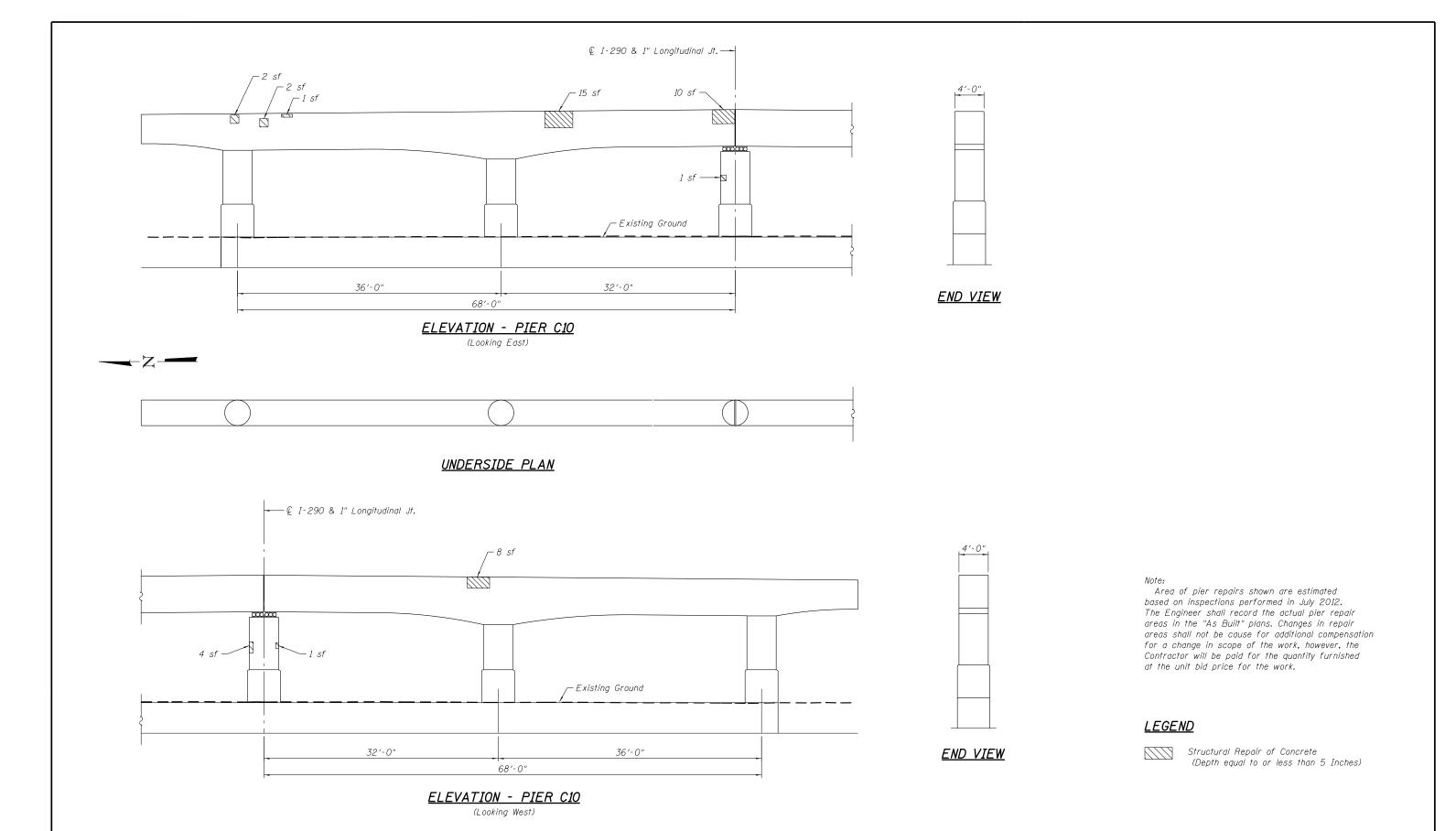
# BILL OF MATERIAL

Item	Unit	Quantity
tructural Repair of Concrete (Depth equal to or less than 5 Inches)	Sq Ft	39
tructural Repair of Concrete (Depth greater than 5 Inches)	Sq Ft	9

	U
PARSONS	
BRINCKERHOFF	Р
	Р

	user name = pateld	DESIGNED - HA	REVISED -
		CHECKED - PJL	REVISED -
FF	PLOT SCALE = N.T.S.	DRAWN - DE	REVISED -
	PLOT DATE = 3/23/2016	CHECKED - JIG	REVISED -

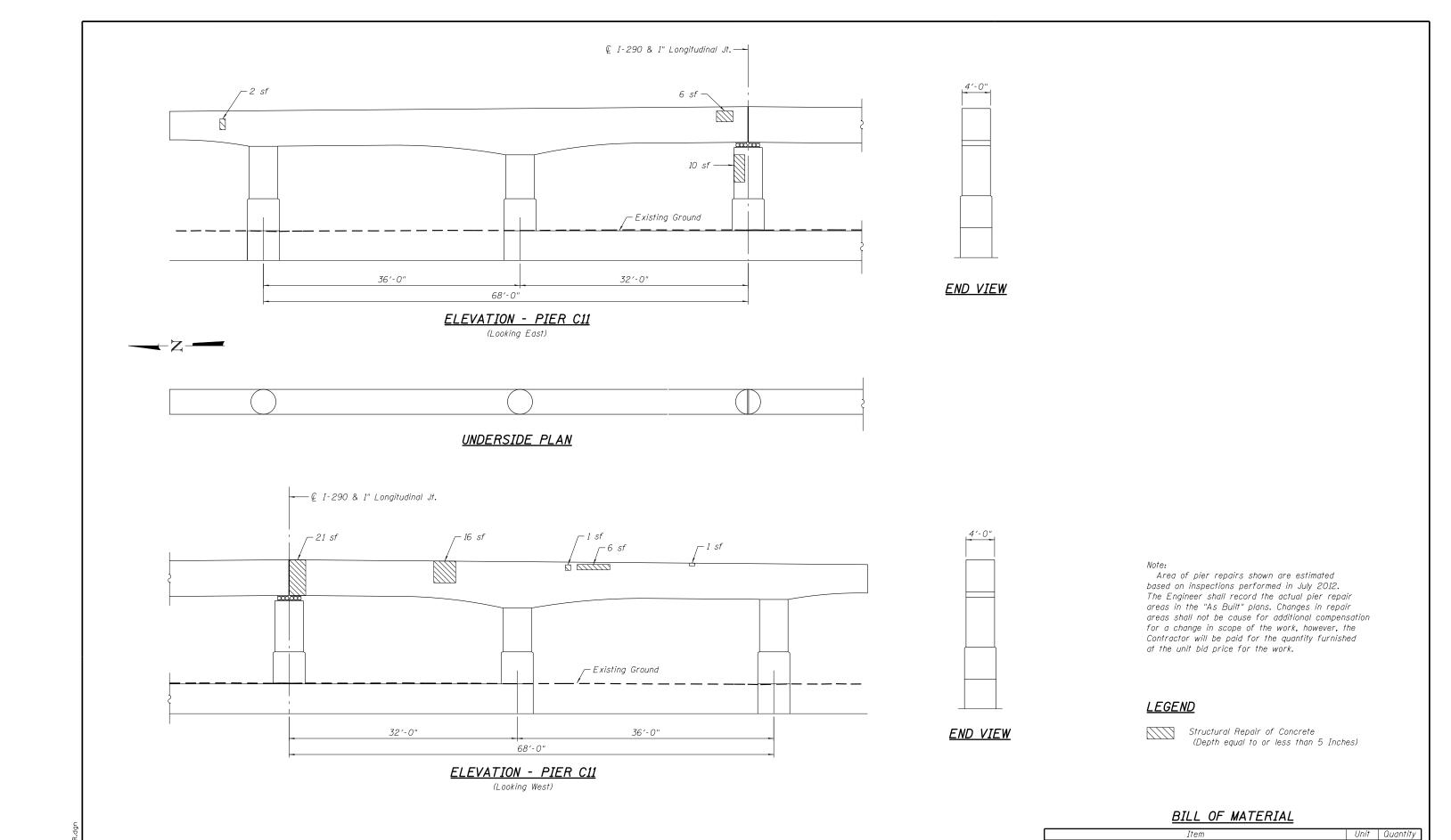
F.A.I. RTE.	SEC	TION			COUNTY	TOTAL SHEETS	SHEET NO.
/94/290	2014-004	R&B	(WB)		COOK	706	401
					CONTRACT	NO. 6	0X78
	I	LLINOIS	FED.	AID	PROJECT		



# <u>BILL OF MATERIAL</u>

Item	Unit	Quantity
Structural Repair of Concrete (Depth equal to or less than 5 Inches)	Sq Ft	44

USER NAME = pateld DESIGNED - HA REVISED SECTION COUNTY PIER C10 REPAIR **PARSONS** STATE OF ILLINOIS CHECKED - PJL REVISED 90/94/290 2014-004 R&B (WB) COOK 706 402
CONTRACT NO. 60X78 STRUCTURE NO. 016-0461 BRINCKERHOFF REVISED **DEPARTMENT OF TRANSPORTATION** PLOT DATE = 3/23/2016 CHECKED - JIG REVISED SHEET NO. S2-125 OF S2-145 SHEETS



	USE
PARSONS	
<b>BRINCKERHOFF</b>	PL0
	PI N

	user name = pateld	DESIGNED - HA	REVISED -	
		CHECKED - PJL	REVISED -	
RHOFF	PLOT SCALE = N.T.S.	DRAWN - DE	REVISED -	
	PLOT DATE = 3/23/2016	CHECKED - JIG	REVISED -	

STATE OF ILLINOIS
DEPARTMENT OF TRANSPORTATION

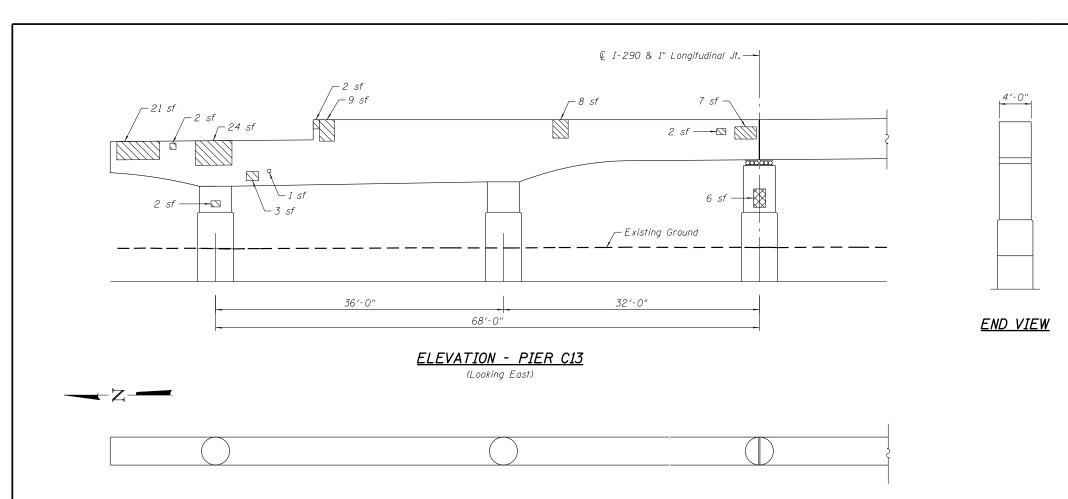
PIER C11 REPAIR
STRUCTURE NO. 016-0461

SHEET NO. S2-126 OF S2-145 SHEETS

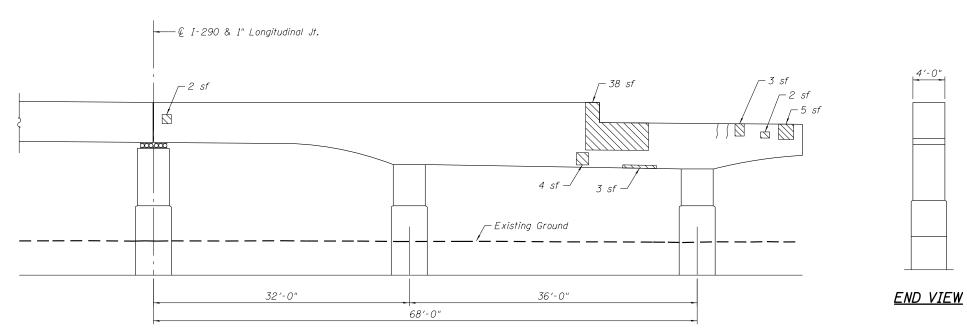
F.A.I. SECTION COUNTY TOTAL SHEETS NO.
90/94/290 2014-004 R&B (WB) COOK 706 403

CONTRACT NO. 60X78

Structural Repair of Concrete (Depth equal to or less than 5 Inches) Sq Ft 63



### UNDERSIDE PLAN



# ELEVATION - PIER C13

(Looking West)

Area of pier repairs shown are estimated based on inspections performed in July 2012. The Engineer shall record the actual pier repair areas in the "As Built" plans. Changes in repair areas shall not be cause for additional compensation for a change in scope of the work, however, the Contractor will be paid for the quantity furnished at the unit bid price for the work.

### <u>LEGEND</u>



Structural Repair of Concrete
(Depth equal to or less than 5 Inches)



Structural Repair of Concrete (Depth greater than 5 Inches)

# BILL OF MATERIAL

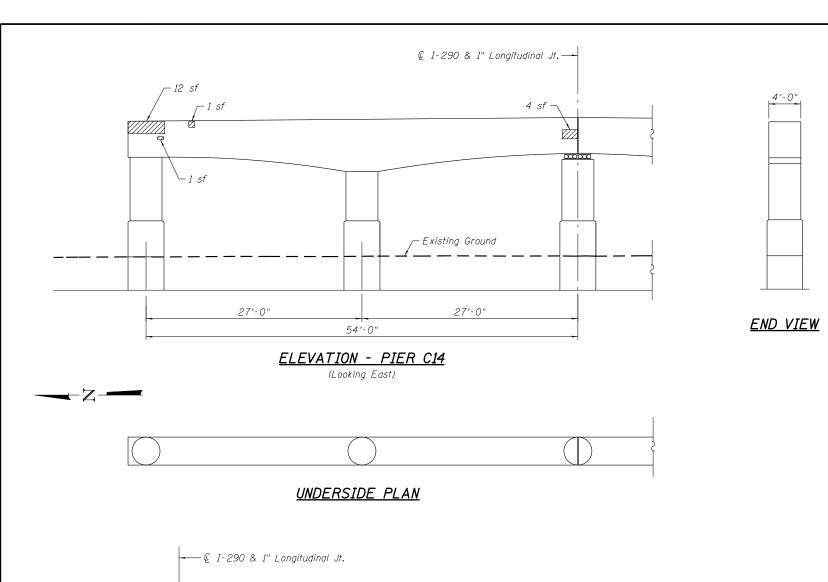
Item	Unit	Quantity
tructural Repair of Concrete (Depth equal to or less than 5 Inches)	Sq Ft	138
tructural Repair of Concrete (Depth greater than 5 Inches)	Sq Ft	6

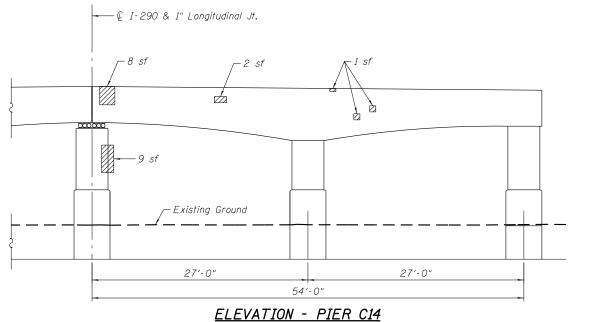
	U
<b>PARSONS</b>	
BRINCKERHOFF	Р
	Р

	USER NAME = pateld	DESIGNED - HA	REVISED -	
		CHECKED - PJL	REVISED -	
F	PLOT SCALE = N.T.S.	DRAWN - DE	REVISED -	
-	PLOT DATE = 3/23/2016	CHECKED - JIG	REVISED -	

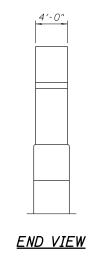
PIER C13 REPAIR				
STRUCTURE NO. 016-0461				
SHEET NO. S2-12	7 OF S2-145 SHEETS			

F.A.I. RTE.	SECTION		COUNTY	TOTAL SHEETS	SHEET NO.
90/94/290	2014-004 R&B (WE	3)	соок	706	404
			CONTRACT	NO. 6	0X78
	ILLINOIS FE	, AIE	PROJECT		





(Looking West)



Area of pier repairs shown are estimated based on inspections performed in July 2012. The Engineer shall record the actual pier repair areas in the "As Built" plans. Changes in repair areas shall not be cause for additional compensation for a change in scope of the work, however, the Contractor will be paid for the quantity furnished at the unit bid price for the work.

### <u>LEGEND</u>



Structural Repair of Concrete
(Depth equal to or less than 5 Inches)

#### BILL OF MATERIAL

Item	Unit	Quantity
Structural Repair of Concrete (Depth equal to or less than 5 Inches)	Sq Ft	40

PARSONS BRINCKERHOFF

USER NAME = pateId	DESIGNED - HA	REVISED -
	CHECKED - PJL	REVISED -
PLOT SCALE = N.T.S.	DRAWN - DE	REVISED -
PLOT DATE = 3/23/2016	CHECKED - JIG	REVISED -

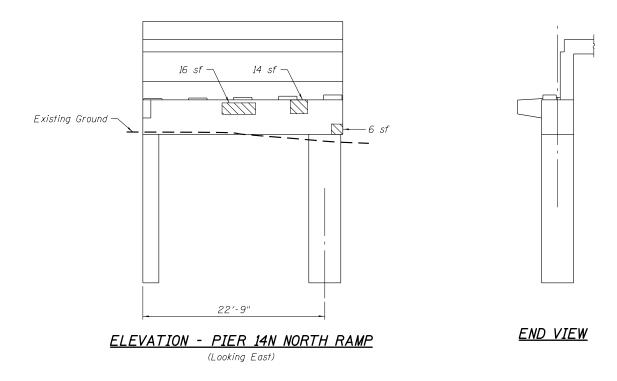
STATE OF ILLINOIS **DEPARTMENT OF TRANSPORTATION** 

PIER C14 REPAIR							
STRUCTURE NO. 016-0461							
	CHEET	NO	C2_129	ΛΕ	\$2-145	CHEETS	Т

 
 COUNTY
 TOTAL SHEETS NO.

 COOK
 706
 405

 CONTRACT
 NO.
 60X78
 SECTION 90/94/290 2014-004 R&B (WB)



Area of pier repairs shown are estimated based on inspections performed in July 2012. The Engineer shall record the actual pier repair areas in the "As Built" plans. Changes in repair areas shall not be cause for additional compensation for a change in scope of the work, however, the Contractor will be paid for the quantity furnished at the unit bid price for the work.

#### <u>LEGEND</u>



Structural Repair of Concrete (Depth equal to or less than 5 Inches)

### BILL OF MATERIAL

Item	Unit	Quantity
Structural Repair of Concrete (Depth equal to or less than 5 Inches)	Sq Ft	36

	S
<i>PARSONS</i>	
<b>BRINCKERHOFF</b>	PL
	ΡL

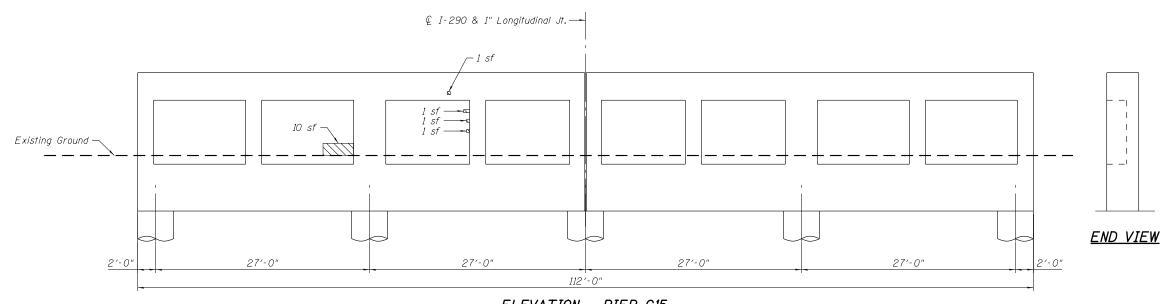
	USER NAME = DOTEIN	a DE	ESIGNED -	HA	REVISED	=
		CH	HECKED -	PJL	REVISED	-
IOFF	PLOT SCALE = N.T.S.	DF	RAWN -	DE	REVISED	-
	PLOT DATE = 3/23/	2016 CH	HECKED -	JIG	REVISED	-

	PII	ER 141	ı	REPAIR	3
STRUCTURE NO. 016-0461					
CHEET	NO	C2 120	Λ.	CO 14E	CHEETC

 
 COUNTY
 TOTAL SHEETS NO.

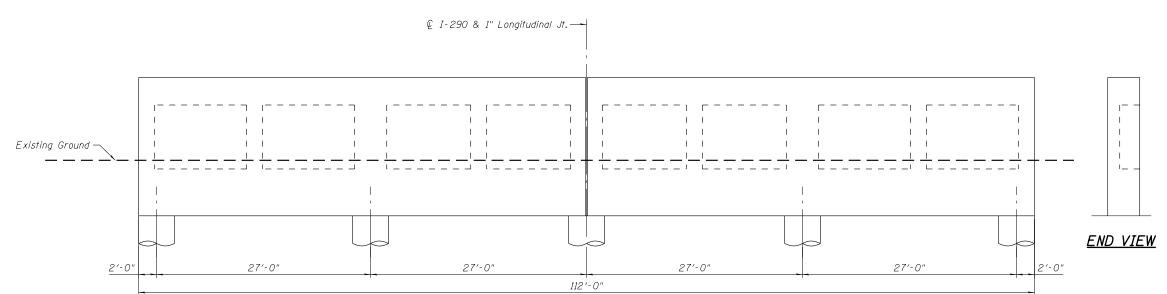
 COOK
 706
 406

 CONTRACT
 NO.
 60X78
 SECTION 90/94/290 2014-004 R&B (WB)



### ELEVATION - PIER C15

(Looking East)



# ELEVATION - PIER C15

(Looking West)

Area of pier repairs shown are estimated based on inspections performed in July 2012. The Engineer shall record the actual pier repair areas in the "As Built" plans. Changes in repair areas shall not be cause for additional compensation for a change in scope of the work, however, the Contractor will be paid for the quantity furnished at the unit bid price for the work.

### <u>LEGEND</u>

Structural Repair of Concrete (Depth equal to or less than 5 Inches)

#### BILL OF MATERIAL

Item	Unit	Quantity
Structural Repair of Concrete (Depth equal to or less than 5 Inches)	Sq Ft	14

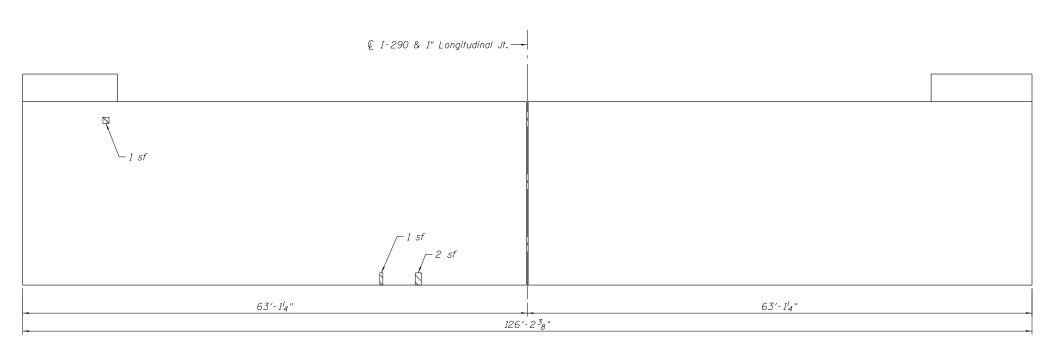
**PARSONS BRINCKERHOFF** 

user name = pateld	DESIGNED - HA	REVISED -	
	CHECKED - PJL	REVISED -	
PLOT SCALE = N.T.S.	DRAWN - DE	REVISED -	
PLOT DATE = 3/23/2016	CHECKED - JIG	REVISED -	

STATE OF ILLINOIS **DEPARTMENT OF TRANSPORTATION** 

PIER C15 REPAIR STRUCTURE NO. 016-0461 SHEET NO. S2-130 OF S2-145 SHEETS

SECTION COUNTY 90/94/290 2014-004 R&B (WB) COOK 706 407 CONTRACT NO. 60X78





# ELEVATION - PIER C16

(Looking East)

Area of pier repairs shown are estimated based on inspections performed in July 2012. The Engineer shall record the actual pier repair areas in the "As Built" plans. Changes in repair areas shall not be cause for additional compensation for a change in scope of the work, however, the Contractor will be paid for the quantity furnished at the unit bid price for the work.

### <u>LEGEND</u>



Structural Repair of Concrete (Depth equal to or less than 5 Inches)

### BILL OF MATERIAL

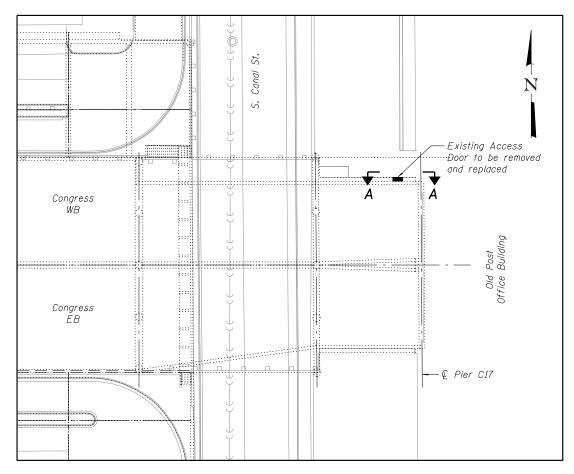
Item	Unit	Quantity
tructural Repair of Concrete (Depth equal to or less than 5 Inches)	Sq Ft	4

PARSONS BRINCKERHOFF

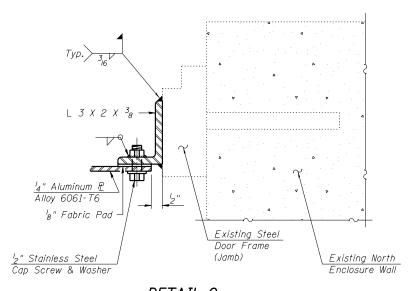
USER NAME = pateId	DESIGNED - HA	REVISED -	
	CHECKED - PJL	REVISED -	
PLOT SCALE = N.T.S.	DRAWN - DE	REVISED -	
PLOT DATE = 3/23/2016	CHECKED - JIG	REVISED -	

PIER C16 REPAIR					
STRUCTURE NO. 016-0461					
SHEET N	IO. S2-131	OF S2-145 SHEETS			

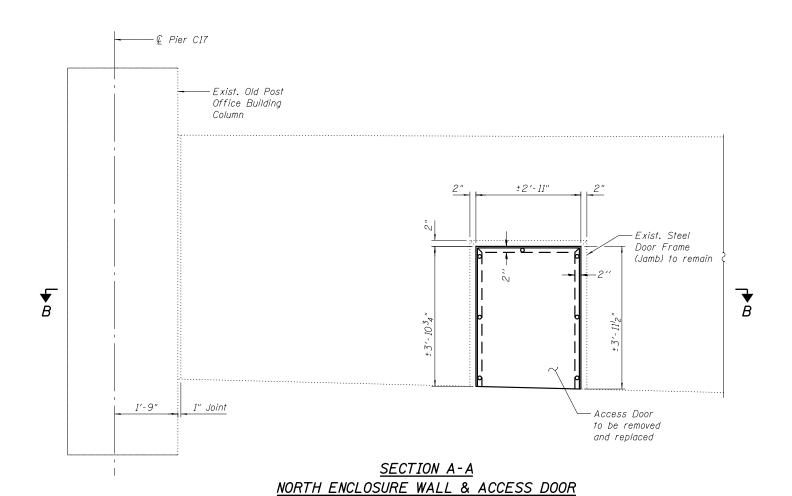
F.A.I. RTE.	SECTION		COUNTY	TOTAL SHEETS	SHEET NO.	
0/94/290	2014-004 R&B (	WB)	COOK	706	408	
CONTRACT NO. 60X78						
	TI I TNOTS I	FED AT	D PROJECT			

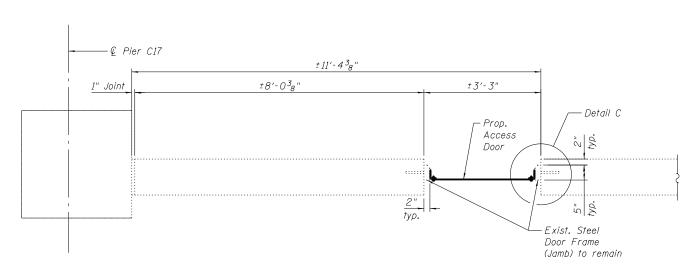






<u>DETAIL C</u>
Cost of door and frame are included with Access Door.





(Looking South)

### SECTION B-B

### BILL OF MATERIAL

Item	Unit	Total
Access Door	Each	1

ı		U
ı	<b>PARSONS</b>	
ı	<b>BRINCKERHOFF</b>	Ρ
ı		Р

	USER NAME = pateId	DESIGNED - HA	REVISED -
		CHECKED - PJL	REVISED -
F	PLOT SCALE = N.T.S.	DRAWN - DE	REVISED -
-	PLOT DATE = 3/23/2016	CHECKED - JIG	REVISED -

STATE OF ILLINOIS DEPARTMENT OF TRANSPORTATION

DOOR REPAIR - NORTH ENCLOSURE WALL
STRUCTURE NO. 016-0461

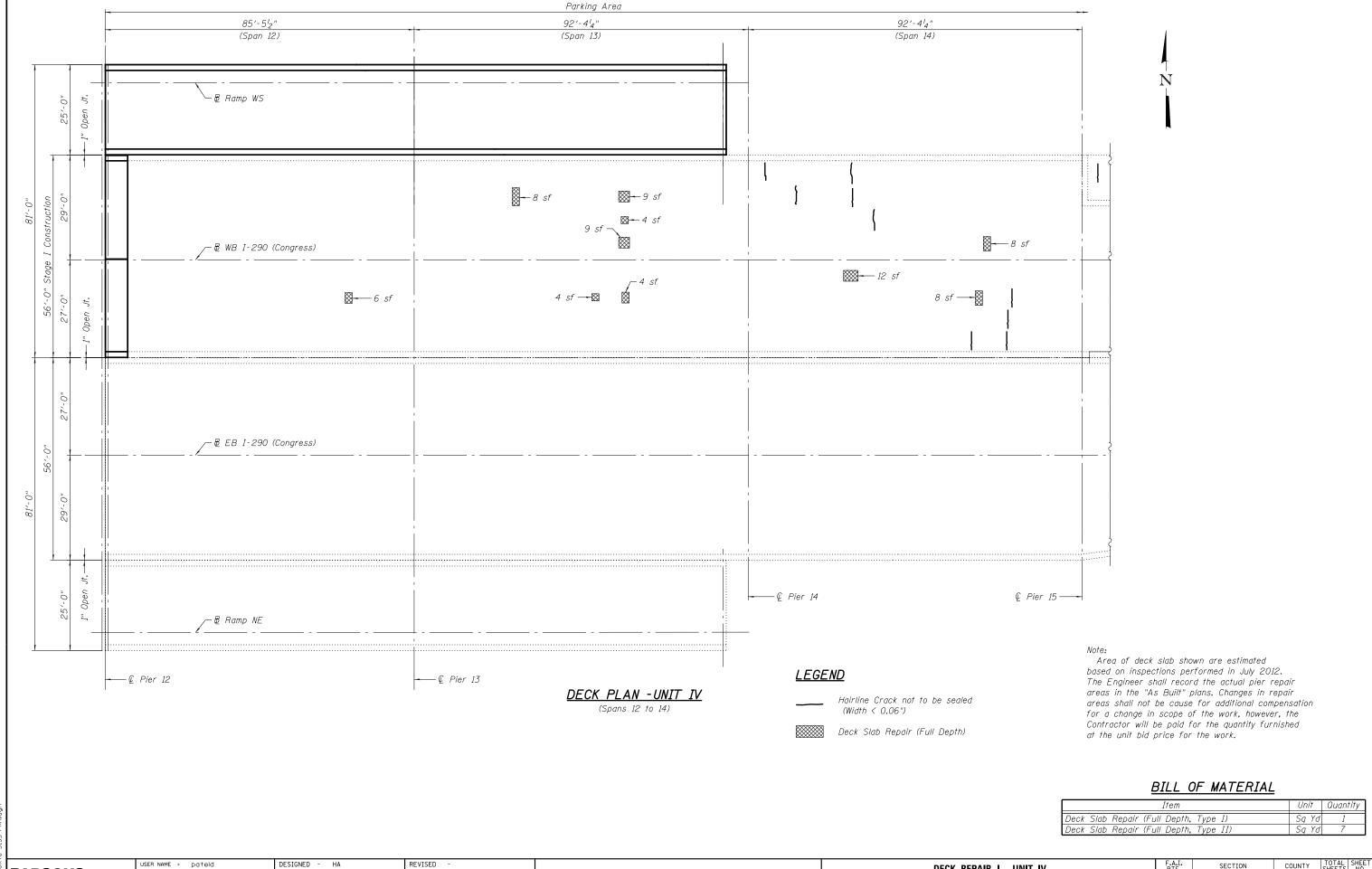
SHEET NO. S2-132 OF S2-145 SHEETS

F.A.I. SECTION COUNTY TOTAL SHEETS NO. 90/94/290 2014-004 R&B (WB) COOK 706 409

CONTRACT NO. 60X78

0160461-60X /8-5132-DRI

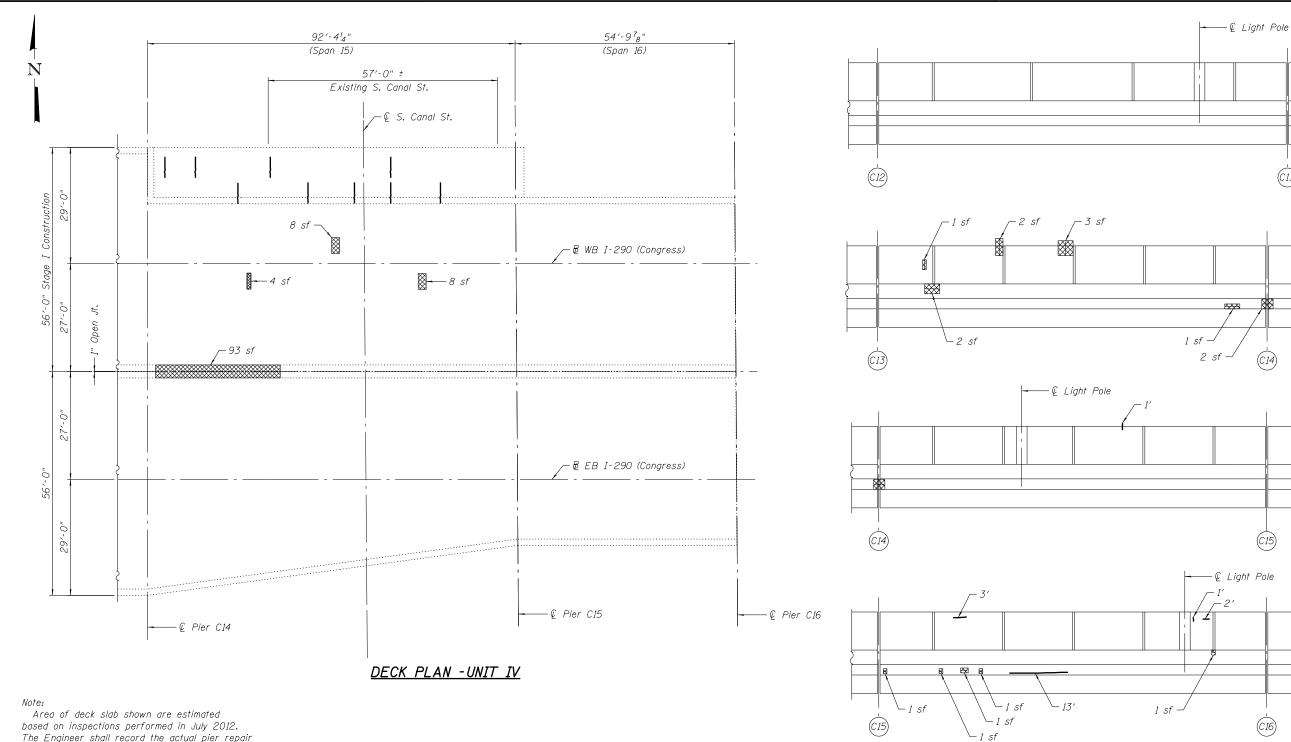
USER NAME = pateId DESIGNED - HA REVISED 
DOOR REPAIR \_ NORTH ENCLOSURE WALL



0160461-60X78-S133-PRR.

DECK REPAIR I – UNIT IV STRUCTURE NO. 016-0461 SHEET NO. S2-133 OF S2-145 SHEETS F.A.I. SECTION COUNTY TOTAL SHEETS NO.
90/94/290 2014-004 R&B (WB) COOK 706 410

CONTRACT NO. 60X78



Area of deck slab shown are estimated based on inspections performed in July 2012. The Engineer shall record the actual pier repair areas in the "As Built" plans. Changes in repair areas shall not be cause for additional compensation for a change in scope of the work, however, the Contractor will be paid for the quantity furnished at the unit bid price for the work.

### BILL OF MATERIAL

Item	Unit	Quantity
Deck Slab Repair (Full Depth, Type I)	Sq Yd	1
Deck Slab Repair (Full Depth, Type II)	Sq Yd	12
Structural Repair of Concrete (Depth areater than 5 Inches)	Sa Ft	16

# <u>LEGEND</u>

Structural Repair of Concrete (Depth greater than 5 Inches)

\_\_\_\_ Hairline Crack not to be sealed (Width < 0.06")

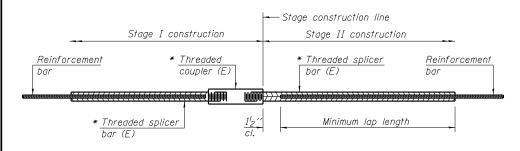
Deck Slab Repair (Full Depth)



### NORTH PARAPET (INSIDE FACE)

(Looking North)

∞									
×	USER NAME = pateld	DESIGNED - HA	REVISED -		DECK REPAIR II – UNIT IV	F.A.I.	SECTION	COUNTY	TOTAL SHEET
I PARSONS		CHECKED - PJL	REVISED -	STATE OF ILLINOIS	l l	90/94/290	2014-004 R&B (WB)	COOK	706 411
8 BRINCKERHOFF	PLOT SCALE = N.T.S.	DRAWN - DE	REVISED -	DEPARTMENT OF TRANSPORTATION	STRUCTURE NO. 016-0461			CONTRAC	T NO. 60X78
910	PLOT DATE = 3/23/2016	CHECKED - JIG	REVISED -		SHEET NO. S2-134 OF S2-145 SHEETS		ILLINOIS FED. AI	D PROJECT	



#### STANDARD BAR SPLICER ASSEMBLY

Minimum Lap Lengths							
Bar size to be spliced	Table 1	Table 2	Table 3	Table 4	Table 5	Table 6	
3, 4	1'-5''	1'-11''	2'-1''	2'-4''	2'-7''	2'-11''	
5	1'-9''	2'-5''	2'-7''	2'-11''	3'-3''	3′-8′′	
6	2'-1''	2'-11''	3'-1''	3′-6′′	3′-10′′	4′-5′′	
7	2'-9''	3′-10′′	4'-2''	4'-8''	5'-2"	5′-10′′	
8	3′-8′′	5′-1′′	5′-5′′	6'-2"	6'-9''	7′-8′′	
9	4'-7''	6′-5′′	6′-10′′	7′-9′′	8'-7''	9′-8′′	

Table 1: Black bar, 0.8 Class C

Table 2: Black bar, Top bar lap, 0.8 Class C

Table 3: Epoxy bar, 0.8 Class C

Table 4: Epoxy bar, Top bar lap, 0.8 Class C

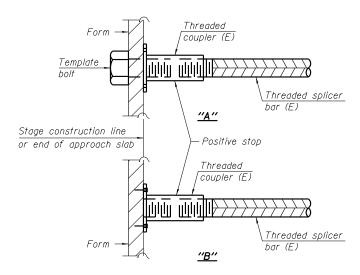
Table 5: Epoxy bar, Class C

Table 6: Epoxy bar, Top bar top, Class C

Threaded splicer bar length = min, lap length +  $1_2''$  + thread length

\* Epoxy not required on Bar Splicer Assembly components used in conjunction with black bars.

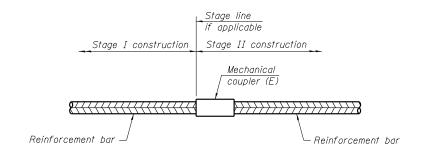
Location	Bar	No. assemblies	Table for minimum
Location	size	required	lap length
Deck - Unit I	#4	1	Table 3
Deck - Unit I	#5	1,346	Table 3
Deck - Unit I	#8	1	Table 3
Deck - Unit II	#4	1	Table 3
Deck - Unit II	#5	2,071	Table 3
Deck - Unit II	#8	1	Table 3
Deck - Unit III	#5	692	Table 3
Deck - Unit IV	#5	30	Table 3
Pier C1	#5	20	Table 5
Pier C1	#10	28	Table 5
Pier C1 (Top Bar)	#10	28	Table 6
Pier C4	#5	20	Table 5
Pier C4	#10	28	Table 5
Pier C4 (Top Bar)	#10	28	Table 6
Pier C9	#5	10	Table 5
Pier C9	#10	14	Table 5
Pier C9 (Top Bar)	#10	14	Table 6
Pier C12	#5	10	Table 5
Pier C12	#10	14	Table 5
Pier C12 (Top Bar)	#10	14	Table 6



#### INSTALLATION AND SETTING METHODS

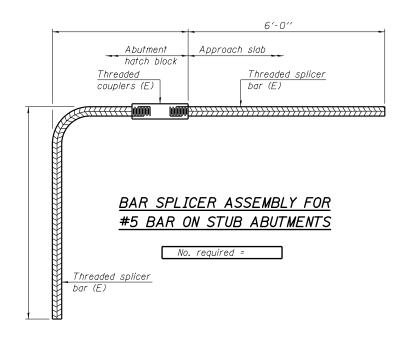
"A": Set bar splicer assembly by means of a template bolt.
"B": Set bar splicer assembly by nailing to wood forms or cementing to steel forms.

(E): Indicates epoxy coating.



#### STANDARD MECHANICAL SPLICER

Location	Bar size	No. assemblies required



### NOTES

Splicer bars shall be deformed with threaded ends and have a minimum 60 ksi yield strength.

All reinforcement shall be lapped and tied to the splicer bars. Bar splicer assemblies shall be epoxy coated according to the requirements

for reinforcement bars. See Section 508 of the Standard Specifications. See approved list of bar splicer assemblies and mechanical splicers for alternatives.

BSD-1

8-31-12

	USEF
<i>PARSONS</i>	
<b>BRINCKERHOFF</b>	PL01
	PL01


	USER NAME = pateId	DESIGNED - PJL	REVISED -
		CHECKED - LFC	REVISED -
F	PLOT SCALE = N.T.S.	DRAWN - DCP	REVISED -
	PLOT DATE = 3/23/2016	CHECKED - JIG	REVISED -


STATE OF ILLINOIS
DEPARTMENT OF TRANSPORTATION


BAR	SPLICER	ASSEMBLY	AND	MECHAN	VICAL	SPLICER	DETAILS
STRUCTURE				NO. 016-	0461		
		SHEET NO.	S2-135	OF S2-145	SHEETS	5	

| F.A.I. | SECTION | COUNTY | SHEETS | SHEETS | SHEETS | SECTION | GOUNTY | SHEETS |


0160461-60X78-S135-BAR.d










	user name = pateid	DESIGNED - PJL	REVISED -
		CHECKED - AH	REVISED -
F	PLOT SCALE = N.T.S.	DRAWN - DCP	REVISED -
_	PLOT DATE = 3/23/2016	CHECKED - JIG	REVISED -

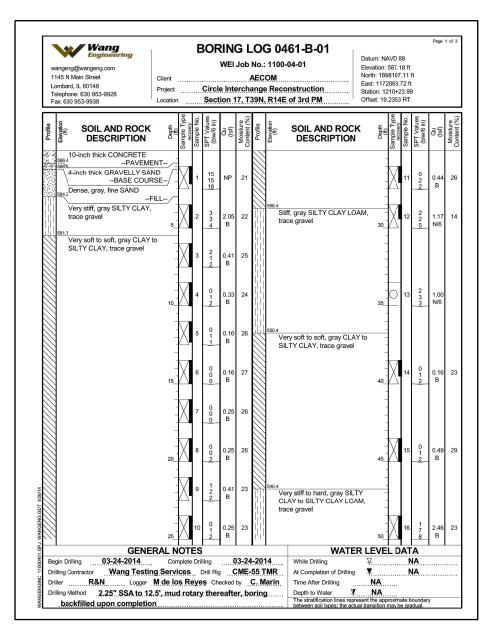








	user name = pateld	DESIGNED - PJL	REVISED -
		CHECKED - AH	REVISED -
F	PLOT SCALE = N.T.S.	DRAWN - DCP	REVISED -
_	PLOT DATE = 3/23/2016	CHECKED - JIG	REVISED -

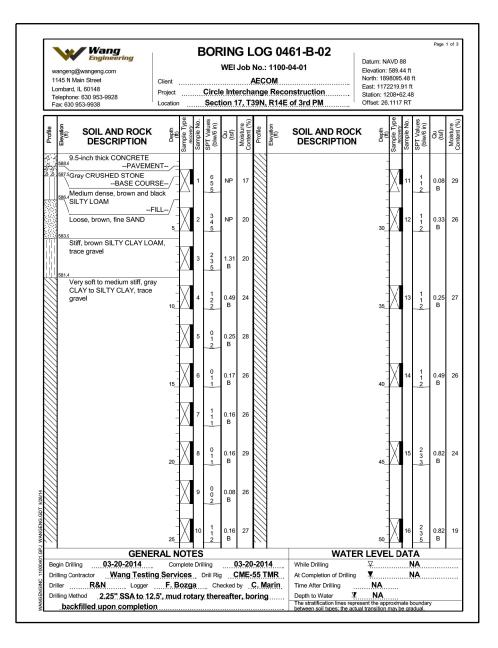








	USER NAME = pateId	DESIGNED - PJL	REVISED -
		CHECKED - AH	REVISED -
=	PLOT SCALE = N.T.S.	DRAWN - DCP	REVISED -
	PLOT DATE = 3/23/2016	CHECKED - JIG	REVISED -

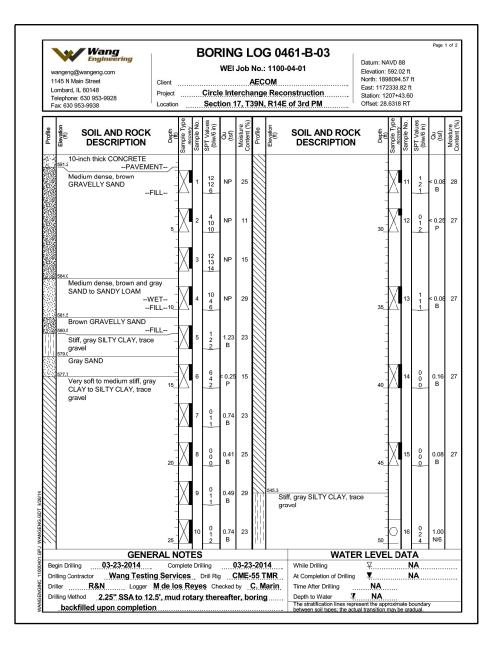








	USER NAME = pateid	DESIGNED - PJL	REVISED -
		CHECKED - AH	REVISED -
)FF	PLOT SCALE = N.T.S.	DRAWN - DCP	REVISED -
	PLOT DATE = 3/23/2016	CHECKED - JIG	REVISED -

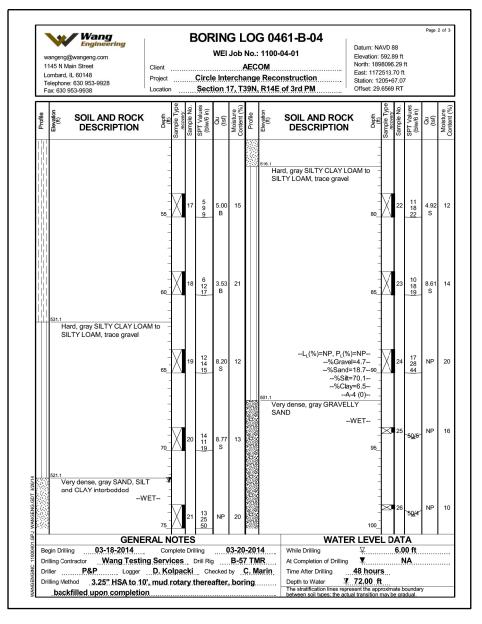







	user name = pateld	DESIGNED - PJL	REVISED -
		CHECKED - AH	REVISED -
F	PLOT SCALE = N.T.S.	DRAWN - DCP	REVISED -
	PLOT DATE = 3/23/2016	CHECKED - JIG	REVISED -




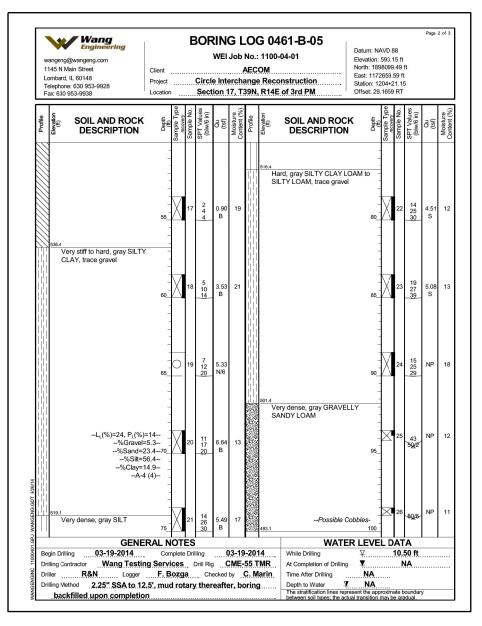





	U:
<b>PARSONS</b>	
BRINCKERHOFF	Ρl
	í

	user name = pateld	DESIGNED - PJL	REVISED -
		CHECKED - AH	REVISED -
F	PLOT SCALE = N.T.S.	DRAWN - DCP	REVISED -
	PLOT DATE = 3/23/2016	CHECKED - JIG	REVISED -
			,







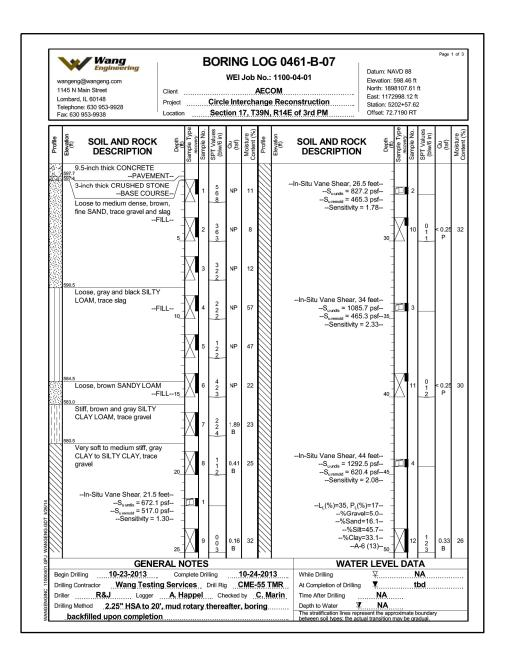


	U:
<b>PARSONS</b>	
BRINCKERHOFF	Ρl
	í

	USER NAME = pateld	DESIGNED - PJL	REVISED -
		CHECKED - AH	REVISED -
F	PLOT SCALE = N.T.S.	DRAWN - DCP	REVISED -
	PLOT DATE = 3/23/2016	CHECKED - JIG	REVISED -




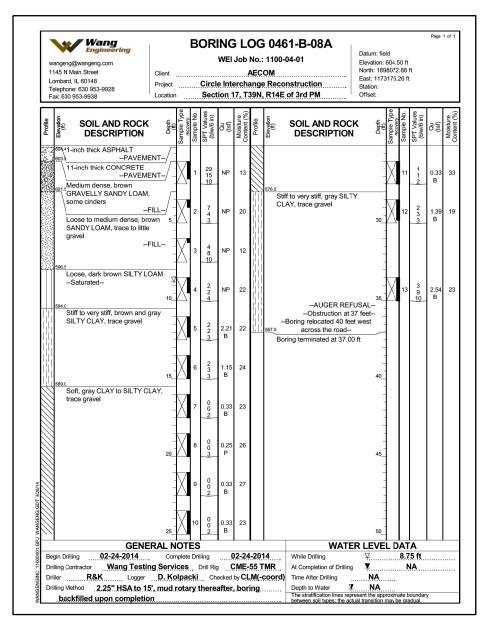





	U:
<b>PARSONS</b>	
BRINCKERHOFF	Ρl
	í


	user name = pateld	DESIGNED - PJL	REVISED -	
		CHECKED - AH	REVISED -	
F	PLOT SCALE = N.T.S.	DRAWN - DCP	REVISED -	
	PLOT DATE = 3/23/2016	CHECKED - JIG	REVISED -	
	37 237 2010	CHECKED 010	METISEB	







- 1	user name = pateld	DESIGNED - PJL	REVISED -
ı		CHECKED - AH	REVISED -
= [	PLOT SCALE = N.T.S.	DRAWN - DCP	REVISED -
	PLOT DATE = 3/23/2016	CHECKED - JIG	REVISED -



	US
<b>PARSONS</b>	
<b>BRINCKERHOFF</b>	PL
	PL

	USER NAME = pateid	DESIGNED - PJL	REVISED -
		CHECKED - AH	REVISED -
FF	PLOT SCALE = N.T.S.	DRAWN - DCP	REVISED -
	PLOT DATE = 3/23/2016	CHECKED - JIG	REVISED -

BORING LOGS X		SECTION	COUNTY	TOTAL SHEETS	SHEE NO.
STRUCTURE NO. 016-0461	90/94/290	2014-004 R&B (WB)	соок	706	422
			CONTRACT	NO. 6	50X78
SHEET NO. S2-145 OF S2-145 SHEETS		ILLINOIS FED. A	ID PROJECT		

062-06093 LICENSED PROFESSION ENGINEER

062-062643 REGISTERED PROFESSIONAL ENGINEER OF

SCHAUMBURG, ILLINOIS

-4431

**SERVICES: BRIAN** 

/CONSULTANT

DESIGN

FOR INDEX OF SHEETS AND STANDARDS SEE SHEET NO. 2 AND 3

**DESIGN DESIGNATIONS:** 

WB 1-290 CANAL STREET ENTRANCE

31,000(2040) INTERSTATE

DANNY B. MANDJUVEN. LICEUSE EXPIRES 11/30/2017 1-129.133-146, 422A

WILLIAM D. STERMER

LICENSE EXPIRES 11/30/2017 SHEET RANGE 153-185

ORANIT P. SANCHEZ LICENSE EXPIRES 11/30/2017 DATE

POSTED /DESIGN SPEEDS:

JAMAL I, GRAINAWI DATE
LICENSE EXPIRES 11/30/2016
SUBET BANGE 14/7/182/198/298

SHEET RANGE 147-152, 186-23

MATTHEW S. COOPER

LICENSE EXPIRES 11 /30 /2016 SHEET RANGE 1-129 .133-146.

**WB I-290 OVER** 

I-90/94 BRIDGE

STA 5212 + 92.32 TO STA 5218+04.93

SN 016-1703

081-006161 CHICAGO, TLLINOIS

062-056208 RECUSTERED

# STATE OF ILLINOIS

DEPARTMENT OF TRANSPORTATION

**DIVISION OF HIGHWAYS** 

# **PROPOSED** HIGHWAY PLANS

FAI ROUTE 90/94 AT I-290/CONGRESS PARKWAY (JANE BYRNE INTERCHANGE) **BRIDGE WESTBOUND (EAST OF DES PLAINES) &** I-290 WESTBOUND BRIDGE OVER I-90/94 **SECTION 2014-004R&B** BRIDGE AND RETAINING WALL CONSTRUCTION.

ROADWAY RECONSTRUCTION,

AND LIGHTING

**PROJECT:** 

**COOK COUNTY** C-91-189-14

Lengitude 87° 39' 15.85" W Lethule 41° 52′ 32.99″ N

NPDES PERMIT INFORMATION

**WB CONGRESS VIADUCT BRIDGE** SN 016-0461 STA 5199 + 90.74 TO STA 5212 + 92.32

**RETAINING WALL 44** SN 016-1831 STA 1199 + 37.20 TO STA 1200 + 75.95

**BEGIN PROJECT LIMIT** 

STA 5199 + 90.74

PRINTED BY THE AUTHORITY OF THE STATE OF ILLINOIS

KUTTAB, P.E. (847)705

# **VOLUME II OF II**



FULL SIZE PLANS HAVE BEEN PREPARED USING STANDARD ENGINEERING SCALES. REDUCED SIZED PLANS WILL NOT CONFORM TO STANDARD SCALES. IN MAKING MEASUREMENTS ON REDUCED PLANS, THE ABOVE SCALES MAY BE USED.

CHICAGO ULITITY ALERT NETWORK 1-312-744-7000

PROJECT ENGINEER: LISA CHRZASC PROJECT MANAGER: BRIAN KUTTAB

**END PROJECT LIMIT** STA 5218 + 33.89

**LOCATION MAP** 

NOT TO SCALE

GROSS LENGTH = 1,981.90 FT (0.378 MILES) NET LENGTH = 1,981.90 FT (0.378 MILES)

**CONTRACT NO. 60X78** 

F.A.I. RTE.

PROJECT LOCATED IN CITY OF CHICAGO

SECTION

2014-004R&B

COOK 706 422A

D-91-227-13

ILLINOIS CONTRACT NO. 60X7B

# **AECOM**

LOCATION OF SECTION INDICATED THUS: -

**PARSONS** BRINCKERHOFF

STATE OF ILLINOIS DEPARTMENT OF TRANSPORTATION DIVISION OF HIGHWAYS
SUBMITTED MARCH 4 20 16
REGIONAL ENGINEER
ENGINEER OF DESIGN AND ENVIRONMENT
20
DIRECTOR OF HIGHWAYS, CHIEF ENGINEER

PLOT DATE: 3/10/2016

INDEX OF SHEETS. SEE SHEET NO. 2

STATE OF ILLINOIS COUNTY OF COOK DEPARTMENT OF HIGHWAY'S

PLANS FOR PROPOSED FEDERAL AID HIGHWAY

F.A.ROUTE 131 PROJECT U.I.261(5) STRUCTURAL STEEL CONGRESS STREET SUPERHIGHWAY DES PLAINES STREET TO CANAL STREET

SEC.- 062-2424.4 - M.F.T.

AND ERECTION OF STRUCTURAL STEEL FOR A SIXTEEN (IG)
SPAN W.F. BEAM STRUCTURE TO CARRY CONGRESS STREET
EXPRESSMAY FROM SOUTH CANAL STREET, WEST FOR
1302 FEET TO SOUTH DES PLAINES STREET, ALL IN THE
CITY OF CHICAGO.

PLANS APPROVED ECOMMENDED FOR APPROVAL BY STATE DIVISION OF HIGHWAYS DATE BY DESCRIPTION

SUMMARY OF QUANTITIES

46,822 LBS. STRUCTURAL STEEL FURNISH ONLY

9,017,898 LBS. STRUCTURAL STEEL

REVISIONS

	U:
<i>PARSONS</i>	
<b>BRINCKERHOFF</b>	Ρl
	Pi

	USER NAME = pateld	DESIGNED -	REVISED -	
ONS		CHECKED -	REVISED -	
CKERHOFF	PLOT SCALE = N.T.S.	DRAWN - DCP	REVISED -	
	PLOT DATE = 3/23/2016	CHECKED - JIG	REVISED -	
				-

DESCRIPTION	DRAWIN	SEC SEC 062- 062- 062- 2424.3 2424:4 SHEET SHEET NO NO	DESCRI	PTION PRAWING	SEC. SEC 062- 062 G 2484-3 2484-4 SHEET SHEET NO NO	DESCRIPTION	DRAWING 2424 N O. SHEE	3 2424 4 T SHEET	•	
TITLE PAGE FOR GENERAL CONTRACT 062-2424.3 INDEX OF DRAWINGS FOR 062-2424.3 PLAN & PROFILE FOR CONGRESS TT. SUPERHIGHWAY PLAN & PROFILE FOR CANAL! PLAN & PROFILE FOR CANAL! PLAN & PROFILE FOR DES PLAINES ST. GRADES WS., WN & N. B. RAMPS & W.B. & E.B. MAIN SEQUENCE OF CONSTRUCTION SEQUENCE OF CONSTRUCTION PLAN OF RIGHT OF WAY PLAN OF SUB-STRUCTURES (INGL. WALLS) PLAN OF FOUNDATIONS (CAISSONS)	C. P.430 C. P.432		EXPANSION BEARING FOR	PIERS   THRU 14 C.P.304	75 75 75 76 76 76 77 77 77 77 79 79 60 60 60 60 61 61 61 62 62 62 63 63 63 63 63 63 65 65 65 65 65 66 66 66 66 67 67 67 67 67 67 67 67 67	DRAINAGE LAYOUT TYPE A-2 MANHOLE	C.P.551 169 C.P.552 170 C.P.552 170			
PLAN & PROFILE FOR CONGRESS ST. SUPERHIGHWAY PLAN & PROFILE FOR CANAL ST. DI AN & PROFILE FOR DES PLAINES ST.	C.P.167 C.P.168	4 4 5 5	PIER	C.P.306 C.P.307	77 77 76 76	TYPE A: NETTO TYPE A: NETTO TYPE A: INLET TYPE A: INLET TYPE A: CATCY: BASIN TYPE 3I C.S.C., FRAME & GRATE TYPE 32 C.A.C., FRAME & GRATE STANDARD FRAMES & GRATES	C.P.552 170 C.P.552 170 C.P.553 171			
GRADES WS WN & N.E. RAMPS & W.B. & E.B. MAIN SEQUENCE OF CONSTRUCTION	C.P.426	7 7	· 2	C.P.308 C.P.236 C.P.237	80 80 8i 8i	TYPE 3C.C.B., FRAME & GRATE STANDARD FRAMES & GRATES	C.P. 553 171 C.P. 553 171			
PLAN OF SUB-STRUCTURES (INGL. WALLS)	C.P.196	2 2 3 3 3 4 4 4 5 5 5 5 6 6 6 7 7 7 6 8 9 9 10 10 10	1 3	C P. 236 C.P. 239	82 82 83	DETAIL OF CONTRACTION JOINT DETAIL OF LONGITUDINAL METAL JOINT NAME PLATES	171   172   173			
PLAN OF FOUNDATIONS (CAISSONS)	C.P.197	11 11	1 4	C.P. 241 C.P. 242	85 85					
SPANS 1-2-3 GENERAL PLAN SPAN I TO 5 " FRAMING PLAN " STRUCTURAL STEEL DETAILS	C.P.28	12 12	1 6 1 6	C.P.243 C.P.244 C.P.245	68 88 69 89	GENERAL PLAN FOR ELECTRICAL WORK BILL OF MATERIAL LIGHTING CONDUIT CONNECTIONS (CONT'D)	173			The country of
* *	C.P.28 C.P.28	12 12 1 13 13 1 14 14 1 15 15 1 16 16	n 7	C.P.246 C.P.247	90 90	TRANSFORMER BOX & PULL BOX DETAILS	174 175			
	C.P.29 C.P.29	16 16 0 17 17 18 18	8 8	C.P. 249 C.P. 250	93 93	DETAILS OF STANDARD HANDHOLE & STA 361+00	175	77-7		
H	C.P. 29 C.P. 29	20 20	# 10 # 10	C.P.251 C.P.252 C.P.253	95 95 2 96 96 3 97 97	SERVICE DRIVE CONNECTION DETAILS CONDUIT SECTIONS EAST SIDE OF CANAL ST.	180			
SUPERSTRUCTURE CONC. DETAILS	C.P. 29	22 22 3 23	" II " I2	C.P.254 C.P.255	98 98 5 99 99	ELECTRICAL INSTALLATIONS MANHOLE DETAILS STANDARD PAVEMENT FABRIC	181	4		
	C.P. 31	16 16 16 16 16 18 18 19 19 19 19 19 19 19 19 19 19 19 19 19	• 12 • 13	C.P.251 C.P.256	7 101 101 8 102 102	TRANSFORMER BOX & PULL BOX DETAILS  DETAILS OF STANDARD HANDHOLE & STA 361+00 CONDUIT SUSPENSION DETAILS SERVICE DRIVE CONNECTION DETAILS CONDUIT SECTIONS EAST SIDE OF CANAL ST. DETAIL OF BRICK ENCLOSURE ELECTRICAL INSTALL ATTIONS MANHOLE DETAILS STANDARD PAVEMENT FABRIC DETAIL OF RISER VAULT STANDARD SYMBOLS	1817			* v-2
	C.P. 314 C.P. 315	27 27 3 28 28 3 29 29 30 30	13 14 15	C.P. 256 C.P. 260 C.P. 261	8 102 102 9 103 103 0 104 104 1 105 105 2 106 106 0 107 107					
BILL OF MAT & BAR SCHEDULE ROCKERS, ROLLERS, PLATES	C.P.31	30 30 5 31 31 6 32 32	- 16 - 17	C.P.262 C.P.413	107 107					
		32 32	KEY LOCATION OF INLETS	& DOWN SPOUTS C.P.450	9 108 108 0 109 109 1 110 110 2 111 111 3 112 112					
SPANS 4-5-6-7-8 FRAMING PLAN STRUCTURAL STEEL DETAILS SUPERSTRUCTURE CONC. DETAIL	C.P.20 C.P.20	3 33 33 4 34 34	11 9	C.P.46 C.P.46 C.P.46	1   110   110   2   111   111   3   112   112			$\mp$	-	
_ <del>`</del> <del>`</del> <del>`</del>	C P 20	3 33 33 4 34 34 5 35 35 6 36 36 3 37 37	RAMP & SERVICE DRIVE S							- 100 - 100
PIERS & 9 ROCKERS, ROLLERS, PLATES	C.P.20	7 38 38	B	C.P.324 C.P.325	113 113					49
SPANS 9-10-11 FRAMING PLAN STRUCTURAL STEEL DETAILS SUPERSTRUCTURE CONC. DETAIL	C.P.20 C.P.20	39 39 9 40 40		C.P.320 C.P.321	3 113 113 4 114 114 5 115 115 6 116 116 7 117 117 117 117 4 119 119 5 120 120 5 121 121					
PIERS AIZ ROCKERS, ROLLERS, PLATES	C P 211 C P 211	41 41 42 42 2 43 43	H H H	G.P.344 C.P.345	119 119 5 120 120 5 121 121			#=		
SPANS 12-13-14-15-16 FRAMING PLAN				# CP35	122 122 7 123 123 4 124 124					
STRUCTURAL STEEL DETAILS	C.P.21	44 44 4 45 45 5 46 46 5 47 47						<del></del>		
SUPERSTRUCTURE CONC. DETAIL	CP2	5 47 47 5 48 48 8 49 49	RET. WALL ROW EAST O	DES PLAINES ST. C.P.302  C.P.304  C.P.304	2   125   125 3   126   126 4   127   127					
PIERS 17 ROCKERS, ROLLERS, PLATES	C.P.21	8 49 49 7 50 50 3 51 51	" & SIDEWALK WE	ST SIDE OF CANAL ST C.P.40:	5 128 128 3 129 129					
RAMPS PIER 12 TO 14 R FRAMING PLAN SUPERSTR. CONC. DETAI	C.P.211	52 52	EAST SIDE OF	CANAL ST. C P.32:	2   125   125 3   126   126 4   127   127 5   128   128 3   129   129 4   130   130 1   131   131 2   132   132			##		
CONC. DET.,ROCKERS, ET	C. C.P.22	52 52 53 53 0 54 54	WEST R.O.W. EAST	C.P.42 C.P.37 OF CLINTON ST. C.P.370	9 133 133 7 134 134 6 135 135 9 136 136					
EXPANSION DEVICE PIER I	C P 42 C P 42 C P 42	5 55 55 6 56 56 7 57 57	<u> </u>	C.P.36	9   36   36 0   137   137 1   138   138 3   139   139					REVISIONS
PIER 4	C P 22	7 57 57 3 58 58			3   139   139   4   140   140				les SS FS R	REI TO FIGENCIES REGIENTS
PIER 9	C P 22 C P 22 C P 22	4 59 59 5 60 60 6 61 61	GENERAL PLAN CANAL ST	STRUCT AT HARRISON ST C.P.42	0 141 141			##		
PIER 12 PIER 12 PIER 16 & 17	C P 22 C P 22 C P 23	7 62 62 6 63 63 9 64 64	CHANGES IN	C P 42-	3  43  43 0  44  44			== _		
PIER 17 PIER 4 KEY LOCATION OF HANDRAIL & LIGHT STANDARDS	C P 44	0 65 65 5 66 66 1 67 67	1 1 1	CP34 CP34	0  41  41  44  42  44  44  44  44  44  44  44  44			+=11.	DEPARTMENT OF COOK COUNTY.	ILLINOIS
HANDRAIL DETAILS PIERS   TO 12 PIERS   12 TO 17 & RAMPS NORTH SIDE PIERS   TO 6	C P 43 C P 43	4 68 68 5 69 69 6 70 70	PLAN AND PROFILE SERVI	F DRIVES ON CONCRESS ST C B 43					NULLIAM N ERICKSON BESIDENT BOARD OF COMMISSIONERS  INDEX OF DR	GEORGE A QUINLAN
" NORTH SIDE PIERS I TO 6 " EAST SIDE CANAL ST " WEST " "	C.P.43	71 71 0 72 72	TYPICAL CROSS SECTIONS	L ST (ROADWAY) C.P.53 DES PLAINES STA SERV DRIVES C.P.53	1 151			士士	CONGRESS STREET DES PLAINES STREET	SUPERHIGHWAY
GENERAL HANDRAIL DETAILS	CP43 CP43	72 72 7 73 73 8 74 74	CURB & GUTTER AND JOINT CROSS SECTIONS 13 SHEE	DES PLAINES STASERY DRIVES C.P. 53 CANAL ST " C.P. 53 LAYOUT C.P. 53 TS C.P. 53	150 11 151 12 152 133 153 14 154				OMPLTED H.A.O. SEC	CTION 062-2424.5
	+		DETAIL OF SIDEWALKS	C.P. 54 C.P. 54 D. GUTTER C.P. 54	16 168 168 168				HE CKED APP	PROVEDE VILLE
-									APPROVED James 24, 1937 State And Fronte No.	Sheet Tolal Drawing No Sheets No C.P.432

PARSONS BRINCKERHOFF

	USER NAME = pateId	DESIGNED -	REVISED -
		CHECKED -	REVISED -
F	PLOT SCALE = N.T.S.	DRAWN - DCP	REVISED -
	PLOT DATE = 3/23/2016	CHECKED - JIG	REVISED -

STATE (	F ILLINOIS
DEPARTMENT OF	TRANSPORTATION

EXISTING PLANS		SECTION	COUNTY	TOTAL SHEETS	SHEET NO.
TRUCTURE NO. 016-0461	90/94/290	2014-004 R&B (WB)	соок	706	424
			CONTRACT	NO. 6	0X78
EET NO. 2 OF 194 SHEETS		ILLINOIS FED. A	ID PROJECT		

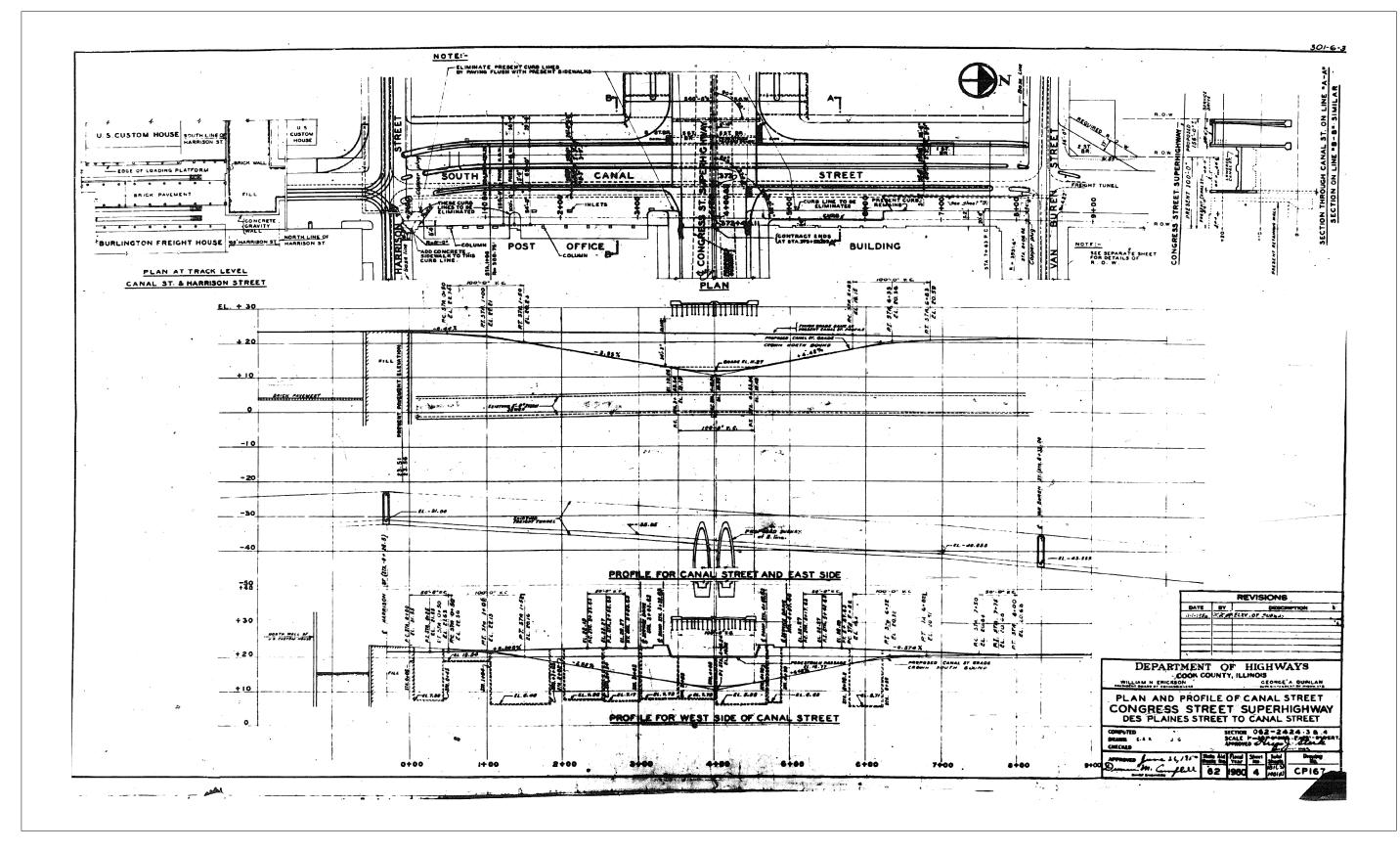
1		ARC ARC	ר			AFC	SEC .		<del></del>	TT.	
DESCRIPTION	DRAWING NO.	SEC. SEC. 062- 2424.3 2424.	1 '	DESCRIPTION	DRAWIN NO.	G 2424.3	062-	DESCRIPTION	DRAWIN NO.	SEC SEC 002 002 1G 2424 3 2424	4
		NO NO	1			NO	NO ·	· Apper		NO NO	
ITLE PAGE FOR STRUCTURAL STEEL 062-2424.4  IDEX OF DRAWINGS FOR 062-2424.4  LAN & PROFILE FOR CONGRESS ST. SUPERNIGHWAY  LAN & PROFILE FOR CANAL ST.  LAN & PROFILE FOR DES PLAINES ST.  RADES W.S. W.N. & N.E. RAMPS & W.B. & E.B. MAIN  EQUENCE OF CONSTRUCTION  LAN OF RIGHT OF WAY  LAN OF SUB-STRUCTURES (INCL. WALLS)  LAN OF FOUNDATIONS (CAISSONS)	C.P.430 C.P.432	3 3	-}, .	EXPANSION BEARING FOR PIERS   THRU 14	C.P.304	75	75				7
LAN & PROFILE FOR CONGRESS ST. SUPERHIGHWAY LAN & PROFILE FOR CANAL ST.	C.P. 130 C.P. 167	3 3	1	<u> </u>	C.P.305	76	78 77		ļ		1
RADES W.S.W. & N.E. RAMPS & W.B. & E.B. MAIN	C.P.166	3 3 4 4 5 5 6 6 7 7	1		C.P.307 C.P.308	78	78			1 1	-[
EQUENCE OF CONSTRUCTION	C.P.443	6 6 7 7 0 0	‡	1 3	C.P.237	80	- 80 - 61				
LAN OF SUB-STRUCTURES (INCL. WALLS)	C.P.310	9 9 10 10 11 11	1	. 3	C.P. 230	83	83				•
LAN OF FOUNDATIONS (CAISSONS)	G.P. 107		1	• 4 • 5	C.P. 241	83	85	• •	1		<u>-</u>
PANS 1-2-3 GENERAL PLAN SPAN 1 TO 5	C P 285	12 12	1		CP 243	87	87			<del>        -</del>	·
PANS 1-2-3 GENERAL PLAN SPAN I TO 5 FRAMING PLAN STRUCTURAL STEEL DETAILS	C.P.285 C.P.286	12 12 13 13 14 14	7	• 6	C.P. 245	89	80		4	1.5.1	•
	C.P.266	15 15	<b>-</b>	• 7 • 7 • 8	C.P.247	91	91			1-1-	••••••••••••••••••••••••••••••••••••••
H 4 6 4 a	C.P.200	13 13 13 14 14 14 15 15 15 16 16 16 17 17 17 18 18 19 19 20 20 20 21 21 21 22 22 22 22 22 22 22 22 22 22	] .	• • • • • • • • • • • • • • • • • • • •	CP 240	23	93			<b>T-</b> 1-	
H 0 0 0 0 0 0 0 0 0 0 0 0 0 0 0 0 0 0 0	C.P. 293	20 20		10	C.P. 251	95	95 96		-		<b>]</b>
SUPERSTRUCTURE CONC. DETAILS	C.P. 204	55 55 51 51	1	• 10 • 11	C.P.251	97	96		1		
	C.P. 200	22 22 23 23 24 24 25 25 26 26 27 27 28 28 29 29 30 30	1	• 11 • 12	C.P. 304 C.P. 305 C.P. 306 C.P. 306 C.P. 237 C.P. 237 C.P. 240 C.P. 240 C.P	100	100		1	1 1	<u> </u>
	C.P. 312	26 26	1	• 13	C.P.256	101	102		.   *		
	C.P. 315	20 20	1 .	• 13 • 14	C.P.256 C.P.256 C.P.261 C.P.261	104	104		1		
BILL OF MAT & BAR SCHEDULE ROCKERS, ROLLERS, PLATES	C.P.313	30 30	1	· 15 · 16	EF 512	E 198	100			1 1	<b>a</b> .
1 1 1 1	C.P. 296	31 31 32 32	1	The second of th	G.F. 413	107	10/				
			7	KEY LOCATION OF INLETS & DOWN SPOUTS SUPERSTRUCTURE DRAINAGE	C.P.454 C.P.464 C.P.464 C.P.464 C.P.464	100	ice			1 1	
PANS 4-5-6-7-8 FRAMING PLAN STRUCTURAL STEEL DETAILS	C.P.203 C.P.204	33 33 34 34	3		C.P. 462		1111		1	1 1	
SUPERSTRUCTURE CONC. DETAILS	C.P.205	35 35 36 36	3						1		
PANS 4-5-6-7-8 FRAMING PLAN STRUCTURAL STEEL DETAILS SUPERSTRUCTURE CONC. DETAILS SUPERSTRUCTURE CONC. DETAILS ERS 4 9 ROCKERS, ROLLERS, PLATES	C.P.263 C.P.207	37 37 38 38	<u> </u>	RAMP & SERVICE DRIVE STRUCTURES		113	113			1 - 1	
			-1		E 1323	113	118			1-1-	
PANS 9-10-11 FRAMING PLAN STRUCTURAL STEEL DETAILS SUPERSTRUCTURE CONC. DETAILS	C.P.200	40 40	<b>1</b> .		C.P.327	117	117				<u> </u>
ERS - &12 ROCKERS, ROLLERS, PLATES	C.P.211	39 30 40 40 41 41 42 42 43 43	1		6 14	120	120			+	
			7		C.2.354	122	182		-	1 1	
ANS 12-13-14-15-16 FRAMING PLAN STRUCTURAL STEEL DETAILS SUPERSTRUCTURE CONC. DETAILS ERS 8.17 ROCKERS, ROLLERS, PLATES ER 16 TO 17 ENCLOSURE WALLS	C.P.213 C.P.214	44 44	3	APPROACH SLABS	CP.444	124	124			1-1-	
SUPERSTRUCTURE CONC. DETAILS	C.P.215	46 46 47 47	3	RET. WALL ROW FAST OF DES MAINES ST	C P 102	134	125			1-1-	1
	C.P.216 C.P.458	48 48	3	RET. WALL ROW EAST OF DES PLAINES ST.  EAST SIDE OF DES PLAINES ST.  B SHDEWALK WEST SIDE OF CANAL ST.  CANAL ST. NORTH OF VAN BUREN ST.	C.P.302 C.P.303 C.P.304 C.P.403 C.P.403 C.P.302 C.P.302 C.P.302 C.P.302 C.P.302 C.P.302 C.P.302 C.P.302	135	134			1	
ERS 8 17 ROCKERS, ROLLERS, PLATES ER 16 TO 17 ENCLOSURE WALLS	C.P.418	50   50 51   51	1	" & SIDEWALK WEST SIDE OF CANAL ST. " CANAL ST. NORTH OF VAN BUREN ST.	C.P.403	131	124				•
NAME OF THE ASSESSMENT OF THE PROPERTY OF THE			1	EAST SIDE OF CANAL ST.	C.P.404	130	130				
AMPS PIER 12 TO 14 R FRAMING PLAN  SUPERSTR. CONC. DETAILS CONC. DET. ROCKERS, ETC.	C.P.210	53 53	1		C P.429	133	132				
CANAL METATORISMENT	C.P.220	34 34	1	ROW. FAST OF CLINTON ST.	CP.377	134	134				
PANSION DEVICE PIER I	C.P.425 C.P.426	55 55 56 56	1		C.P.380	137	137			+- +-	REVISIONS
PIER 4	C.P.427 C.P.223	57 57 58 38	1	WEST SIDE OF CANAL ST.	C.P.383	139	130			1 1 -	DATE BY DESCRIPTION
PER 4 PER 6 PER 6	C.P.224	59 59	1.								
PIER 0	C.P.226 C.P.227	61 61	ľ	GENERAL PLAN CANAL ST. STRUCT, AT MARRISON ST	C.P.370	141	141		<b></b>	-1 1	
PIEN 12 PIEN 16 & 17	C.P.228	63 63	]	CHANGES IN	C.P.340	143	144		ļ	1	
* PIER 4  VIOCATION OF HANDBAN A LICHT STANDARDS	C.P.465	65 65 66 66	1		C.P.341 C.P.342	148	145				DEPARTMENT OF HIGHWAYS
NDRAIL DETAILS PIERS I TO 12	C.P.434	67   67 68   68	1 .		C.P.343 C.P.382	147	147		: [ :	1 - 1	COOK COUNTY, ILLINOIS  WILLIAM N ERICKSON PRESONNESS OF COMPANY SOURCES OF COMPANY SOURCES
NORTH SIDE PIERS I TO 6	C.P.436	70 70	1		+					1 1	INDEX OF DRAWINGS
NERAL HANDRAIL DETAILS	C.P.440	72 72	1							$\mathbf{F} \cdot \mathbf{F}$	CONGRESS STREET SUPERHIGHWAY
PIER 4 PIER 6 PIER 6 PIER 12 PIER 12 PIER 12 PIER 16 17 PIER 12 PIER 1	C.P.436	56 56 56 57 57 56 58 59 59 59 60 60 60 60 60 60 60 60 60 60 60 60 60	1			1					DES PLAINES STREET TO CANAL STREET
			ł			1				+ + -	COMPUTED M.A.O. SECTION 062-2424.4  DRAWN F.S.R SCALE
		=	}			1	e)		1 -		CHECKED APPROVED . 7
			_			-		men remains		T i I	APPROVED Branch day /73 a State And Fiscal Sheet Total Sheets No. Sheets No. Sheets No. 62 1950 2 148 C.P. 432

	L
<b>PARSONS</b>	
<b>BRINCKERHOFF</b>	F
	F

	user name = pateld	DESIGNED -	REVISED -
		CHECKED -	REVISED -
)FF	PLOT SCALE = N.T.S.	DRAWN - DCP	REVISED -
	PLOT DATE = 3/23/2016	CHECKED - JIG	REVISED -

STATE OF ILLINOIS				
DEPARTMENT O	F TRANSPORTATION			

EXISTING PLANS	F.A.I. RTE.	SECTION		COUNTY	TOTAL SHEETS	SHEE NO.
RUCTURE NO. 016-0461	90/94/290	2014-004 R&B	(WB)	COOK	706	425
NOCIONE NO. 010-0401				CONTRACT	NO. 6	50X78
ET NO. 3 OF 194 SHEETS		ILLINOIS	FED. AI	D PROJECT		
LT 140, 5 OF 154 SHEETS		ILLINUIS	FED. AL	D PROJECT		

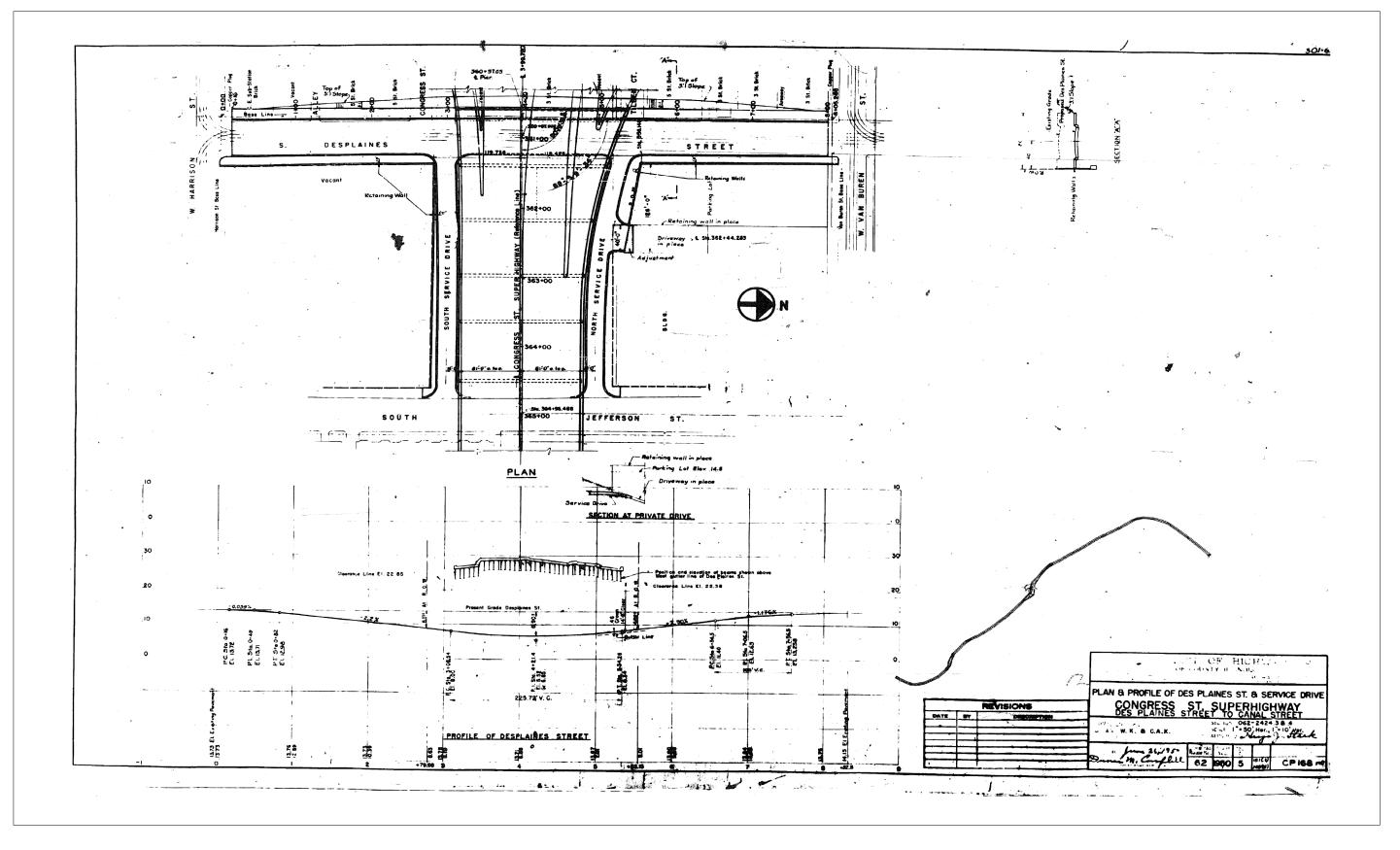


DADCONG
<b>P</b> ARSONS BRINCK <b>ER</b> HOFF
Dimon

	USER NAME = pateId	DESIGNED -	REVISED -	
		CHECKED -	REVISED -	
FF	PLOT SCALE = N.T.S.	DRAWN - DCP	REVISED -	
-	PLOT DATE = 3/23/2016	CHECKED - JIG	REVISED -	

STATE OF ILLINOIS	
DEPARTMENT OF TRANSPORTATI	ON

EXISTING PLANS		SECTION		COUNTY	TOTAL SHEETS	SHEET NO.
STRUCTURE NO. 016-0461	90/94/290	2014-004 R&B (	WB)	COOK	706	426
STRUCTURE NU. 016-0461				CONTRACT	NO. 6	50X78
SHEET NO. 4 OF 194 SHEETS		ILLINOIS I	FED. AI	PROJECT		



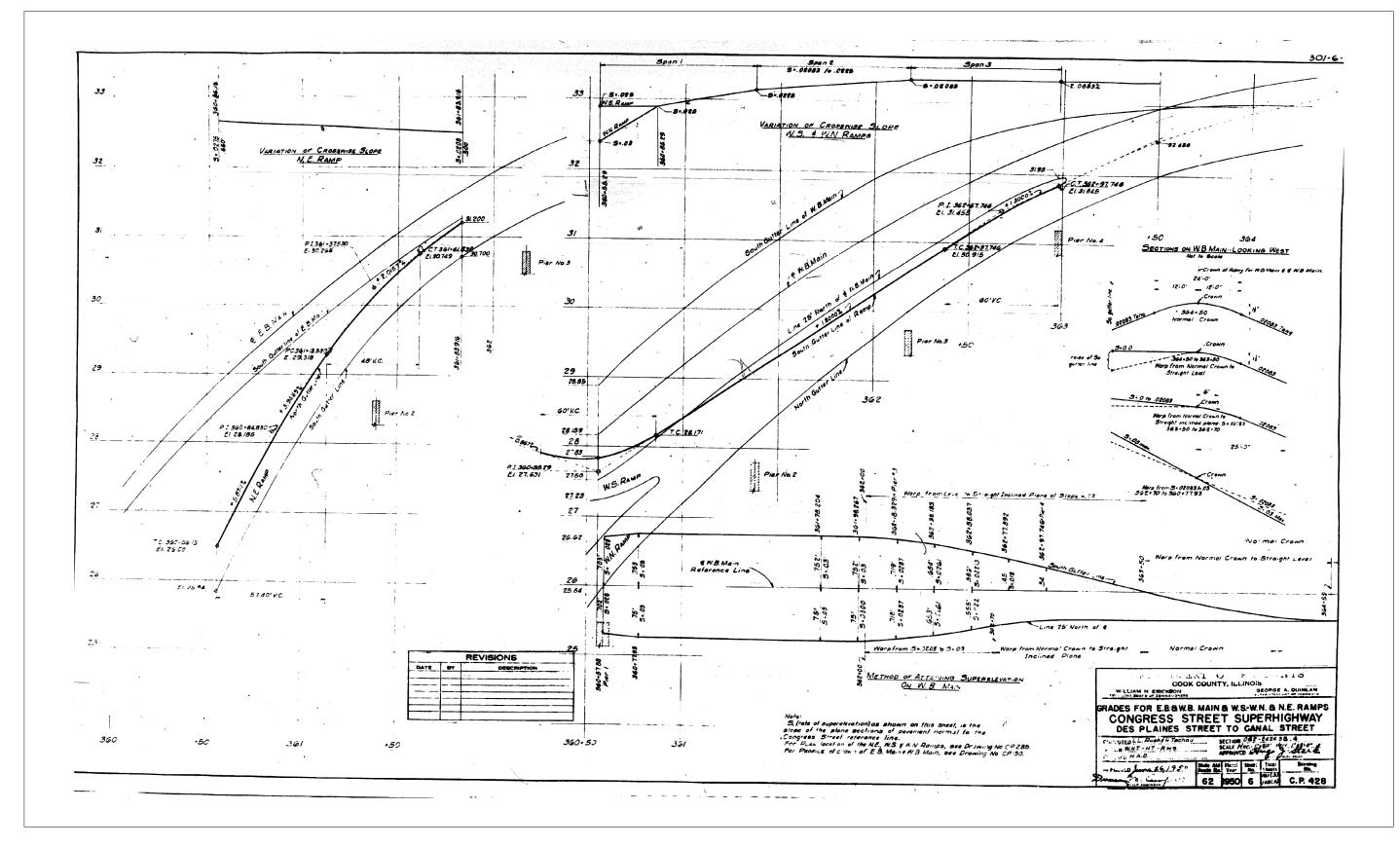
PARSONS
BRINCKERHOFF

| USER NAME : patelod
| PLOT SCALE : N.T.S. |
| PLOT DATE : 3/23/2

STATE OF ILLINOIS
DEPARTMENT OF TRANSPORTATION

EXISTING PLANS
STRUCTURE NO. 016-0461
SHEET NO. 5 OF 194 SHEETS

F.A.I. SECTION COUNTY TOTAL SHEETS NO. 90/94/290 2014-004 R&B (WB) COOK 706 427 CONTRACT NO. 60X78

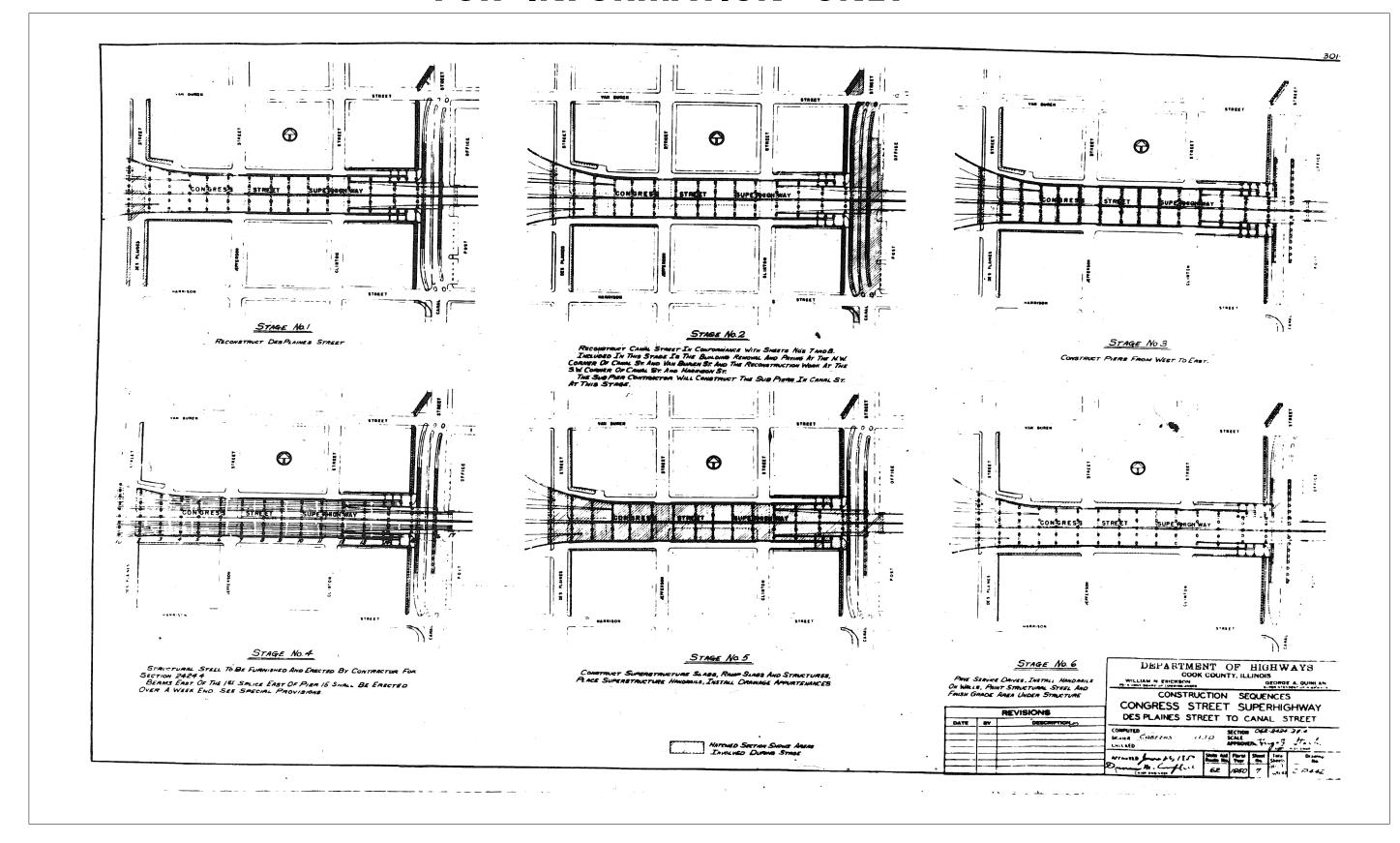


DADCONG
<b>P</b> ARSONS BRINCK <b>ER</b> HOFF
Dimon

	user name = pateld	DESIGNED -	REVISED -
<b>RSONS</b>		CHECKED -	REVISED -
RINCKERHOFF	PLOT SCALE = N.T.S.	DRAWN - DCP	REVISED -
	PLOT DATE = 3/23/2016	CHECKED - JIG	REVISED -

STATE OF	ILLINOIS
DEPARTMENT OF	TRANSPORTATION

EXISTING PLANS STRUCTURE NO. 016–0461		SECTION	COUNTY	TOTAL SHEETS	SHEET NO.
		2014-004 R&B (WB)	соок	706	428
			CONTRACT	NO. 6	0X78
SHEET NO. 6 OF 194 SHEETS		ILLINOIS FED.	AID PROJECT		

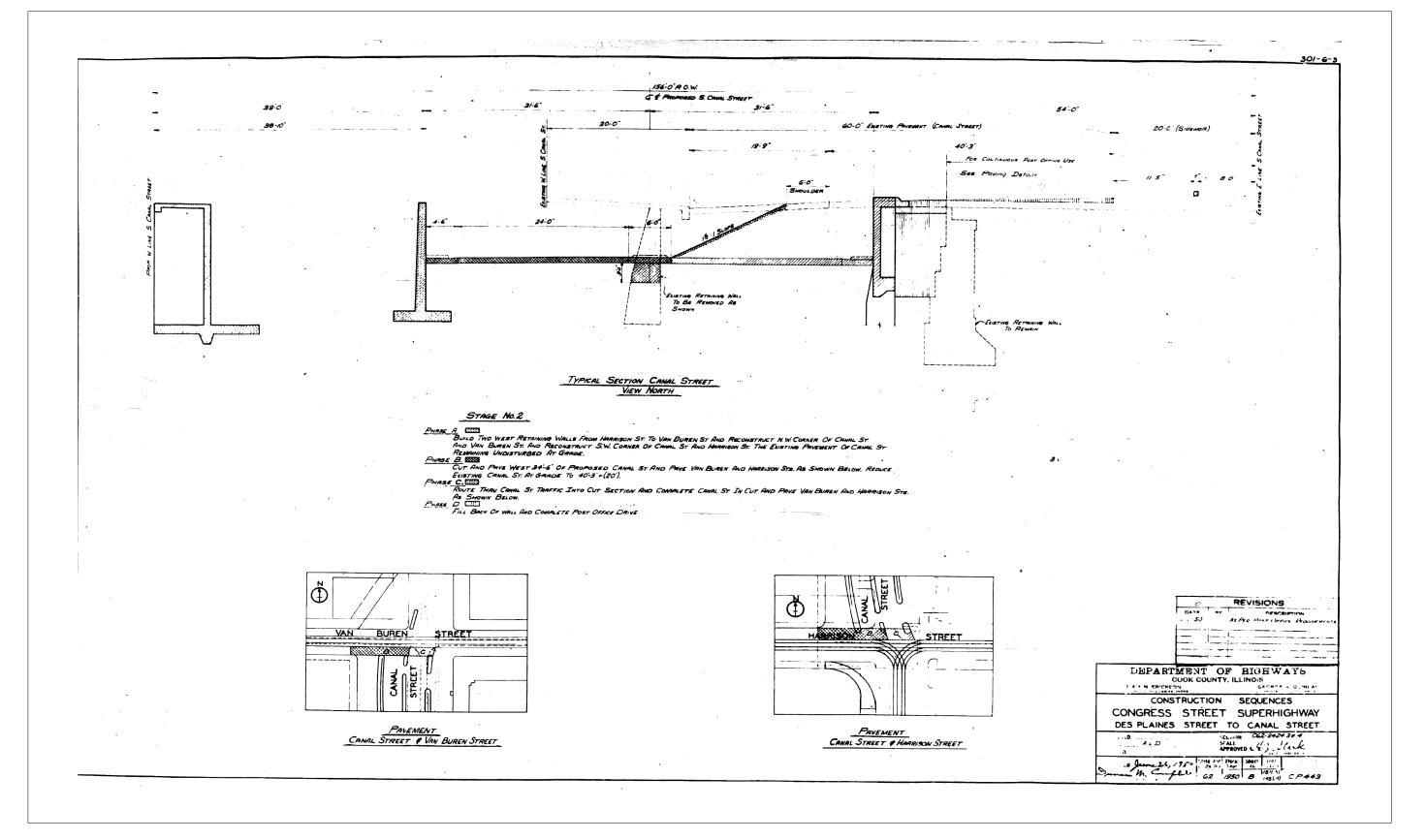


5		ļ
	PARSONS	
5	<b>P</b> ARSONS BRINCK <b>ER</b> HOFF	F
0		Γ,

	USER NAME = pateId	DESIGNED -	REVISED -	Τ
ARSONS		CHECKED -	REVISED -	
RINCKERHOFF	PLOT SCALE = N.T.S.	DRAWN - DCP	REVISED -	
	PLOT DATE = 3/23/2016	CHECKED - JIG	REVISED -	

STATE OF ILLINOIS	
DEPARTMENT OF TRANSPORTATION	N

EXISTING PLANS	F.A.I. RTE.	SECTION	COUNTY	TOTAL SHEETS	SHEET NO.
STRUCTURE NO. 016-0461	90/94/290	2014-004 R&B (WB)	соок	706	429
31NUCTURE NO. 010-0401			CONTRACT	NO. 6	OX78
SHEET NO. 7 OF 194 SHEETS		ILLINOIS FED. A	D PROJECT		

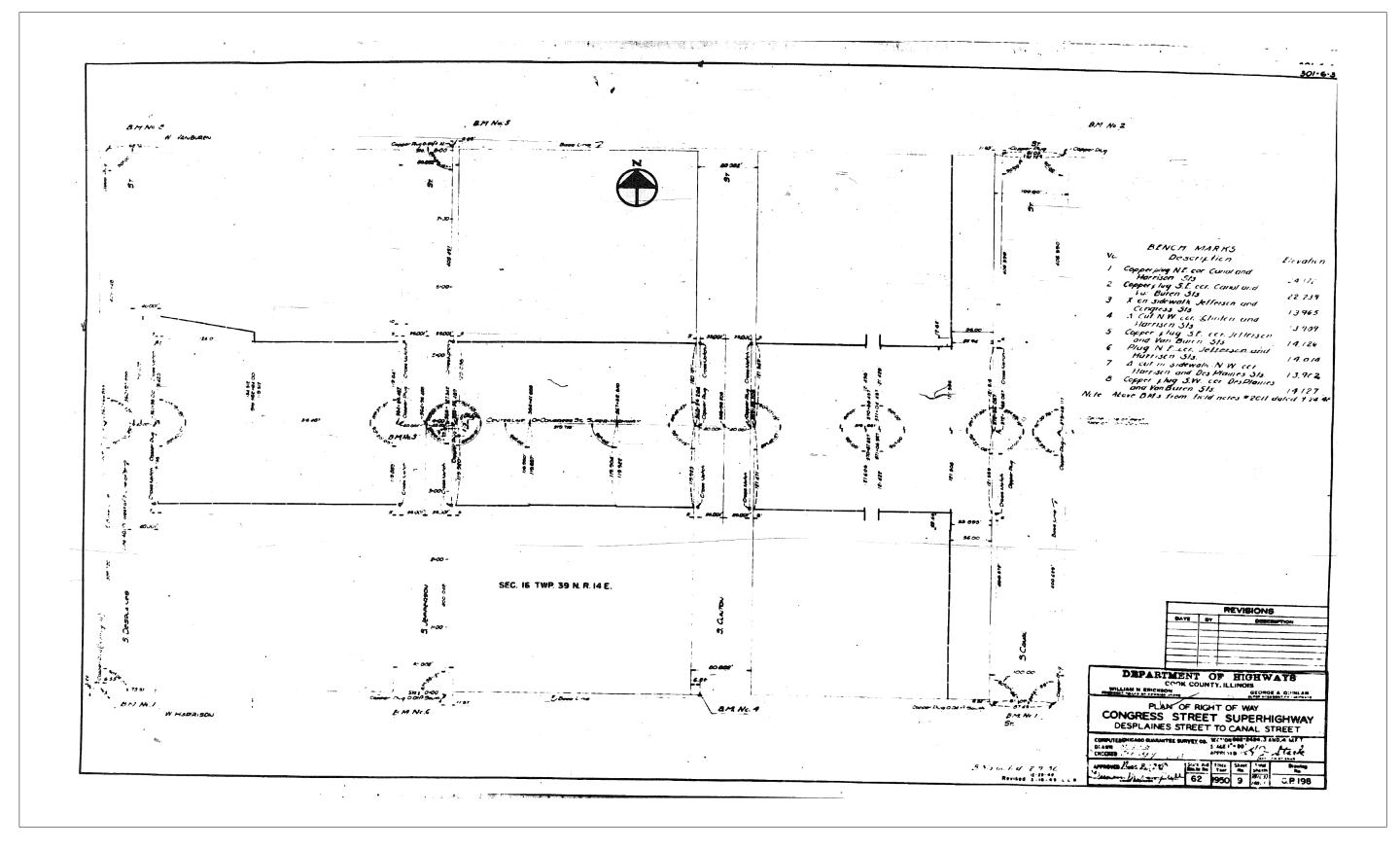


	L
<b>PARSONS</b>	
<b>BRINCKERHOFF</b>	F
	F

	user name = pateld	DESIGNED -	REVISED -	
		CHECKED -	REVISED -	İ
FF	PLOT SCALE = N.T.S.	DRAWN - DCP	REVISED -	İ
	PLOT DATE = 3/23/2016	CHECKED - JIG	REVISED -	

STATE OF ILLINOIS	
DEPARTMENT OF TRANSPORTATION	

EXISTING PLANS	F.A.I. RTE.	SECTION	COUNTY	TOTAL SHEETS	SHEET NO.
STRUCTURE NO. 016-0461	90/94/290	2014-004 R&B (WB)	COOK	706	430
31NUCTURE NO. 010-0401			CONTRACT	NO. 6	0X78
SHEET NO. 8 OF 194 SHEETS		ILLINOIS FED. A	D PROJECT		

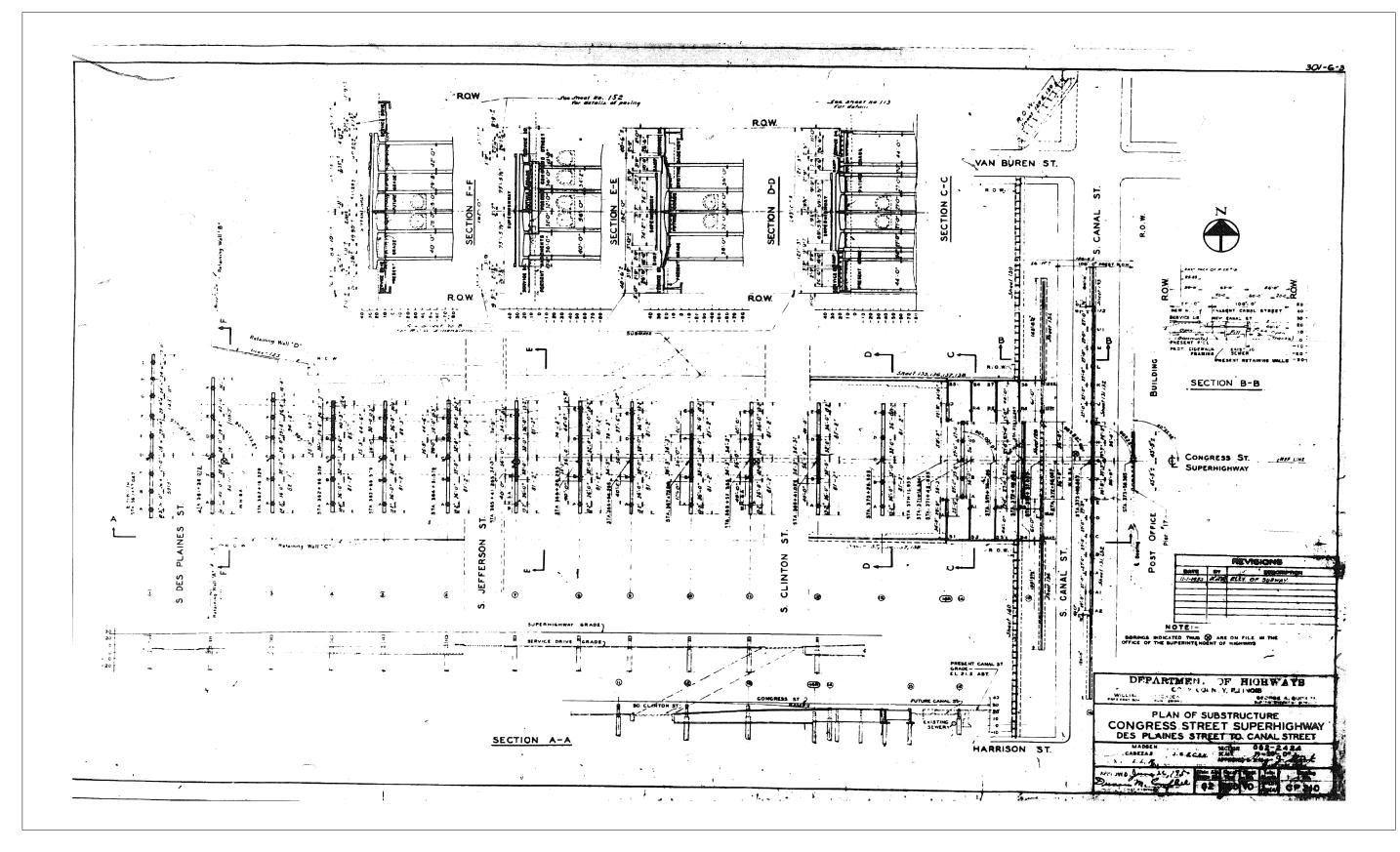


אטט זטרט	<b>P</b> ARSONS BRINCK <b>ER</b> HOFF
1001	BRINCKERHOFF

	USER NAME = pateld	DESIGNED -	REVISED -	
rsons		CHECKED -	REVISED -	
<b>NCKERHOFF</b>	PLOT SCALE = N.T.S.	DRAWN - DCP	REVISED -	
	PLOT DATE = 3/23/2016	CHECKED - JIG	REVISED -	

STATE OF ILLINOIS	
DEPARTMENT OF TRANSPORTATION	

EXISTING PLANS	F.A.I. RTE.	SECTION	COUNTY	TOTAL SHEETS	SHEET NO.
STRUCTURE NO. 016-0461	90/94/290	2014-004 R&B (WB)	COOK	706	431
31NUCTURE NO. 010-0401			CONTRACT	NO. 6	0X78
SHEET NO. 9 OF 194 SHEETS		ILLINOIS FED. A	ID PROJECT		

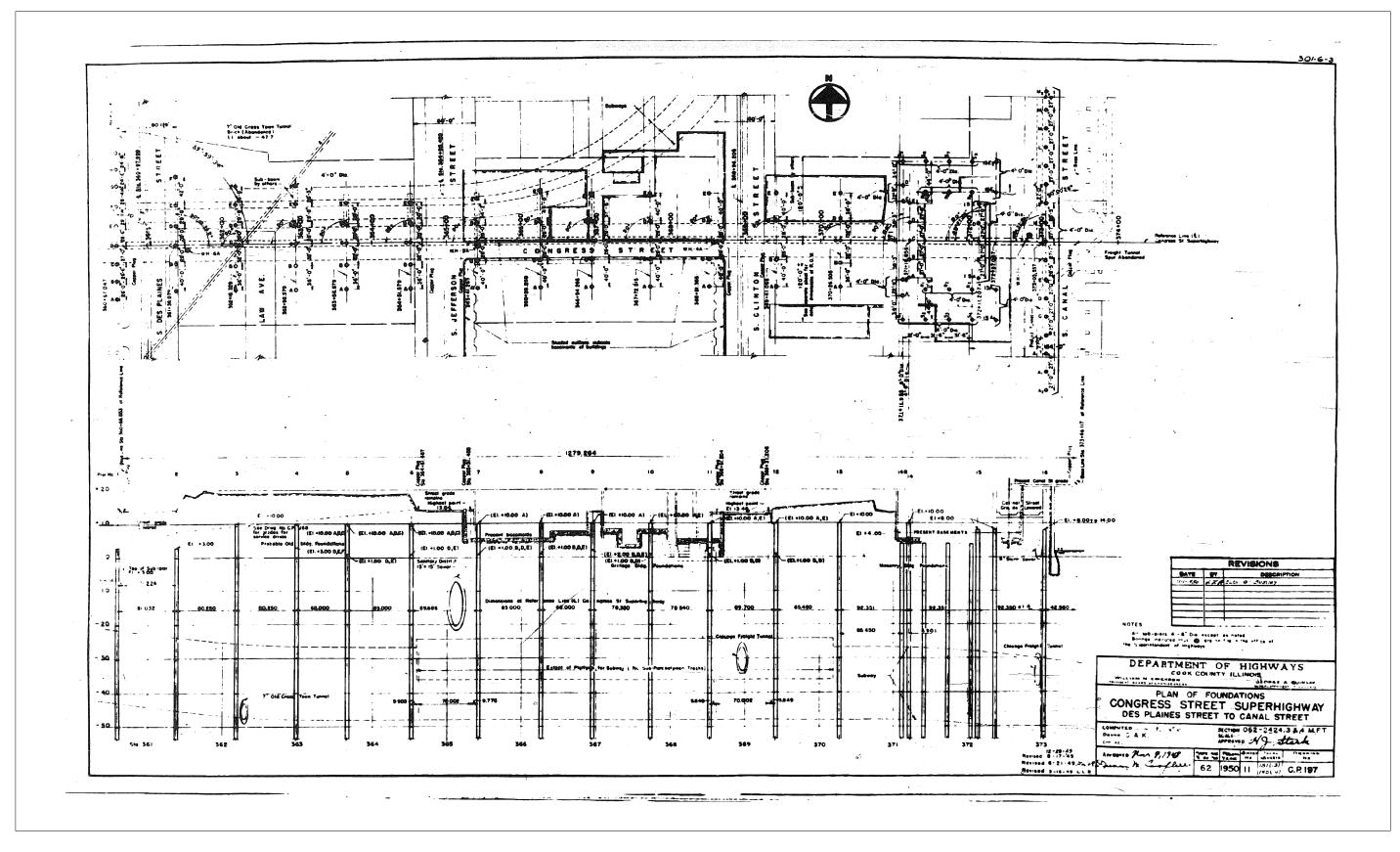


00401-0041	PARSONS BRINCKERHOFF

	USER NAME = pateid	DESIGNED -	REVISED -
		CHECKED -	REVISED -
FF	PLOT SCALE = N.T.S.	DRAWN - DCP	REVISED -
	PLOT DATE = 3/23/2016	CHECKED - JIG	REVISED -

STATE OF ILLINOIS	
DEPARTMENT OF TRANSPORTATI	ON

EXISTING PLANS STRUCTURE NO. 016–0461	F.A.I. RTE.	SECTION		COUNTY	TOTAL SHEETS	SHEET NO.
	90/94/290	2014-004 R&B	(WB)	соок	706	432
51KUCTURE NU. 010-0401				CONTRACT	NO. 6	0X78
SHEET NO. 10 OF 194 SHEETS		ILLINOIS	FED. AI	D PROJECT		



V00 101001	PARSONS BRINCK <b>ER</b> HOFF
Ξ.	

USER NAME = pateld	DESIGNED -	REVISED -	
	CHECKED -	REVISED -	
PLOT SCALE = N.T.S.	DRAWN - DCP	REVISED -	
PLOT DATE = 3/23/2016	CHECKED - JIG	REVISED -	
	PLOT SCALE = N.T.S.	CHECKED - PLOT SCALE = N.T.S. DRAWN - DCP	CHECKED - REVISED - PLOT SCALE = N.T.S. DRAWN - DCP REVISED -

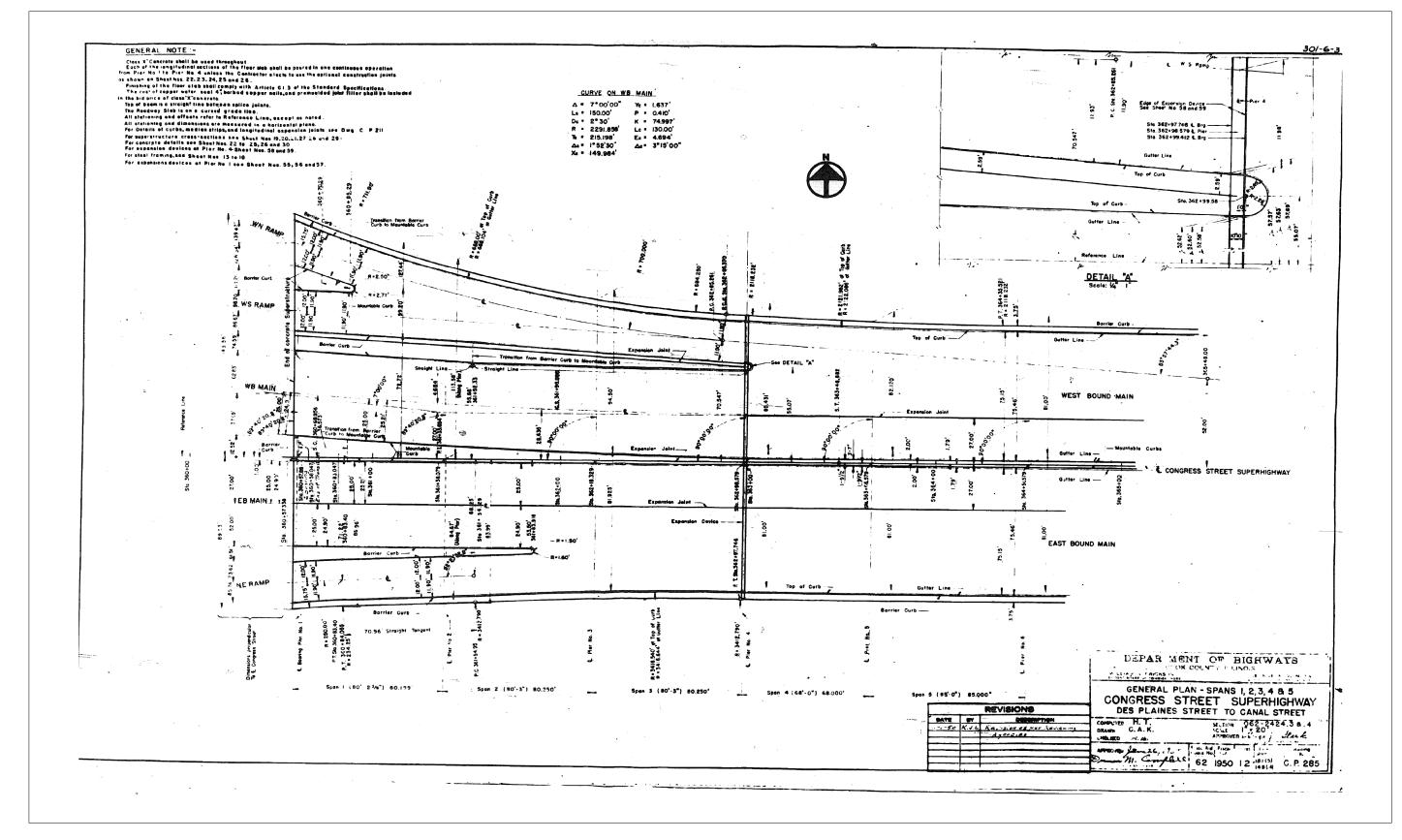
STATE OF ILLINOIS	
DEPARTMENT OF TRANSPORTATION	

EXISTING PLANS STRUCTURE NO. 016-0461		SECTI
		2014-004 F
31NUCTURE NO. 010-0401		
SHEET NO. 11 OF 194 SHEETS		ILLI

F.A.I. SECTION COUNTY TOTAL SHEETS NO.
90/94/290 2014-004 R&B (WB) COOK 706 433

CONTRACT NO. 60X78

| Illinois Fed. aid Project

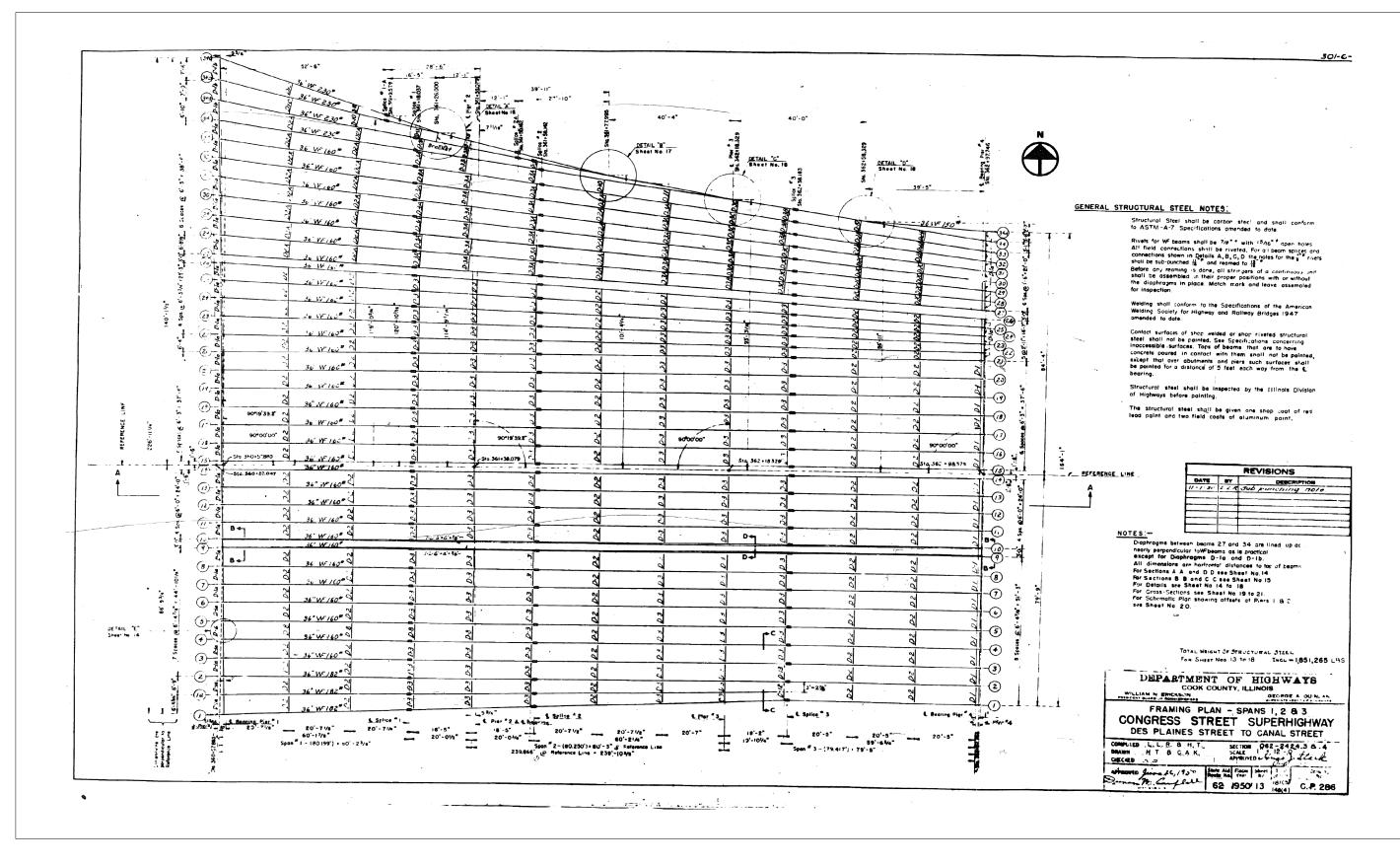


		ı
	<b>PARSONS</b>	
	<b>BRINCKERHOFF</b>	Γ
١.		

	USER NAME = pateId	DESIGNED -	REVISED -	
		CHECKED -	REVISED -	
FF	PLOT SCALE = N.T.S.	DRAWN - DCP	REVISED -	
-	PLOT DATE = 3/23/2016	CHECKED - JIG	REVISED -	

STATE OF ILLINOIS	
DEPARTMENT OF TRANSPORTATION	

EXISTING PLANS	F.A.I. RTE.	SECTION	COUNTY	TOTAL SHEETS	SHE
TRUCTURE NO. 016-0461	90/94/290	2014-004 R&B (WB)	COOK	706	43
THOUTONE NO. 010-0401			CONTRACT	NO. 6	<b>50X7</b>
HEET NO. 12 OF 194 SHEETS		ILLINOIS FED.	ID PROJECT		

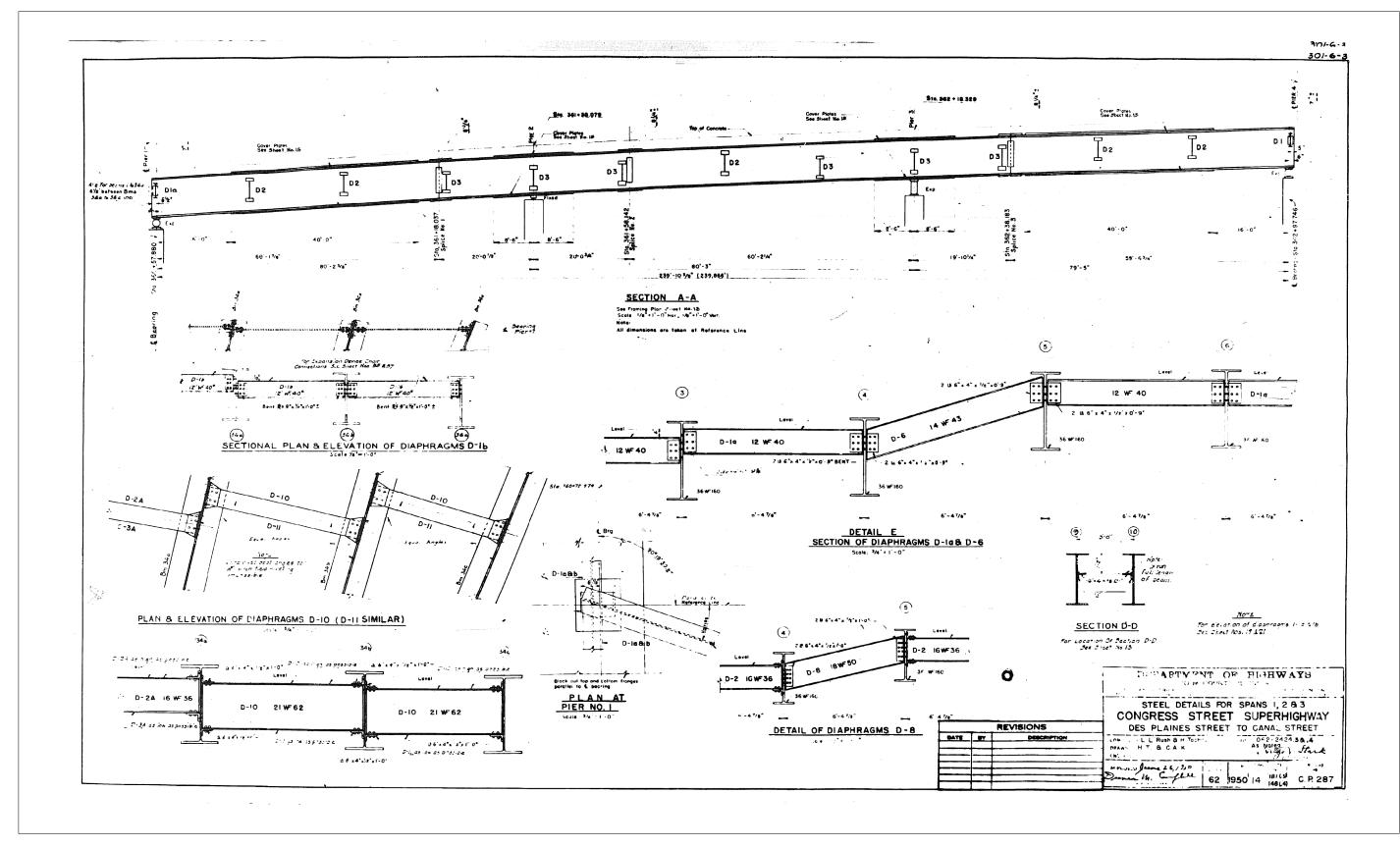


6		ľ
	PARSONS	Г
9	PARSONS BRINCK <b>ER</b> HOFF	h
,	DHINGKERIIGEE	H

	user name = pateld	DESIGNED -	REVISED -
		CHECKED -	REVISED -
F	PLOT SCALE = N.T.S.	DRAWN - DCP	REVISED -
-	PLOT DATE - 3/23/2016	CHECKED - JIG	DEVISED -

STATE OF ILLINOIS						
DEPARTMENT OF TRANSPORTATION						

EXISTING PLANS	F.A.I. RTE.	SECTION	COUNTY	TOTAL SHEETS	SHEET NO.		
STRUCTURE NO. 016-0461	90/94/290	2014-004 R&B (WB)	соок	706	435		
31NUCTURE NO. 010-0401			CONTRACT	NO. 6	0X78		
SHEET NO. 13 OF 194 SHEETS		ILLINOIS FED, AID PROJECT					

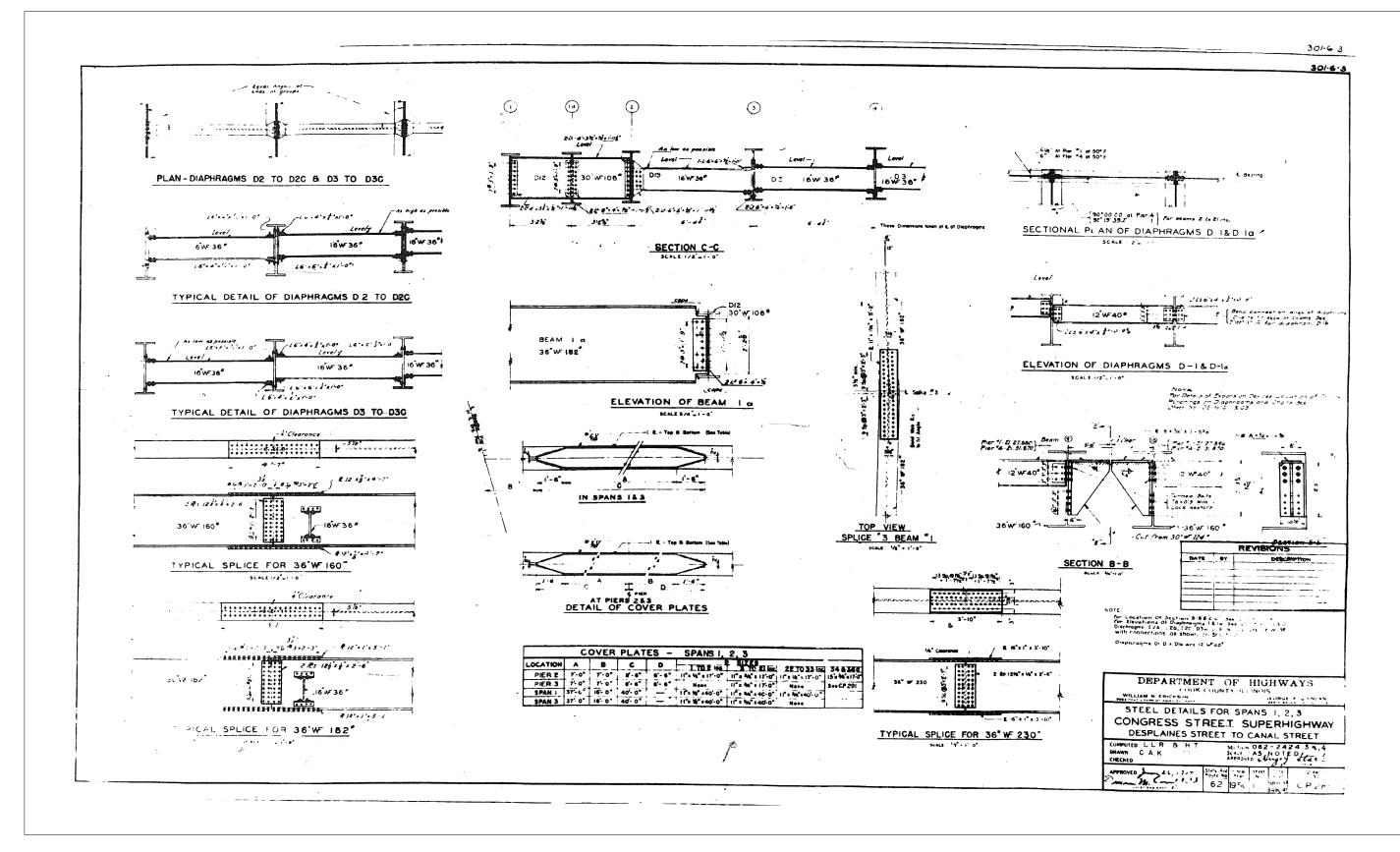


		l
	PARSONS	
	PARSONS BRINCK <b>ER</b> HOFF	Γ
:		Г

	user name = pateld	DESIGNED -	REVISED -
		CHECKED -	REVISED -
FF	PLOT SCALE = N.T.S.	DRAWN - DCP	REVISED -
	PLOT DATE = 3/23/2016	CHECKED - JIG	REVISED -

STATI	OF ILL	INOIS
DEPARTMENT	OF TRA	NSPORTATION

EXISTING PLANS	F.A.I. RTE.	SECTION	COUNTY	TOTAL SHEETS	SHEE NO.
STRUCTURE NO. 016-0461	90/94/290	2014-004 R&B (WB)	соок	706	436
STRUCTURE NO. 016-0461			CONTRACT	NO. (	50X78
SHEET NO. 14 OF 194 SHEETS		ILLINOIS FED. A	ID PROJECT		

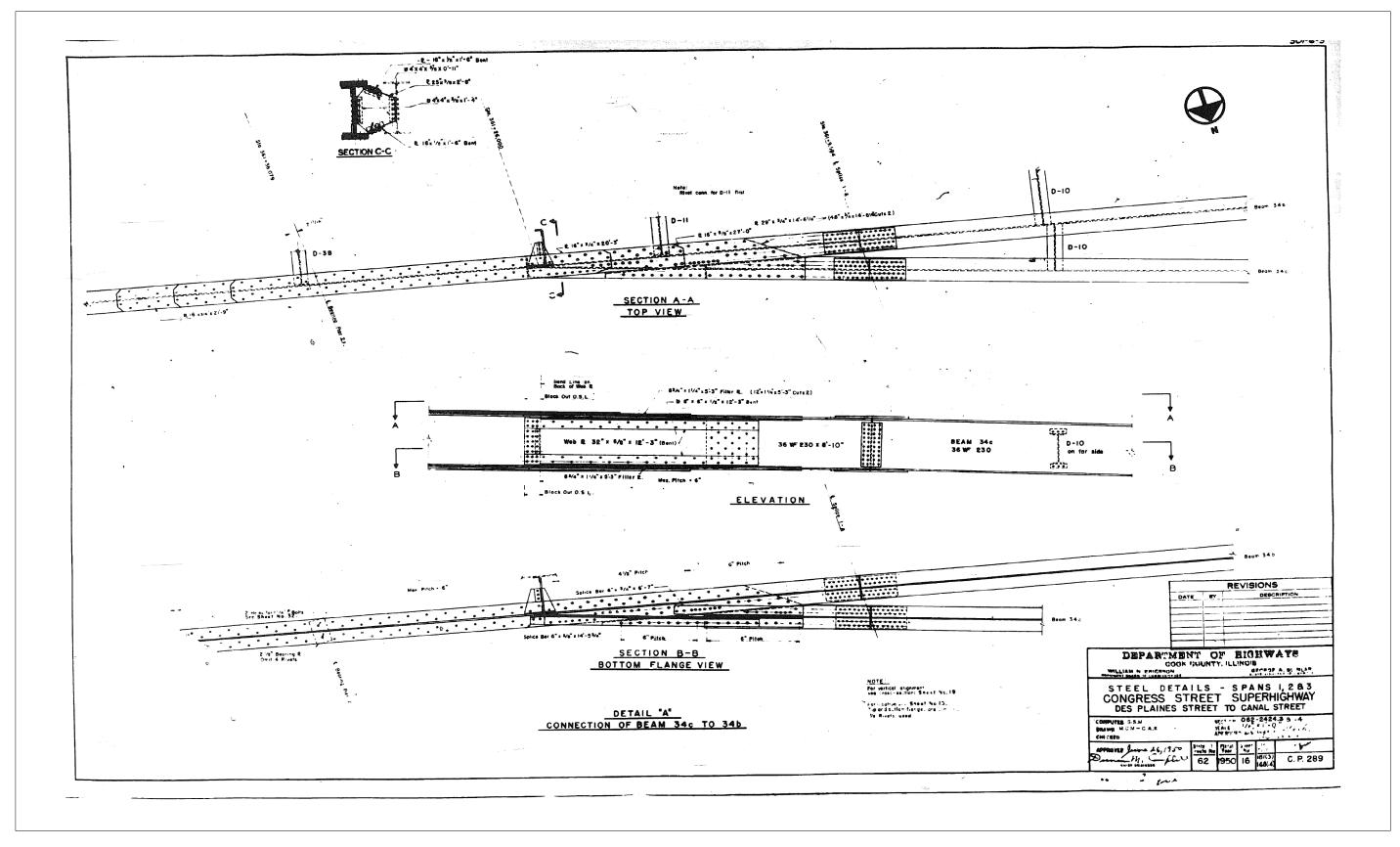


5		ı
	PARSONS	
5	PARSONS BRINCK <b>ER</b> HOFF	F
2		ı

	user name = pateid	DESIGNED -	REVISED -	
		CHECKED -	REVISED -	
F	PLOT SCALE = N.T.S.	DRAWN - DCP	REVISED -	
	PLOT DATE = 3/23/2016	CHECKED - JIG	REVISED -	

STATE OF ILLINOIS					
DEPARTMENT OF TRANSPORTATION					

EXISTING PLANS	F.A.I. RTE.	SECTION	COUNTY	TOTAL SHEETS	SHEE NO.
	90/94/290	2014-004 R&B (WB)	COOK	706	437
STRUCTURE NO. 010-0401			CONTRACT	NO. 6	OX78
SHEET NO. 15 OF 194 SHEETS		ILLINOIS FED. A	D PROJECT		

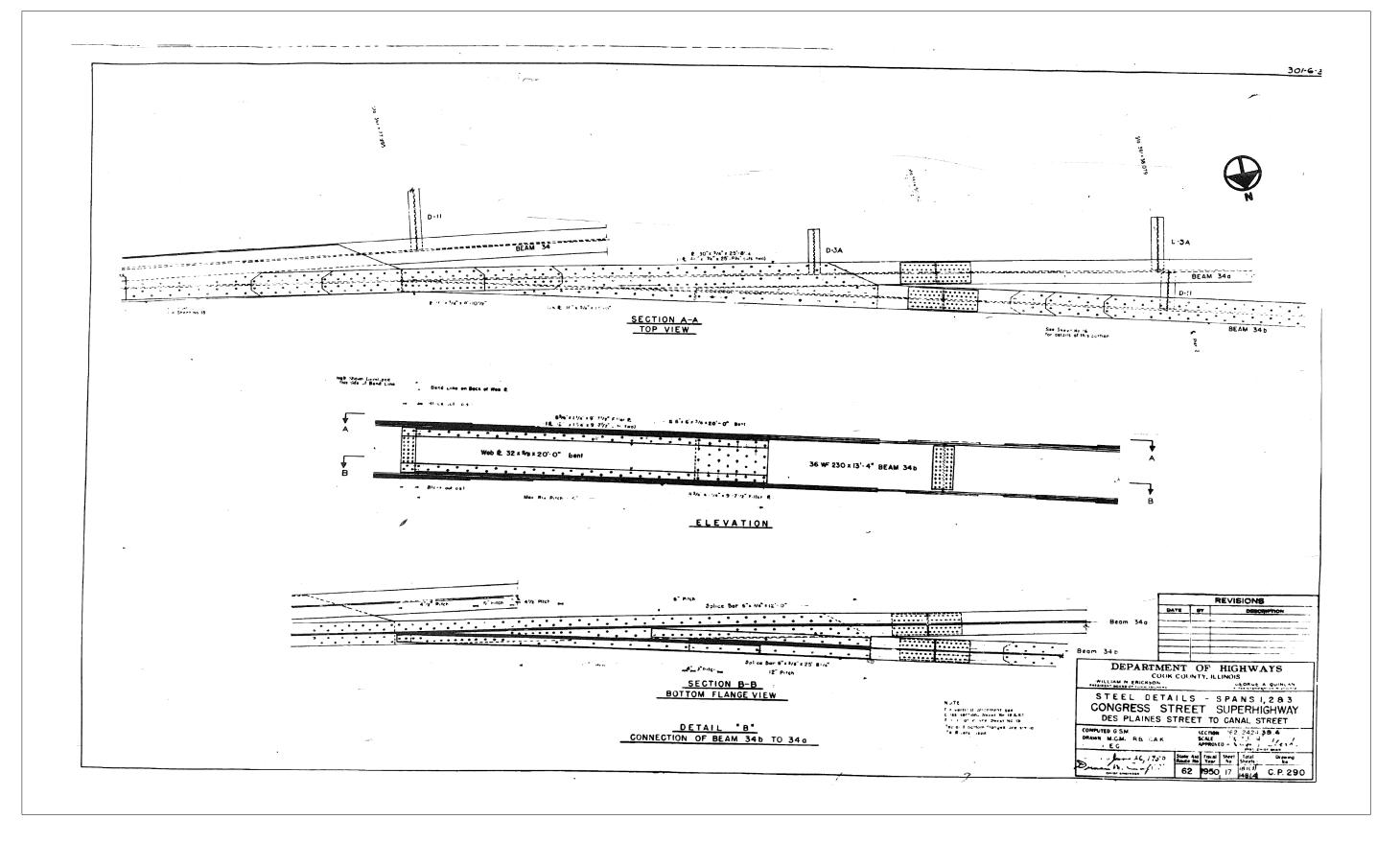


אטט זטרט	<b>P</b> ARSONS BRINCK <b>ER</b> HOFF
1001	BRINCKERHOFF

	USER NAME = pateId	DESIGNED -	REVISED -	
		CHECKED -	REVISED -	
F	PLOT SCALE = N.T.S.	DRAWN - DCP	REVISED -	
-	PLOT DATE = 3/23/2016	CHECKED - JIG	REVISED -	

STATE OF ILLINOIS				
DEPARTMENT OF TRANSPORTATION				

EXISTING PLANS	F.A.I. RTE.	SECTION	COUNTY	TOTAL SHEETS	
STRUCTURE NO. 016-0461		2014-004 R&B (WB)	COOK	706	
31NUCTURE NO. 010-0401			CONTRACT	NO. 6	SOX
SHEET NO. 16 OF 194 SHEETS		ILLINOIS FED. AI	D PROJECT		



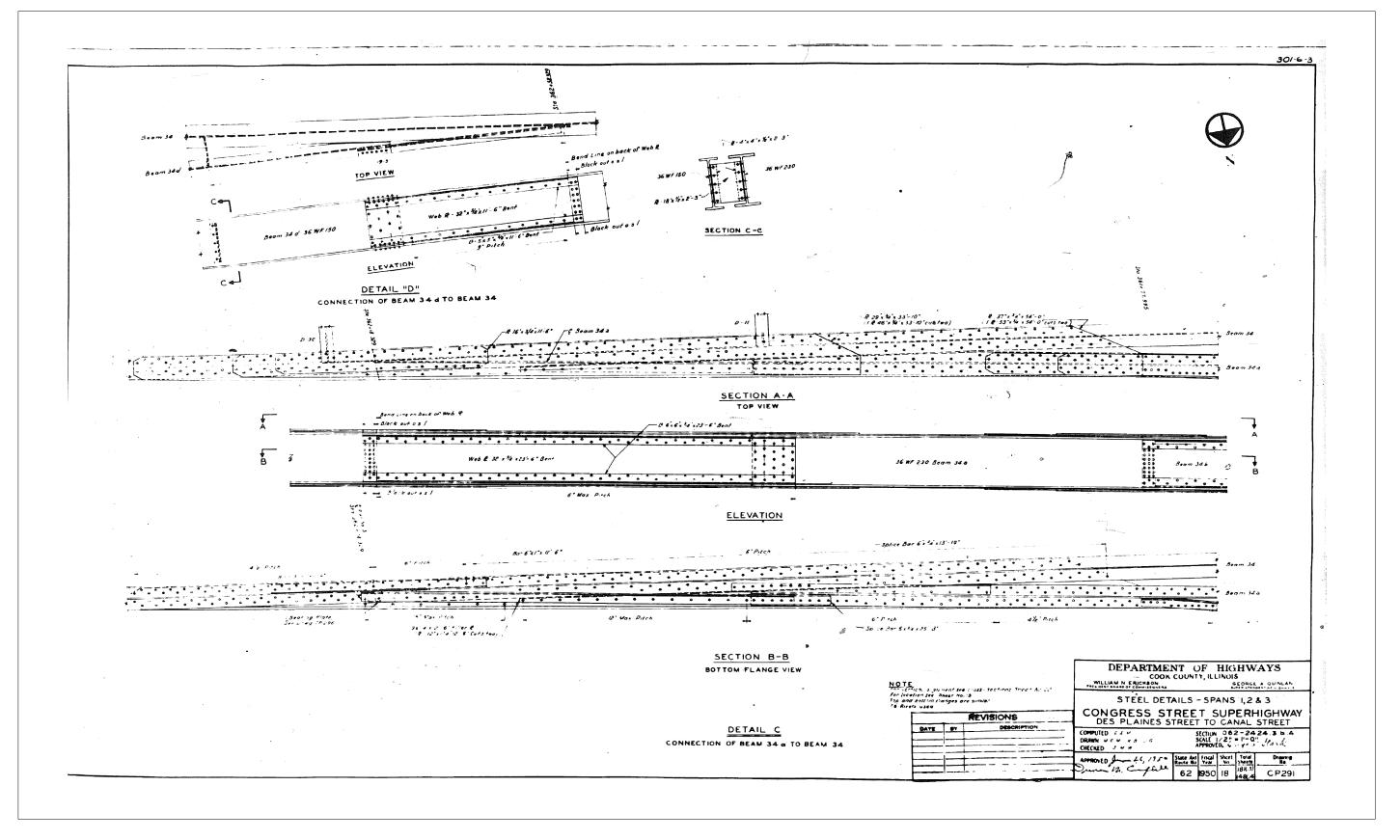
5		١
	PARSONS	Г
	PARSONS BRINCK <b>ER</b> HOFF	
?		ı

	USER NAME = pateId	DESIGNED -	REVISED -	
		CHECKED -	REVISED -	
F	PLOT SCALE = N.T.S.	DRAWN - DCP	REVISED -	
-	PLOT DATE = 3/23/2016	CHECKED - JIG	REVISED -	

STATE OF ILLINOIS	
DEPARTMENT OF TRANSPORTATI	ON

EXISTING PLANS	F.A.I. RTE.	SECTION		COUNTY	TOTAL SHEETS	SHE
TRUCTURE NO. 016-0461	90/94/290	2014-004 R&B	(WB)	COOK	706	43
INUCTURE NO. 010-0401				CONTRACT	NO. 6	50X.
EET NO. 17 OF 194 SHEETS		ILLINOIS	FED. AID	PROJECT		

STF




5		Г
	PARSONS	Г
2	PARSONS BRINCKERHOFF	Г
?		П

	user name = pateld	DESIGNED -	REVISED -	
		CHECKED -	REVISED -	
F	PLOT SCALE = N.T.S.	DRAWN - DCP	REVISED -	
	PLOT DATE = 3/23/2016	CHECKED - JIG	REVISED -	

STATE OF ILLINOIS	
DEPARTMENT OF TRANSPORTATION	

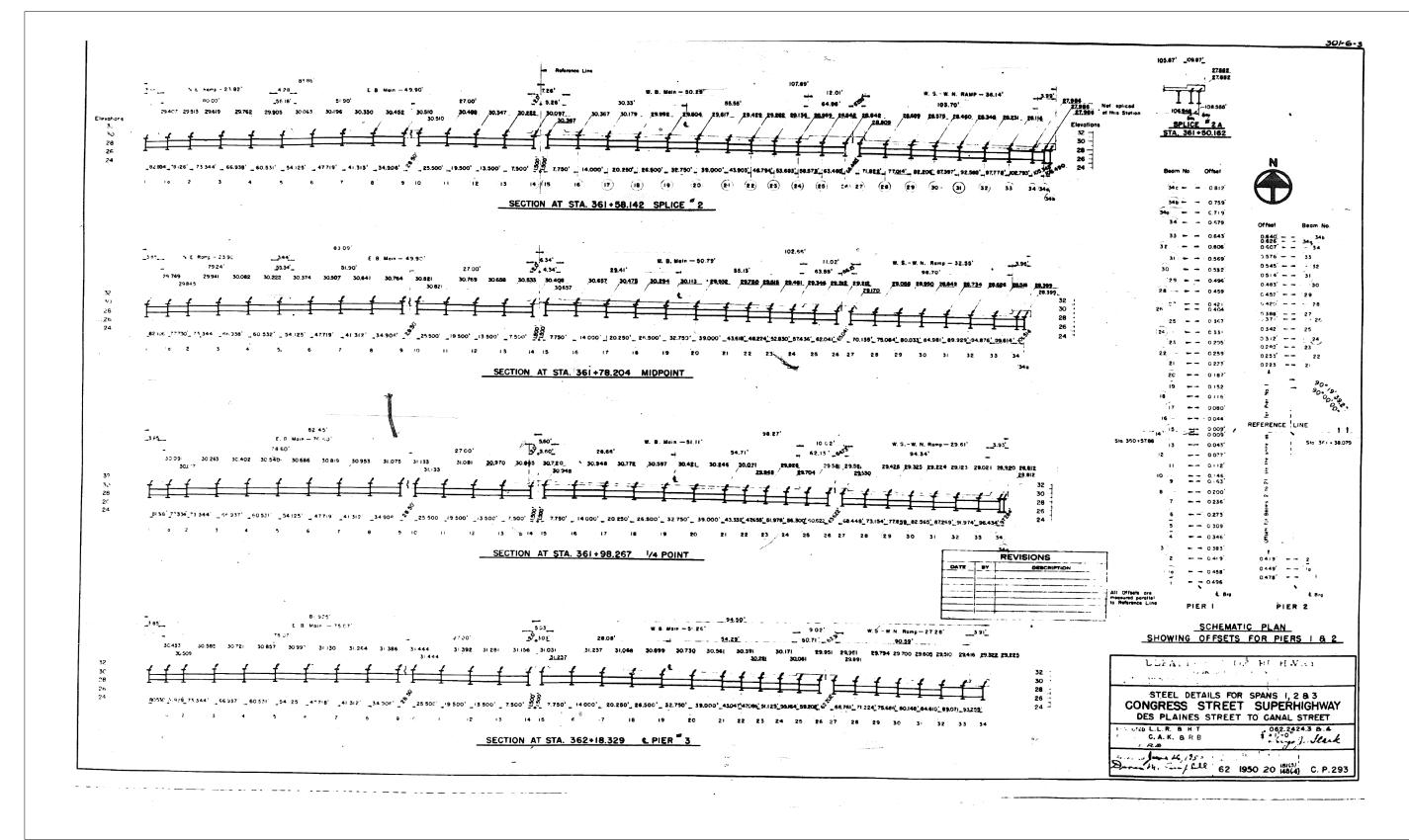
EXISTING PLANS	F.A.I. RTE.	SECTION	COUNTY	TOTAL SHEETS	SHEET NO.
	90/94/290	2014-004 R&B (WB)	COOK	706	440
STRUCTURE NO. 016-0461			CONTRACT	NO. 6	OX78
SHEET NO. 18 OF 194 SHEETS		ILLINOIS FED.	AID PROJECT		



	USER NAME =	pateld	DESIGNED -	REVISED -
			CHECKED -	REVISED -
FF	PLOT SCALE =	N.T.S.	DRAWN - DCP	REVISED -
-	PLOT DATE =	3/23/2016	CHECKED - JIG	REVISED -

STATE OF ILLINOIS					
DEPARTMENT O	F TRANSPORTATION				


EXISTING PLANS STRUCTURE NO. 016–0461	F.A.I. RTE.	SECTION	COUNTY	TOTAL SHEETS	SHEET NO.
	90/94/290	2014-004 R&B (WB	COOK	706	441
31NUCTURE NO. 010-0401			CONTRACT	NO. 6	OX78
SHEET NO. 19 OF 194 SHEETS		ILLINOIS FED	AID PROJECT		



	user name = pateId	DESIGNED -	REVISED -	
		CHECKED -	REVISED -	
F	PLOT SCALE = N.T.S.	DRAWN - DCP	REVISED -	
-	PLOT DATE = 3/23/2016	CHECKED - JIG	REVISED -	

STATE	OF ILLINOIS	
DEPARTMENT	OF TRANSPORTAT	ION

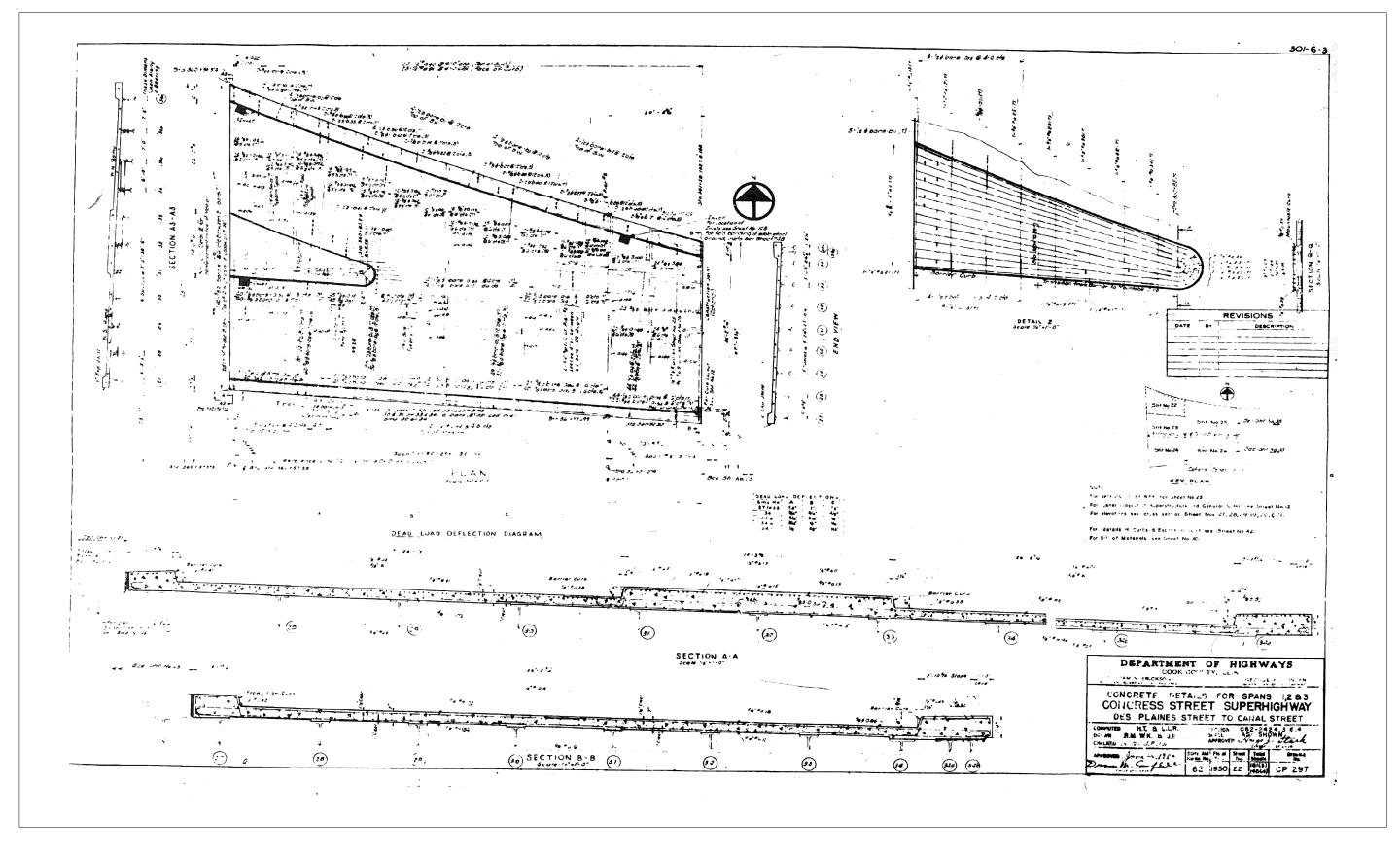
EXISTING PLANS STRUCTURE NO. 016-0461	F.A.I. RTE.	SECTION		COUNTY	TOTAL SHEETS	SHEET NO.
	90/94/290	2014-004 R&B	(WB)	COOK	706	442
31NUCTURE NO. 010-0401				CONTRACT	NO. 6	OX78
SHEET NO. 20 OF 194 SHEETS		ILLINOIS	FED. AI	D PROJECT		



USER NAME = pateId	DESIGNED -	REVISED -
	CHECKED -	REVISED -
PLOT SCALE = N.T.S.	DRAWN - DCP	REVISED -
PLOT DATE = 3/23/2016	CHECKED - JIG	REVISED -

STATE	OF ILLINOIS
DEPARTMENT O	F TRANSPORTATION

EXISTING PLANS	F.A.I. RTE.	SECTION	COUNTY	TOTAL SHEETS	SHEE NO.
STRUCTURE NO. 016-0461	90/94/290	2014-004 R&B (WB)	соок	706	443
STRUCTURE NO. 010-0401			CONTRACT	NO. (	50X7
SHEET NO. 21 OF 194 SHEETS		ILLINOIS FED.	AID PROJECT		

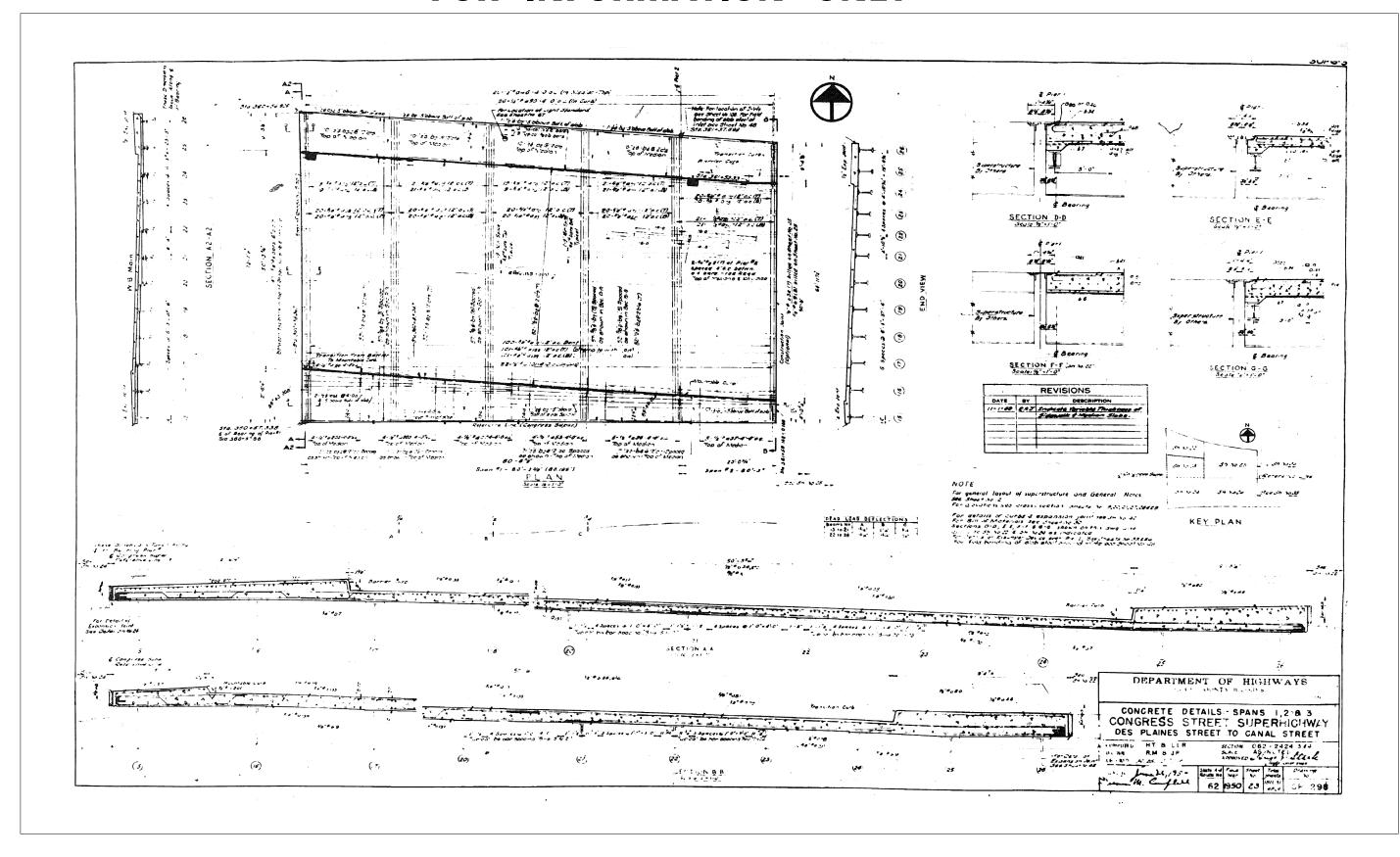


5	
	PARSONS
9	RDINCKEDHOEE
	<b>P</b> ARSONS BRINCK <b>ER</b> HOFF

	user name = pateld	DESIGNED -	REVISED -	
SONS		CHECKED -	REVISED -	
CKERHOFF	PLOT SCALE = N.T.S.	DRAWN - DCP	REVISED -	
0.1220	PLOT DATE = 3/23/2016	CHECKED - JIG	REVISED -	

STATE OF ILLINOIS
DEPARTMENT OF TRANSPORTATION

EXISTING PLANS	F.A.I. RTE.	SECTION	COUNTY	TOTAL SHEETS	SHEE NO.
STRUCTURE NO. 016-0461	90/94/290	2014-004 R&B (WB)	COOK	706	444
STRUCTURE NU. 010-0461			CONTRACT	NO. 6	50X78
SHEET NO. 22 OF 194 SHEETS		ILLINOIS FED. A	D PROJECT		

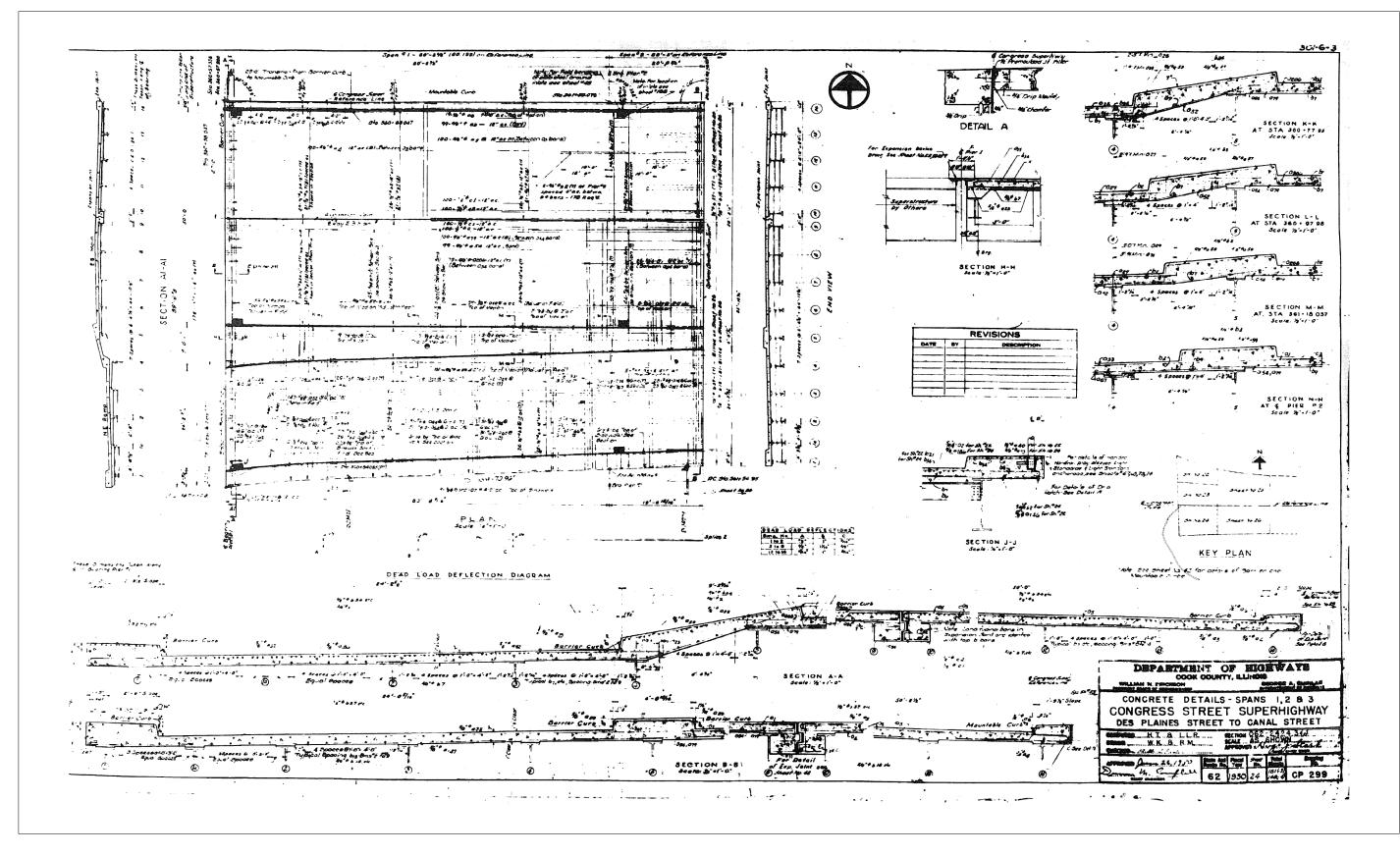


PARSONS BRINCK <b>ER</b> HOFI
----------------------------------

	USER NAME = pateid	DESIGNED -	REVISED -
		CHECKED -	REVISED -
OFF	PLOT SCALE = N.T.S.	DRAWN - DCP	REVISED -
	PLOT DATE = 3/23/2016	CHECKED - JIG	REVISED -

STATE OF ILLINOIS	
DEPARTMENT OF TRANSPORTATION	

EXISTING PLANS	F.A.I. RTE.	SECTION	COUNTY	TOTAL SHEETS	SHEET NO.
RUCTURE NO. 016-0461	90/94/290	2014-004 R&B (WB)	COOK	706	445
			CONTRACT	NO. 6	OX78
ET NO. 23 OF 194 SHEETS		ILLINOIS FED. A	D PROJECT		

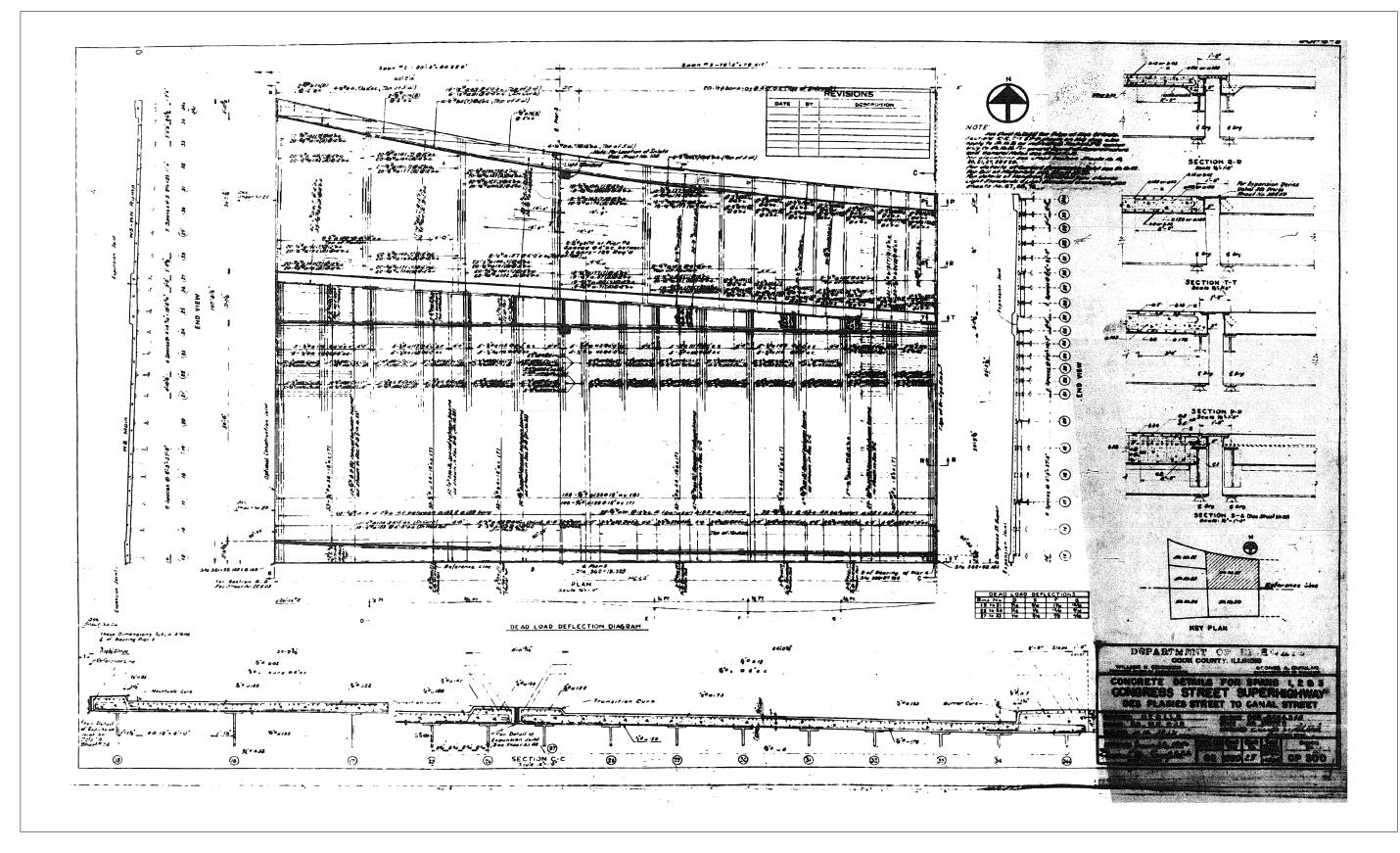


5	
5	PARSONS BRINCKERHOFF
5	DDINOVEDUALE
3	BRINCKERHUFF
7	

	USER NAME =	pateld	DESIGNED -	REVISED -
			CHECKED -	REVISED -
FF	PLOT SCALE =	N.T.S.	DRAWN - DCP	REVISED -
	PLOT DATE =	3/23/2016	CHECKED - JIG	REVISED -

STATE OF ILLINOIS	
DEPARTMENT OF TRANSPORTATION	

EXISTING PLANS	F.A.I. RTE.	SECTION		COUNTY	TOTAL SHEETS	SHEE NO.
RUCTURE NO. 016-0461	90/94/290	2014-004 R&B	(WB)	соок	706	446
10CTORE NO. 010-0401				CONTRACT	NO. 6	50X7
T NO. 24 OF 194 SHEETS		ILLINOIS	FED. AII	PROJECT		



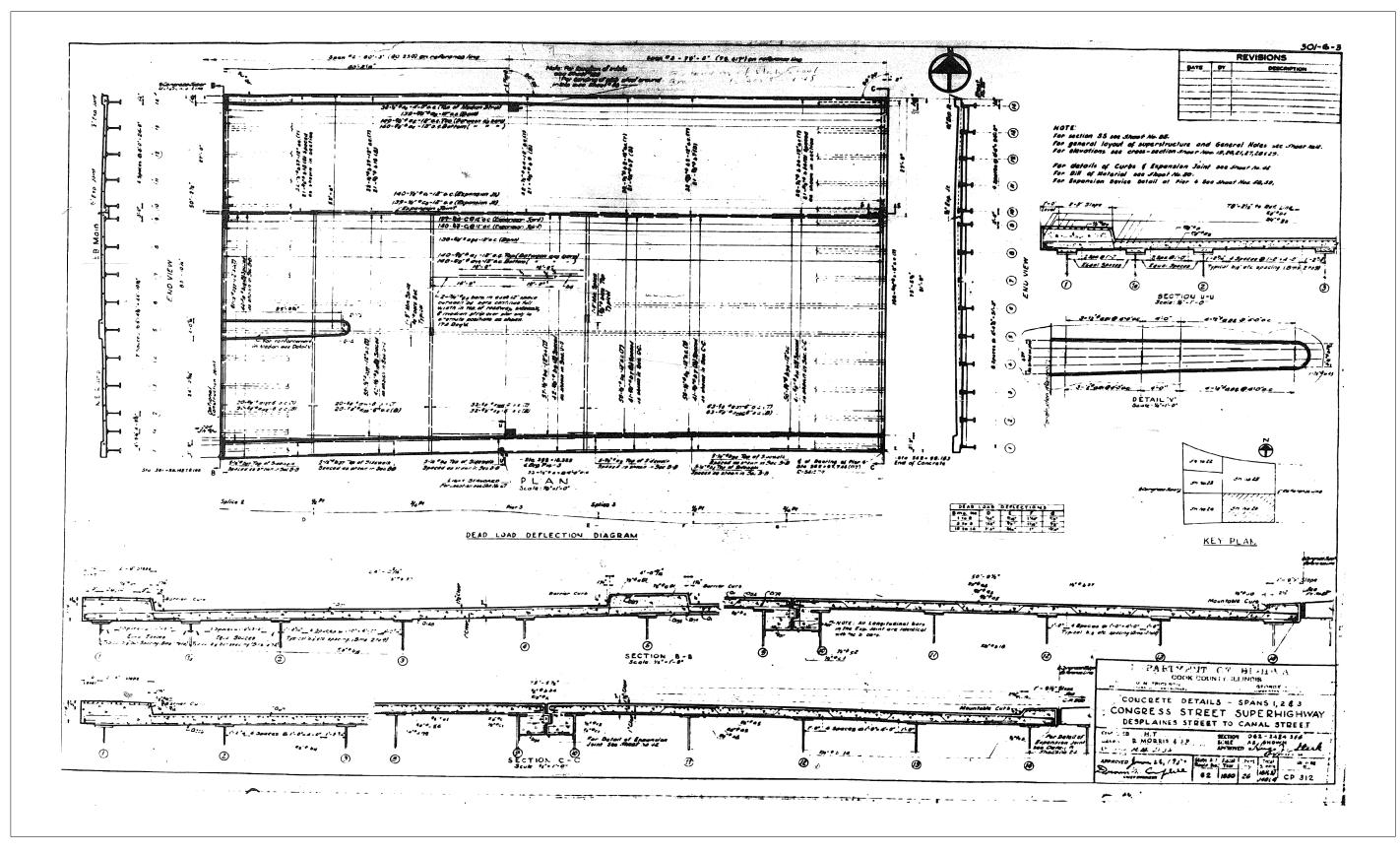
אטט זטרט	<b>P</b> ARSONS BRINCK <b>ER</b> HOFF
1001	BRINCKERHOFF

	USER NAME = p	pateld	DESIGNED	=		REVISED	-	
			CHECKED	-		REVISED	-	
FF	PLOT SCALE = N	I.T.S.	DRAWN	-	DCP	REVISED	-	
-	PLOT DATE = 3	3/23/2016	CHECKED	-	JIG	REVISED	-	

STATE OF ILLINOIS					
DEPARTMENT OF TRANSPORTATION					

EXISTING PLANS	RTE. SE		
STRUCTURE NO. 016–0461	94/290	2014-004 R	
31110C1011L 140. 010-0401			
SHEET NO. 25 OF 194 SHEETS		ILLI	

		ILLINOIS	I LU.	A10	TINOULGT		
		TI I TNOTS	EED	ATD	PROJECT		
					CONTRACT	NO. 6	SOX7
90/94/290	2014-00	4 R&B	(WB)		COOK	706	44
RTE.	SE	CTION			COUNTY	SHEETS	NO




PARSONS BRINCKERHOFF

	user name = pateId	DESIGNED -	REVISED -
		CHECKED -	REVISED -
F	PLOT SCALE = N.T.S.	DRAWN - DCP	REVISED -
	PLOT DATE = 3/23/2016	CHECKED - JIG	REVISED -

STATE OF ILLINOIS	
DEPARTMENT OF TRANSPORTA	ATION

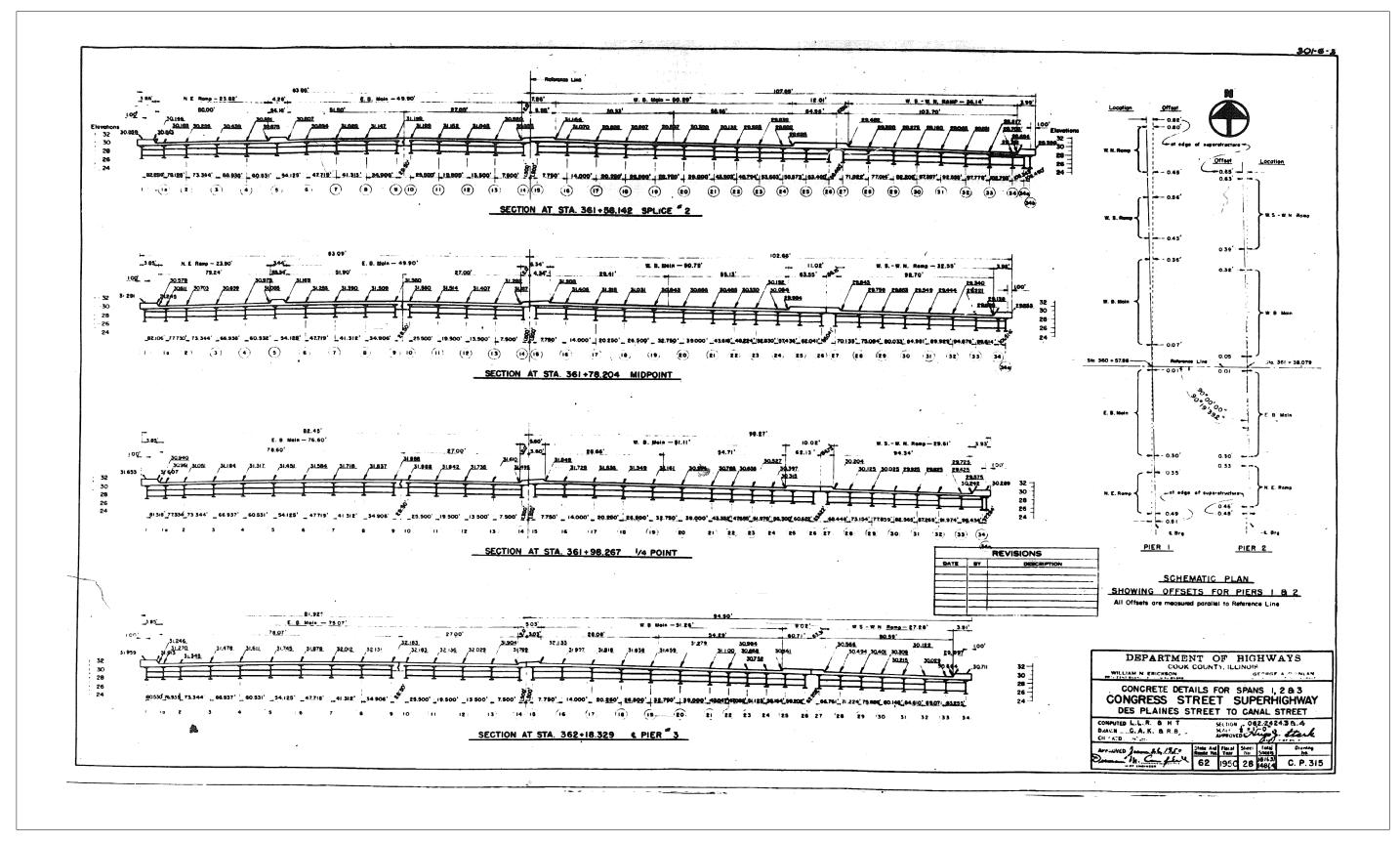
EXISTING PLANS STRUCTURE NO. 016–0461		SECTION
		2014-004 R&B
SHEET NO. 26 OF 194 SHEETS		ILLINOIS



	user name = pateId	DESIGNED -	REVISED -	
		CHECKED -	REVISED -	
F	PLOT SCALE = N.T.S.	DRAWN - DCP	REVISED -	
-	PLOT DATE = 3/23/2016	CHECKED - JIG	REVISED -	

STAT	E OI	F ILLINOIS
DEPARTMENT	0F	TRANSPORTATION

EXISTING PLANS	F.A.I. RTE.	SECTION		COUNTY	TOTAL SHEETS	SHE
STRUCTURE NO. 016-0461	90/94/290	2014-004 R&B	(WB)	COOK	706	44
51RUCTURE NU. 010-0401				CONTRACT	NO. 6	50X7
SHEET NO. 27 OF 194 SHEETS		ILLINOIS	FED. AII	PROJECT		

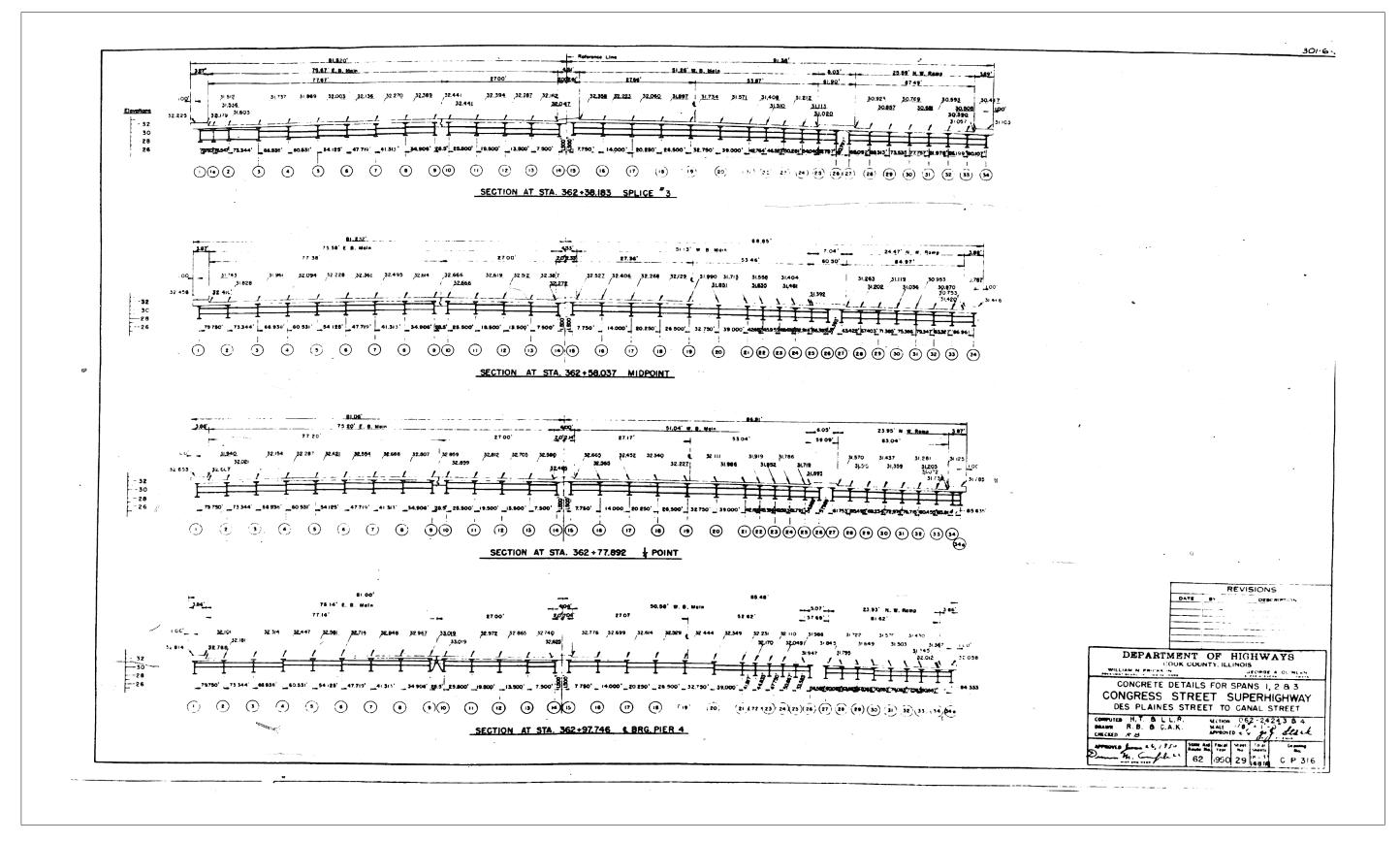


	L
<b>PARSONS</b>	
<b>BRINCKERHOFF</b>	F
	F

	USER NAME = pateId	DESIGNED -	REVISED -	
		CHECKED -	REVISED -	
F	PLOT SCALE = N.T.S.	DRAWN - DCP	REVISED -	
-	PLOT DATE = 3/23/2016	CHECKED - JIG	REVISED -	

STATE OF ILLINOIS	
DEPARTMENT OF TRANSPORTATION	

EXISTING PLANS	F.A.I. RTE.	SECTION		COUNTY	TOTAL SHEETS	SHE
STRUCTURE NO. 016-0461	90/94/290	2014-004 R&B (	(WB)	COOK	706	45
51RUCTURE NU. 010-0401				CONTRACT	NO. 6	50X7
SHEET NO. 28 OF 194 SHEETS		ILLINOIS	FED. AII	PROJECT		

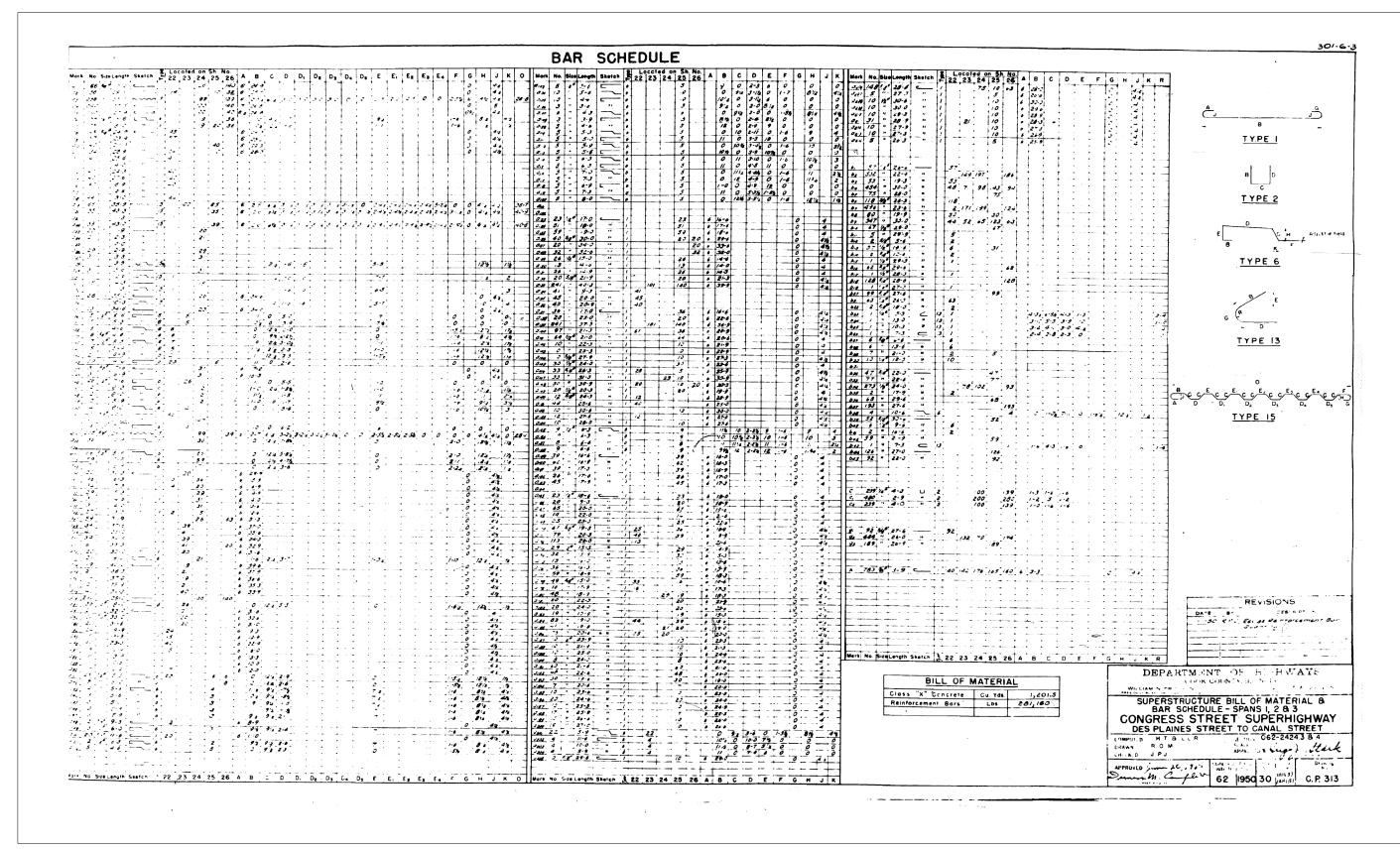


ı		L
ı	PARSONS	
ı	<b>BRINCKERHOFF</b>	ш
1		-

	USER NAME = pateId	DESIGNED -	REVISED -	
		CHECKED -	REVISED -	
F	PLOT SCALE = N.T.S.	DRAWN - DCP	REVISED -	
-	PLOT DATE = 3/23/2016	CHECKED - JIG	REVISED -	

STATE OF ILLINOIS	
DEPARTMENT OF TRANSPORTATION	

EXISTING PLANS	F.A.I. RTE.	SECTION		COUNTY	TOTAL SHEETS	SHE
UCTURE NO. 016-0461	90/94/290	2014-004 R&B	(WB)	соок	706	45
				CONTRACT	NO. 6	50X7
T NO. 29 OF 194 SHEETS		ILLINOIS	FED. AII	PROJECT		

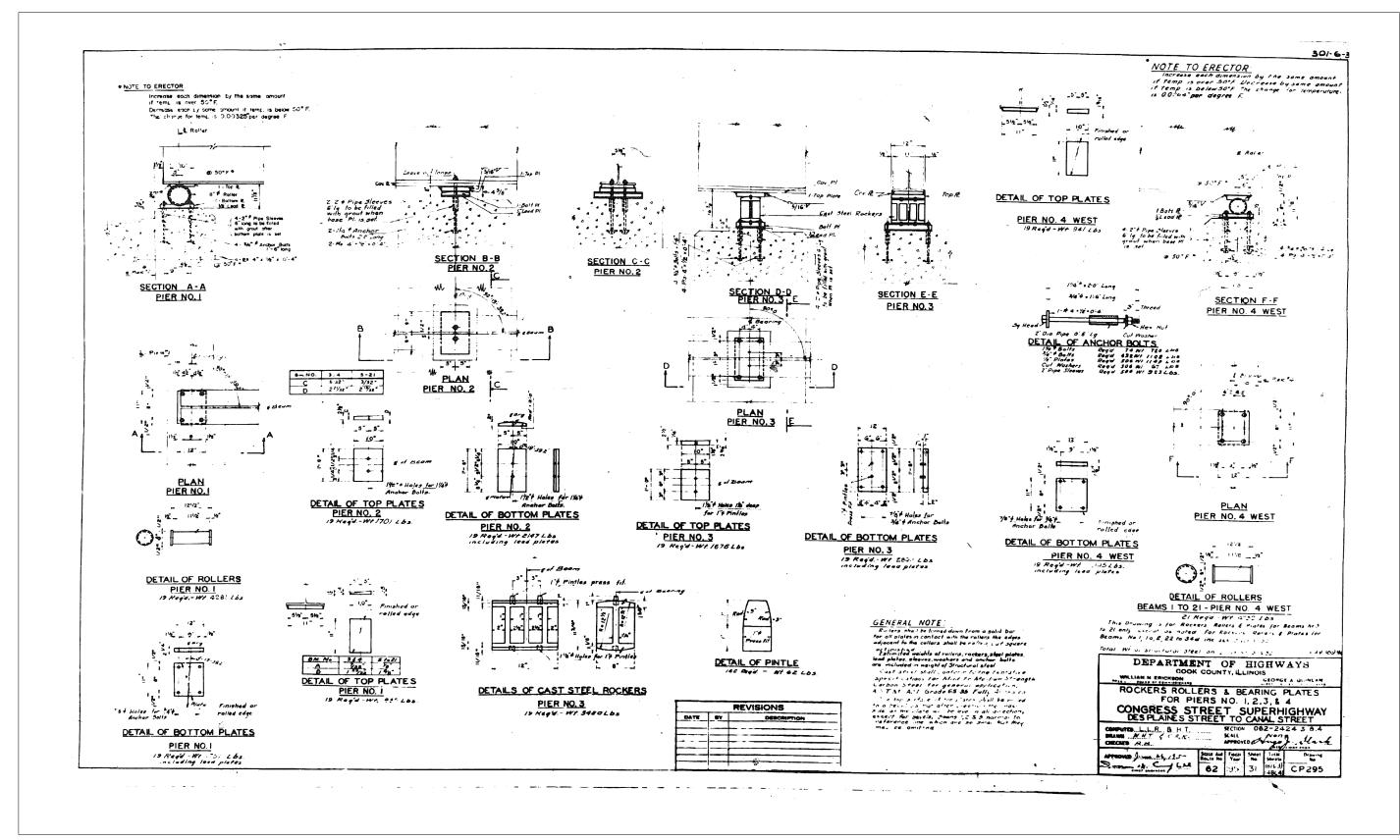


	<b>PARSONS</b>	ľ
	<b>BRINCKERHOFF</b>	Г
:		Г

	USER NAME = pateld	DESIGNED -	REVISED -
		CHECKED -	REVISED -
F	PLOT SCALE = N.T.S.	DRAWN - DCP	REVISED -
	PLOT DATE = 3/23/2016	CHECKED - JIG	REVISED -

STATE OF ILLINOIS	
DEPARTMENT OF TRANSPORTATION	N

EXISTING PLANS	F.A.I. RTE.	SECTION		COUNTY	TOTAL SHEETS	SH N
TRUCTURE NO. 016-0461	90/94/290	2014-004 R&B (	(WB)	соок	706	4
IKUCTURE NO. 016-0461				CONTRACT	NO. 6	OX
EET NO. 30 OF 194 SHEETS		ILLINOIS	FED. AID	PROJECT		

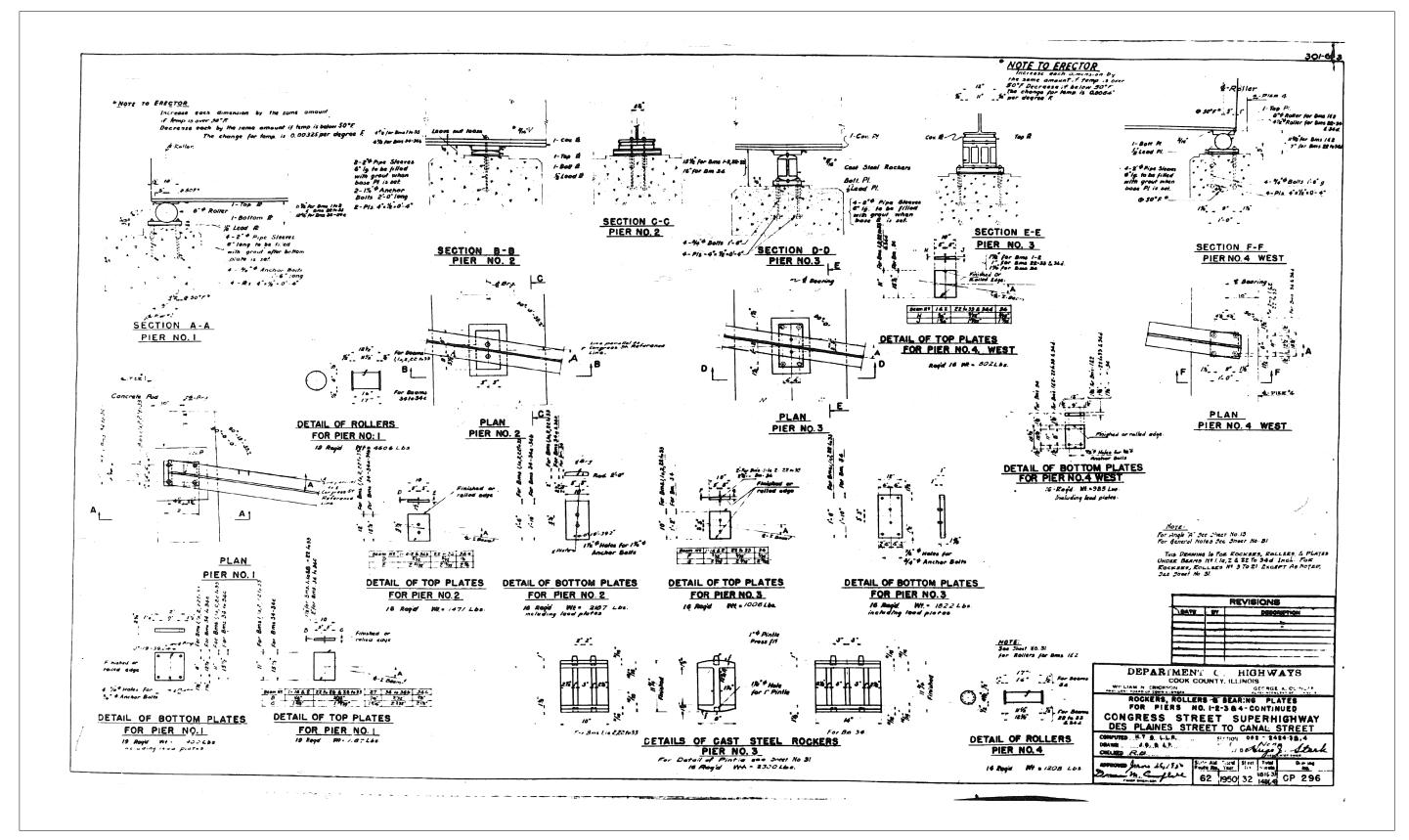


6		ľ
	PARSONS	Г
9	PARSONS BRINCK <b>ER</b> HOFF	h
,	DHINGKERIIGEE	H

	USER NAME = pateId	DESIGNED -	REVISED -
		CHECKED -	REVISED -
F	PLOT SCALE = N.T.S.	DRAWN - DCP	REVISED -
'	PLOT DATE = 3/23/2016	CHECKED - JIG	REVISED -

STATI	E OI	F ILLINOIS
DEPARTMENT	OF	TRANSPORTATION

EXISTING PLANS STRUCTURE NO. 016–0461		SECTION	COUNTY	TOTAL SHEETS	SHEE NO.
		2014-004 R&B (WB)	соок	706	453
			CONTRACT	NO. 6	50X78
SHEET NO. 31 OF 194 SHEETS		ILLINOIS FED. A	ID PROJECT		



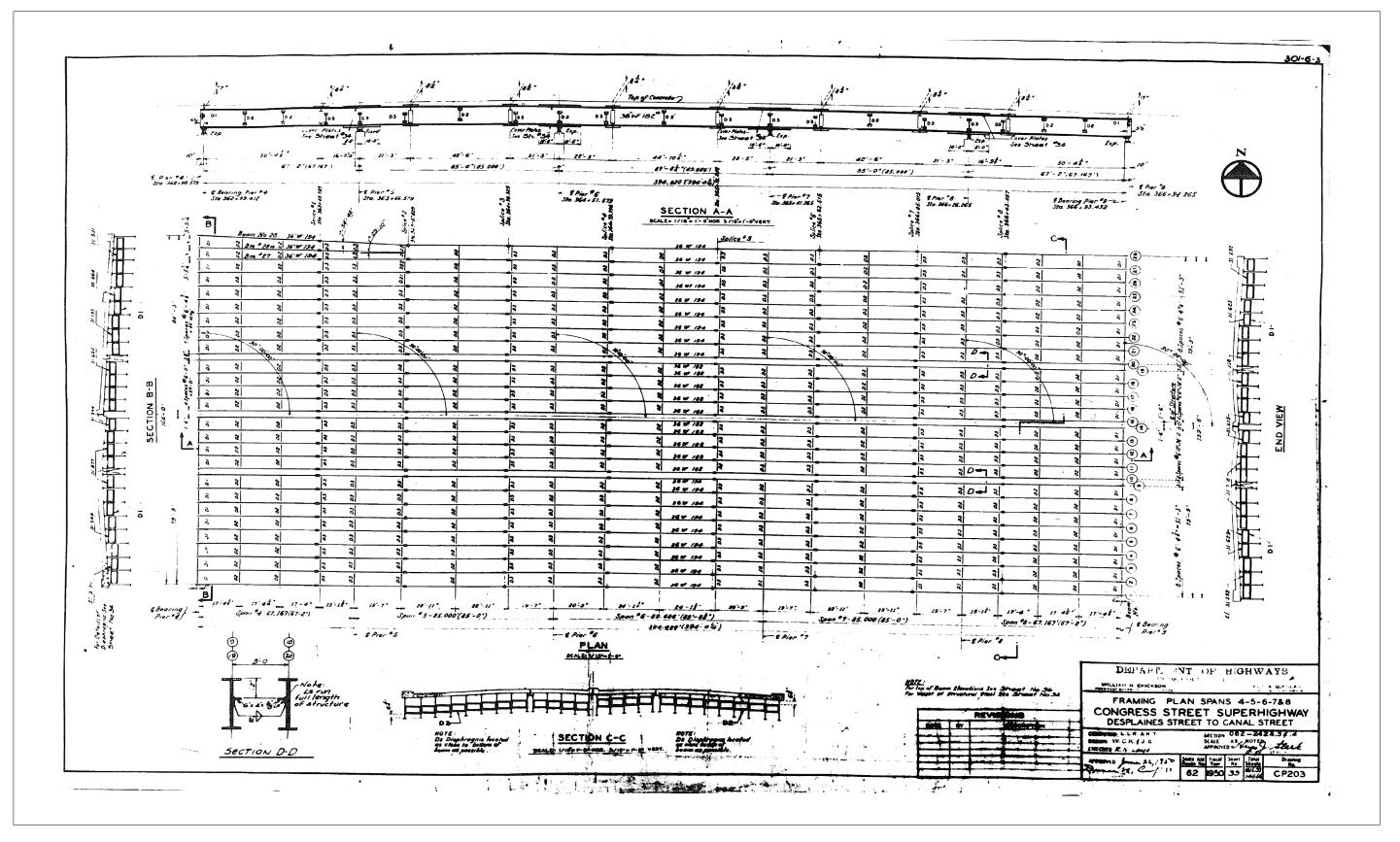
**PARSONS** BRINCKERHOFF

	USER NAME = pateId	DESIGNED -	REVISED -	
		CHECKED -	REVISED -	
F	PLOT SCALE = N.T.S.	DRAWN - DCP	REVISED -	
	PLOT DATE = 3/23/2016	CHECKED - JIG	REVISED -	

STATE OF ILLINOIS **DEPARTMENT OF TRANSPORTATION** 

EXISTING PLANS STRUCTURE NO. 016-0461		SE	CTION			(
		2014-00	4 R&B	(WB)		
31NUCTURE 140. 010-0401					Т	С
SHEET NO. 32 OF 194 SHEETS			ILLINOIS	FED.	AID	PR

COOK 706 454 CONTRACT NO. 60X78

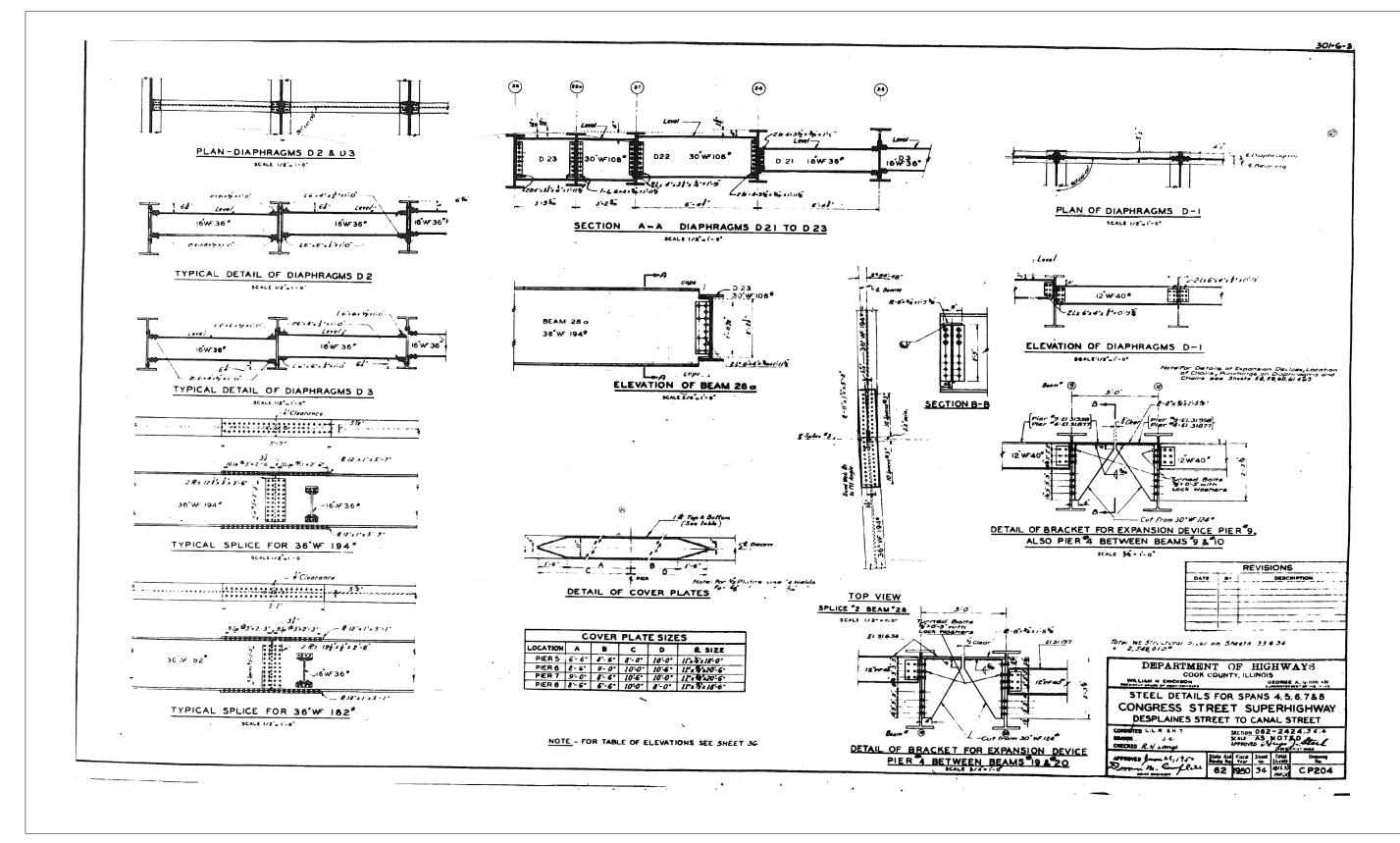


:	PARSONS BRINCK <b>ER</b> HOFF
?	DADOONO
1	PARSONS
;	
:	RRINCKERHOEE
1	DIMINUTERIOR

	USER NAME = pateId	DESIGNED -	REVISED -	
		CHECKED -	REVISED -	
F	PLOT SCALE = N.T.S.	DRAWN - DCP	REVISED -	
-	PLOT DATE = 3/23/2016	CHECKED - JIG	REVISED -	

STATE OF ILLINOIS	
DEPARTMENT OF TRANSPORTATION	N

EXISTING PLANS	F.A.I. RTE.	SECTION	COUNTY	TOTAL SHEETS	SHEE NO.
CTDUCTURE NO 04C 04C4	90/94/290	2014-004 R&B (WB)	соок	706	455
STRUCTURE NO. 016-0461			CONTRACT	NO.	60X78
SHEET NO. 33 OF 194 SHEETS		ILLINOIS FED.	AID PROJECT		

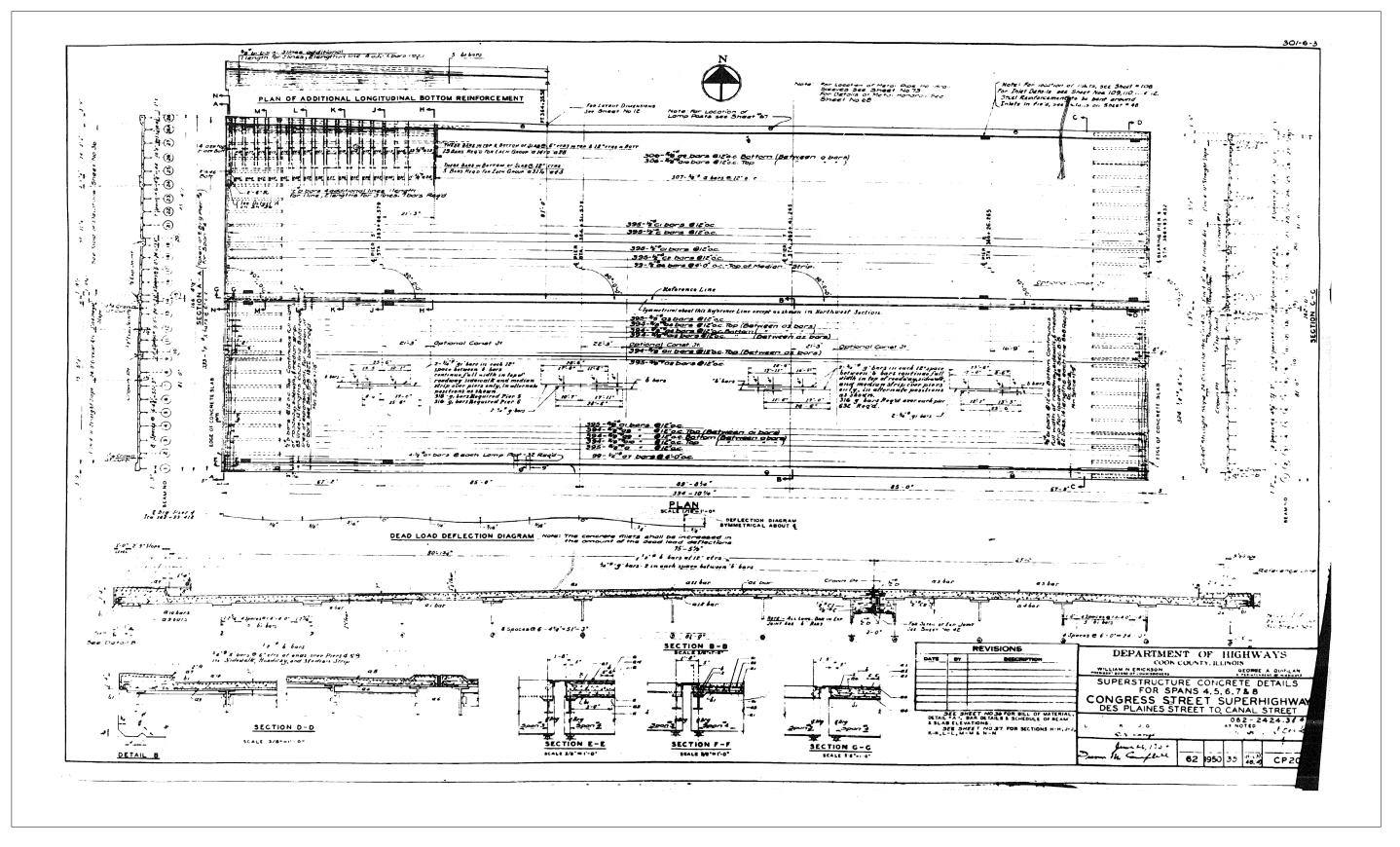


5		ľ
	<i>PARSONS</i>	Г
2	<b>P</b> ARSONS BRINCK <b>ER</b> HOFF	F
9		П

	user name = pateld	DESIGNED -	REVISED -
		CHECKED -	REVISED -
F	PLOT SCALE = N.T.S.	DRAWN - DCP	REVISED -
•	PLOT DATE = 3/23/2016	CHECKED - JIG	REVISED -

STATE OF ILLINOIS	
DEPARTMENT OF TRANSPORTATION	N

EXISTING PLANS		SECTION	COUNTY	TOTAL SHEETS	SHEET NO.
TRUCTURE NO. 016-0461	90/94/290	2014-004 R&B (WB)	COOK	706	456
TINUCIUNE NU. UIU-U4UI			CONTRACT	NO. 6	0X78
HEET NO. 34 OF 194 SHEETS		ILLINOIS FED. AI	D PROJECT		

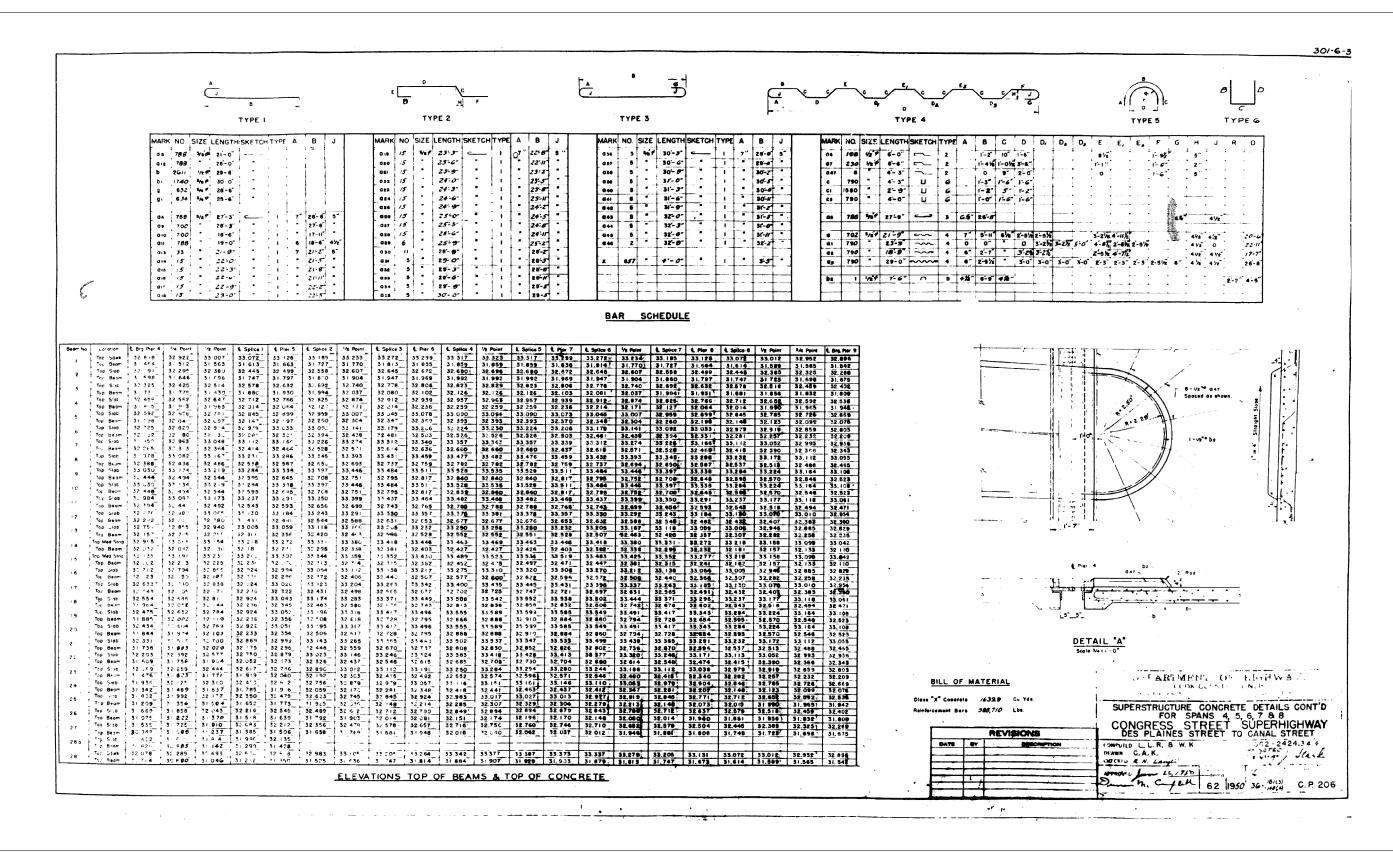


	l
PARSONS	ĺ
<b>BRINCKERHOFF</b>	
	Ī

	USER NAME = pateld	DESIGNED -	REVISED -
		CHECKED -	REVISED -
FF	PLOT SCALE = N.T.S.	DRAWN - DCP	REVISED -
-	PLOT DATE = 3/23/2016	CHECKED - JIG	REVISED -

STAT	OF ILLIN	OIS
DEPARTMENT	OF TRANS	PORTATION

EXISTING PLANS		SECTION		COUNTY	TOTAL SHEETS	SHEET NO.
TRUCTURE NO. 016-0461	90/94/290	2014-004 R&B (	WB)	COOK	706	457
				CONTRACT	NO. 6	0X78
EET NO. 35 OF 194 SHEETS		ILLINOIS	FED. AI	D PROJECT		



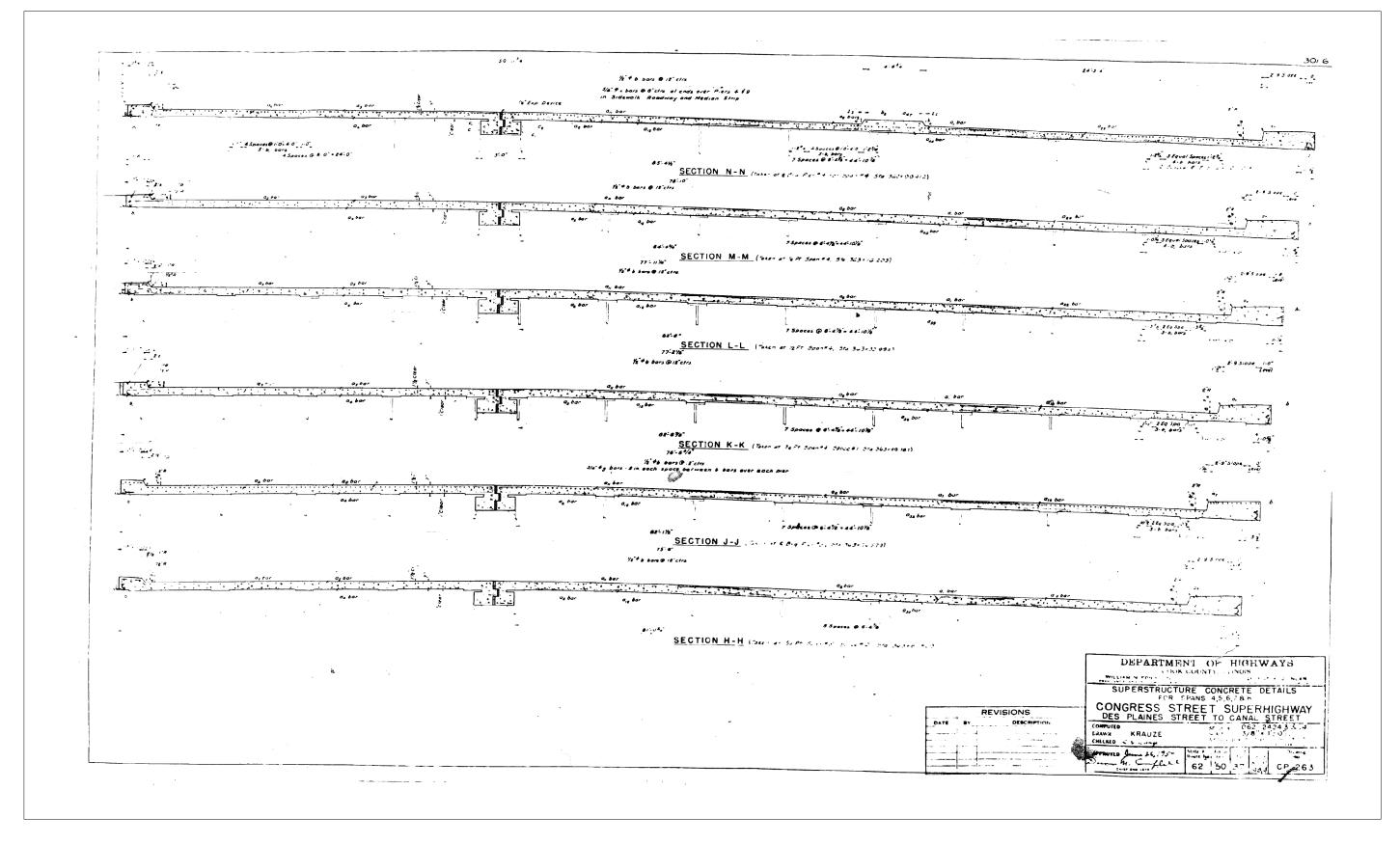
5		U:
	PARSONS BRINCK <b>ER</b> HOFF	
5	BRINCKERHOFF	Ρl
2		Pi

	USER NAME =	pateld	DESIGNED	-		REVISED	-	
			CHECKED	-		REVISED	-	
)FF	PLOT SCALE =	N.T.S.	DRAWN	-	DCP	REVISED	-	
	PLOT DATE =	3/23/2016	CHECKED	-	JIG	REVISED	=	

STATE	OF ILLINOIS	
DEPARTMENT	OF TRANSPORTATION	

EXISTING PLANS STRUCTURE NO. 016-0461		
31110G10HL 140. 010-0401		
SHEET NO 36 OF 194 SHEETS		•

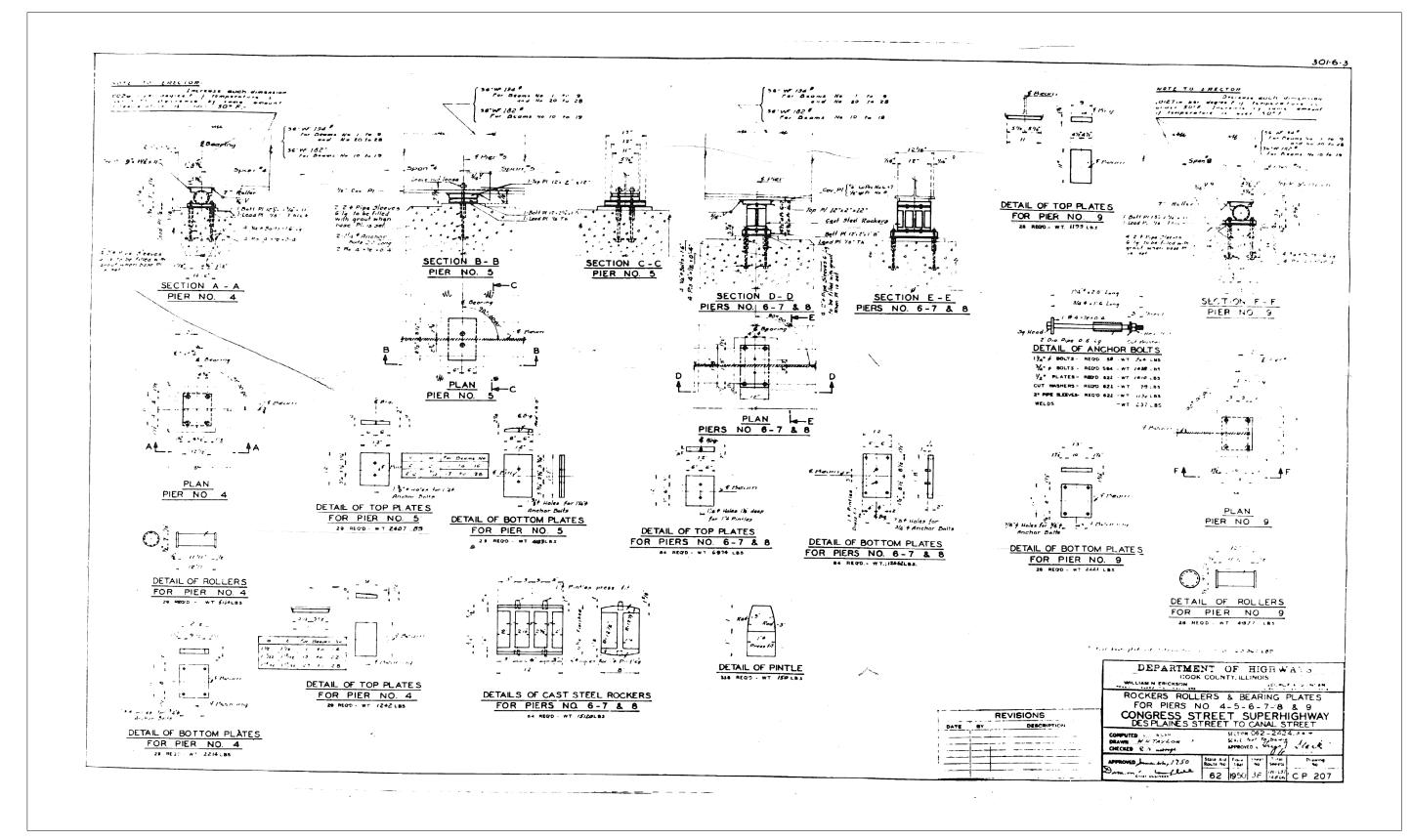
	ILLIN	OIS	FED. A	ID P	ROJECT		
				(	CONTRACT	NO. 6	0X78
90/94/290	2014-004 R8	в	(WB)		COOK	706	458
F.A.I. RTE.	SECTIO	N			COUNTY	SHEETS	NO.



	USER NAME = pateld	DESIGNED -	REVISED -	
		CHECKED -	REVISED -	
)FF	PLOT SCALE = N.T.S.	DRAWN - DCP	REVISED -	
	PLOT DATE = 3/23/2016	CHECKED - JIG	REVISED -	

STATE OF ILLINOIS	
DEPARTMENT OF TRANSPORTATION	

EXISTING PLANS		SECTION		COUNTY	TOTAL SHEETS	SHEET NO.
	90/94/290	2014-004 R&B	(WB)	COOK	706	459
31NUCTURE NO. 010-0401				CONTRACT	NO. 6	0X78
SHEET NO. 37 OF 194 SHEETS		ILLINOIS	FED. AI	D PROJECT		

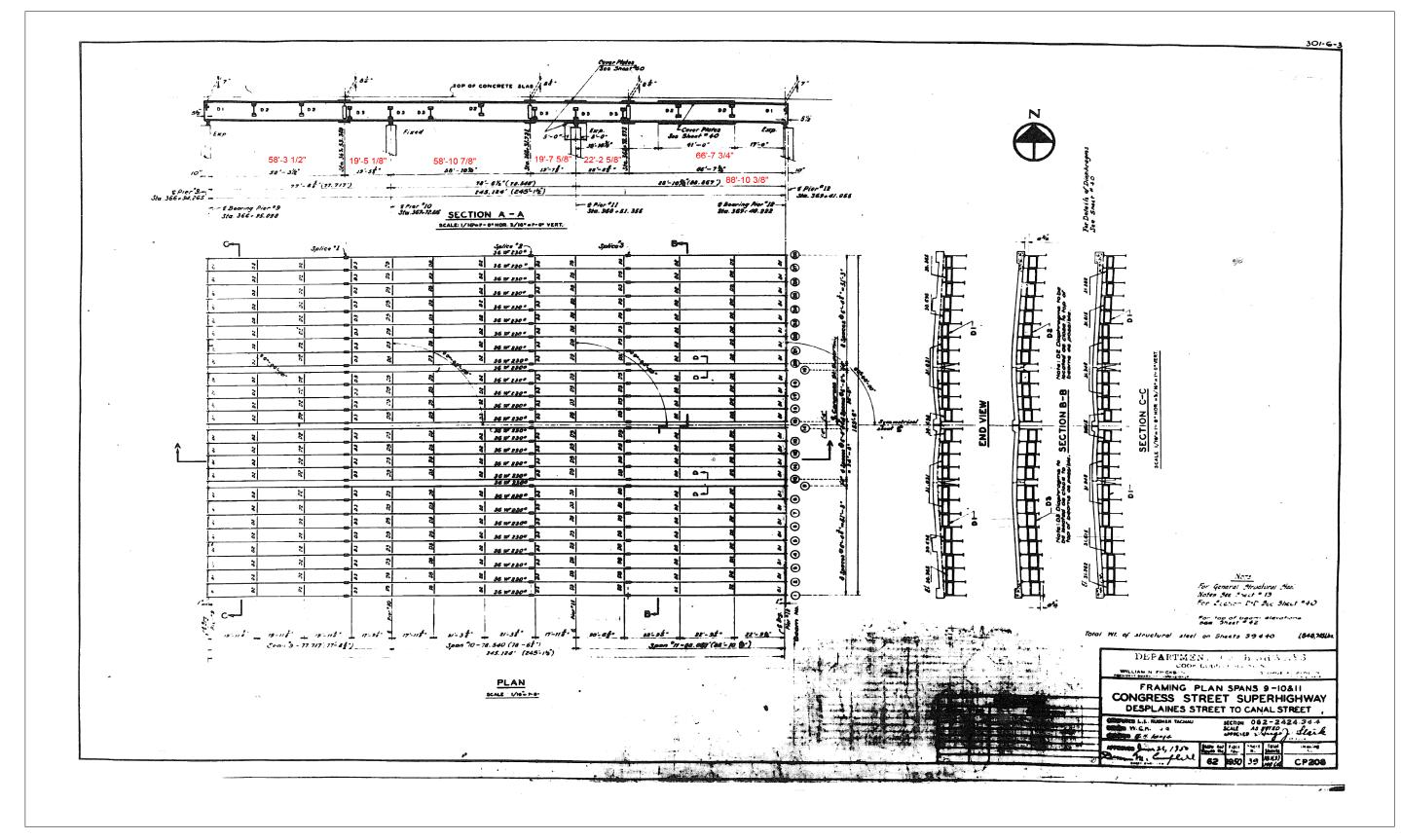


š		U
1-6	PARSONS	
046	<b>P</b> ARSONS BRINCK <b>ER</b> HOFF	Р
9		-

	USER NAME = pateId	DESIGNED -	REVISED -
		CHECKED -	REVISED -
OFF	PLOT SCALE = N.T.S.	DRAWN - DCP	REVISED -
<b>-</b>	PLOT DATE = 3/23/2016	CHECKED - JIG	REVISED -

STATE OF ILLINOIS				
DEPARTMENT OF TRANSPORTATION				

EXISTING PLANS		SECTION	COUNTY	TOTAL SHEETS	SHEET NO.
STRUCTURE NO. 016-0461	90/94/290	2014-004 R&B (WB)	COOK	706	460
110010HE NO. 010-0401			CONTRACT	NO. 6	0X78
HEET NO. 38 OF 194 SHEETS		ILLINOIS FED. AI	D PROJECT		

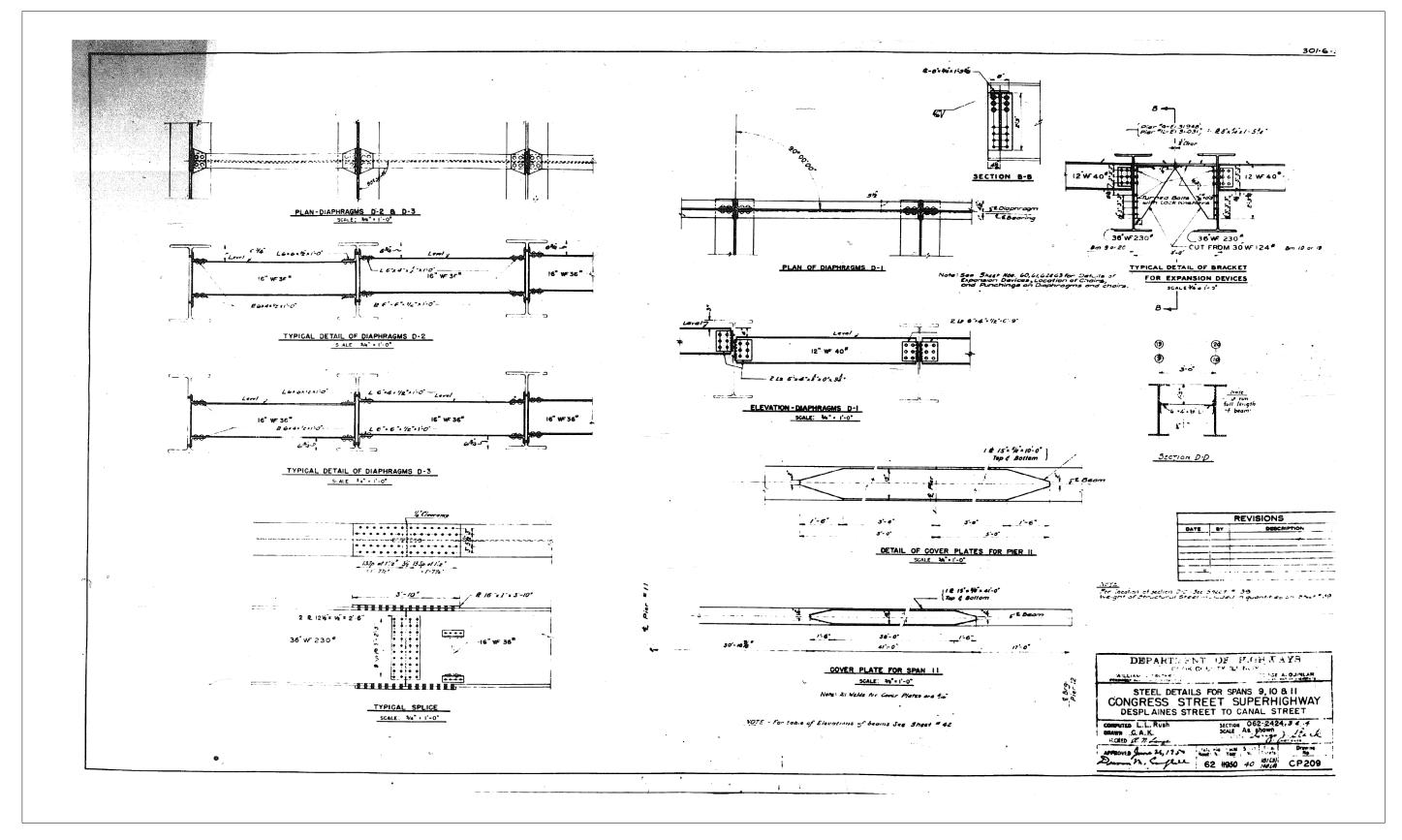


5		ı
	PARSONS	
5	PARSONS BRINCK <b>ER</b> HOFF	F
2		-

	USER NAME = pateId	DESIGNED -	REVISED -	
		CHECKED -	REVISED -	
F	PLOT SCALE = N.T.S.	DRAWN - DCP	REVISED -	
-	PLOT DATE = 3/23/2016	CHECKED - JIG	REVISED -	

STATE OF ILLINOIS				
DEPARTMENT OF TRANSPORTATION				

EXISTING PLANS	F.A.I. RTE.	SECTION		COUNTY	TOTAL SHEETS	SHEET NO.
TRUCTURE NO 016 0461	90/94/290	2014-004 R&B (	WB)	COOK	706	461
TRUCTURE NO. 016–0461				CONTRACT	NO. 6	0X78
EET NO. 39 OF 194 SHEETS		ILLINOIS	FED. AI	D PROJECT		



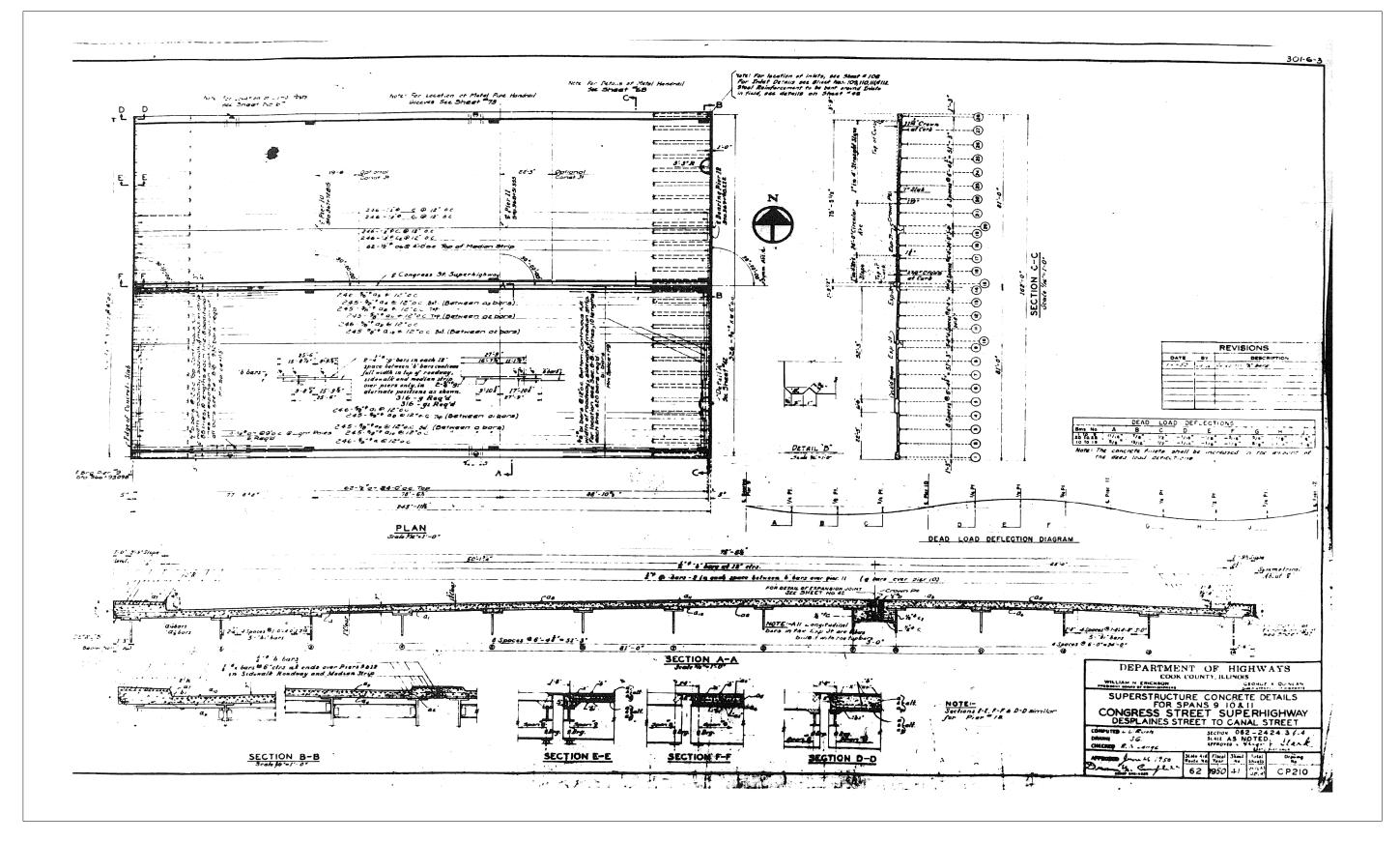
PARSONS BRINCKERHOFF

STATE OF ILLINOIS
DEPARTMENT OF TRANSPORTATION

EXISTING PLANS

STRUCTURE NO. 016–0461

SHEET NO. 40 OF 194 SHEETS

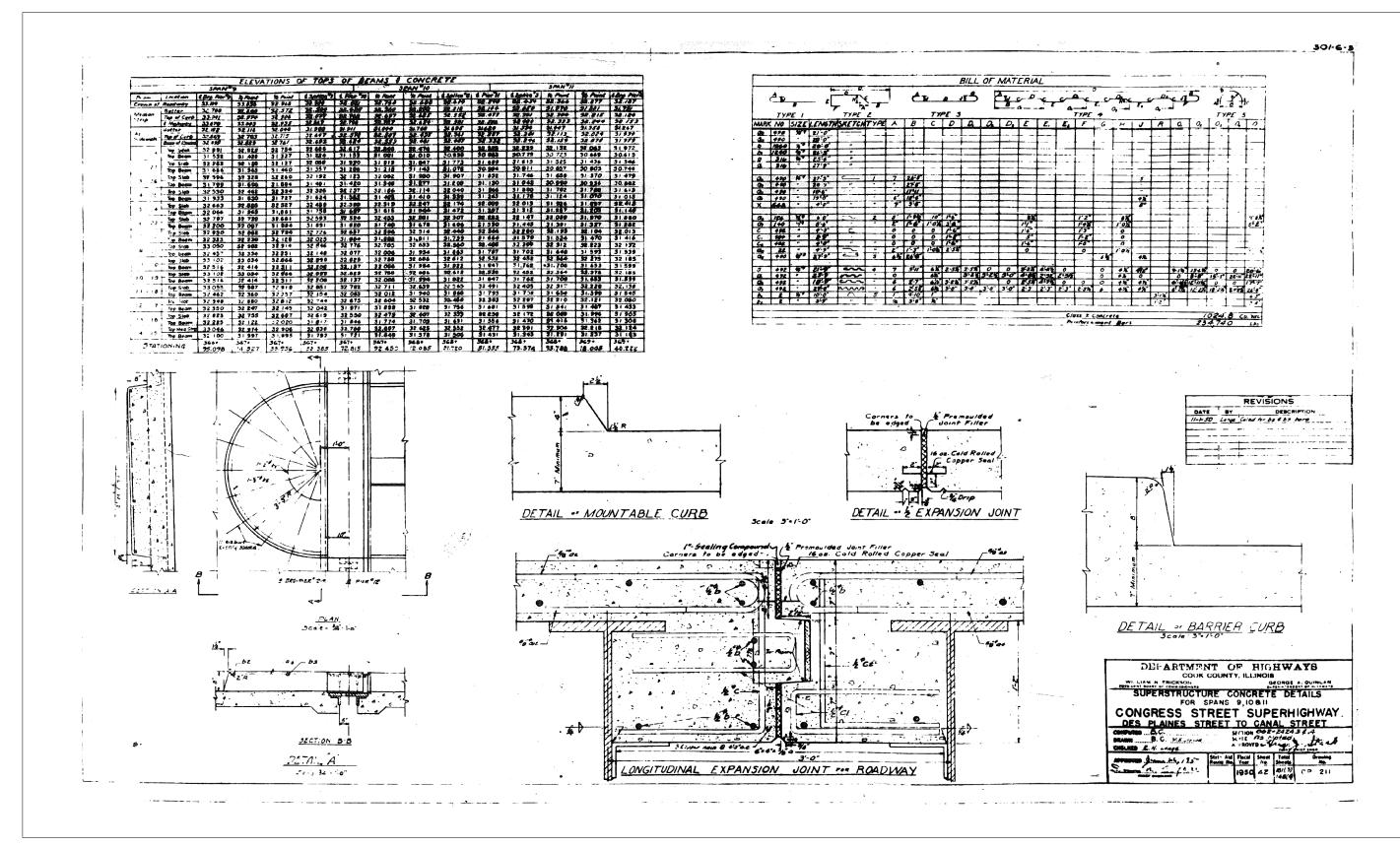


<b></b>
PARSONS
<b>BRINCKERHOFF</b>

	user name = pateld	DESIGNED -	REVISED -	
		CHECKED -	REVISED -	
FF	PLOT SCALE = N.T.S.	DRAWN - DCP	REVISED -	
-	PLOT DATE = 3/23/2016	CHECKED - JIG	REVISED -	

STATE OF ILLINOIS				
DEPARTMENT	OF TRANSPORTATIO	N		

EXISTING PLANS	F.A.I. RTE.	SECTION	COUNTY	TOTAL SHEETS	SHEE NO.
STRUCTURE NO. 016-0461	90/94/290	2014-004 R&B (WB)	соок	706	463
31NUCTURE NO. 010-0401			CONTRACT	NO. 6	50X78
SHEET NO. 41 OF 194 SHEETS		ILLINOIS FED. A	D PROJECT		

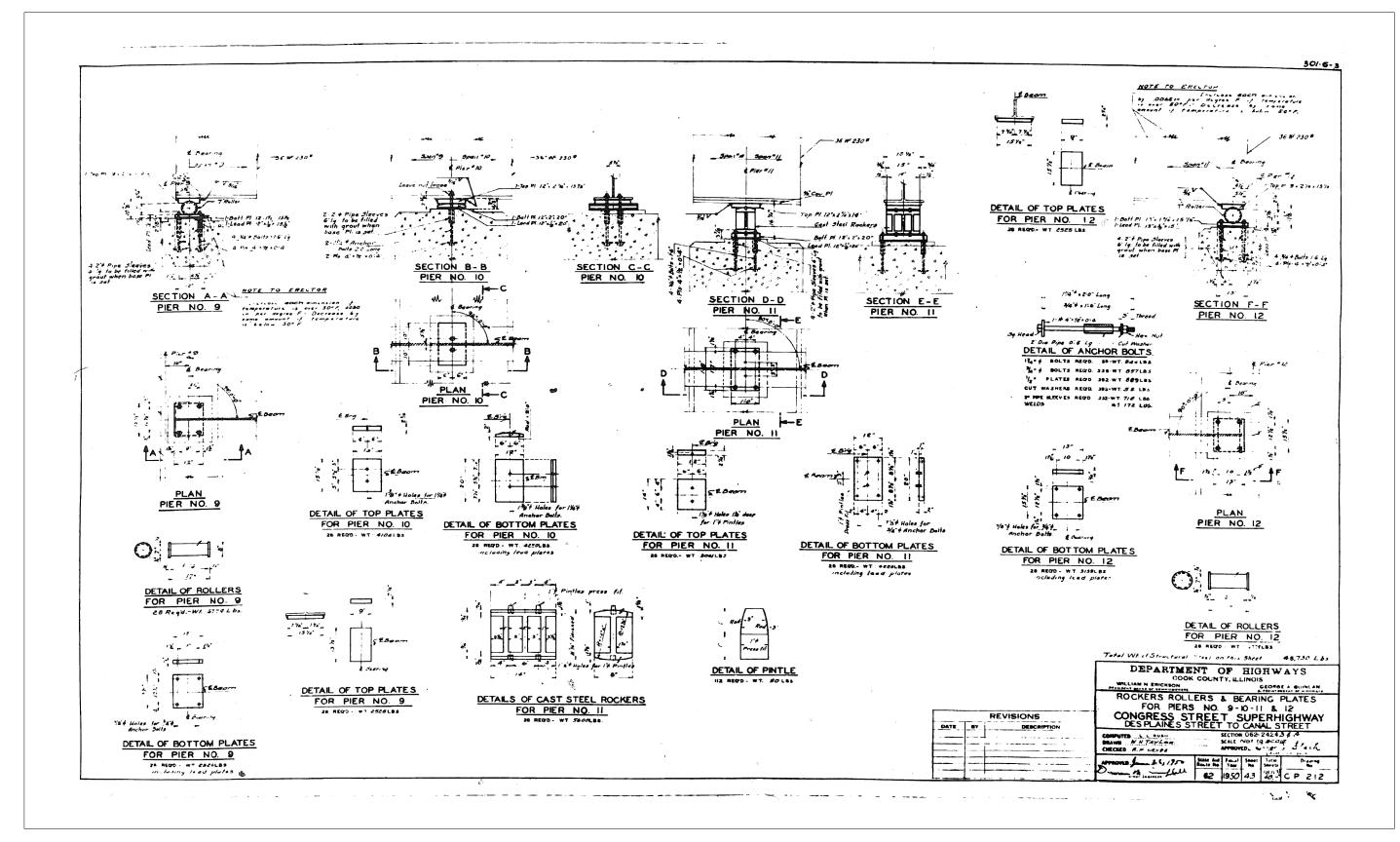


Š		U
٩-	<b>P</b> ARSONS BRINCK <b>ER</b> HOFF	
046	BRINCKERHOFF	Р
9		Р

	USER NAME = pateId	DESIGNED -	REVISED -
		CHECKED -	REVISED -
F	PLOT SCALE = N.T.S.	DRAWN - DCP	REVISED -
'	PLOT DATE = 3/23/2016	CHECKED - JIG	REVISED -

STATE OF ILLINOIS				
DEPARTMENT OF TRANSPORTATION				

EXISTING PLANS SUCTURE NO. 016–0461	F.A.I. RTE.	SECTION	COUNTY	TOTAL SHEETS	SHEET NO.
	90/94/290	2014-004 R&B (WB)	соок	706	464
10CTURE NO. 010-0461			CONTRACT	NO. 6	0X78
T NO. 42 OF 194 SHEETS		ILLINOIS FED. A	ID PROJECT		

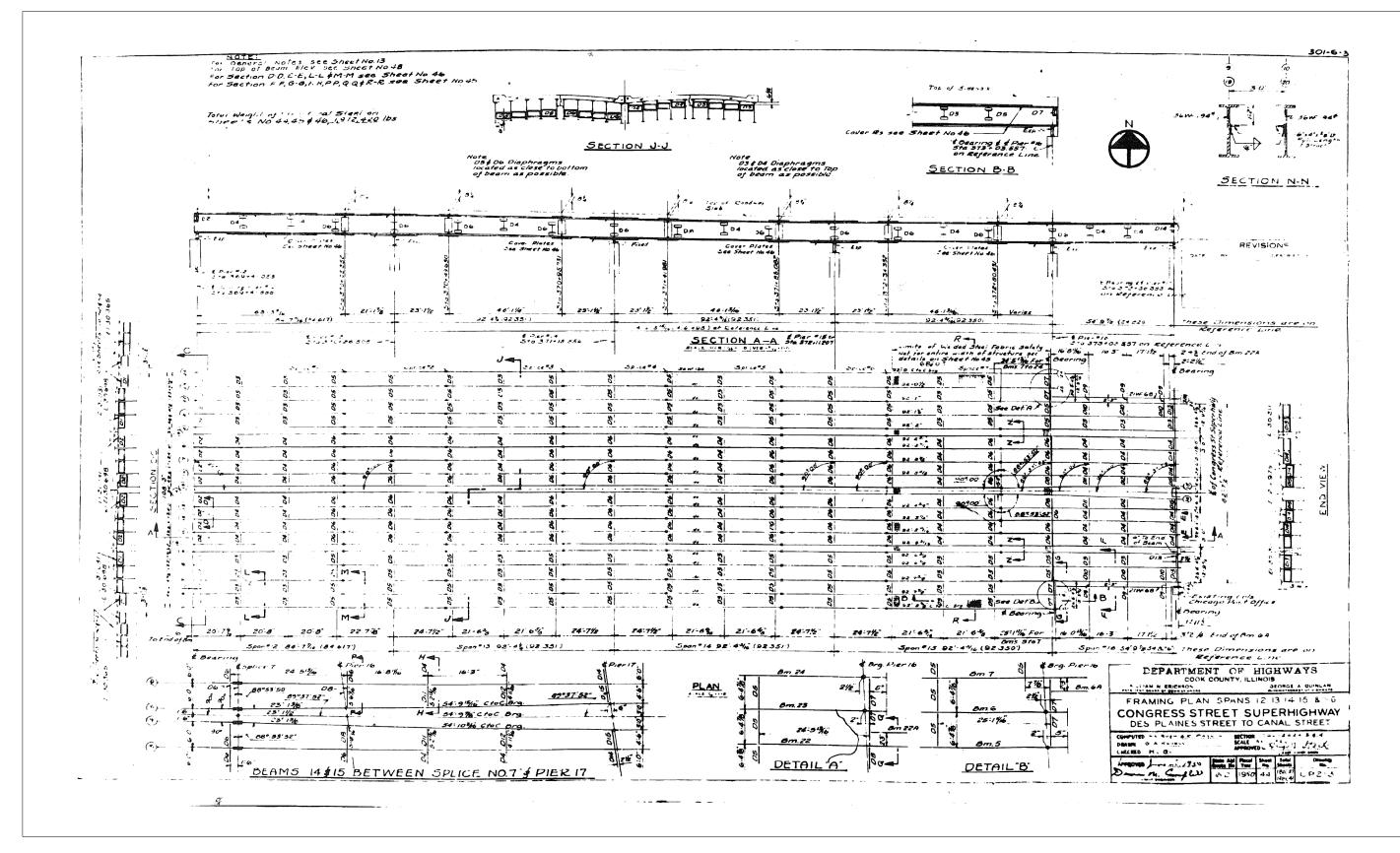


ŏ		L
1-6	<i>PARSONS</i>	
346	<b>P</b> ARSONS BRINCK <b>ER</b> HOFF	Ī
9		ī

	USER NAME = pateld	DESIGNED -	REVISED -
		CHECKED -	REVISED -
<b>OFF</b>	PLOT SCALE = N.T.S.	DRAWN - DCP	REVISED -
	PLOT DATE = 3/23/2016	CHECKED - JIG	REVISED -

STATE OF ILLINOIS		
DEPARTMENT OF	TRANSPORTATION	

EXISTING PLANS		SECTION	COUNTY	TOTAL SHEETS	SHEET NO.
CTRUCTURE NO 010 0401	90/94/290	2014-004 R&B (WE	3) COOK	706	465
STRUCTURE NO. 016-0461			CONTRACT	NO. 6	0X78
SHEET NO. 43 OF 194 SHEETS		ILLINOIS FEE	D. AID PROJECT		

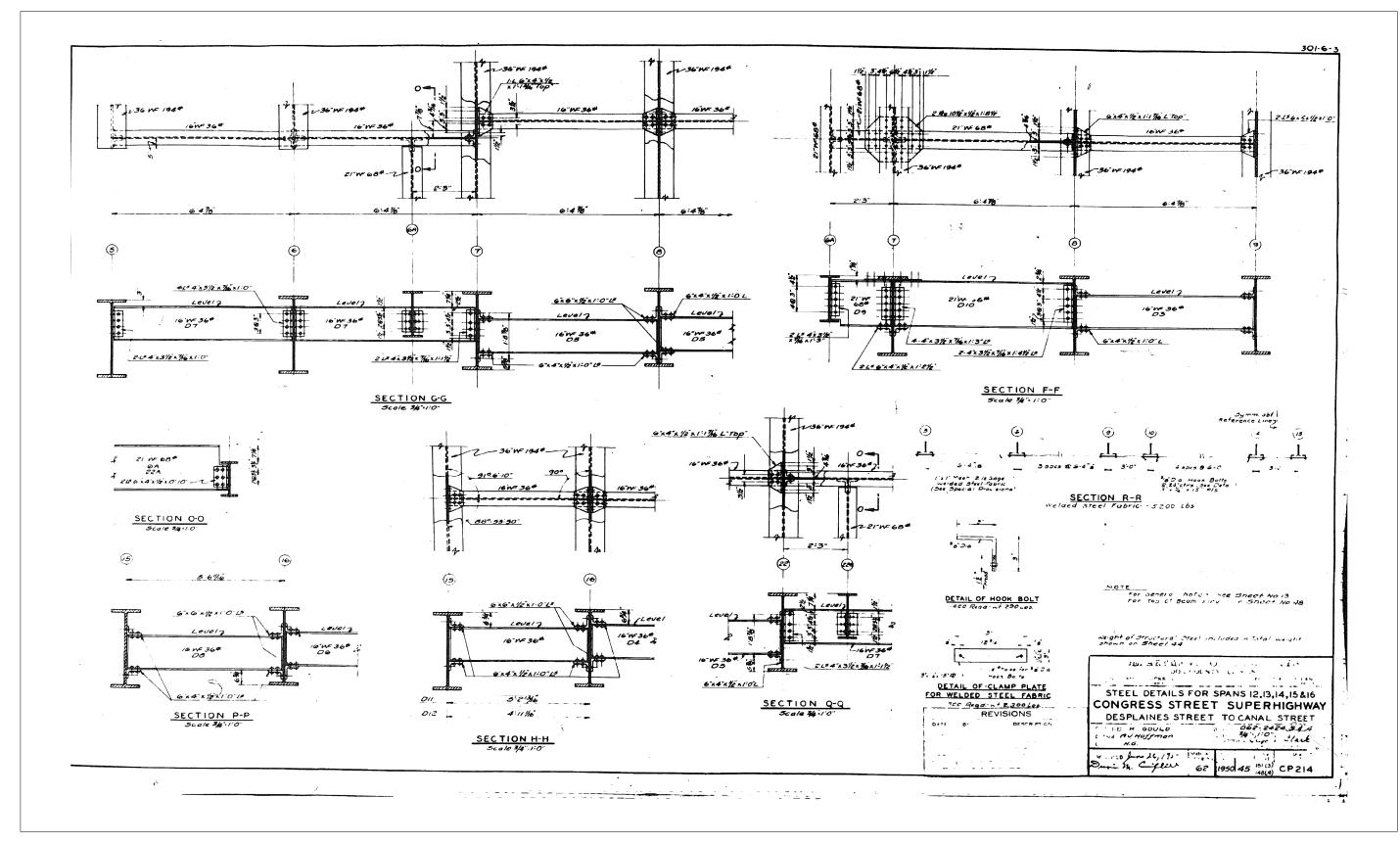


V00 101001	PARSONS BRINCK <b>ER</b> HOFF
Ξ.	

	USER NAME = pateId	DESIGNED -	REVISED -	
		CHECKED -	REVISED -	
OFF	PLOT SCALE = N.T.S.	DRAWN - DCP	REVISED -	
	PLOT DATE = 3/23/2016	CHECKED - JIG	REVISED -	

STATE OF ILLINOIS		
DEPARTMENT	OF TRANSPORTATION	J

EXISTING PLANS		SECTION	COUNTY	TOTAL SHEETS	SHE
TRUCTURE NO. 016-0461	90/94/290	2014-004 R&B (WB)	COOK	706	46
INUCTURE NO. 010-0401			CONTRACT	NO. 6	OX7
EET NO. 44 OF 194 SHEETS		ILLINOIS FED. AI	D PROJECT		

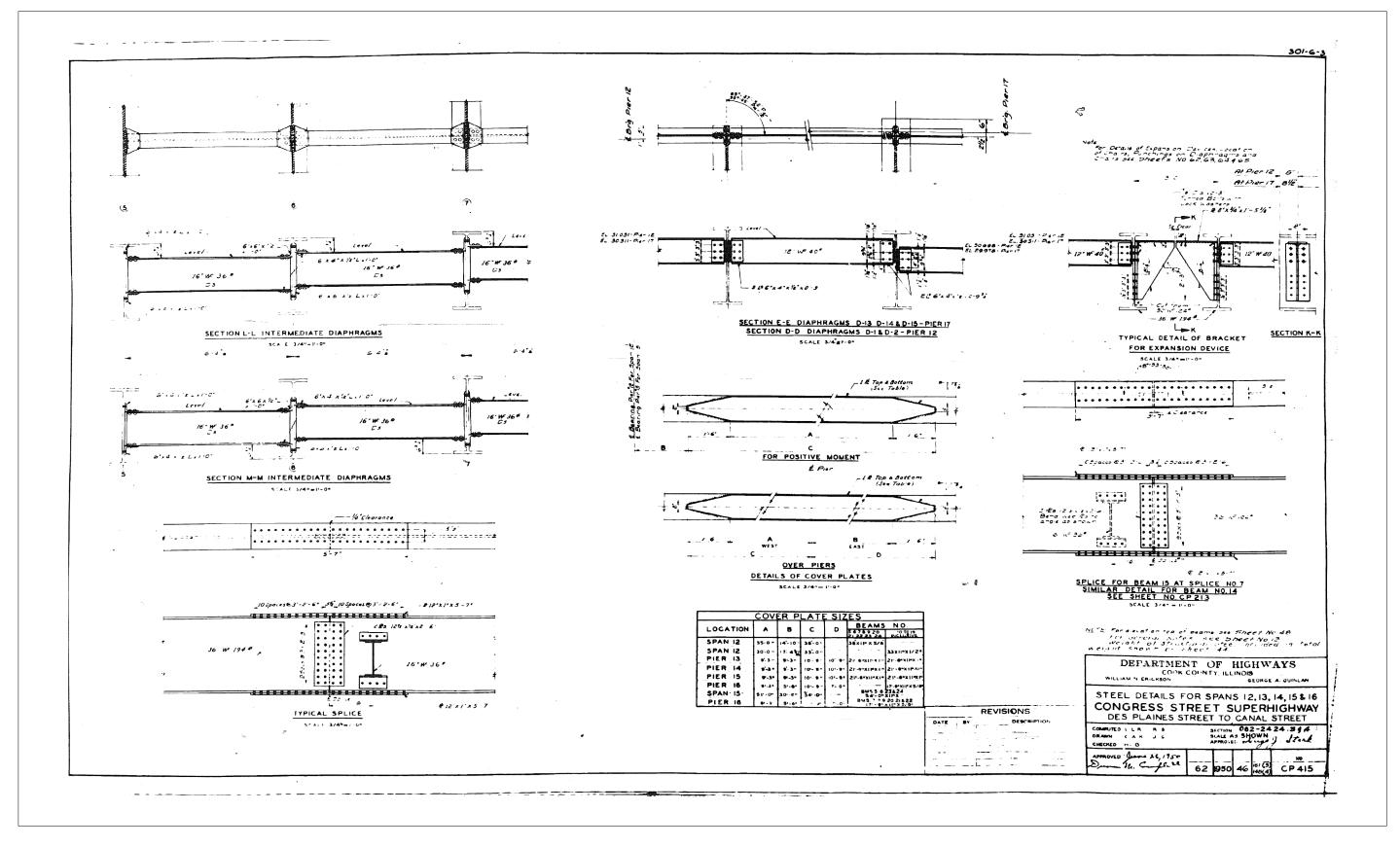


5		U!
	PARSONS BRINCK <b>ER</b> HOFF	
5	BRINCKERHOFF	Ρl
2		PI

	USER NAME = pateld	DESIGNED -	REVISED -
IS		CHECKED -	REVISED -
<b>ERHOFF</b>	PLOT SCALE = N.T.S.	DRAWN - DCP	REVISED -
	PLOT DATE = 3/23/2016	CHECKED - JIG	REVISED -

STATE OF ILLINOIS		
DEPARTMENT OF TRANSPORTATION		

EXISTING PLANS		SECTION	COUNTY	TOTAL SHEETS	SHEE NO.
STRUCTURE NO. 016-0461	90/94/290	2014-004 R&B (WB)	соок	706	467
31NUCTURE NO. 010-0401			CONTRACT	NO. (	50X78
SHEET NO. 45 OF 194 SHEETS		ILLINOIS FED.	AID PROJECT		

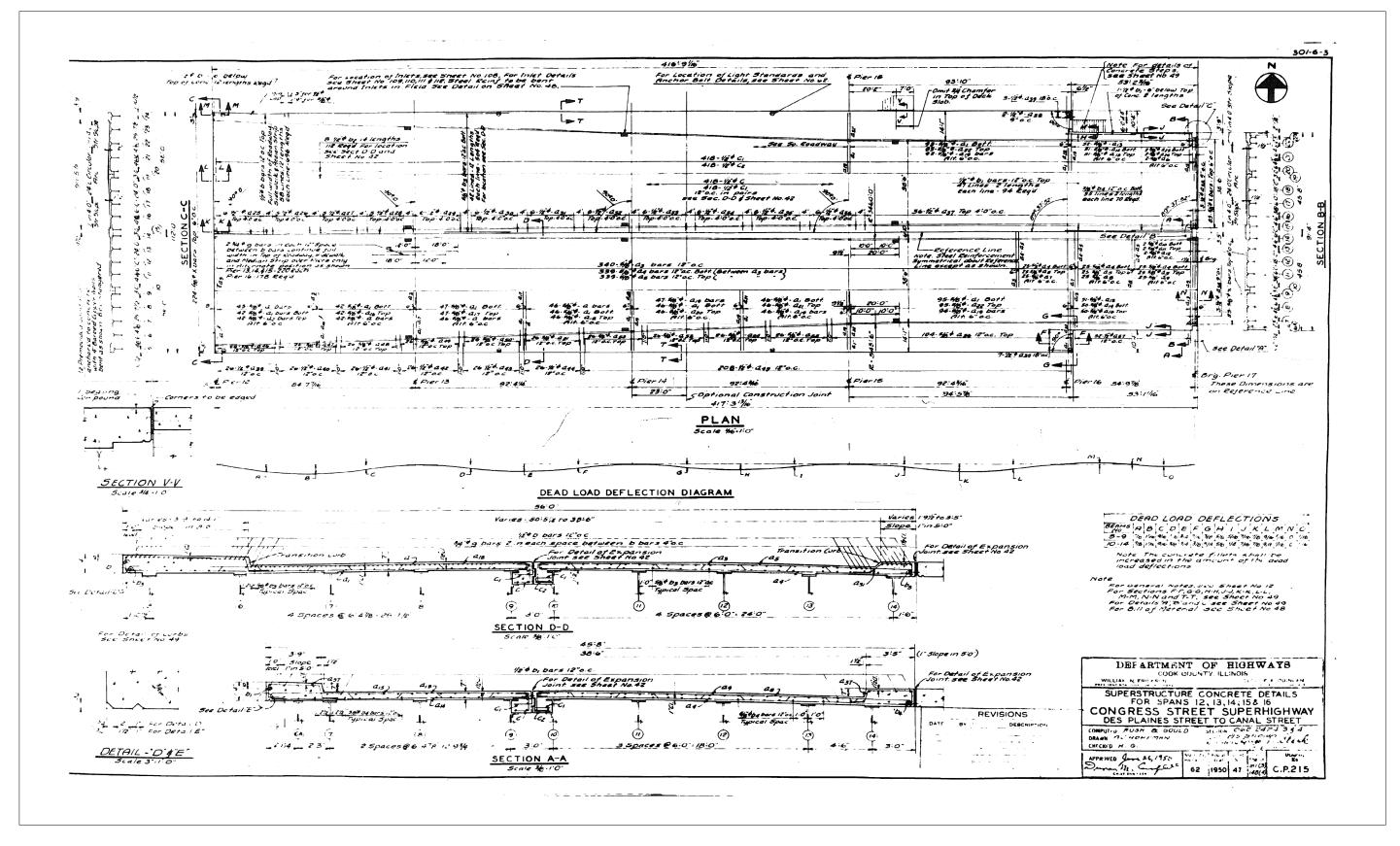


5	
	PARSONS
o l	PDINCKEDHOEE
2	<b>P</b> ARSONS BRINCK <b>ER</b> HOFF

	USER NAME = pateld	DESIGNED -	REVISED -
NS		CHECKED -	REVISED -
<b>KERHOFF</b>	PLOT SCALE = N.T.S.	DRAWN - DCP	REVISED -
	PLOT DATE = 3/23/2016	CHECKED - JIG	REVISED -

STATE	OF ILLINOIS
DEPARTMENT O	F TRANSPORTATION

EXISTING PLANS		SECTION		COUNTY	TOTAL SHEETS	SHEET NO.
STRUCTURE NO. 016-0461	90/94/290	2014-004 R&B (V	NB)	COOK	706	468
31KUCTURE NU. 010-0401				CONTRACT	NO.	60X78
SHEET NO. 46 OF 194 SHEETS		ILLINOIS F	ED. AIC	PROJECT		

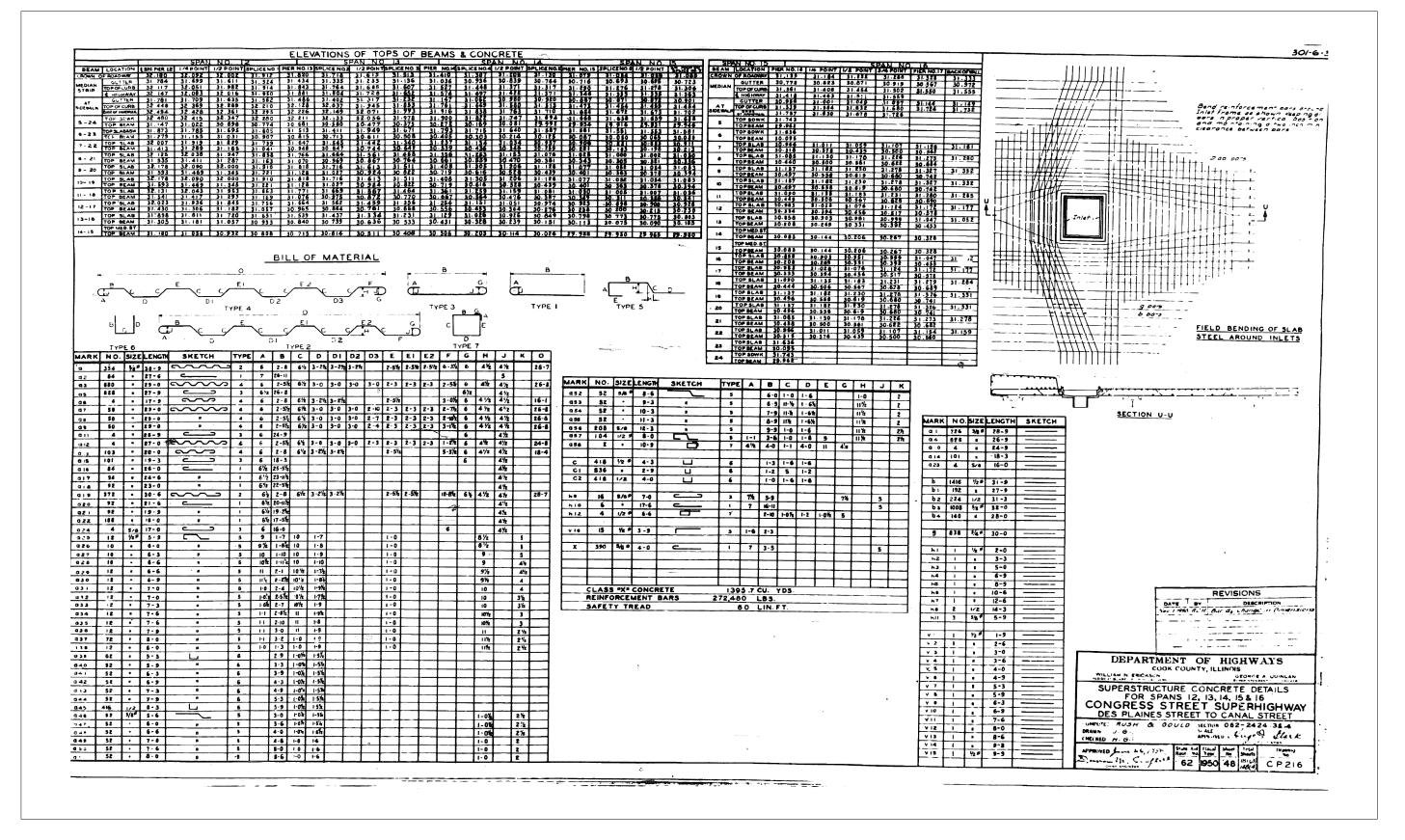


PARSONS
<b>BRINCKERHOFF</b>

	USER NAME =	pateld	DESIGNED	-		REVISED	-	
			CHECKED	-		REVISED	-	
<b>OFF</b>	PLOT SCALE =	N.T.S.	DRAWN	-	DCP	REVISED	-	
	PLOT DATE =	3/23/2016	CHECKED	-	JIG	REVISED	_	

STATE OF ILLINOIS	
DEPARTMENT OF TRANSPORTA	ATION

EXISTING PLANS		SECTION		COUNTY	TOTAL SHEETS	SHE
STRUCTURE NO. 016-0461	90/94/290	2014-004 R&B (W	/B)	соок	706	46
STRUCTURE NO. 010-0461				CONTRACT	NO. 6	OX.
SHEET NO. 47 OF 194 SHEETS		ILLINOIS FE	ED. AID	PROJECT		

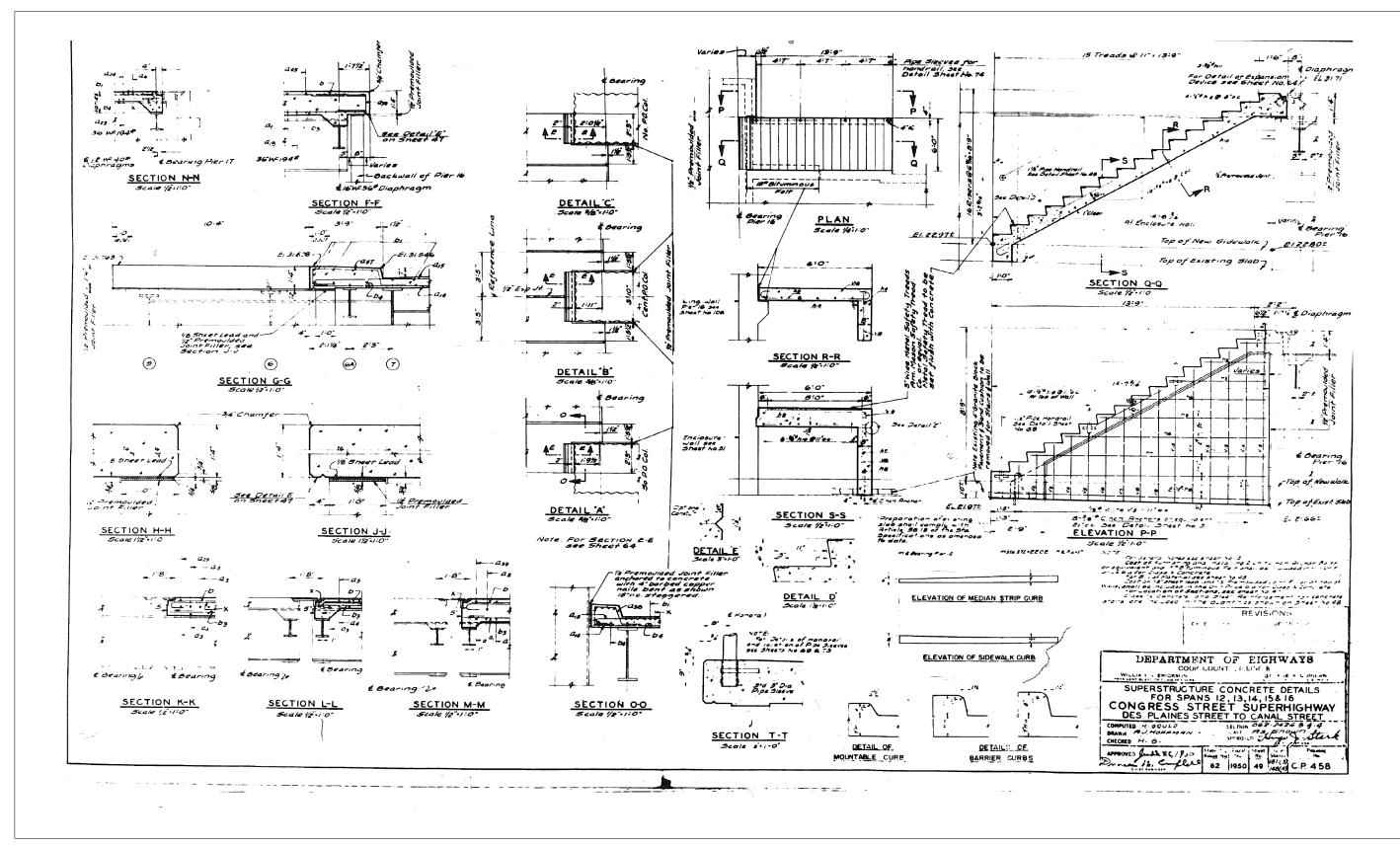


Ś		1
	PARSONS	
2	<b>P</b> ARSONS BRINCK <b>ER</b> HOFF	F

	USER NAME = pateId	DESIGNED -	REVISED -
		CHECKED -	REVISED -
F	PLOT SCALE = N.T.S.	DRAWN - DCP	REVISED -
	PLOT DATE = 3/23/2016	CHECKED - JIG	REVISED -

STATE OF ILLIN	IOIS
DEPARTMENT OF TRAN	SPORTATION

EXISTING PLANS		SECTION	COUNTY	TOTAL SHEETS	SHE
TRUCTURE NO. 016-0461	90/94/290	2014-004 R&B (WB)	COOK	706	47
TRUCTURE NU. UTO-U401			CONTRACT	NO. 6	<b>OX7</b>
EET NO. 48 OF 194 SHEETS		ILLINOIS FED. AI	D PROJECT		

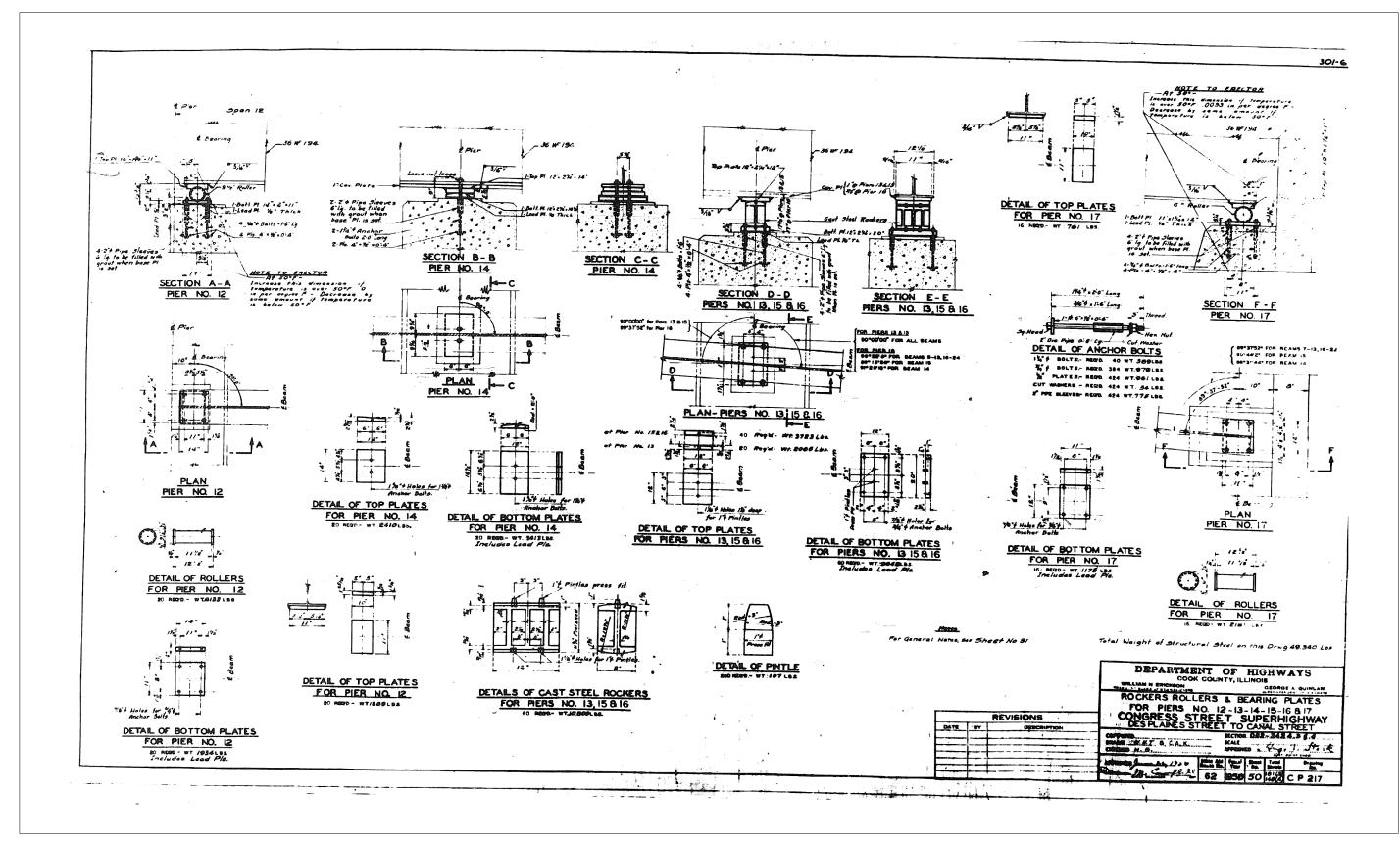


5		ı
	PARSONS	
5	PARSONS BRINCK <b>ER</b> HOFF	F
2		-

	user name = pateld	DESIGNED -	REVISED -
		CHECKED -	REVISED -
)FF	PLOT SCALE = N.T.S.	DRAWN - DCP	REVISED -
	PLOT DATE = 3/23/2016	CHECKED - JIG	REVISED -

STATE OF ILLINOIS	
DEPARTMENT OF TRANSPORTATION	

EXISTING PLANS	F.A.I. RTE.	SECTION	COUNTY	TOTAL SHEETS	SHEE NO.
STRUCTURE NO. 016-0461	90/94/290	2014-004 R&B (WB)	COOK	706	471
			CONTRACT	NO. (	50X78
SHEET NO. 49 OF 194 SHEETS		ILLINOIS FED.	AID PROJECT		



5		ļ
	PARSONS	
5	<b>P</b> ARSONS BRINCK <b>ER</b> HOFF	F
0		Γ,

	USER NAME = pateld	DESIGNED -	REVISED -
		CHECKED -	REVISED -
FF	PLOT SCALE = N.T.S.	DRAWN - DCP	REVISED -
	PLOT DATE = 3/23/2016	CHECKED - JIG	REVISED -

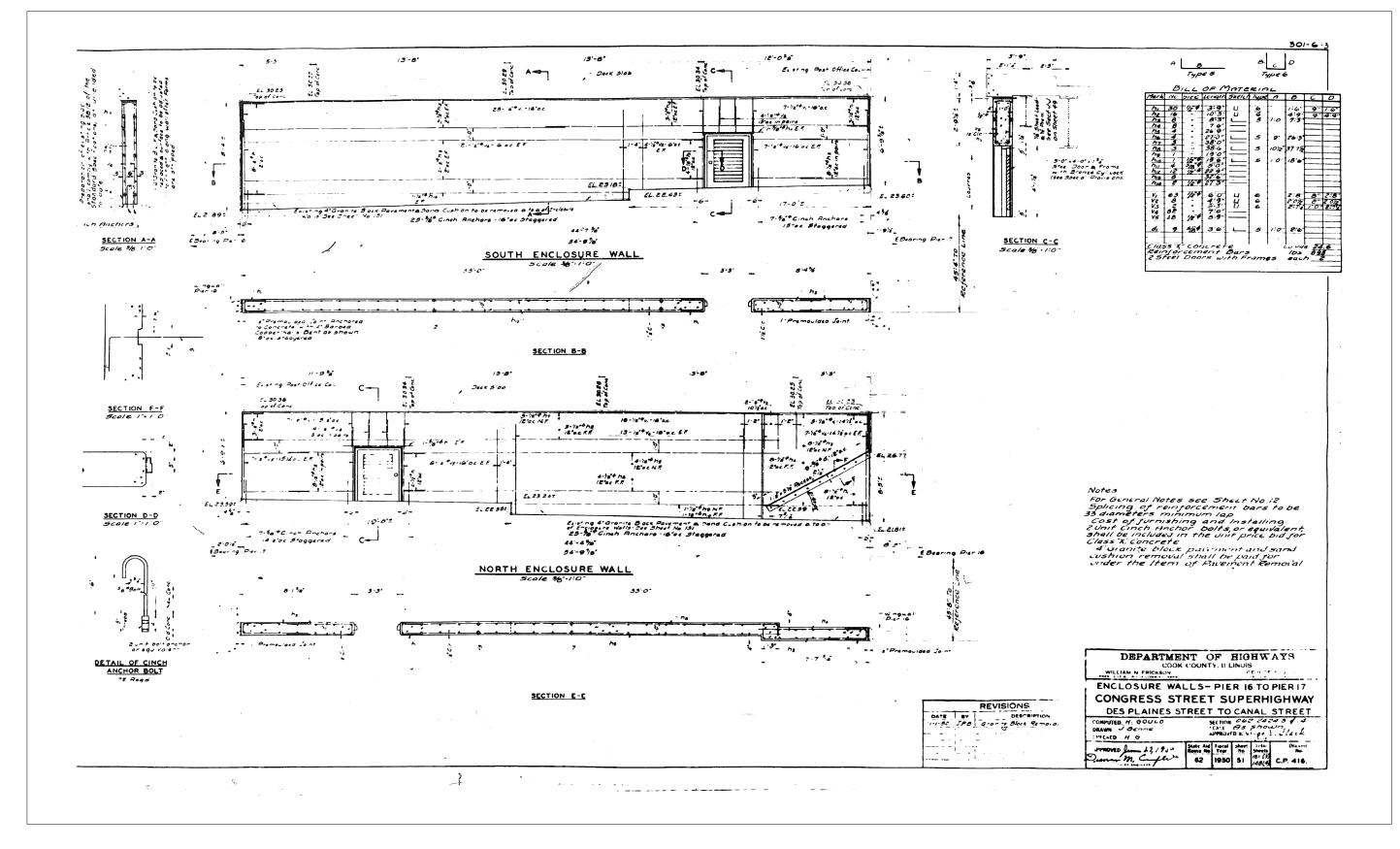
STATE OF ILLINOIS							
DEPARTMENT	0F	TRANSPORTATION					

EXISTING PLANS		F.A.I. RTE.	SE	CTION		
	STRUCTURE NO. 016–0461		2014-00	4 R&B	(WB)	
						Т
	SHEET NO. 50 OF 194 SHEETS			ILLINOIS	FED.	ΑÍD

COUNTY

COOK 706 472

CONTRACT NO. 60X78

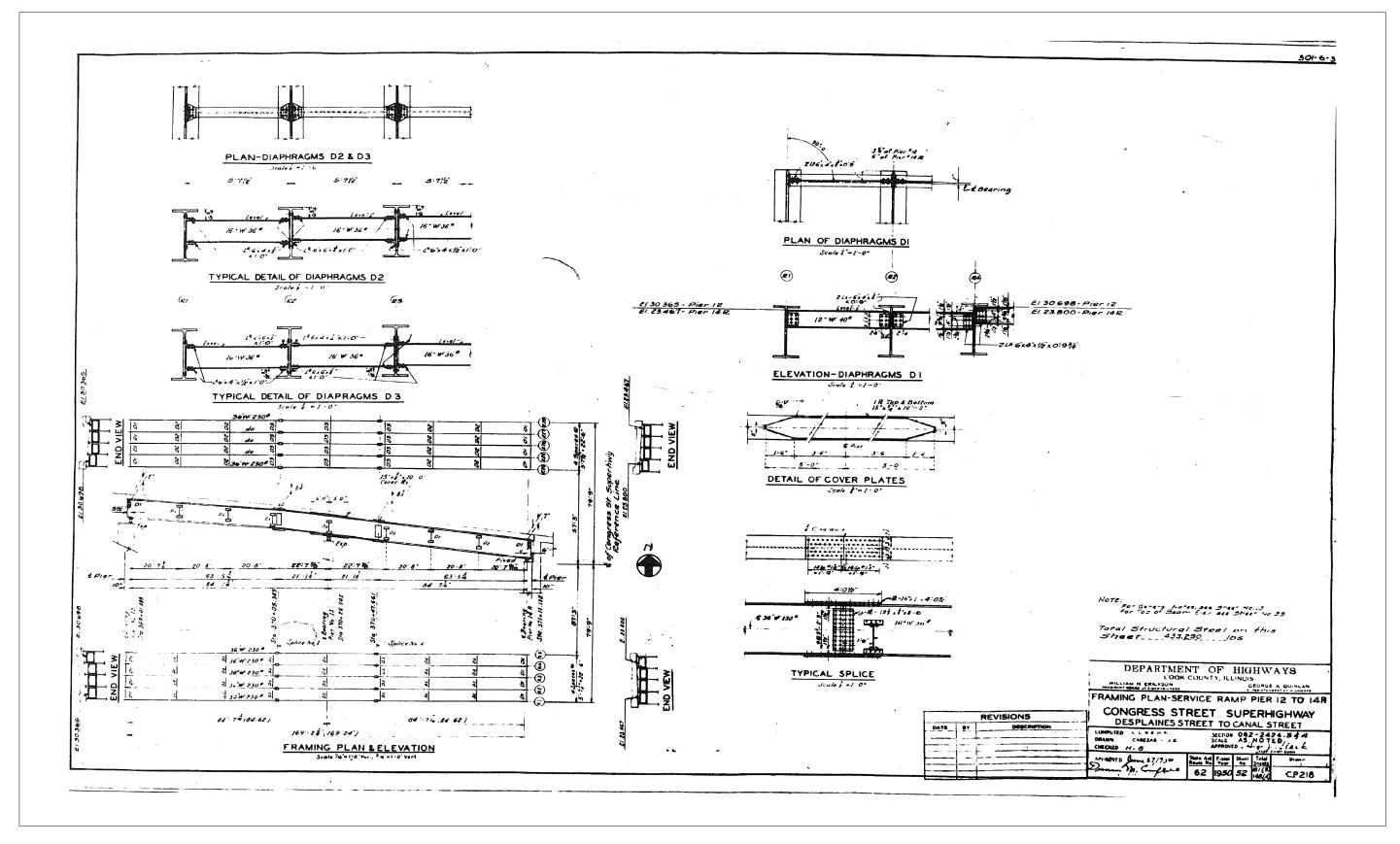


š		L
1-6	PARSONS	
46	<b>P</b> ARSONS BRINCK <b>ER</b> HOFF	Ī
9	Dilling Keniloli	i

	user name = pateld	DESIGNED -	REVISED -	
ONS		CHECKED -	REVISED -	
KERHOFF	PLOT SCALE = N.T.S.	DRAWN - DCP	REVISED -	
	PLOT DATE = 3/23/2016	CHECKED - JIG	REVISED -	

STATE OF ILLINOIS						
DEPARTMENT OF TRANSPORTATION						

EXISTING PLANS	F.A.I. RTE.	SE	CTION		COUNTY	TOTAL SHEETS	SHEE NO.
STRUCTURE NO. 016-0461		2014-00	4 R&B	(WB)	соок	706	473
31NUCTURE NO. 010-0401					CONTRACT	NO. (	50X78
SHEET NO. 51 OF 194 SHEETS			ILLINOIS	FED. AID	PROJECT		

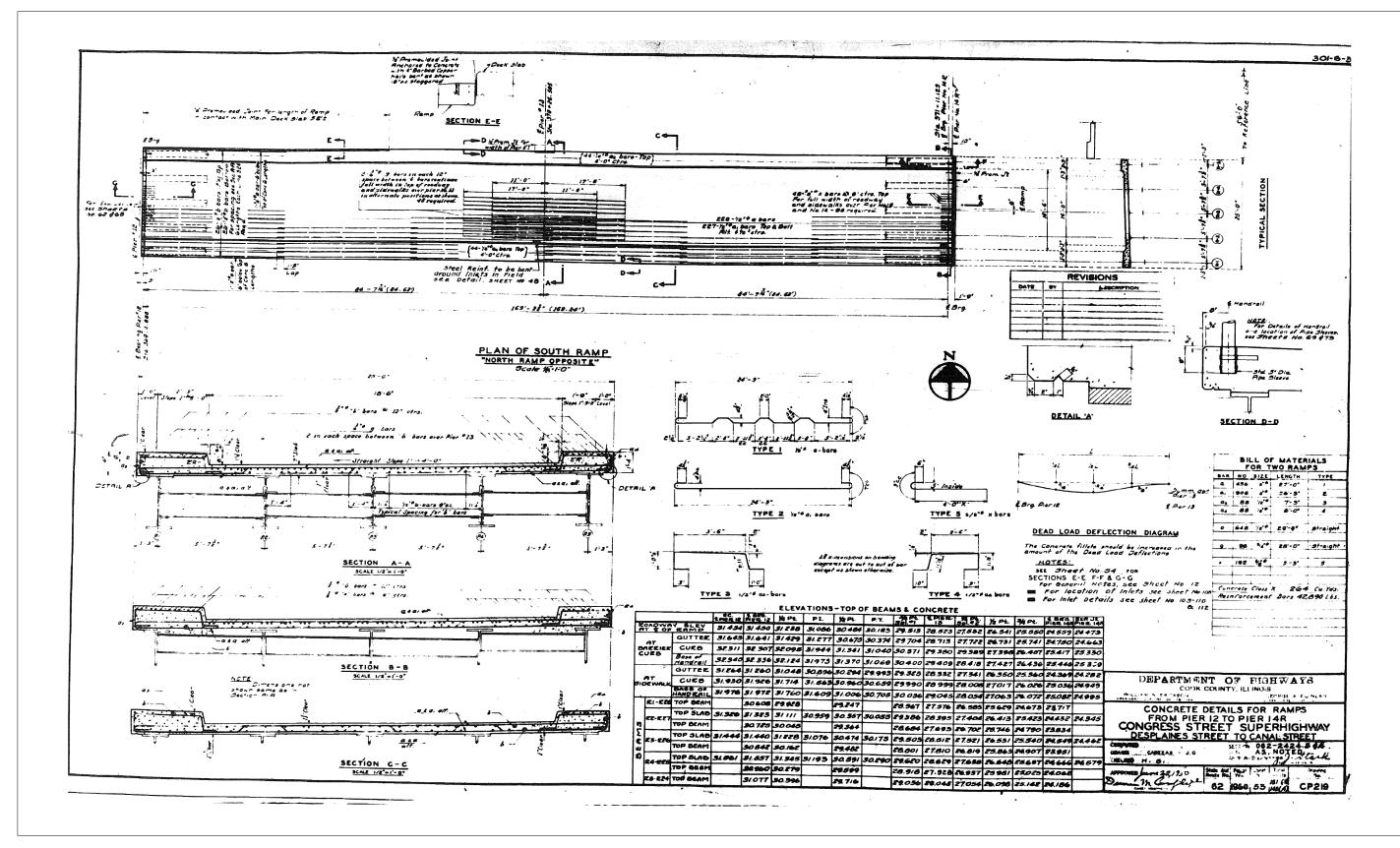


V00 101001	PARSONS BRINCK <b>ER</b> HOFF
Ξ.	

	user name = pateld	DESIGNED -	REVISED -
		CHECKED -	REVISED -
)FF	PLOT SCALE = N.T.S.	DRAWN - DCP	REVISED -
	PLOT DATE = 3/23/2016	CHECKED - JIG	REVISED -

STATE OF ILLINOIS						
DEPARTMENT OF TRANSPORTATION						

EXISTING PLANS		SECTION		COUNTY	TOTAL SHEETS	SHEE NO.
STRUCTURE NO. 016-0461	90/94/290	2014-004 R&B	(WB)	COOK	706	474
31KUCTURE NU. 010-0401				CONTRACT	NO. (	50X78
SHEET NO. 52 OF 194 SHEETS		ILLINOIS	FED. AI	D PROJECT		



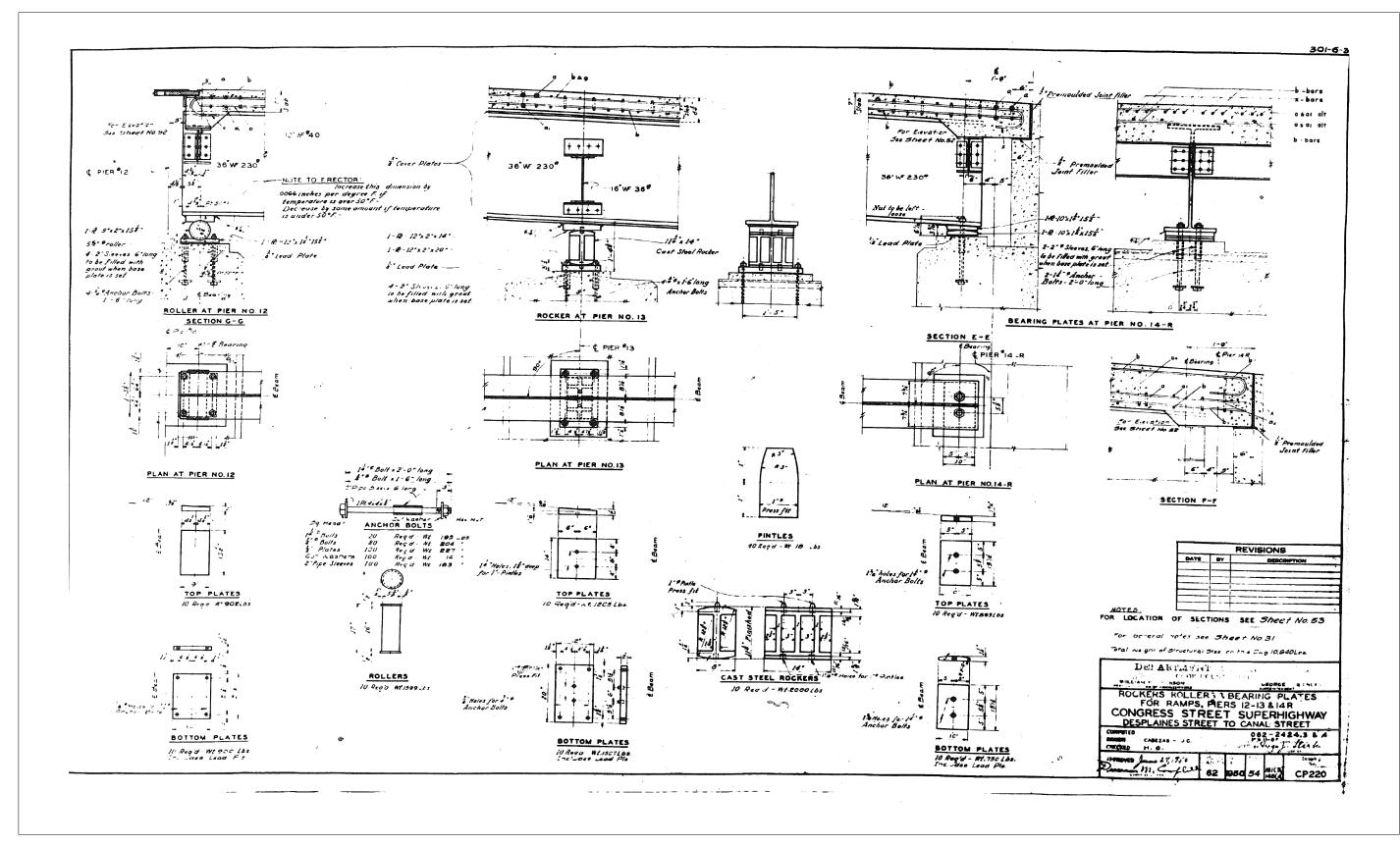
Š		l
١-١	<i>PARSONS</i>	l
746	<b>P</b> ARSONS BRINCK <b>ER</b> HOFF	Ī
١٥١	Dimion	ŀ

	USER NAME = pateld	DESIGNED -	REVISED -	
NS		CHECKED -	REVISED -	
<b>(ERHOFF</b>	PLOT SCALE = N.T.S.	DRAWN - DCP	REVISED -	
	PLOT DATE = 3/23/2016	CHECKED - JIG	REVISED -	

STATE OF ILLINOIS						
DEPARTMENT OF TRANSPORTATION						

EXISTING PLANS	F.A.I. RTE.	SEC	TION		COUNTY	SHEET	SHE
TRUCTURE NO. 016-0461	90/94/290	2014-004	R&B	(WB)	COOK	706	47
OTNUCTURE NO. 010-0401					CONTRACT	NO.	60X7
EET NO. 53 OF 194 SHEETS		I	LLINOIS	FED. AI	D PROJECT		

78-5198-FXT ADD



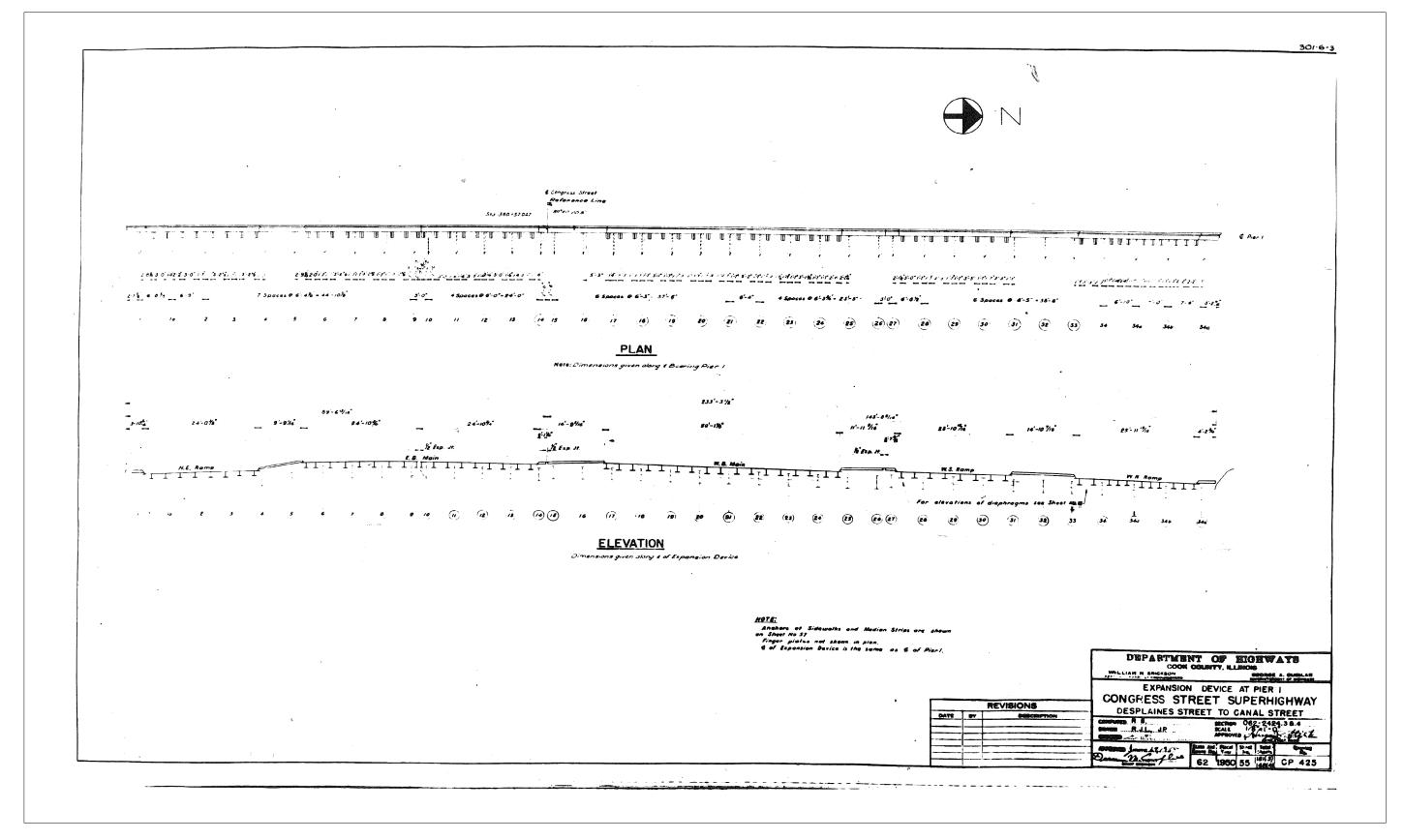
Š		U
٩-	PARSONS BRINCK <b>ER</b> HOFF	
046	BRINCKERHOFF	Р
9		Р

	USER NAME =	pateld	DESIGNED -	REVISED -
			CHECKED -	REVISED -
FF	PLOT SCALE =	N.T.S.	DRAWN - DCP	REVISED -
	PLOT DATE =	3/23/2016	CHECKED - JIG	REVISED -

STATE OF ILLINOIS	
DEPARTMENT OF TRANSPORTATION	N

EXISTING PLANS STRUCTURE NO. 016–0461		SECTION	COUNTY	TOTAL SHEETS
		2014-004 R&B (WB)	соок	706
			CONTRACT	NO. 6
SHEET NO. 54 OF 194 SHEETS		ILLINOIS FED. A	ID PROJECT	

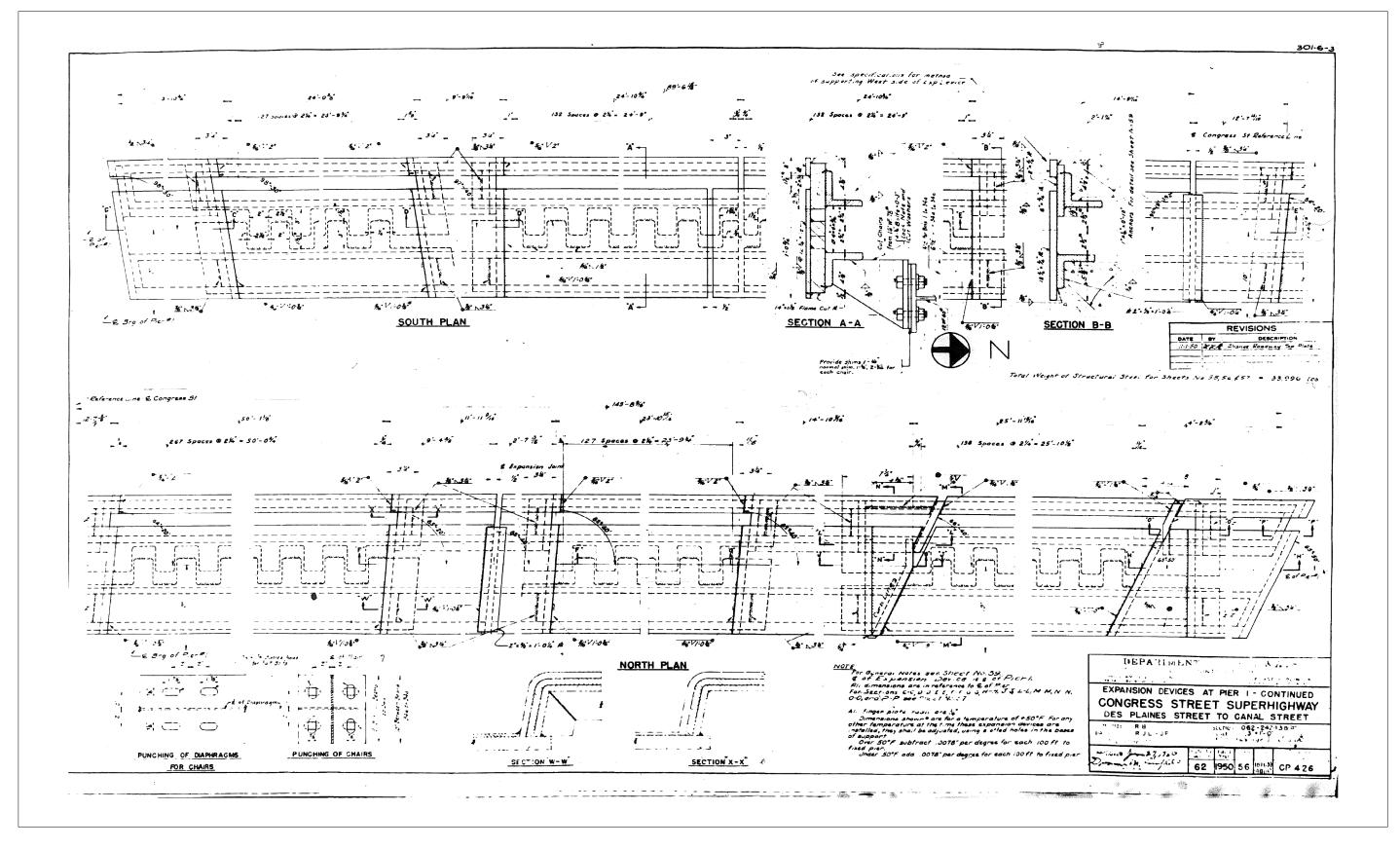
SHEET NO.



PARSONS BRINCKERHOFF

STATE OF ILLINOIS
DEPARTMENT OF TRANSPORTATION

EXISTING PLANS
STRUCTURE NO. 016-0461
SHEET NO. 55 OF 194 SHEETS

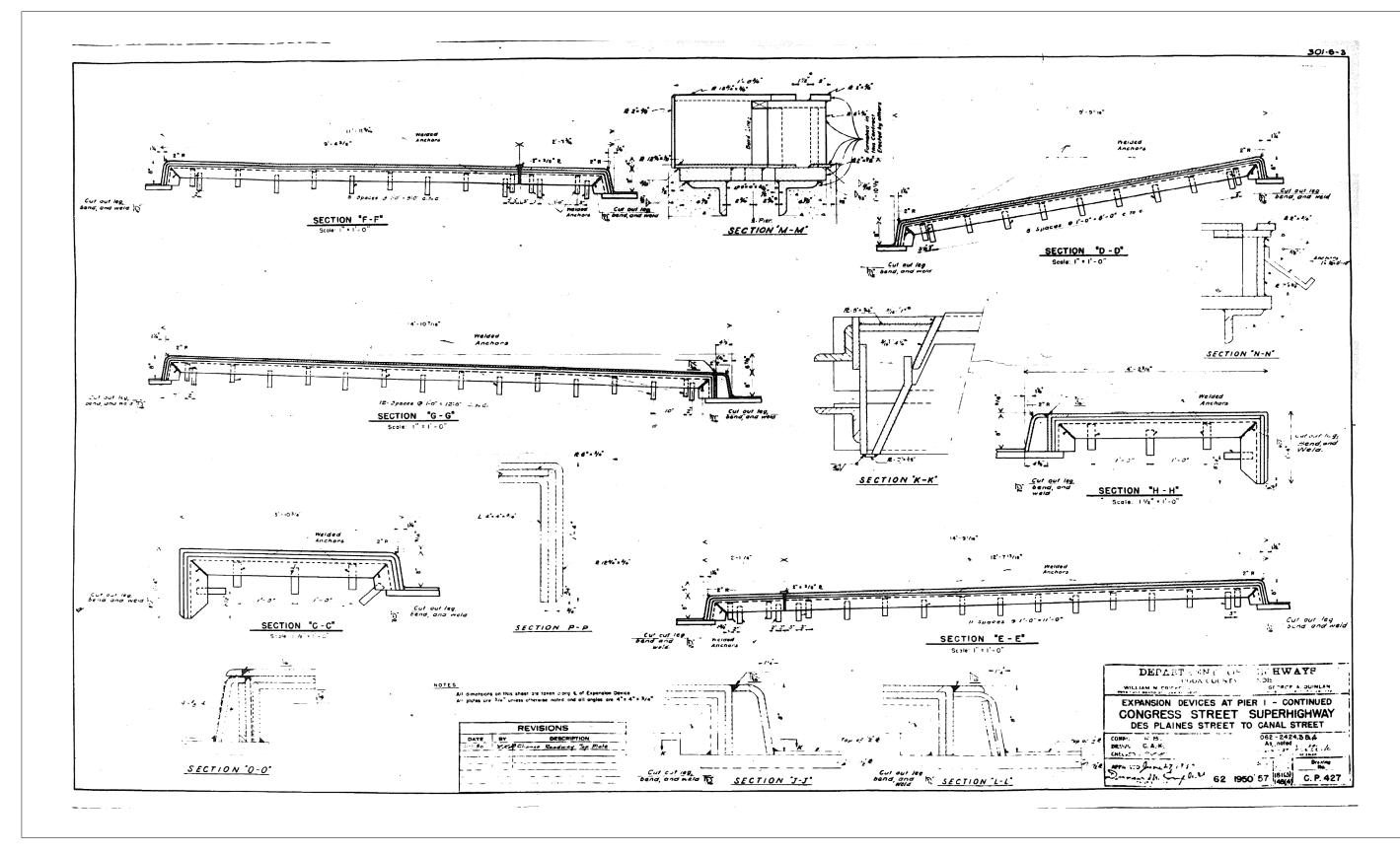


5		١
	PARSONS	Г
	PARSONS BRINCK <b>ER</b> HOFF	
?		ı

	USER NAME = pateid	DESIGNED	-		REVISED	-
		CHECKED	-		REVISED	-
FF	PLOT SCALE = N.T.S.	DRAWN	-	DCP	REVISED	-
-	PLOT DATE = 3/23/2	016 CHECKED	-	JIG	REVISED	-

STATE OF ILLINOIS						
DEPARTMENT OF TRANSPORTATION	N					

EXISTING PLANS		SECTION	COUNTY	TOTAL SHEETS	SHE
TRUCTURE NO. 016-0461	90/94/290	2014-004 R&B (WB)	COOK	706	47
INUCTURE NO. 010-0401			CONTRACT	NO. 6	OX7
ET NO. 56 OF 194 SHEETS		ILLINOIS FED. A	AID PROJECT		

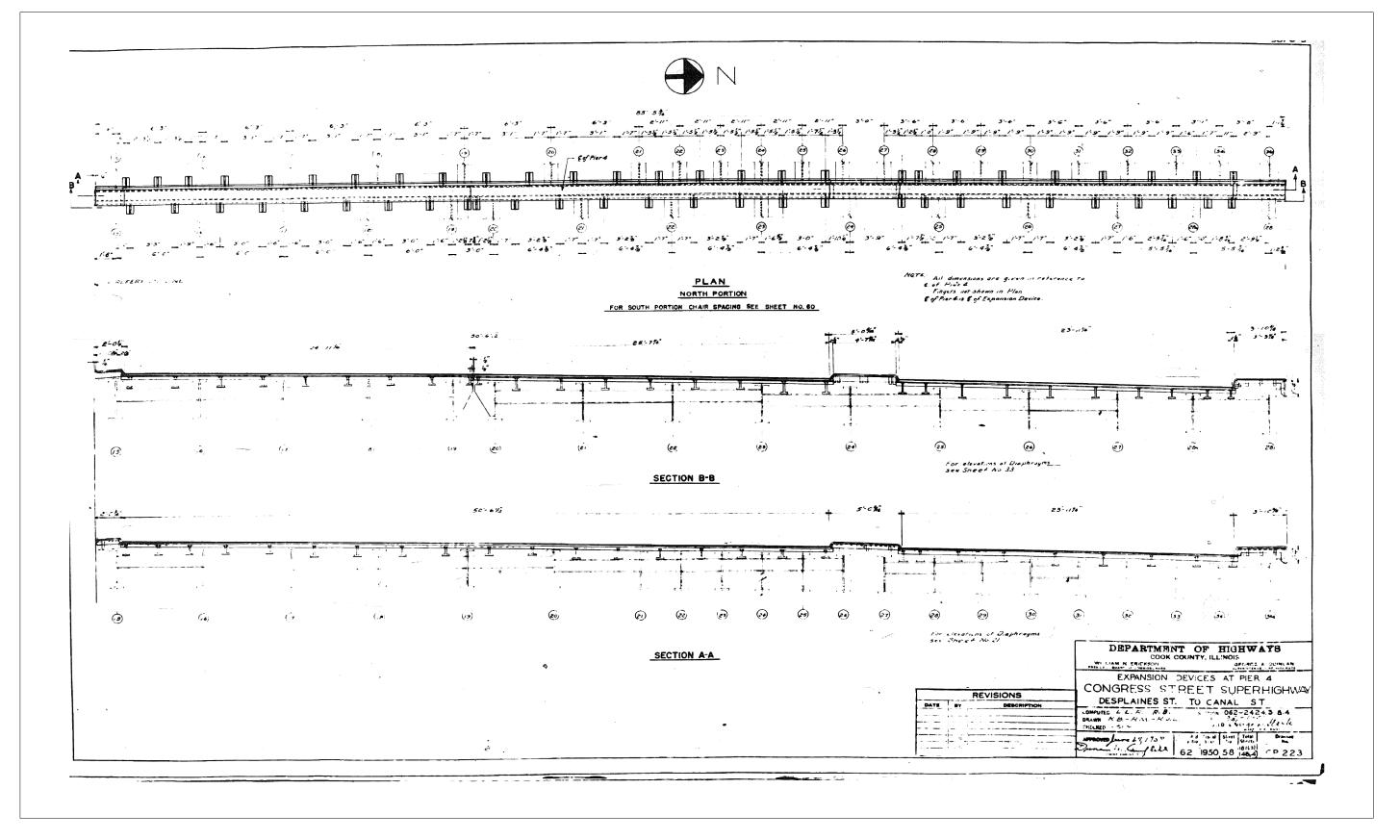


5		١
	PARSONS	Г
	PARSONS BRINCK <b>ER</b> HOFF	
?		ı

	user name = pateld	DESIGNED -	REVISED -
		CHECKED -	REVISED -
F	PLOT SCALE = N.T.S.	DRAWN - DCP	REVISED -
•	PLOT DATE = 3/23/2016	CHECKED - JIG	REVISED -

STATE OF ILLINOIS	
DEPARTMENT OF TRANSPORTATION	

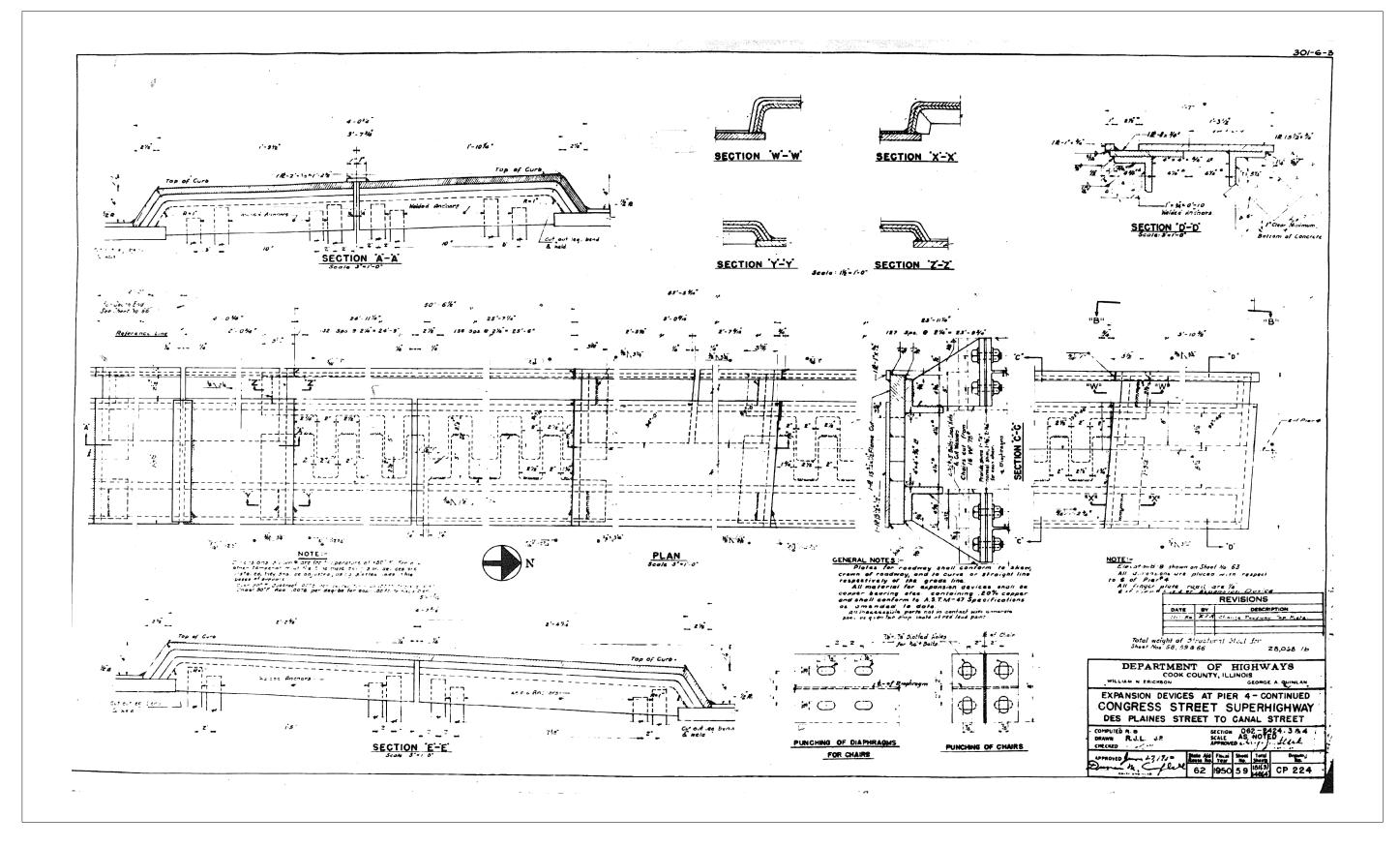
EXISTING PLANS		SECTION	COUNTY	TOTAL SHEETS	SHEE NO.
STRUCTURE NO. 016-0461	90/94/290	2014-004 R&B (WB)	COOK	706	479
STRUCTURE NO. 016-0461			CONTRACT	NO. 6	50X78
SHEET NO. 57 OF 194 SHEETS		ILLINOIS FED. A	ID PROJECT		



	USER NAME = pateld	DESIGNED -	REVISED -
F		CHECKED -	REVISED -
	PLOT SCALE = N.T.S.	DRAWN - DCP	REVISED -
	PLOT DATE = 3/23/2016	CHECKED - JIG	REVISED -

STATE OF ILLINOIS	
DEPARTMENT OF TRANSPORTATION	

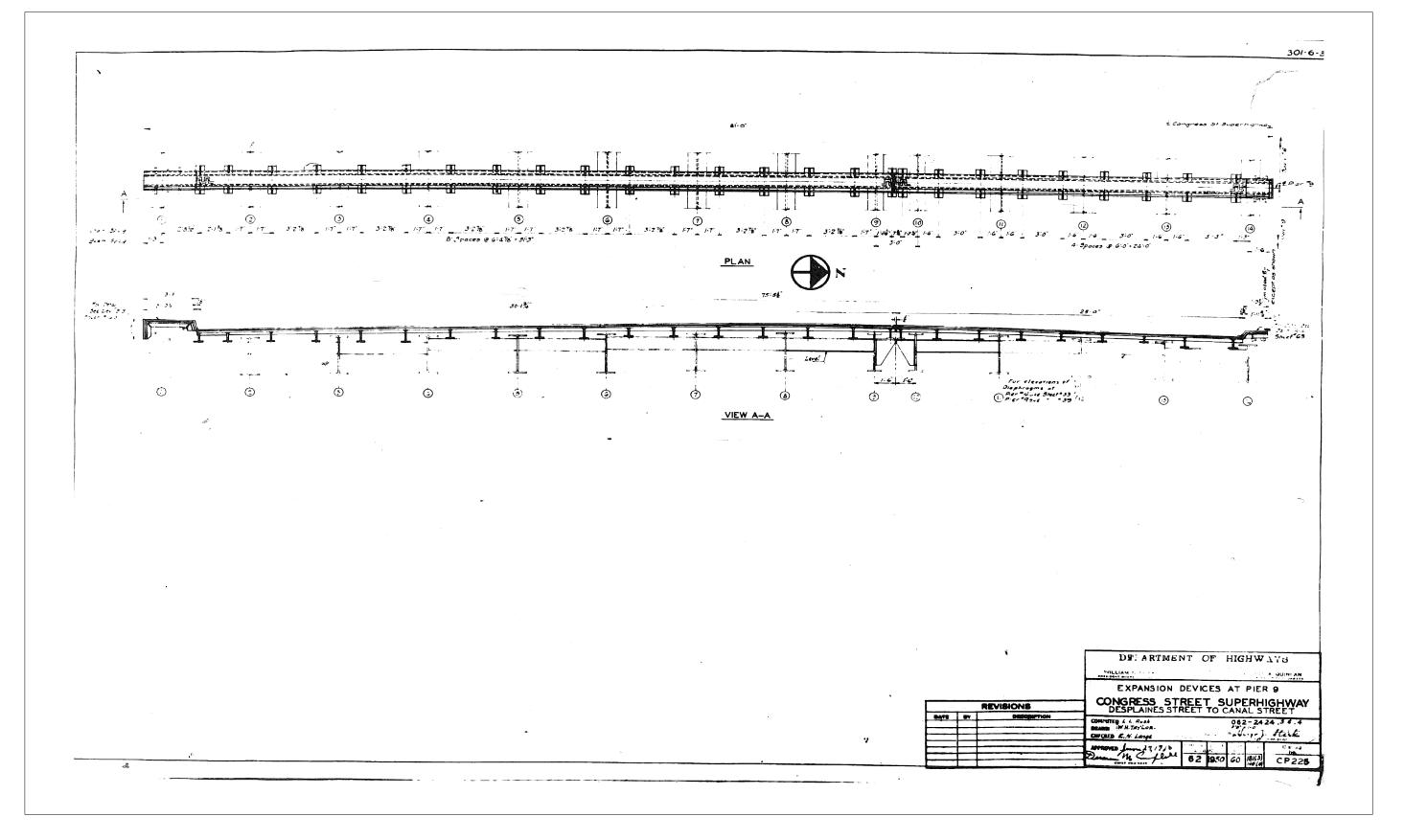
EXISTING PLANS		SECTION	COUNTY	TOTAL SHEETS	SHEE NO.
STRUCTURE NO. 016-0461	90/94/290	2014-004 R&B (WB)	COOK	706	480
STRUCTURE NO. 010-0401			CONTRACT	NO. (	60X78
SHEET NO. 58 OF 194 SHEETS		ILLINOIS FED.	AID PROJECT		



	USER NAME = pateld	DESIGNED -	REVISED -	
F		CHECKED -	REVISED -	
	PLOT SCALE = N.T.S.	DRAWN - DCP	REVISED -	
	PLOT DATE = 3/23/2016	CHECKED - JIG	REVISED -	

STATE OF ILLINOIS	
DEPARTMENT OF TRANSPORTATION	

EXISTING PLANS		SECTION		COUNTY	TOTAL SHEETS	SHEET NO.
TRUCTURE NO. 016-0461	90/94/290	2014-004 R&B (W	VB)	соок	706	481
IRUCTURE NU. 010-0461				CONTRACT	NO. 6	0X78
ET NO. 59 OF 194 SHEETS		ILLINOIS FE	ED. AII	PROJECT		

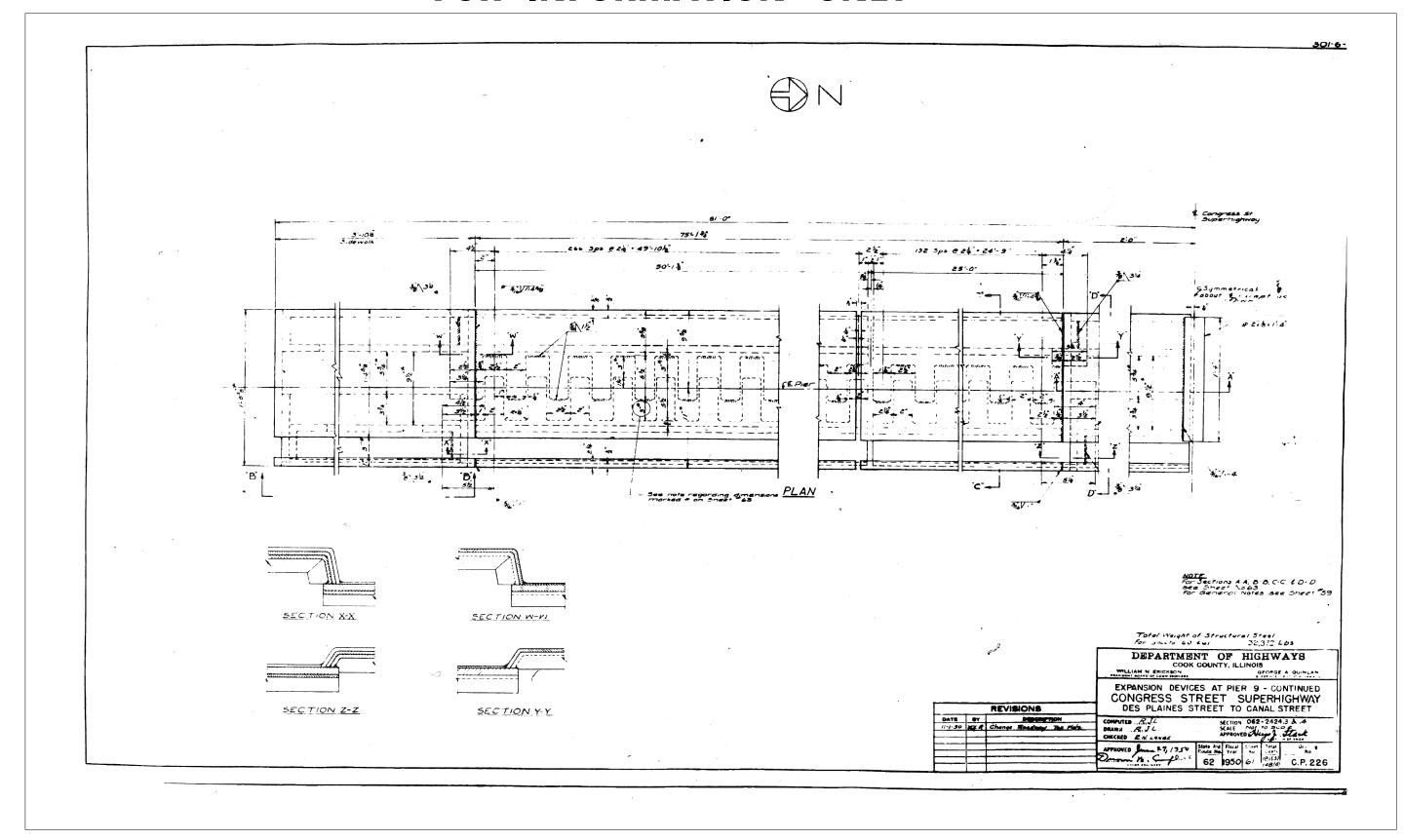


PARSONS
BRINCKERHOFF
PLOT SCALE = N.T.S.
PLOT DATE = 3/23/

STATE OF ILLINOIS
DEPARTMENT OF TRANSPORTATION

EXISTING PLANS
STRUCTURE NO. 016-0461

SHEET NO. 60 OF 194 SHEETS

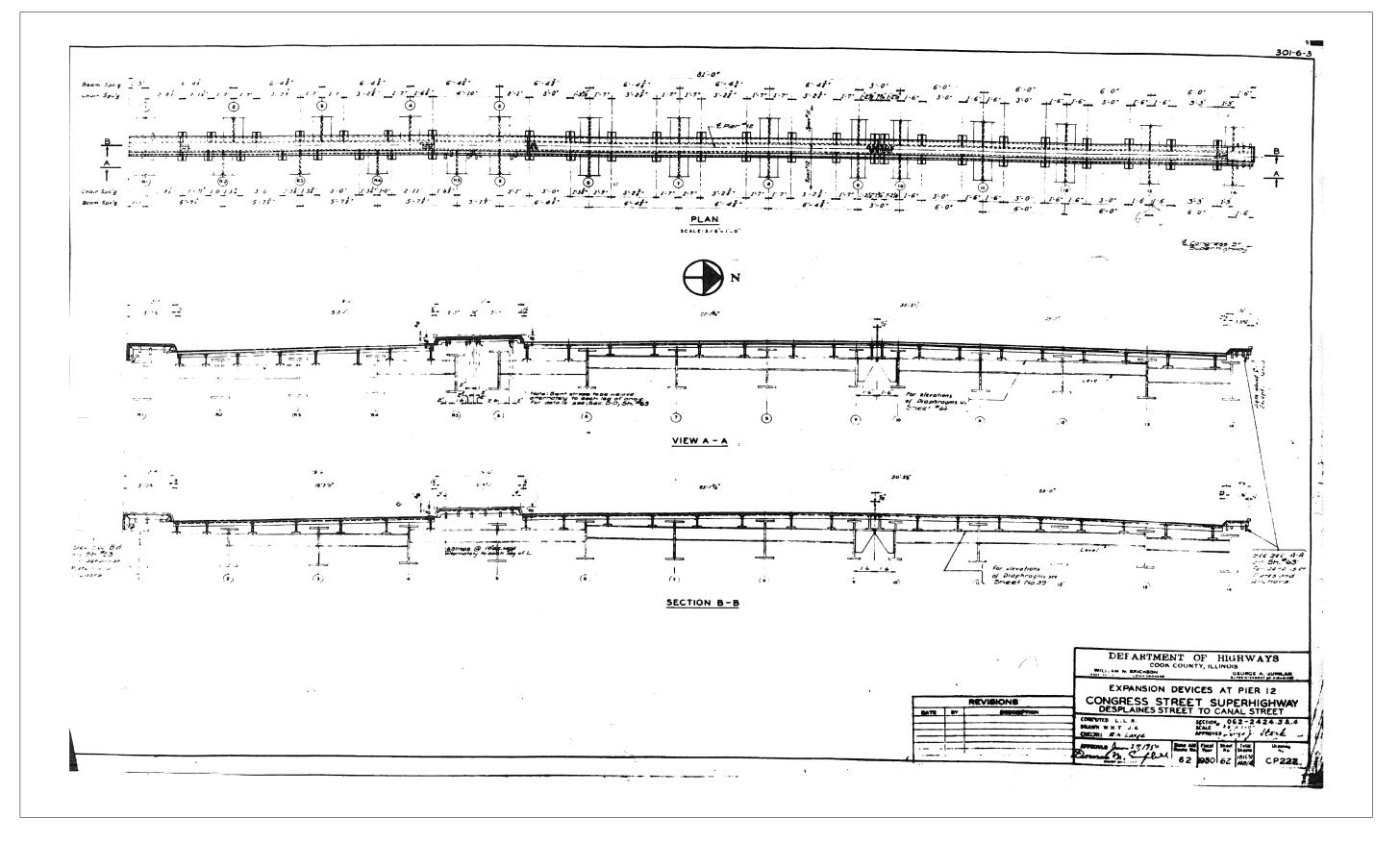


5		t
	PARSONS	
5	PARSONS BRINCK <b>ER</b> HOFF	F
2		F

	USER NAME = pateId	DESIGNED -	REVISED -
		CHECKED -	REVISED -
IOFF	PLOT SCALE = N.T.S.	DRAWN - DCP	REVISED -
	PLOT DATE = 3/23/2016	CHECKED - JIG	REVISED -

STATE OF ILLINOIS	
DEPARTMENT OF TRANSPORTATION	N

EXISTING PLANS	F.A.I. RTE.	SECTION	COUNTY	TOTAL SHEETS	SHEET NO.
TRUCTURE NO. 016-0461	90/94/290	2014-004 R&B (WB)	COOK	706	483
IKUCTUKE NU. UIB-U461			CONTRACT	NO. 6	OX78
ET NO. 61 OF 194 SHEETS		ILLINOIS FED.	AID PROJECT		



PARSONS BRINCKERHOFF

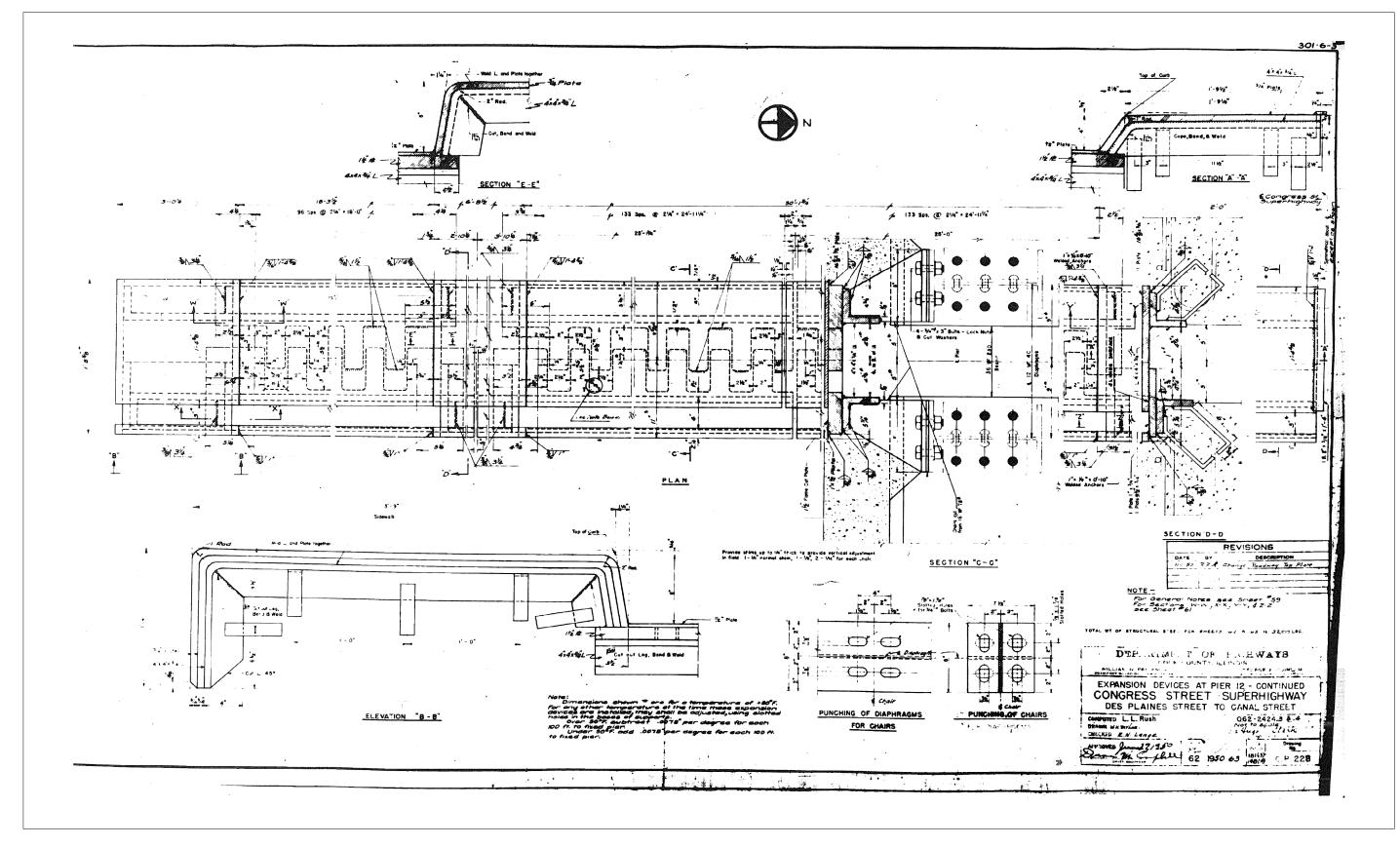
STATE OF ILLINOIS
DEPARTMENT OF TRANSPORTATION

EXISTING PLANS
STRUCTURE NO. 016-0461
SHEET NO. 62 OF 194 SHEETS

F.A.I. SECTION COUNTY TOTAL SHEETS NO.
90/94/290 2014-004 R&B (WB) COOK 706 484

CONTRACT NO. 60X78

| Illinois | Fed. aid | Project

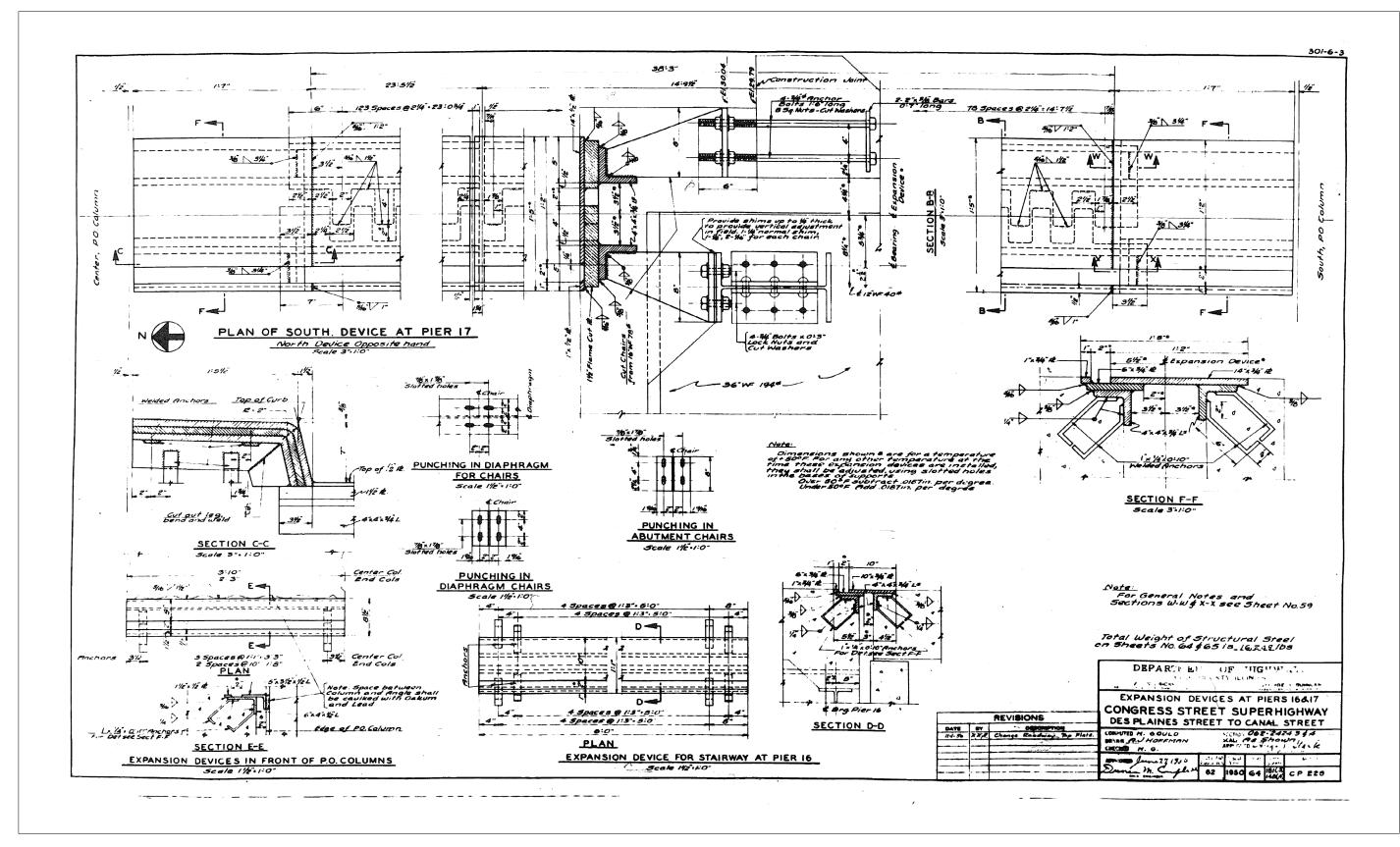


אטט זטרט	<b>P</b> ARSONS BRINCK <b>ER</b> HOFF
1001	BRINCKERHOFF

	USER NAME = p	pateld	DESIGNED	=		REVISED	-	
			CHECKED	-		REVISED	-	
FF	PLOT SCALE = N	I.T.S.	DRAWN	-	DCP	REVISED	-	
-	PLOT DATE = 3	3/23/2016	CHECKED	-	JIG	REVISED	-	

STATE OF ILLINOIS
DEPARTMENT OF TRANSPORTATION

EXISTING PLANS		SECTION
STRUCTURE NO. 016-0461		2014-004 R&B
31110C10HL 140. 010-0401		
SHEET NO. 63 OF 194 SHEETS		ILLINOIS
CHEET WELL SO OF 15 TO CHEET S		ILLINOIS

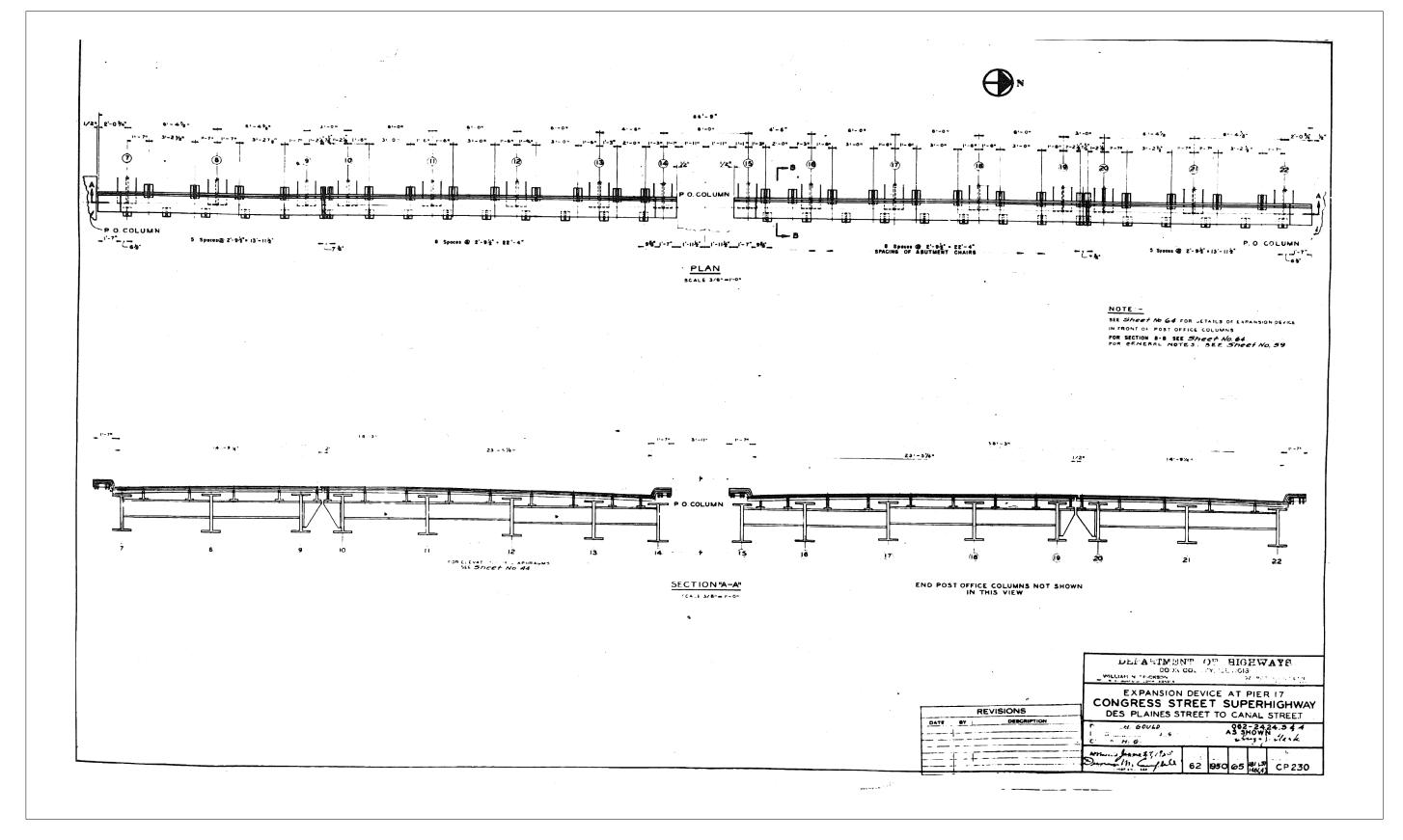


Ś		1
	PARSONS	
2	<b>P</b> ARSONS BRINCK <b>ER</b> HOFF	F

	USER NAME = p	pateld	DESIGNED	=		REVISED	-	
			CHECKED	-		REVISED	-	
FF	PLOT SCALE = N	I.T.S.	DRAWN	-	DCP	REVISED	-	
-	PLOT DATE = 3	3/23/2016	CHECKED	-	JIG	REVISED	-	

STATE OF ILLINOIS	
DEPARTMENT OF TRANSPORTATION	

EXISTING PLANS		SECTION	COUNTY	TOTAL SHEETS	SHE
TRUCTURE NO. 016-0461	90/94/290	2014-004 R&B (WB)	COOK	706	48
			CONTRACT	NO. 6	90X.
ET NO. 64 OF 194 SHEETS		ILLINOIS FED.	AID PROJECT		

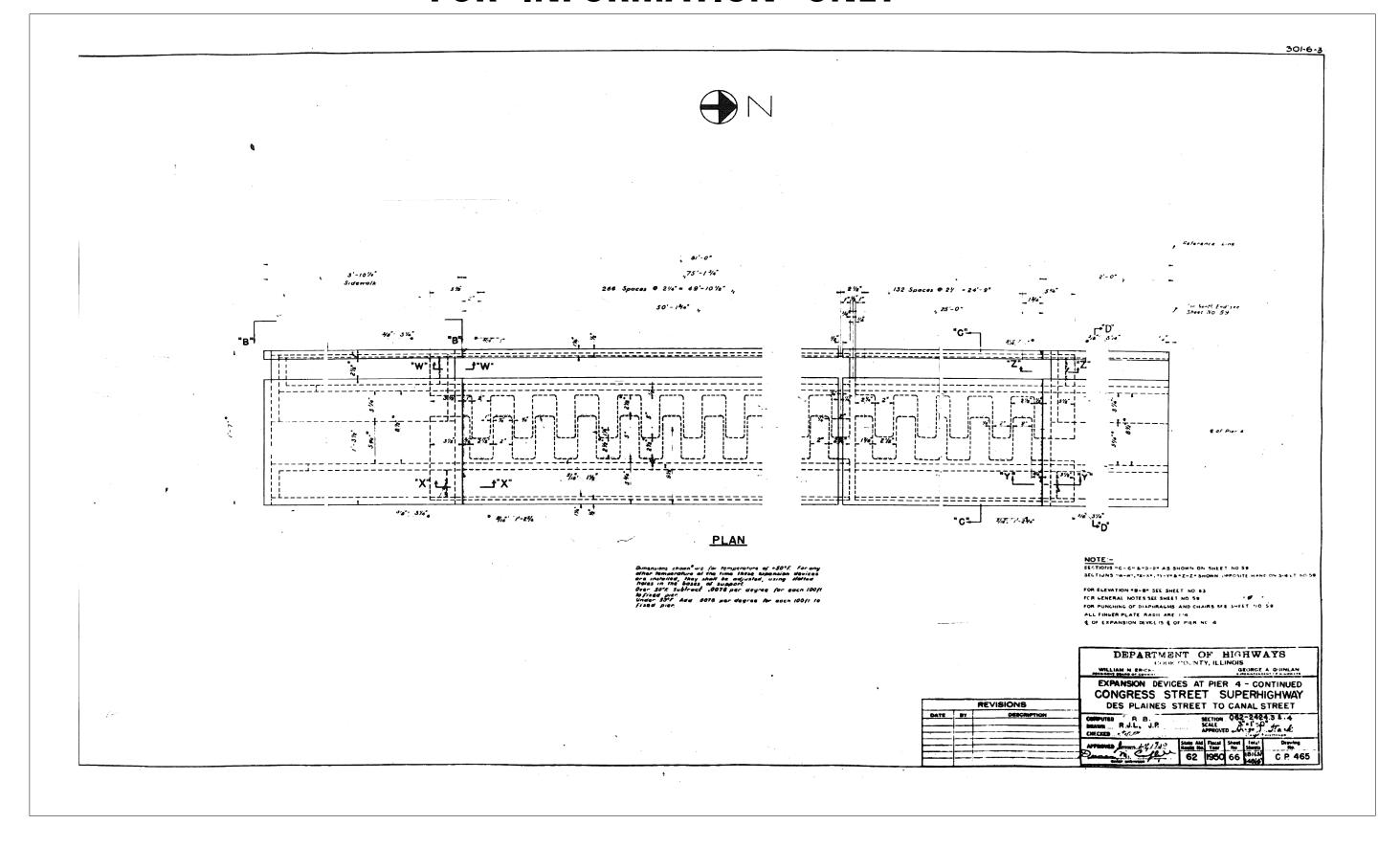


Š		l
۱- ۱-	PARSONS	l
746	PARSONS BRINCK <b>ER</b> HOFF	Ī
10		İ

	USER NAME = pateId	DESIGNED -	REVISED -
vs		CHECKED -	REVISED -
ERHOFF	PLOT SCALE = N.T.S.	DRAWN - DCP	REVISED -
	PLOT DATE = 3/23/2016	CHECKED - JIG	REVISED -

STATE OF ILLINOIS	
DEPARTMENT OF TRANSPORTATION	

EXISTING PLANS	F.A.I. RTE.	SECTION		COUNTY	TOTAL SHEETS	SHEET NO.
	90/94/290	2014-004 R&B	(WB)	соок	706	487
STRUCTURE NO. 016-0461				CONTRACT	NO. 6	0X78
SHEET NO. 65 OF 194 SHEETS		ILLINOIS	FED. AI	D PROJECT		

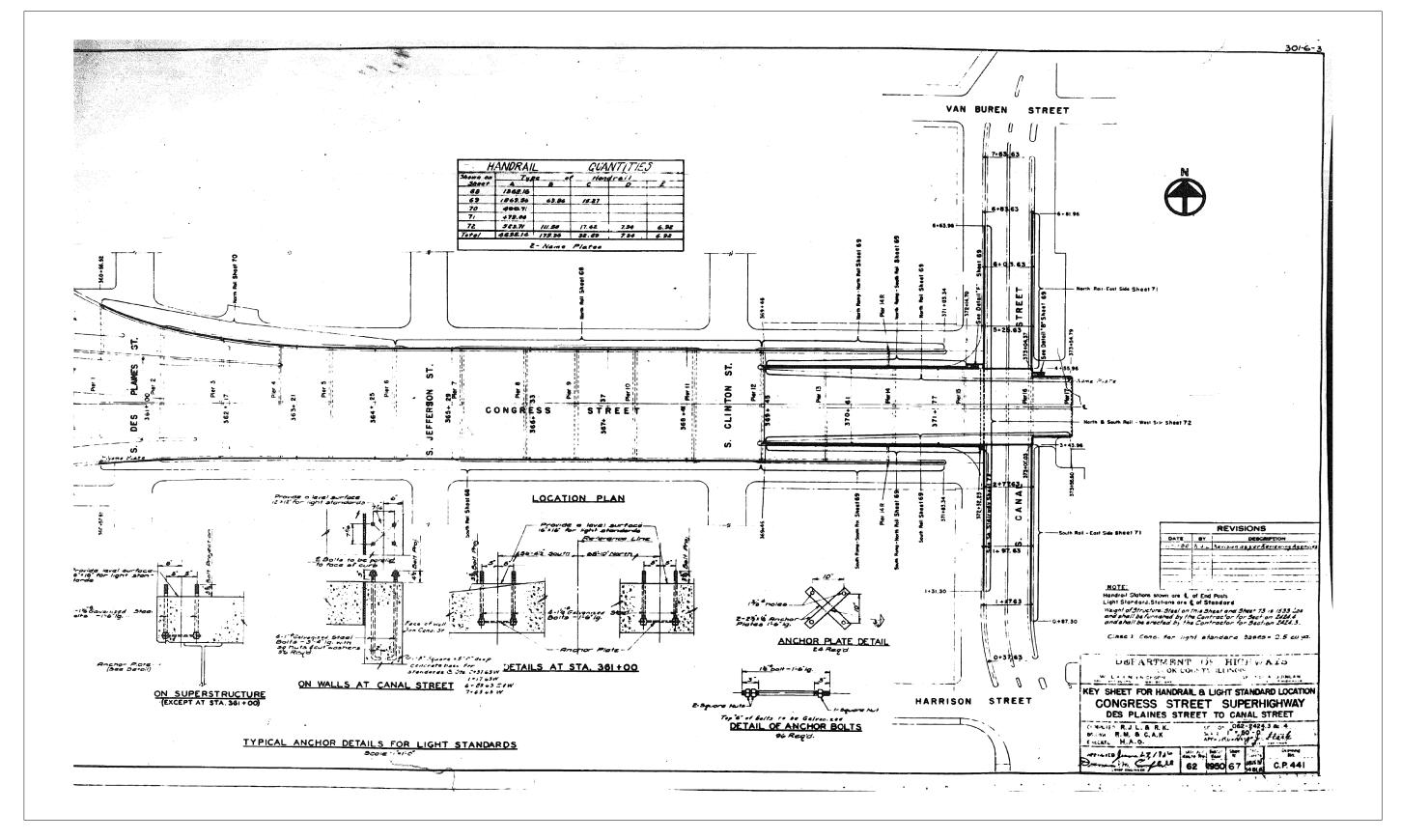


5		t
	PARSONS	
5	PARSONS BRINCK <b>ER</b> HOFF	F
2		F

	user name = pateld	DESIGNED -	REVISED -
IS		CHECKED -	REVISED -
<b>ERHOFF</b>	PLOT SCALE = N.T.S.	DRAWN - DCP	REVISED -
	PLOT DATE = 3/23/2016	CHECKED - JIG	REVISED -

STATE OF ILLINOIS	
DEPARTMENT OF TRANSPORTATION	N

EXISTING PLANS STRUCTURE NO. 016–0461		SECTION	COUNTY	TOTAL SHEETS	SHEE NO.
		2014-004 R&B (WB)	COOK	706	488
			CONTRACT	NO. 6	0X78
HEET NO. 66 OF 194 SHEETS		ILLINOIS FED. AID PROJECT			

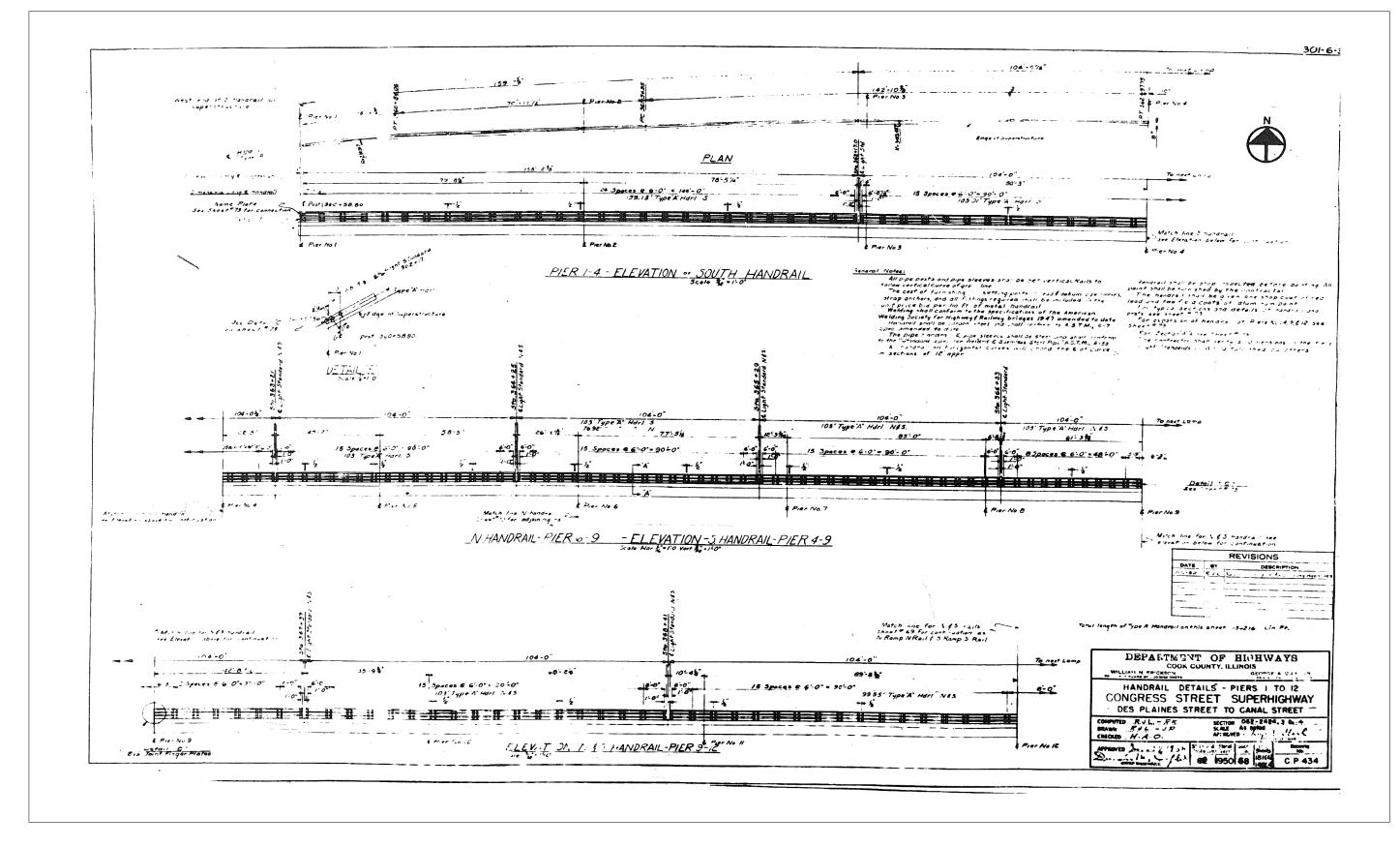


Š		l
۱- ۱-	PARSONS	l
746	<b>P</b> ARSONS BRINCK <b>ER</b> HOFF	Ī
9		Ī

	USER NAME = pateld	DESIGNED -	REVISED -	
		CHECKED -	REVISED -	
F	PLOT SCALE = N.T.S.	DRAWN - DCP	REVISED -	
-	PLOT DATE = 3/23/2016	CHECKED - JIG	REVISED -	

STATE OF ILLINOIS	
DEPARTMENT OF TRANSPORTATION	

EXISTING PLANS	F.A.I. RTE.	SECTION		COUNTY	TOTAL SHEETS	SHE
	90/94/290	2014-004 R&B	(WB)	соок	706	48
INUCTURE NO. 010-0401				CONTRACT	NO. 6	50X.
ET NO. 67 OF 194 SHEETS		ILLINOIS	FED. AII	PROJECT		

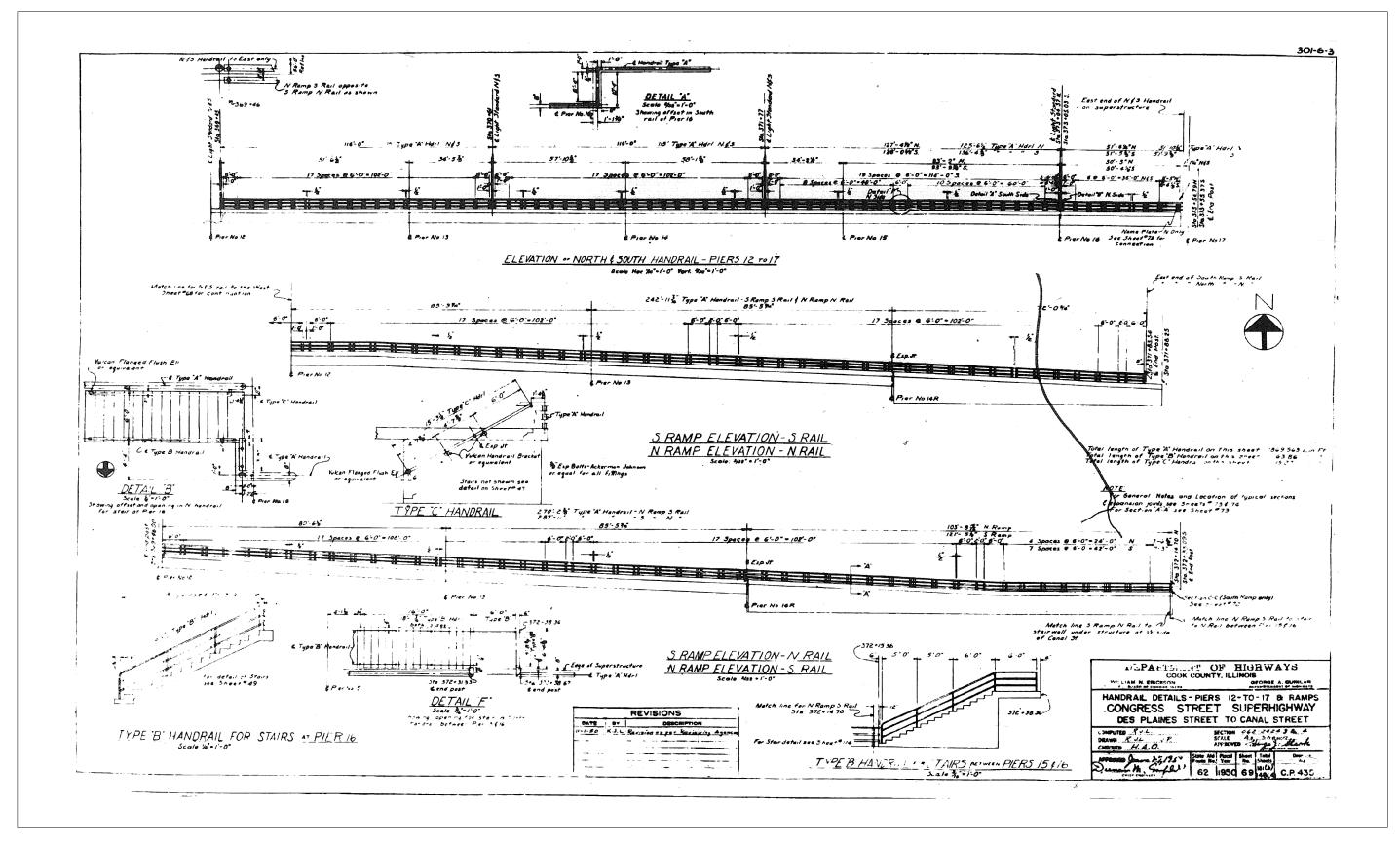


:	
3	DA DOOMO
	PAKSUNS
;	PARSONS BRINCK <b>ER</b> HOFF
	RRINCKFRHOFF
í	Dillitoitellioi
٠ ا	

	user name = pateid	DESIGNED -	REVISED -	
		CHECKED -	REVISED -	
FF	PLOT SCALE = N.T.S.	DRAWN - DCP	REVISED -	
-	PLOT DATE = 3/23/2016	CHECKED - JIG	REVISED -	

STATE OF ILLINOIS	
DEPARTMENT OF TRANSPORTATI	ON

EXISTING PLANS		SECTION	COUNTY	TOTAL SHEETS	SHEE NO.
		2014-004 R&B (WB)	COOK	706	490
STRUCTURE NO. 016-0461			CONTRACT	NO. 6	50X78
SHEET NO. 68 OF 194 SHEETS		ILLINOIS FED. A	D PROJECT		

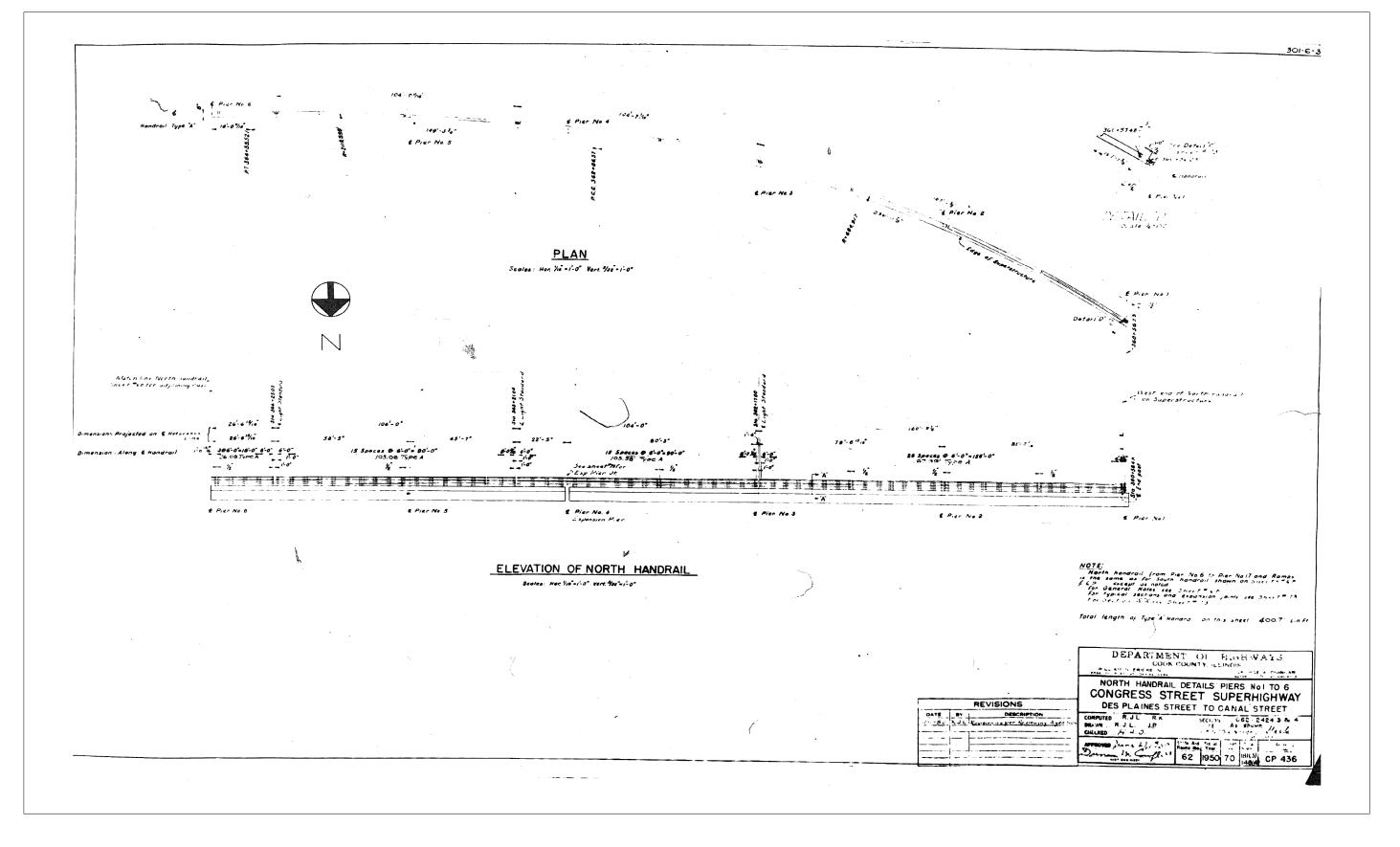


	l
PARSONS	ĺ
<b>BRINCKERHOFF</b>	
	Ī

	USER NAME = pateId	DESIGNED -	REVISED -
		CHECKED -	REVISED -
F	PLOT SCALE = N.T.S.	DRAWN - DCP	REVISED -
-	PLOT DATE = 3/23/2016	CHECKED - JIG	REVISED -

STATI	OF ILL	INOIS
DEPARTMENT	OF TRA	NSPORTATION

EXISTING PLANS	F.A.I. RTE.	SECTION	COUNTY	TOTAL SHEETS	SHEE NO.
	90/94/290	2014-004 R&B (WB)	COOK	706	491
STRUCTURE NO. 016-0461			CONTRACT	NO.	60X78
SHEET NO. 69 OF 194 SHEETS		ILLINOIS FED.	AID PROJECT		

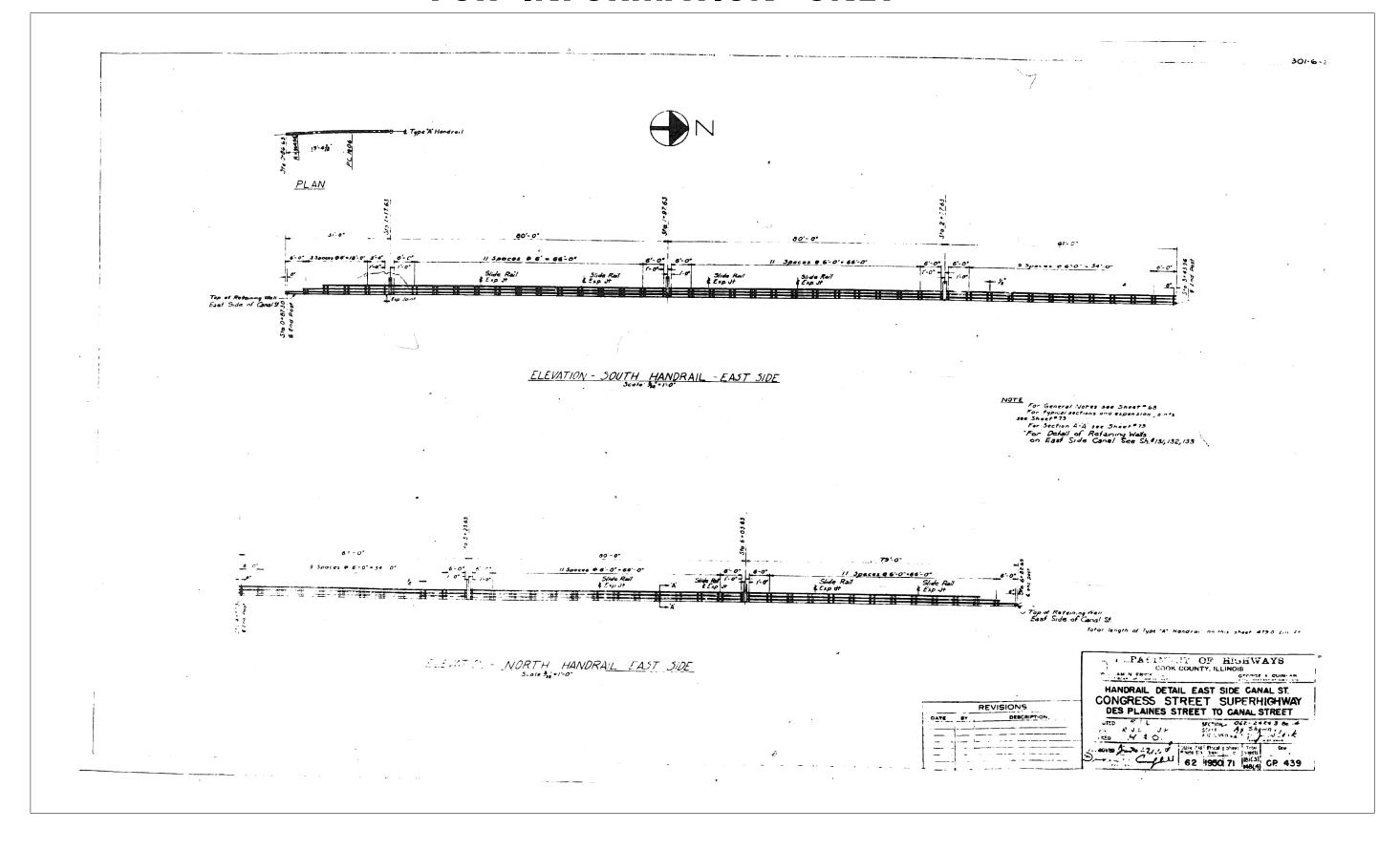


PARSONS BRINCKERHOFF

	user name = pateId	DESIGNED -	REVISED -	
		CHECKED -	REVISED -	
F	PLOT SCALE = N.T.S.	DRAWN - DCP	REVISED -	
	PLOT DATE = 3/23/2016	CHECKED - JIG	REVISED -	

STATE OF ILLINOIS	
DEPARTMENT OF TRANSPORTATION	

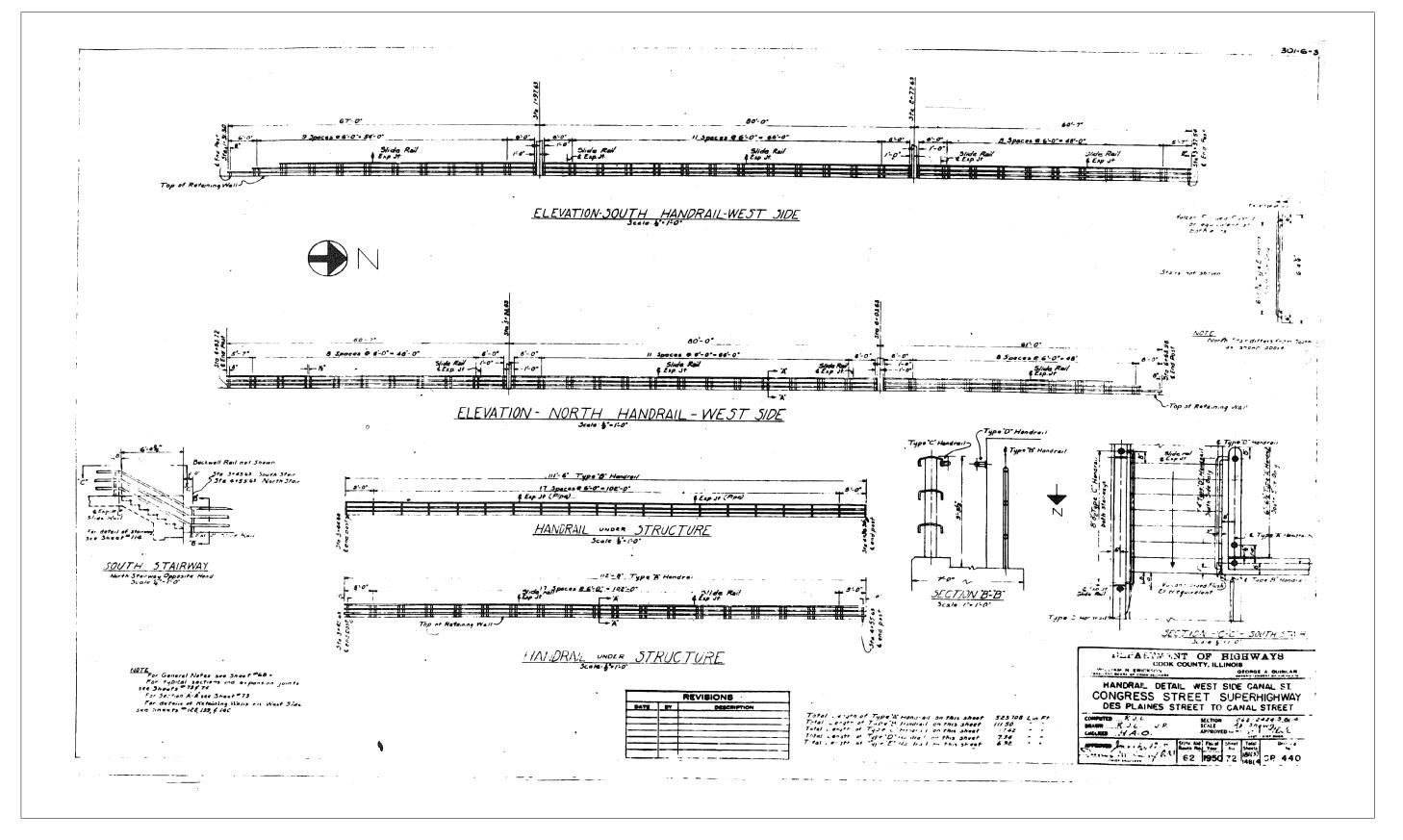
EXISTING PLANS	F.A.I. RTE.	SEC	CTION	_
STRUCTURE NO. 016-0461		2014-004	R&B	(
SHEET NO. 70 OF 194 SHEETS		1	LLINOIS	Г



	USER NAME = pateid	DESIGNED -	REAISED -	
		CHECKED -	REVISED -	
FF	PLOT SCALE = N.T.S.	DRAWN - DCP	REVISED -	
	PLOT DATE = 3/23/2016	CHECKED - JIG	REVISED -	

STATE OF ILLINOIS	
DEPARTMENT OF TRANSPORTATION	

EXISTING PLANS	F.A.I. RTE.	SECTION		COUNTY	TOTAL SHEETS	SHEET NO.
	90/94/290	2014-004 R&B	(WB)	соок	706	493
STRUCTURE NO. 016-0461				CONTRACT	NO. 6	0X78
SHEET NO. 71 OF 194 SHEETS		ILLINOIS	FED. AII	PROJECT		

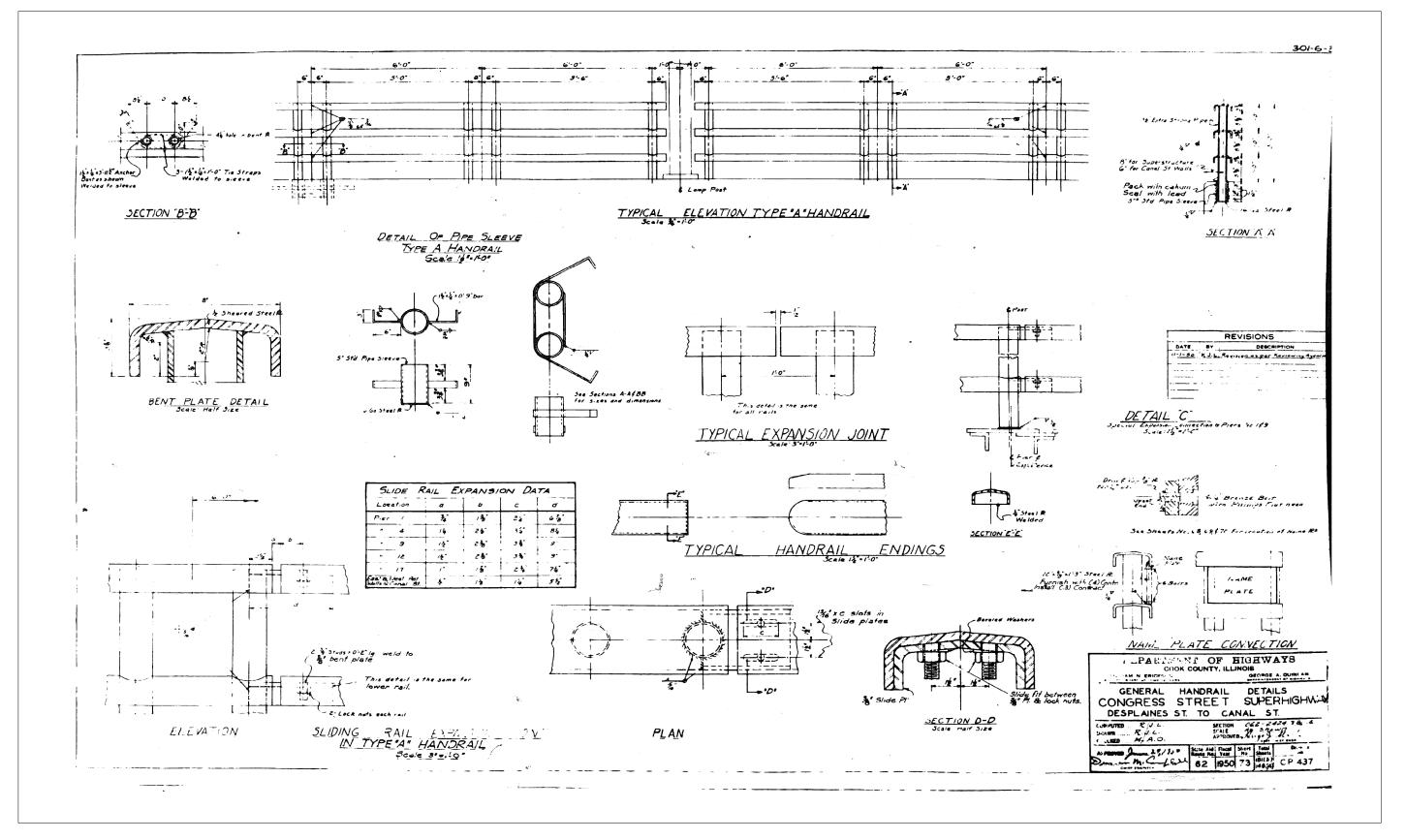


PARSONS	
<b>BRINCKERHOFF</b>	I
	Ī

	user name = pateld	DESIGNED -	REVISED -	
		CHECKED -	REVISED -	
FF	PLOT SCALE = N.T.S.	DRAWN - DCP	REVISED -	
	PLOT DATE = 3/23/2016	CHECKED - JIG	REVISED -	ĺ

STATE OF ILLINOIS	
DEPARTMENT OF TRANSPORTATI	ON

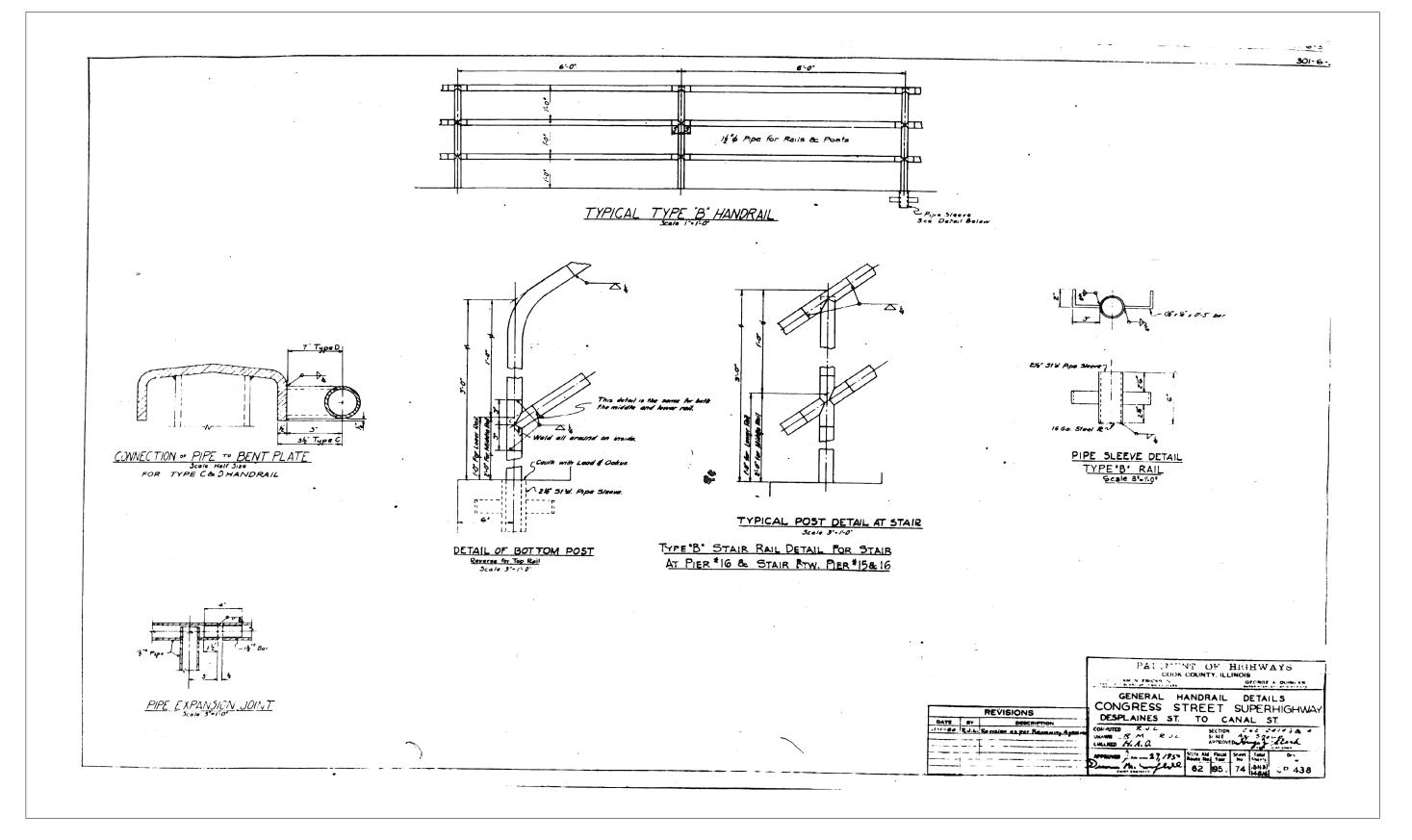
EXISTING PLANS	F.A.I. RTE.	SECTION	COUNTY	TOTAL SHEETS	SHEE NO.
	90/94/290	2014-004 R&B (WB)	соок	706	494
			CONTRACT	NO. 6	50X78
SHEET NO. 72 OF 194 SHEETS		ILLINOIS FED. A	ID PROJECT		



	USER NAME = pateId	DESIGNED -	REVISED -
		CHECKED -	REVISED -
F	PLOT SCALE = N.T.S.	DRAWN - DCP	REVISED -
•	PLOT DATE = 3/23/2016	CHECKED - JIG	REVISED -

STATE OF ILLINOIS	
DEPARTMENT OF TRANSPORTA	TION

EXISTING PLANS	F.A.I. RTE.	SECTION	COUNTY	TOTAL SHEETS	SHEE NO.
	90/94/290	2014-004 R&B (WB)	соок	706	495
			CONTRACT	NO. 6	0X78
SHEET NO. 73 OF 194 SHEETS		ILLINOIS FED. A	ID PROJECT		

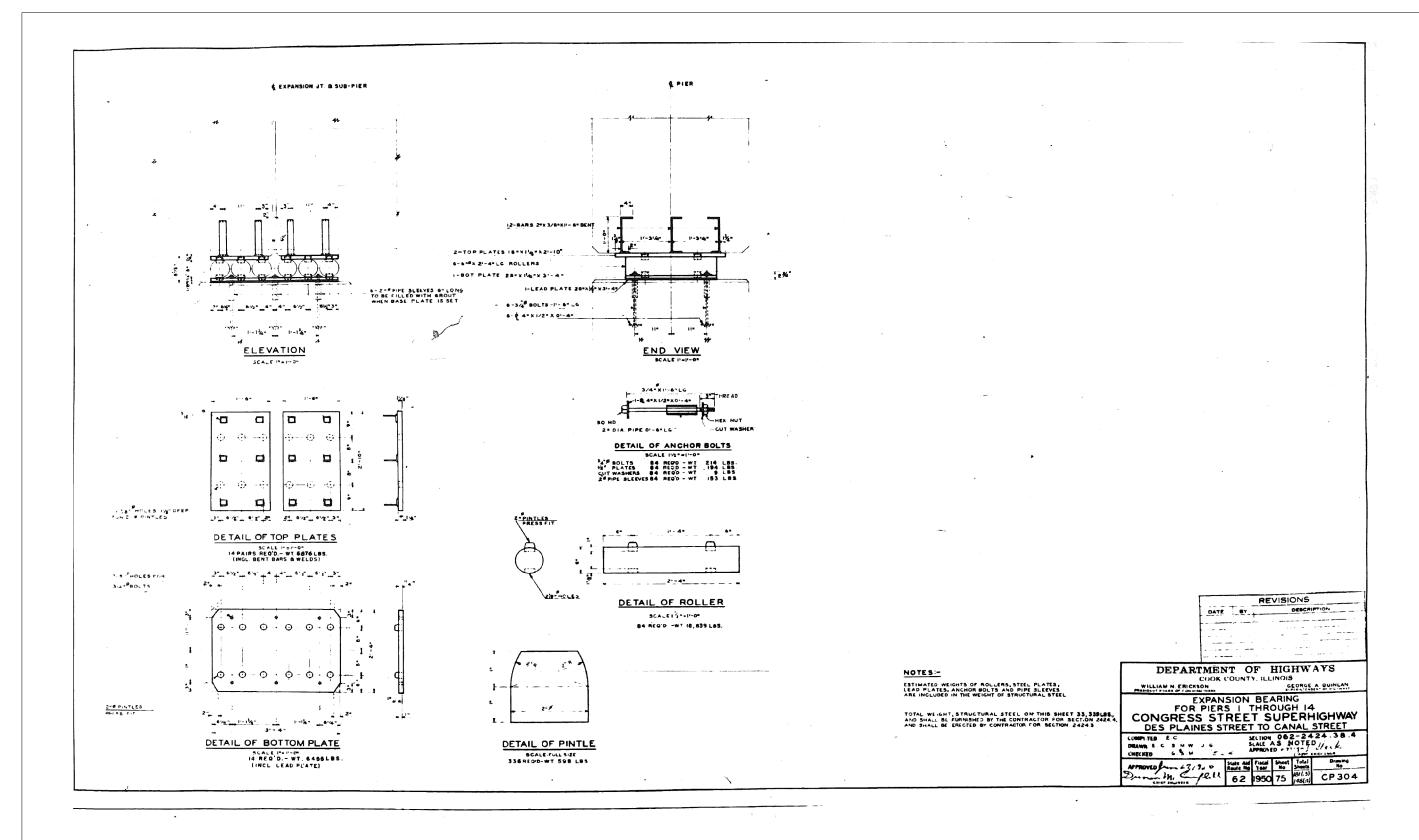


	U
<b>PARSONS</b>	
BRINCKERHOFF	Pi
	PI

DESIGNED -	REVISED -
CHECKED -	REVISED -
DRAWN - DCP	REVISED -
CHECKED - JIG	REVISED -
	CHECKED - DRAWN - DCP

STATE OF ILLINOIS	
DEPARTMENT OF TRANSPORTATION	

EXISTING PLANS STRUCTURE NO. 016–0461	F.A.I. RTE.	SECTION		COUNTY	TOTAL SHEETS	SHEET NO.
	90/94/290	2014-004 R&B	(WB)	соок	706	496
31NUCTURE NO. 010-0401				CONTRACT	NO. 6	0X78
SHEET NO. 74 OF 194 SHEETS		ILLINOIS	FED. AII	PROJECT		

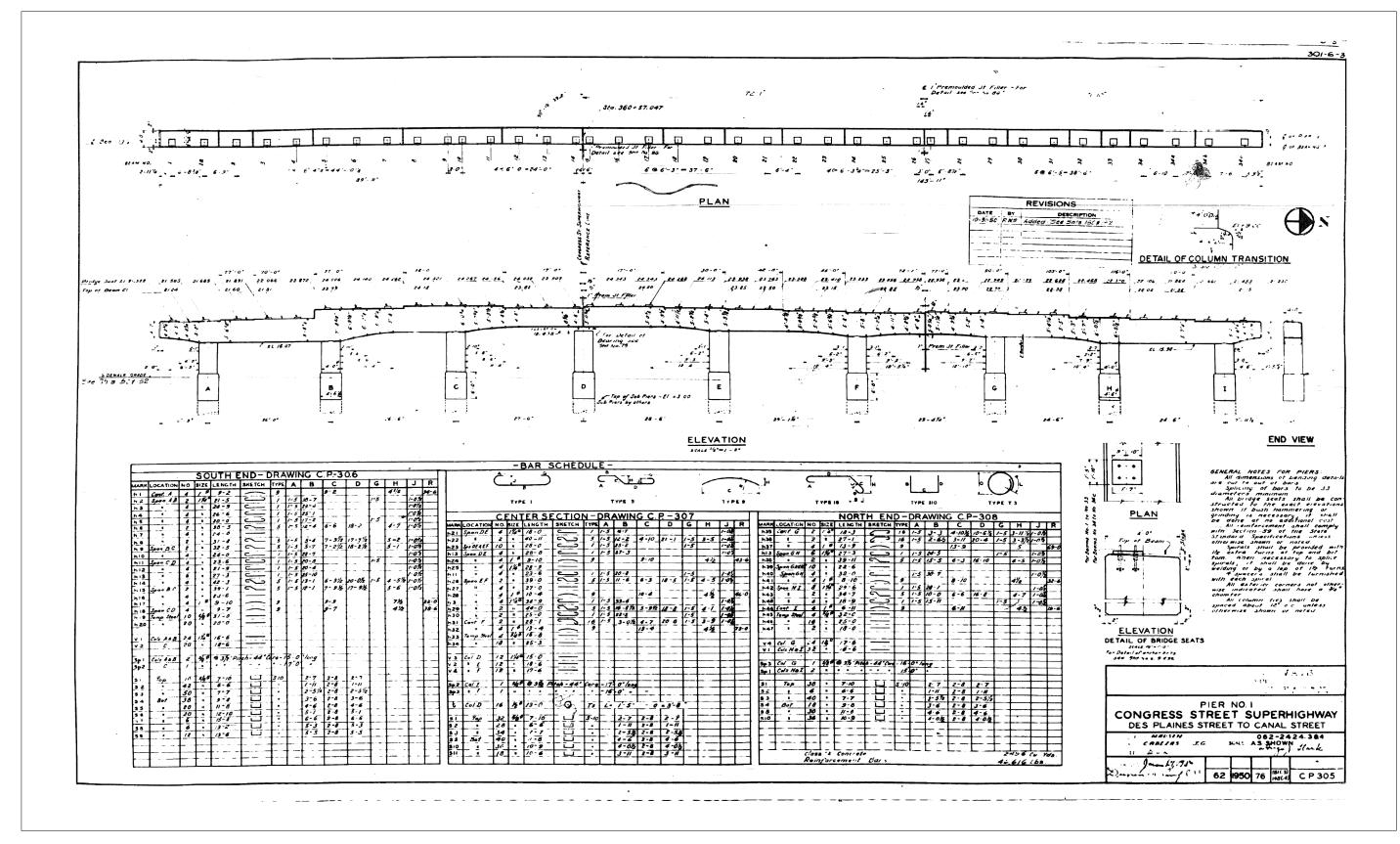


5		ı
	PARSONS	
5	PARSONS BRINCK <b>ER</b> HOFF	F
2		-

	user name = pateld	DESIGNED -	REVISED -	
		CHECKED -	REVISED -	
<i>IOFF</i>	PLOT SCALE = N.T.S.	DRAWN - DCP	REVISED -	
	PLOT DATE = 3/23/2016	CHECKED - JIG	REVISED -	

STATE OF IL	LINOIS.
DEPARTMENT OF TR	ANSPORTATION

EXISTING PLANS	F.A.I. RTE.	SECTION	COUNTY	TOTAL SHEETS	SHE
TRUCTURE NO. 016-0461	90/94/290	2014-004 R&B (WB)	COOK	706	49
INUCTURE NO. 010-0401			CONTRACT	NO. 6	OX7
ET NO. 75 OF 194 SHEETS		ILLINOIS FED. AI	D PROJECT		

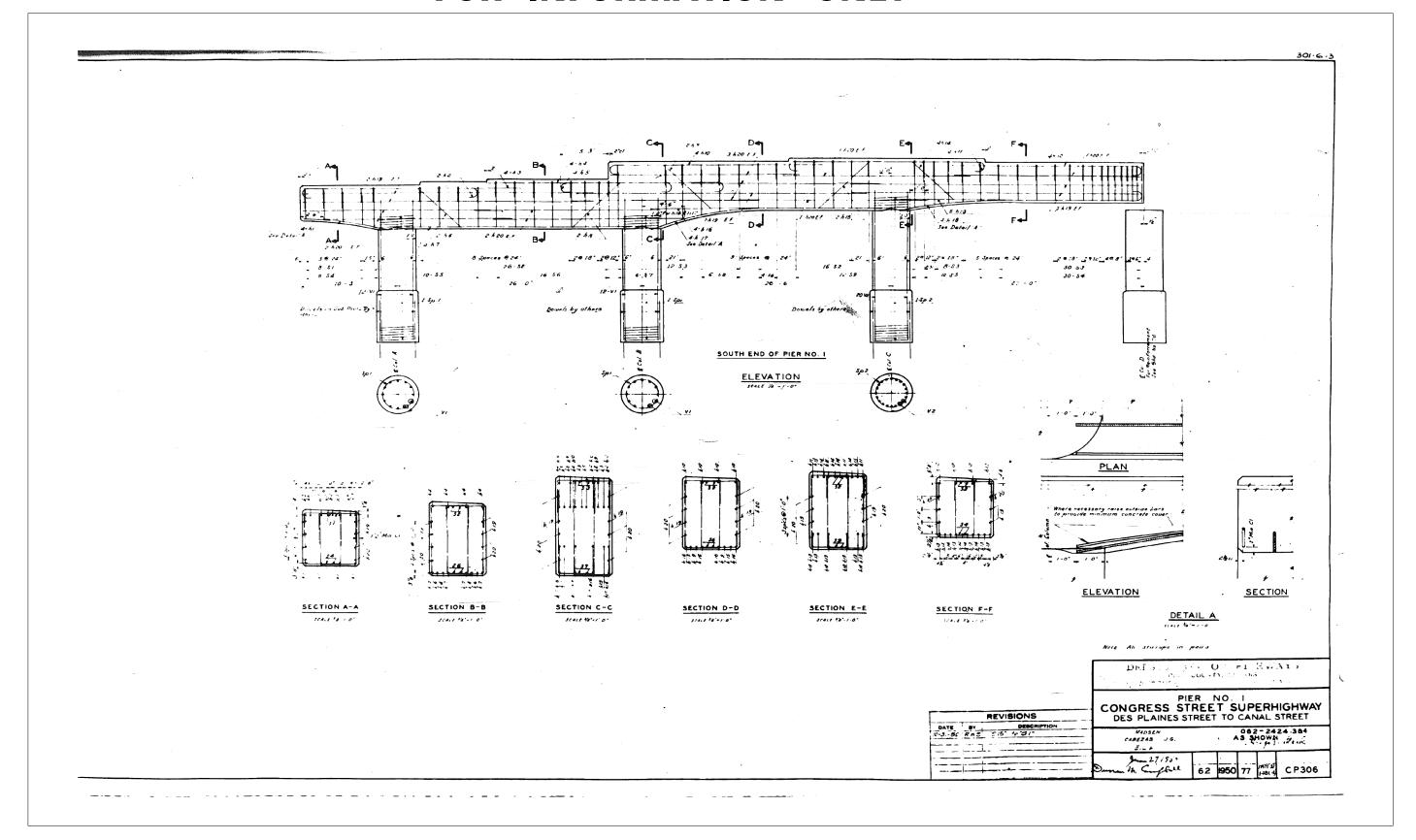


	Ţ
PARSONS	
<b>BRINCKERHOFF</b>	Ĺ
	1

	USER NAME = pateId	DESIGNED -	REVISED -	
		CHECKED -	REVISED -	
FF	PLOT SCALE = N.T.S.	DRAWN - DCP	REVISED -	
-	PLOT DATE = 3/23/2016	CHECKED - JIG	REVISED -	

STATE	OF ILLINOIS	
DEPARTMENT	OF TRANSPORTATIO	N

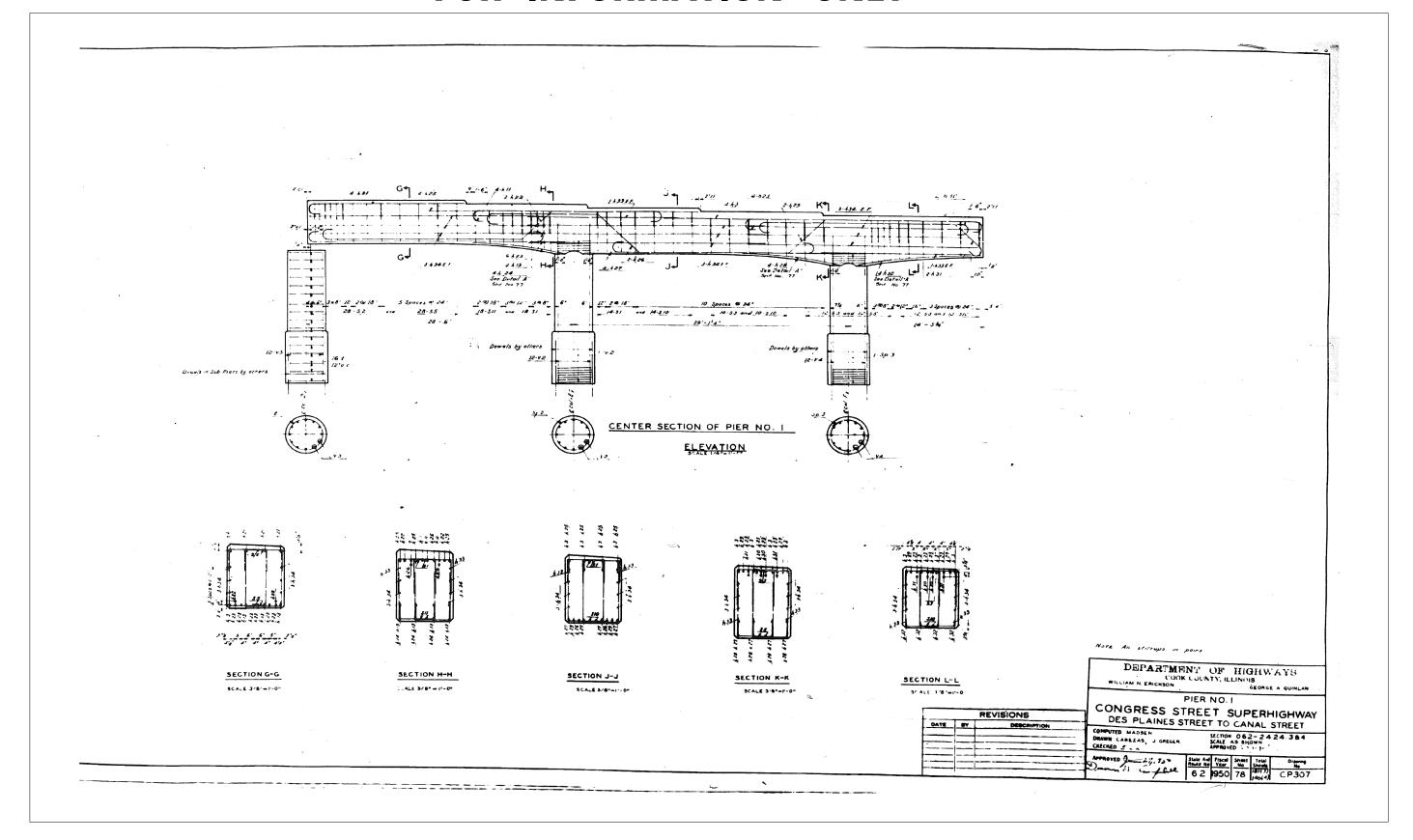
EXISTING PLANS STRUCTURE NO. 016-0461 SHEET NO. 76 OF 194 SHEETS		SECTION	COUNTY	TOTAL SHEETS	SHEET NO.
		2014-004 R&B (WB)	COOK	706	498
			CONTRACT	NO. 6	0X78
		ILLINOIS FED. A	ID PROJECT		



	USER NAME = pateId	DESIGNED -	REVISED -	
		CHECKED -	REVISED -	
F	PLOT SCALE = N.T.S.	DRAWN - DCP	REVISED -	
-	PLOT DATE = 3/23/2016	CHECKED - JIG	REVISED -	

STATE OF ILLINOIS	
DEPARTMENT OF TRANSPORTATIO	N

EXISTING PLANS		SECTION	COUNTY	TOTAL SHEETS	SHEET NO.
STRUCTURE NO. 016-0461	90/94/290	2014-004 R&B (WB)	соок	706	499
STRUCTURE NO. 010-0401			CONTRACT	NO. 6	OX78
SHEET NO. 77 OF 194 SHEETS		ILLINOIS FED. A	D PROJECT		



	USER NAME = pateld	DESIGNED -	REVISED -	
		CHECKED -	REVISED -	
<b>OFF</b>	PLOT SCALE = N.T.S.	DRAWN - DCP	REVISED -	
	PLOT DATE = 3/23/2016	CHECKED - JIG	REVISED -	

STATE OF ILLINOIS	
DEPARTMENT OF TRANSPORTATION	N

EXISTING PLANS	F.A.I. RTE.	SECTION	COUNTY	TOTAL SHEETS	SHEE NO.
STRUCTURE NO. 016-0461	90/94/290	2014-004 R&B (WB)	соок	706	500
			CONTRACT	NO. 6	OX78
SHEET NO. 78 OF 194 SHEETS		ILLINOIS FED. A	ID PROJECT		