06-12-2015 LETTING ITEM 051

STATE OF ILLINOIS

DEPARTMENT OF TRANSPORTATION

**DIVISION OF HIGHWAYS** 

PROPOSED HIGHWAY PLANS

F.A.P. ROUTE 525 (US 20)

**SECTION: (6B)P** 

TYPE of IMPROVEMENT: BRIDGE PAINTING

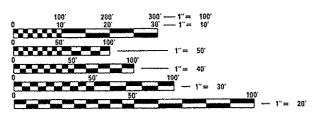
**WINNEBAGO COUNTY** 

**CHERRY VALLEY TOWNSHIP - SECTION 1** 

FOR INDEX OF SHEETS, SEE SHEET NO. 2 FOR STATE STANDARDS, SEE SHEET NO. 2

0

0

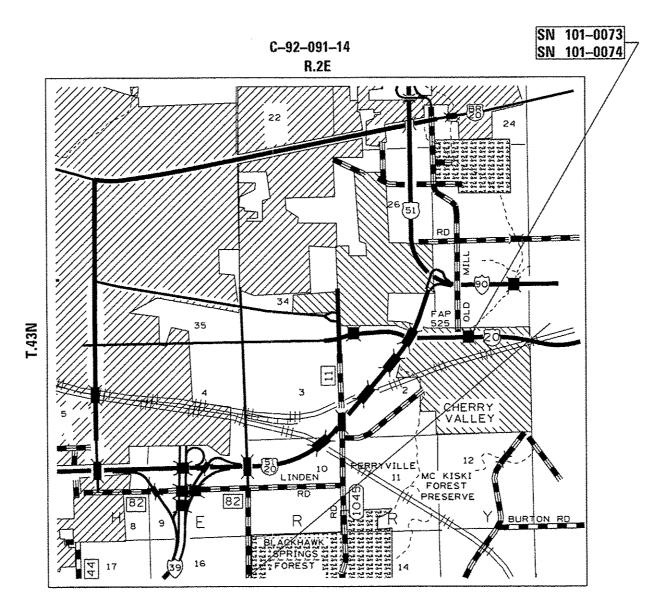


FULL SIZE PLANS HAVE BEEN PREPARED USING STANDARD ENGINEERING SCALES. REDUCED SIZED PLANS WILL NOT CONFORM TO STANDARD SCALES. IN MAKING MEASUREMENTS ON REDUCED PLANS, THE ABOVE SCALES MAY BE USED.

J.U.L.I.E.
JOINT UTILITY LOCATION INFORMATION FOR EXCAVATION
1–800–892–0123
OR 811


PROJECT ENGINEER: DAVID DOSS (815) 284–5416
PROJECT MANAGER: MAHMOUD ETEMADI (815) 284–5393

**CONTRACT NO. 64K49** 



D-92-069-14





PRINTED BY THE AUTHORITY OF THE STATE OF ILLINOIS

## INDEX OF SHEETS

1 COVER SHEET
2 INDEX OF SHEETS, STATE STANDARDS & GENERAL NOTES
3 SUMMARY OF QUANTITIES
4 STAGING TYPICAL
5-9 TRAFFIC CONTROL PLAN FOR SN 101-0073 & 101-0074
10-12 TYPICAL PAVEMENT MARKINGS (DIST STD 41.1)
13 PAINTING DETAILS (DIST STD 44.1)

14 - 16A. EXISTING PLAN SHEETS (FOR INFORMATION ONLY)

## **STATE STANDARDS**

000001 - 06	STANDARD	SYMBOLS.	ABBREVIATIONS,	AND	PATTERNS
-------------	----------	----------	----------------	-----	----------

001006 DECIMAL EQUIVALENTS OF AN INCH AND FOOT

701006 - 05 OFF ROAD OPERATIONS, 2L, 2W, 15'(4.5 m) TO 24" (600 mm) FROM PAVEMENT EDGE

701101 - 04 OFF ROAD MOVING OPERATIONS, 2L, 2W, DAY ONLY

701106 - 02 OFF ROAD OPERATIONS, MULTILANE, MORE THAN 15' (4.5m) AWAY

701400 - 07 APPROACH TO LANE CLOSURE, FREEWAY/EXPRESSWAY

701401 - 08 LANE CLOSURE, FREEWAY/EXPRESSWAY

701402 - 09 LANE CLOSURE, FREEWAY/EXPRESSWAY, WITH BARRIER

701422 - 07 LANE CLOSURE, MULTILANE, FOR SPEEDS 2 45 MPH TO 55 MPH

701426 - 06 LANE CLOSURE, MULTILANE, DAY OPERATIONS ONLY, FOR SPEEDS > 45 MPH

701901 - 03 TRAFFIC CONTROL DEVICES

704001 - 07 TEMPORARY CONCRETE BARRIER

720011 - 01 METAL POSTS FOR SIGNS, MARKERS & DELINEATORS

728001 - 01 TELESCOPING STEEL SIGN SUPPORT

729001 - 01 APPLICATIONS OF TYPES A & B METAL POSTS (FOR SIGNS & MARKERS)

## **GENERAL NOTES**

All Borrow/Waste/Use sites must be approved by the Department prior to removing any material from the project or initiating any earthmoving activities, including temporary stockpiling outside the limits of construction.

The Contractor shall be responsible for protecting utility property during construction operations as outlined in Article 107.31 of the Standard Specifications. A minimum of 48 hours advance notice is required for non-emergency work. The JULIE number is 800-892-0123. The following listed utilities located within the project limits or immediately adjacent to the project construction limits are members of JULIE:

#### FLECTRIC:

COMMONWEALTH EDISON COMPANY ATTN: NORA FERNANDEZ (815) 490-2869 123 ENERGY AVENUE ROCKFORD. IL 61109

#### GAS:

NICOR GAS CO. ATTN: BRUCE KOPPANG (630) 388-3046 1844 FERRY ROAD NAPERVILLE, IL 60563

#### SEWER:

ROCK RIVER WATER RECLAMATION DISTRICT ATTN; DANA CARROLL (815) 387-7400 3501 KISHWAUKEE STREET ROCKFORD, IL 61126

WATER AND SEWER:

VILLAGE OF CHERRY VALLEY ATTN: JOE CAVENY (815) 332-3441 806 EAST STATE STREET CHERRY VALLEY, IL 61016

#### CATV:

COMCAST CABLE ATTN: MICHAEL OWENS (815) 395-8977 4450 KISHWAUKEE STREET ROCKFORD, IL 61109

#### COMMUNICATIONS:

IFIBER ATTN: LANCE SANDY (815) 753-6075 3100 SYCAMORE ROAD DEKALB, IL 60115

#### TELEPHONE:

AT&T COMMUNICATIONS INC. ATTN: CARL DONAHUE (630) 552-4677 866 ROCK CREEK ROAD PLANO, IL 60545

FRONTIER ATTN: DONALD BELMORE (815) 544-6171 2239 NEWBURG ROAD BELVIDERE, IL 61008

AT&T ATTN: HECTOR GARCIA (630) 573-5465 1000 COMMERCE DRIVE OAK BROOK, IL 60523

IDOT is not a member of JULIE. If you are near any overhead lighting, intersection lighting or traffic signals, contact the IDOT Traffic Office at 815/284-5469 at least 48 hours prior to work.

Hazards behind Temporary Concrete Barrier Wall
No materials, equipment, vehicles or other hazards shall be within 2'-0" of the
temporary concrete barrier wall, measured from the closest point of the barrier
wall perpendicular to the hazard. Equipment that is actively working with 2'-0"
of the barrier wall may be allowed for a short duration, if approved by the
engineer, required for the work activity, and there is not another method
to complete the work. No materials equipment, vehicles or other hazards shall
be stored within 25' of the impact attenuators.

No Stream Permits have been procured for this project. None are required from the Regulatory Agencies as long as there is no debris falling or being placed into the stream. Any temporary fill in the stream or the compromising of the dike (if applicable) will not be allowed. If the contractor chooses to use alternate/modified construction method(s) from the aforementioned, they will be responsible for obtaining the proper permits. No relief or compensation will be given for any delays, working days charged, or calendar days expired as a result of the loss of time or delay during the re-submittal process to procure the necessary permit(s) due to the contractor choosing alternate/modified construction method(s). Absolutely no construction activities will take place without the proper permits being secured

FILE NAME =	USER HAME = dowardd	DESIGNED -	REVISED -	
D:\BAYDoes\.Winnebegg\B4K49 Eleaning &	Painting SN 101-0073 & 0074 over Xish\CA005	DZDRAWSbvar.dgn	REVISED -	
	PLOT SCALE = 100.0000 '/ in.	CHECKED +	REVISED -	
Default	PLOT DATE . Mar-06-2015 82:20:28 PM	DATE	REVISED -	

STATE OF ILLINOIS							
DEPARTMENT	0F	TRANSPORTATION					

	INDEX OF SHEETS, STATE STANDARDS  GENERAL NOTES		SECTION	COUNTY	TOTAL SHEETS	SHEET NO.
			(6B)P	WINNEBAGO	16	2
				CONTRACT	NO.	34K49
SCALE: SHEET OF SHEETS STA. TO STA. ILLINOIS FI				D PROJECT		

# SUMMARY OF QUANTITIES

0014 100% State Funds

			State Fullus
CODE NUMBER	ITEM	UNIT	TOTAL QUANTITY
67100100	MOBILIZATION	L SUM	1
70100205	TRAFFIC CONTROL AND PROTECTION, STANDARD 701401	EACH	1
70100207	TRAFFIC CONTROL AND PROTECTION, STANDARD 701402	EACH	1
70100320	TRAFFIC CONTROL AND PROTECTION, STANDARD 701422	L SUM	1
70300220	TEMPORARY PAVEMENT MARKING LINE, 4"	FOOT	2,144
70301000	WORK ZONE PAVEMENT MARKING REMOVAL	SQ FT	715
70400100	TEMPORARY CONCRETE BARRIER	FOOT	608.16
70600250	IMPACT ATTENUATORS, TEMPORARY (NON-REDIRECTIVE), TEST LEVEL 3	EACH	1
Z0007101	CONTAINMENT AND DISPOSAL OF LEAD PAINT CLEANING RESIDUES NO.1	L SUM	1
Z0007102	CONTAINMENT AND DISPOSAL OF LEAD PAINT CLEANING RESIDUES NO. 2	L SUM	1
Z0010501	CLEANING AND PAINTING STEEL BRIDGE NO. 1	L SUM	1
Z0010502	CLEANING AND PAINTING STEEL BRIDGE NO. 2	L SUM	1
X7010410	SPEED DISPLAY TRAILER	CAL MO	2
1/2	<u> </u>		<u> </u>

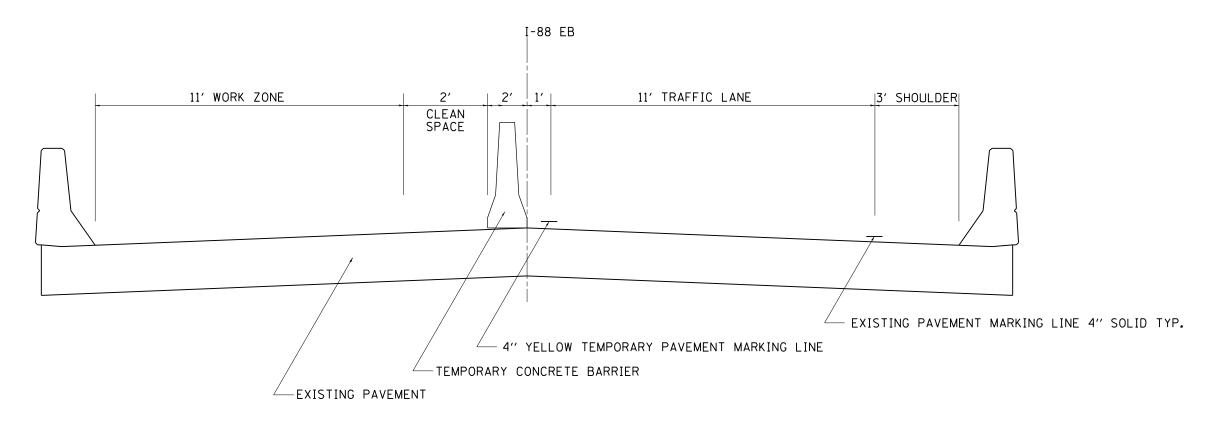
		. ,	
FILE NAME =	USER NAME = dosadd	DESIGNED -	REVISED -
0:16810aks1_Winnebago164K49 Cleaning &	Painting SM 181-8873 & 8874 over Kish1C4001	DORMHBisver,days	REVISED -
	PLOT SCALE . 100.0000 ' / in.	CHECKED	REVISED -
Default	RI OT DATE 1 Mac-18-2015 89:42-81 AM	DATE -	REVISED -

STATE OF ILLINOIS
DEPARTMENT OF TRANSPORTATION

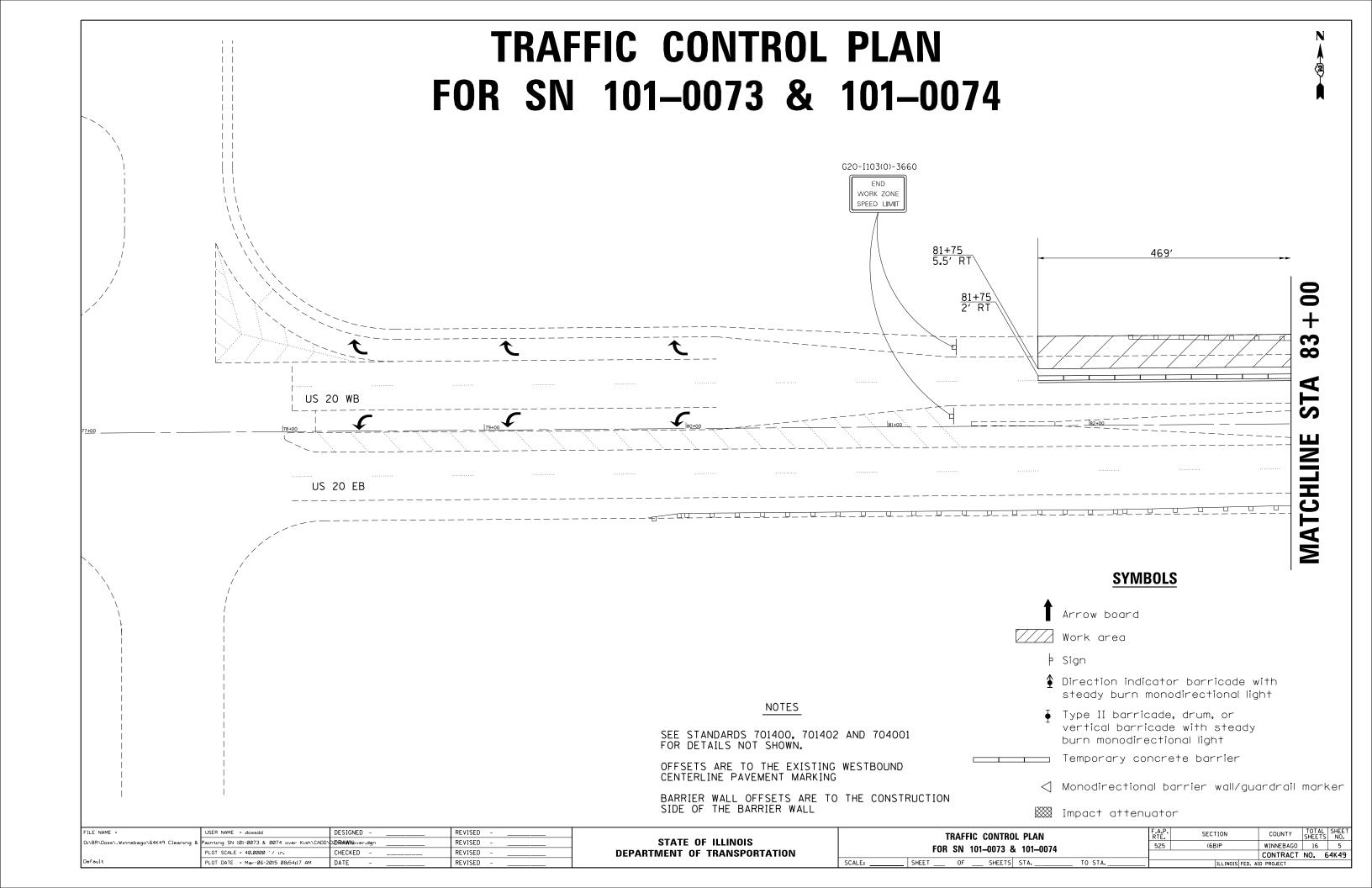
5	SUMMAR	Y OF QUANTITIES	<b>:</b>	F.A.P. RYE. 525
 1		2.2222 227		

# STAGING TYPICAL

STAGING US 20 WESTBOUND (SN 101-0074 OVER KISHWAUKEE RIVER)

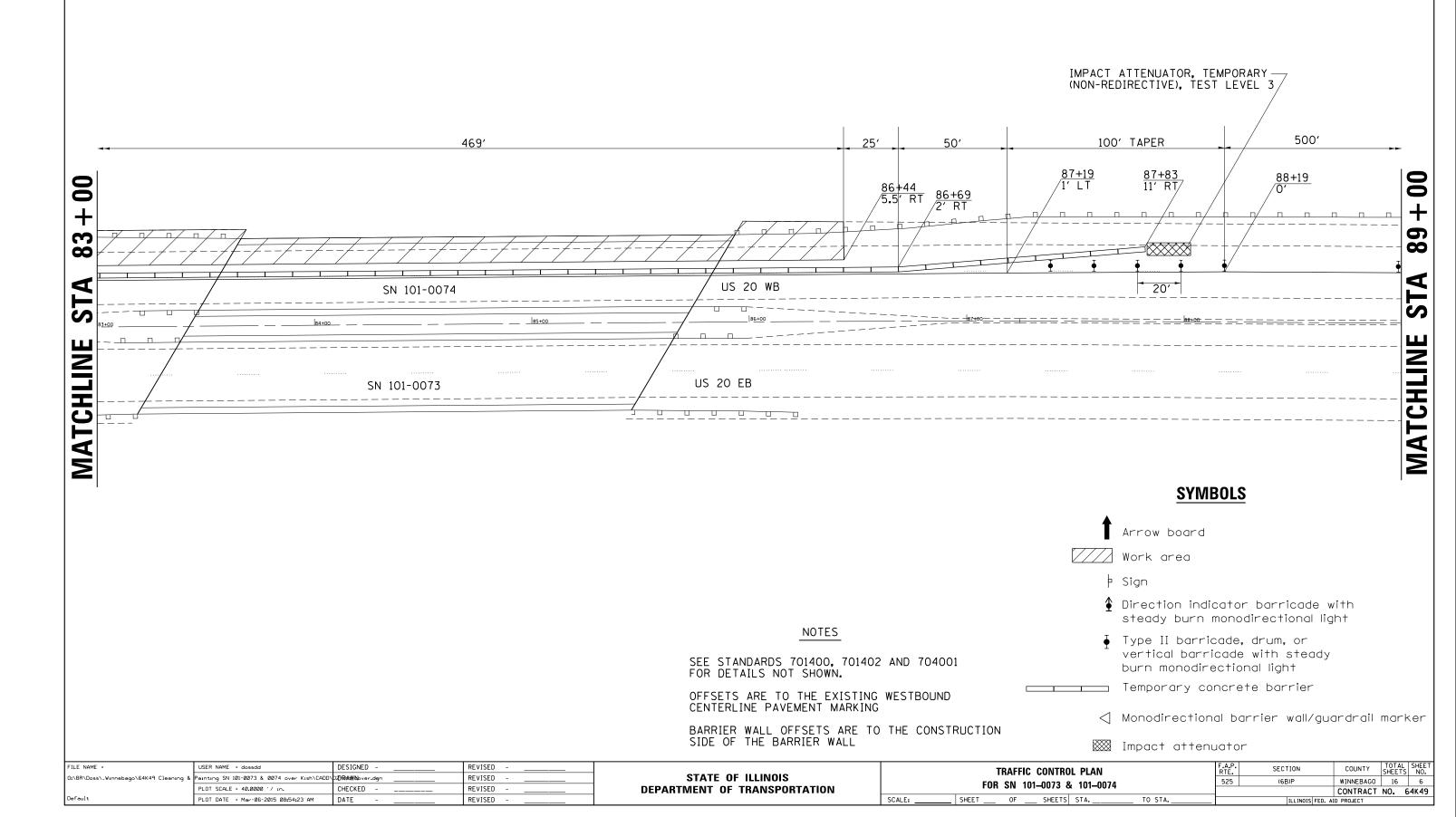


FILE NAME = USER NAME = dosadd		F.A.P.	SECTION	COUNTY SHEETS SI	10. I
ONBRNDossN.Winnebago/64K49 Cleaning & Painting SN 101-0073 & 0074 over KishNCADD DARWNbver.dgn REVISED - STATE OF ILLINOIS STAGING TYPICAL		525	(6B)P	WINNEBAGO 16	4
PLOT SCALE = 40.0000 1/ In. CHECKED REVISED DEPARTMENT OF TRANSPORTATION				CONTRACT NO. 64	.49
Default PLOT DATE = Mar-06-2015 08:54:09 AM DATE REVISED SHEET STA	TO STA	_	ILLINOIS FED	. AID PROJECT	



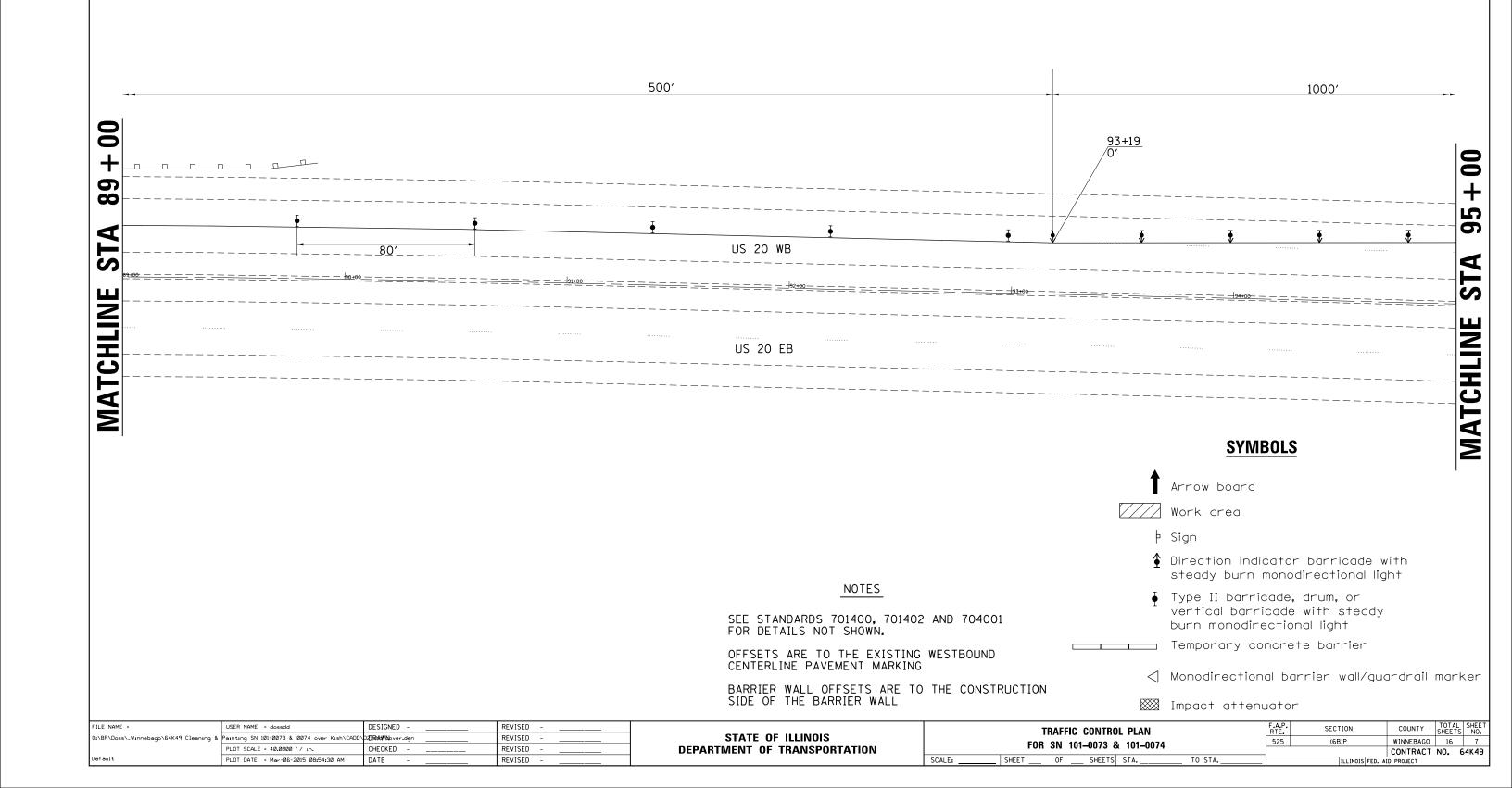
# **TRAFFIC CONTROL PLAN FOR SN 101–0073 & 101–0074**





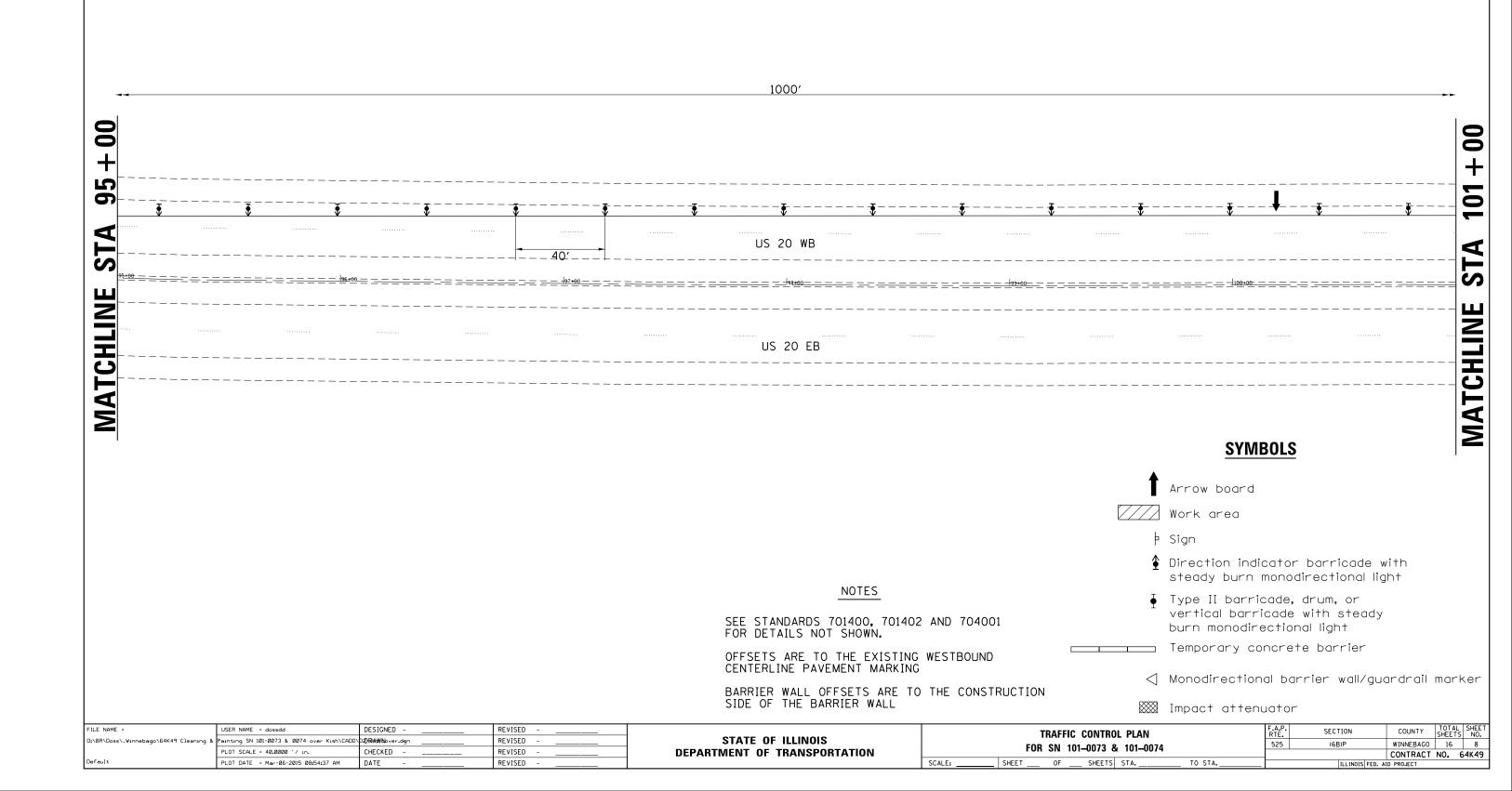
# TRAFFIC CONTROL PLAN FOR SN 101-0073 & 101-0074





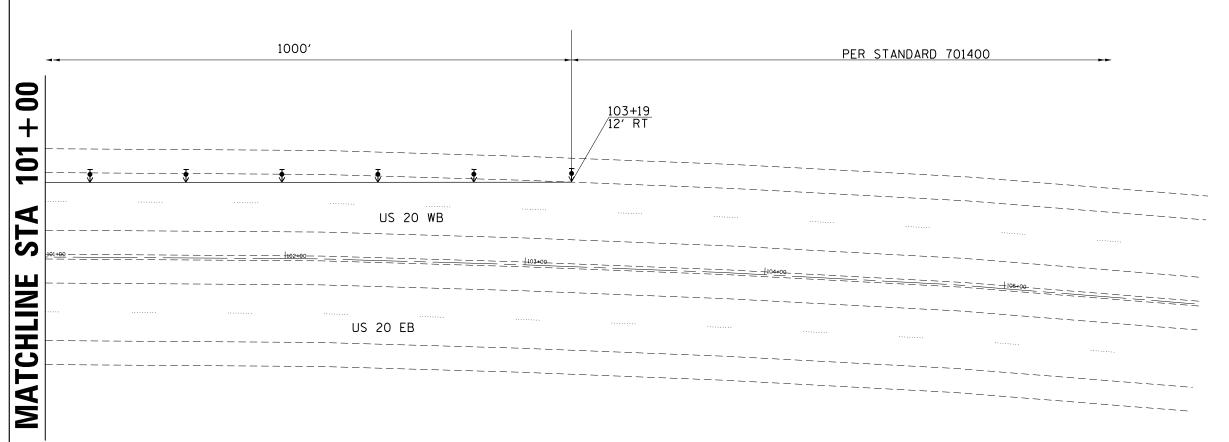
# TRAFFIC CONTROL PLAN FOR SN 101-0073 & 101-0074





# TRAFFIC CONTROL PLAN FOR SN 101-0073 & 101-0074





## **SYMBOLS**

Arrow board

//// Work area

⊧ Sign

- ↑ Direction indicator barricade with steady burn monodirectional light
- ightharpoonup Type II barricade, drum, or vertical barricade with steady burn monodirectional light

\_\_\_\_\_\_ Temporary concrete barrier

- ✓ Monodirectional barrier wall/guardrail marker

L					
Γ	FILE NAME =	USER NAME = dossdd	DESIGNED	REVISED	
-	0:\BR\Doss\_Winnebago\64K49 Cleaning &	Painting SN 101-0073 & 0074 over Kish\CADD\	D2DRWWNover.dgn	REVISED	
-		PLOT SCALE = 40.0000 '/ in.	CHECKED	REVISED	
ı	Default	PLOT DATE = Mar-06-2015 08:54:42 AM	DATE	REVISED	1

STATE OF ILLINOIS **DEPARTMENT OF TRANSPORTATION** 

NOTES

SEE STANDARDS 701400, 701402 AND 704001 FOR DETAILS NOT SHOWN.

OFFSETS ARE TO THE EXISTING WESTBOUND

BARRIER WALL OFFSETS ARE TO THE CONSTRUCTION

CENTERLINE PAVEMENT MARKING

SIDE OF THE BARRIER WALL

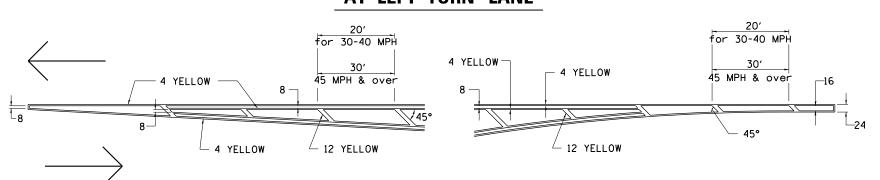
TRAFFIC CONTROL PLAN FOR SN 101-0073 & 101-0074 \_\_ SHEETS STA.

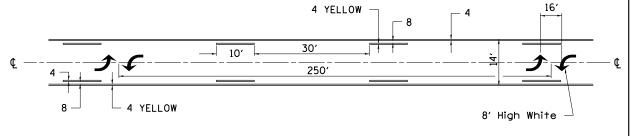
WINNEBAGO 16 9 CONTRACT NO. 64K49

## **TYPICAL PAVEMENT MARKINGS**

## **MEDIAN PAVEMENT MARKING**

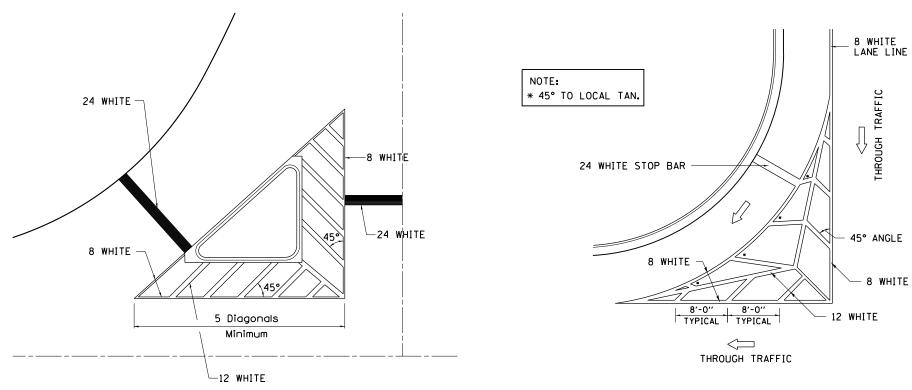
# TYPICAL PAVEMENT MARKING FOR FLUSH MEDIAN AT LEFT TURN LANE





# TYPICAL ISLAND OFFSET SHOULDER WIDTH

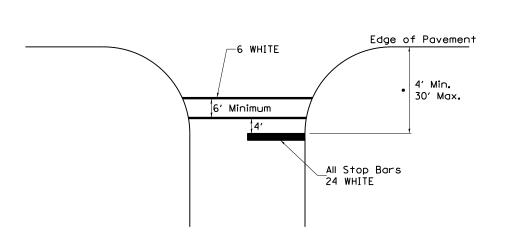
# TYPICAL MARKING FOR PAINTED ISLANDS



## STANDARD CROSSWALK MARKING

.. ALL DIMENSIONS ARE IN INCHES UNLESS OTHERWISE NOTED.

See Schedules for Locations



 Distance to the nearest edge of the intersecting roadway in the absence of a marked crosswalk.

STATE OF ILLINOIS
DEPARTMENT OF TRANSPORTATION

REGION 2 / DISTRICT 2 STANDARD

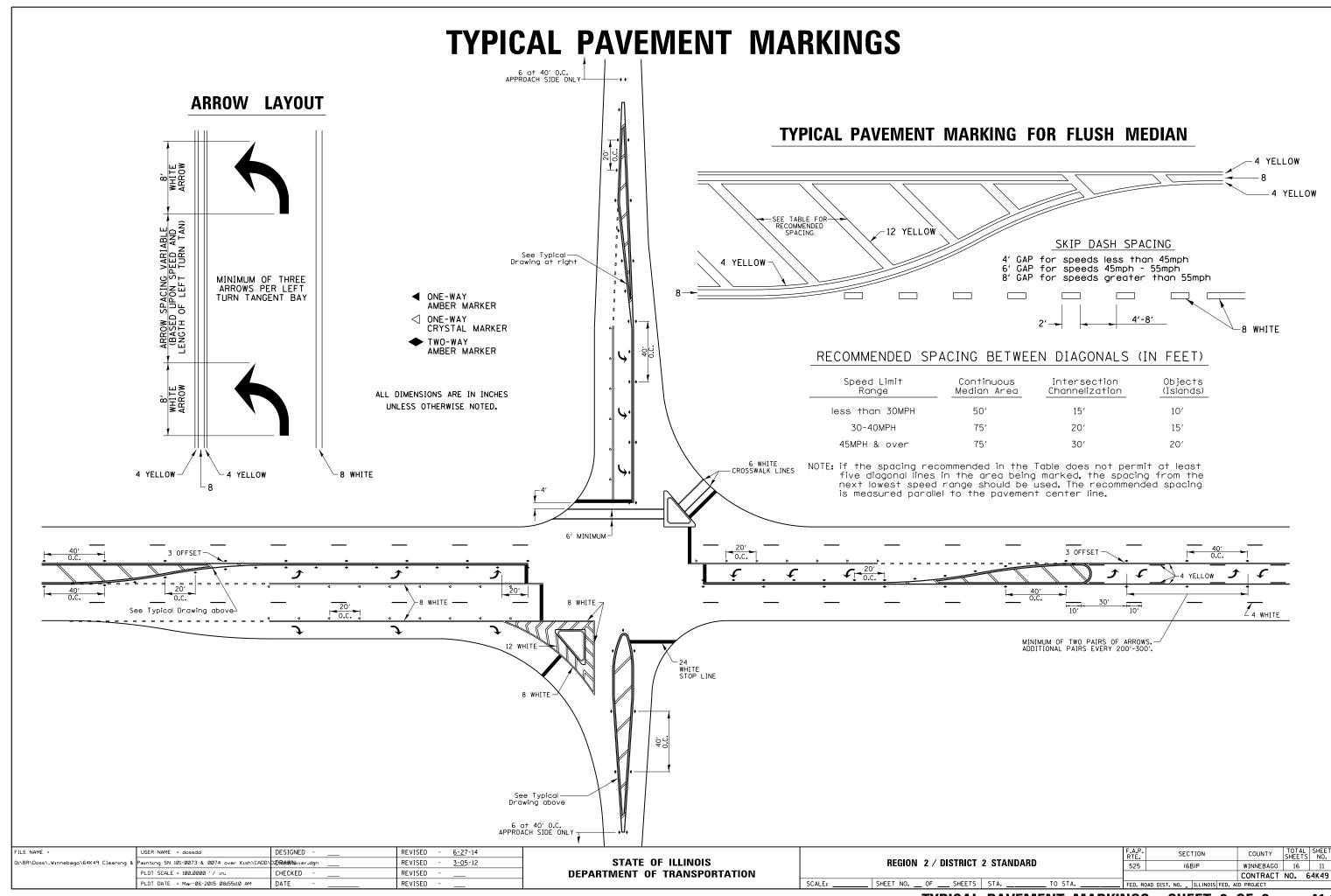
LE: \_\_\_\_\_ | SHEET NO. \_\_ OF \_\_\_ SHEETS | STA. \_\_\_\_

RTE. SECTION COUNTY TOTAL SHEETS NO.

525 (6B)P WINNEBAGO 16 10

CONTRACT NO. 64K49

TO STA.



## **TYPICAL PAVEMENT MARKINGS**

### TYPICAL PARKING SPACING

-4 WHITE

– 20′ Min.

No Parking Zone

No Parking Zone

22′-25′

Face of Curb

-4 WHITE

Face of Curb

Face of Curb

20' Min.-

22'-25'

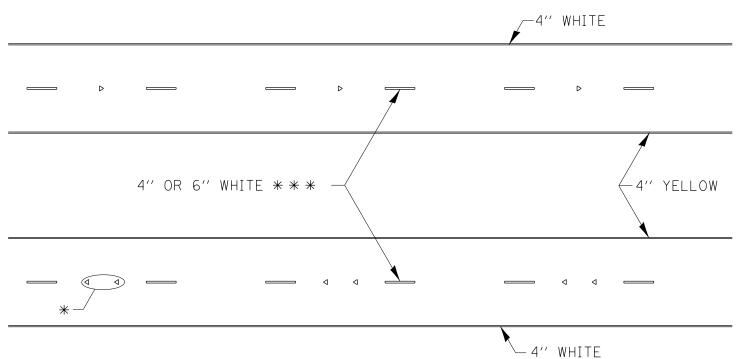
8′

20' Min. -

30' Min. —

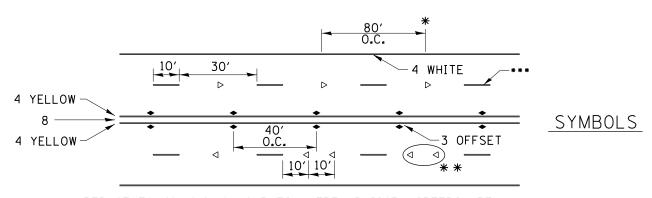
20' Min.-

Approach to Signal



\* SEE HIGHWAY STANDARD 781001 FOR SPACING DETAILS. USE DOUBLE MARKERS WHEN ADT > 20,000.

## **MULTI-LANE / DIVIDED**



- REDUCE TO 40' O.C. ON CURVES WHERE ADVISORY SPEEDS ARE 10 MPH LOWER THAN POSTED SPEEDS.
- \*\* USE DOUBLE MARKERS WHEN ADT > 20,000
- \*\*\* CENTERLINE SKIP DASH PAVEMENT MARKING SPEED LIMIT LESS THAN 40 MPH USE 4" LINE. SPEED LIMIT 40 MPH AND OVER USE 6" LINE.

## MULTI-LANE / UNDIVIDED & ONE WAY

(FOR MULTI-LANE UNDIVIDED HIGHWAYS USE THIS DETAIL NOT HIGHWAY STANDARD 781001)

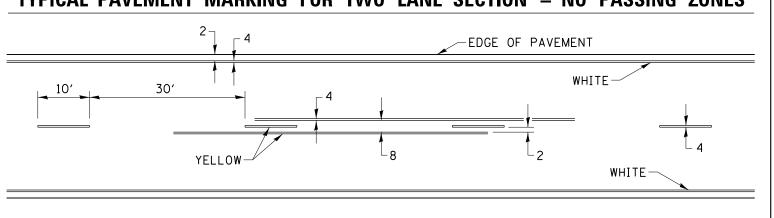
FILE NAME =	USER NAME = dossdd	DESIGNED	REVISED - <u>6-2</u> 7-14
0:\BR\Doss\_Winnebago\64K49 Cleaning &	Painting SN 101-0073 & 0074 over Kish\CADD\	D <b>2DRAWN</b> over.dgn	REVISED - <u>8-2</u> 7-13
	PLOT SCALE = 100.0000 ' / in.	CHECKED	REVISED - <u>11-2</u> 8-12
	PLOT DATE = Mar-06-2015 08:55:19 AM	DATE	REVISED

### STATE OF ILLINOIS DEPARTMENT OF TRANSPORTATION

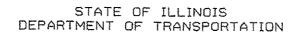
# REGION 2 / DISTRICT 2 STANDARD F.A.P. RTE. SECTION COUNTY SHEETS NO. COUNTY SHEETS NO. TOTAL SHEETS NO. SECTION COUNTY SHEETS NO. COUNTY SHEETS NO. 10 STA. TO STA. FED. ROAD DIST. NO. ILLINOIS FED. AID PROJECT

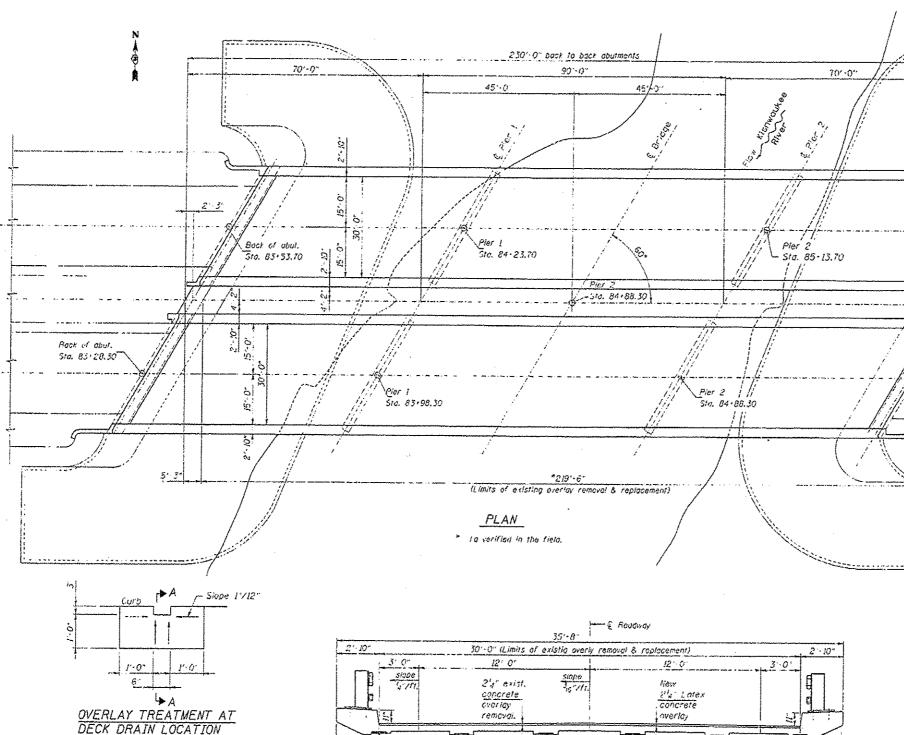
# TYPICAL PAVEMENT MARKING FOR TWO LANE SECTION — NO PASSING ZONES

No Parking Zone

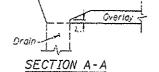


### **PAINTING DETAILS** EXIT RAMP NOTE: GORE HATCHING PLACED ONLY EOP-4 YELLOW WHEN SCHEDULED IN THE PLANS -4 OR 6 WHITE 12 WHITE 30' CENTERS 4 WHITE7 CENTERLINE SKIP DASH PAVEMENT MARKING WIDTH SHALL BE 4" WHEN THE POSTED SPEED LIMIT IS UNDER 40 MPH AND 6" WHEN THE POSTED SPEED LIMIT IS 40 MPH AND OVER. 10' SHOULDER ∕-4' SHOULDER 8' SHOULDER 4 YELLOW EOP · 4 YELLOW ∠ OPTIONAL METHOD FOR HIGH VOLUME OFF RAMPS ENTRANCE RAMP 4 OR 6 WHITE 4 WHITE— EOP : 10' SHOULDER 30' 10′ 8 WHITE 8' SHOULDER ALL DIMENSIONS ARE IN INCHES UNLESS OTHERWISE NOTED. 4 YELLOW 4 YELLOW CLOVERLEAF 10' SHOULDER 10' SHOULDER 4 WHITE-10' SHOULDER 8 WHITE 8 WHITE EOP 4 WHITE 4 YELLOW 4 YELLOW EOP -200' (TYP.) (TAPER LENGTH AS DIRECTED BY THE ENGINEER) DESIGNED REVISED - <u>8-2</u>7-13 SECTION COUNTY STATE OF ILLINOIS onting SN 101-0073 & 0074 over Kish\CADD\D2**RAWA**over.dgn REVISED - <u>10-1</u>8-11 REGION 2 / DISTRICT 2 STANDARD WINNEBAGO 16 13 525 PLOT SCALE = 100.0000 '/ in. CHECKED REVISED **DEPARTMENT OF TRANSPORTATION** CONTRACT NO. 64K49 PLOT DATE = Mar-06-2015 08:55:24 AM DATE REVISED SCALE: SHEET NO. \_\_ OF \_\_\_ SHEETS STA.





M.R./M.A. M.S./H.T. R.K./M.A. S./H.T./M.R.



Curp

5 spaces 0 6'-0" - 30'-0"

Traffole: 3'4" existing concrete overlay shall be removed and replaced with

Soodan

