06-12-2015 LETTING ITEM 154

FOR INDEX OF SHEETS, SEE SHEET NO. 3

IL 146

PC - 2010

MU - 50

SU - 190

ADT: 2250 (2013)

STATE OF ILLINOIS

DEPARTMENT OF TRANSPORTATION
DIVISION OF HIGHWAYS

PROPOSED HIGHWAY PLANS

FAP RTE 885 (IL 146) SECTION (112,7)RS-4

PAVEMENT RESURFACING POPE COUNTY

C-99-024-15

R 8 W R 7 W PROP. IMPROVEMENT ENDS STA. 1665+00 (IL. 146 - NORTH LEVE) **TOWNSHIP: GOLCONDA** 52 FT. ON IL. 146 WEST OF GOLCONDA: EQ. STA. 1259 + 59.50 (BK.) = STA. 1260 + 26.20 (AH.) AT INTERSECTION OF IL. 146: EQ. STA. 1266 + 34.00 (BK.) = STA. 1674+17.60 (AH.) PROP. IMPROVEMENT BEGINS STA. 1261+88 (IL. 146 - WEST LEVEE) 31 FT. JOINT UTILITY LOCATION INFORMATION FOR EXCAVATION 1-800-892-0123 **R7W**

FAP 885 (IL 146):

GROSS & NET LENGTH = 83 FT. = 0.016 MILE

SUBMITTED March 20 20 15

DEPUTY DIRECTOR OF HIGHWAYS, REGION ENGINEER

DEPUTY DIRECTOR OF DIRECTOR OF HIGHWAYS, REGION ENGINEER

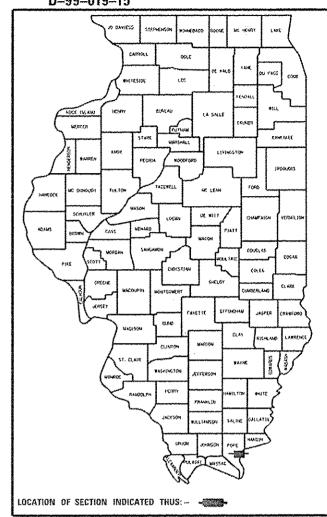
DEPUTY DIRECTOR OF DIRECTO

STATE OF ILLINOIS

DEPARTMENT OF TRANSPORTATION DIVISION OF HIGHWAYS

PRINTED BY THE AUTHORITY
OF THE STATE OF ILLINOIS

D-99-019-15



4112.7#RS-4

.

CONTRACT NO. 78459

PROJECT ENGINEER CHARLES STEIN: 618-351-5210

PROJECT DESIGNER KATHI MCCORD: 618-351-5319

0

Prepared By:

Examined By:

DISTRICT LAND ACCUISATION ENGINEER

Examined By:

DISTRICT PROGRAM DEVELOPMENT ENGINEER

Examined By:

Examined By:

DISTRICT PROJECT IMPLEMENTATION ENGINEER

Examined By:

DISTRICT CONSTRUCTION ENGINEER

Examined By:

DISTRICT MATERIALS ENGINEER

USER NAME II BUSER'S DESIGNED -PEVISED -¥F!LEL\$ ORANN -REVISED -PLOT SCALE + *SCALE* CHECKED REVISED PLOT CATE - SURIES

STATE OF ILLINOIS DEPARTMENT OF TRANSPORTATION SIGNATURE SHEET

SECTION

COUNTY SHEETS NO.
POPE 9 2
CONTRACT NO. 78459

OF SHEETS STA. SCALE: . SHEET

INDEX OF SHEETS

DESCRIPTION 1 COVER SHEET 2 SIGNATURE BLOCK 3 INDEX OF SHEETS; HIGHWAY STANDARDS; GENERAL NOTES 4 TYPICAL SECTIONS 5 SUMMARY OF QUANTITIES 6 RESURFACING & PAVEMENT MARKING SCHEDULES 7 PLAN SHEETS - FAP 885 (IL 146) WEST LEVEE - STA. 1261+88 8 PLAN SHEETS - FAP 885 (IL 146) NORTH LEVEE - STA. 1665+00 9 SIGNS: UNEVEN LANES; ROUGH GROOVED SURFACE

HIGHWAY STANDARDS

701201-04 701301-04 701306-03 701901-04 780001-05 781001-03

GENERAL NOTES

THE QUANTITY OF SHORT TERM PAVEMENT MARKING SHOWN IN THE PLANS WAS BASED ON ONE APPLICATION EACH FOR 1 LAYER OF SURFACE TREATMENT.

PRIOR TO PLACEMENT OF THE FINAL PAVEMENT MARKINGS THE RESIDENT ENGINEER SHALL CONTACT THE BUREAU OF OPERATIONS AND ARRANGE FOR INSPECTION AND APPROVAL OF THE PAVEMENT MARKING LAYOUT.

THE CONTRACTOR SHALL PRESERVE EXISTING STAMPED STATIONING.

THE CONTRACTOR SHALL FOLLOW THE EXISTING HOT-MIX LAYOUT AS CLOSELY AS POSSIBLE. EACH INDIVIDUAL LANE SHALL BE DONE EDGE TO EDGE IN ONE PASS.

THE FIELD ENGINEER WILL DETERMINE IN THE FIELD IF ANY EXISTING RAISED REFLECTIVE PAVEMENT MARKERS WILL NEED TO BE REMOVED AND REPLACED. THIS WORK WILL BE PAID FOR ACCORDING TO ART. 104.02 IN THE STANDARD SPECIFICATIONS FOR ROAD AND BRIDGE CONSTRUCTION.

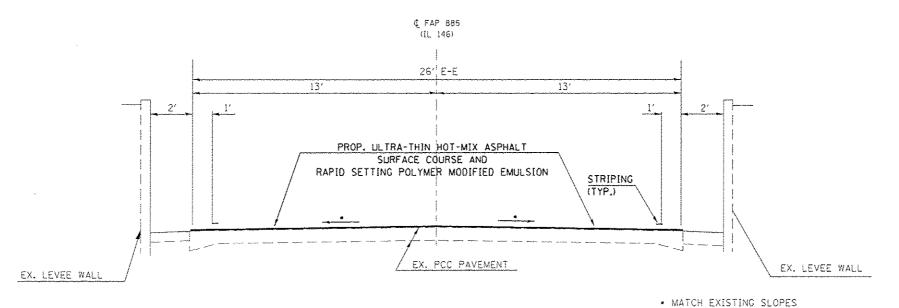
BUMP GRINDING WILL BE DONE AT THE DESCRETION OF THE ENGINEER AND PAID FOR ACCORDING TO ART. 109.04 IN THE STANDARD SPECIFICATIONS FOR ROAD AND BRIDGE CONSTRUCTION.

FILE NAME =	USER NAME = motioniskin	DESIGNED	REVISED	
ez\p=_vork\p=zde\$\me@erdkr\d\$426@\$9\784	59-ahtrolan.dgn	DRAWN	REVISEO	
	PLOT SCALE = 122,3223 ' / 15.	CHECKED	REVISEO	
Qefault	PLOT BATE = 3/16/2815 :	DATE	REVISED	

STATE OF ILLINOIS						
DEPARTMENT	0F	TRANSPORTATION				

INDEX OF SHEETS, STANDARDS	F.A.E.	SECTION	COUNTY	TOTAL	SHEET NO.
AND GENERAL NOTES	885	(112,7)RS-4	POPE	19	3
			CONTRACT	NO.	78459
SCALE: SHEET OF SHEETS STA TO STA.		ILLINOIS FED. A	O PROJECT		

TYPICAL SECTION LEVEE PAVEMENT ON IL 146



TO BE USED: STA. 1261+70 TO STA. 1262+01 (WEST LEVEE) STA. 1664+59 TO STA. 1665+11 (NORTH LEVEE)

STATE OF ILLINOIS
DEPARTMENT OF TRANSPORTATION

TYPICALS FOR FAP 885

AT LEVEES IN GOLCONDA

SCALE: _____ SHEET ___ OF ___ SHEETS STA. ____

经工作的条件

		FAP 885 (IL 146)							
	SUMMARY OF QUANTITIES		RURAL						
			UTHMASC						
			POPE						
CODE	LTCH OCCODIDATION	113177	0005						
NUM8ER	ITEM DESCRIPTION	UNIT	QUANTITY						
X0325536	RAPID SETTING POLYMER MODIFIED EMULSION	GAL	22						
×0326129	ULTRA-THIN HOT-MIX ASPHALT SURFACE COURSE	SQ YD	240						
67100100	MOBILIZATION	L SUM							
70100450	TRAFFIC CONTROL AND PROTECTION, STANDARD 701201	L SUM							
70100460	TRAFFIC CONTROL AND PROTECTION, STANDARD 701306	L SUM	1						
70300100	SHORT - TERM PAVEMENT MARKING	FOOT	24						
70300220	TEMPORARY PAVEMENT MARKING - LINE 4"	FOOT	270						
70301000	WORK ZONE PAVEMENT MARKING REMOVAL	SO FT	43						
78000200	THERMOPLASTIC PAVEMENT MARKING - LINE 4"	FOOT	270						
78300100	PAVEMENT MARKING REMOVAL	SO FT	92						

13		- Land							

70

* SPECIALTY ITEM

İ	FILE NAME =	USER NAME a macordky	DESIGNED -	REVISED -		TYPICALS FOR FAP 885	F.A.P. SECTION	COUNTY SHEETS NO.
	c1\px,~or\\pxidot\mccordir\d8426859\784	59-aht-plandgn :	DRAWN -	REVISEO -	STATE OF ILLINOIS	AT LEVEES IN GOLCONDA	885 (112.7)RS-4	POPE 9 5
	Default	PLOT SCALE = 120.3222 ' / in. PLOT DATE = 3/16/2015	CHECKED	REVISED -	DEPARTMENT OF TRANSPORTATION	SCALE: SHEET OF SHEETS STA TO STA	But more sen	CONTRACT NO. 78459

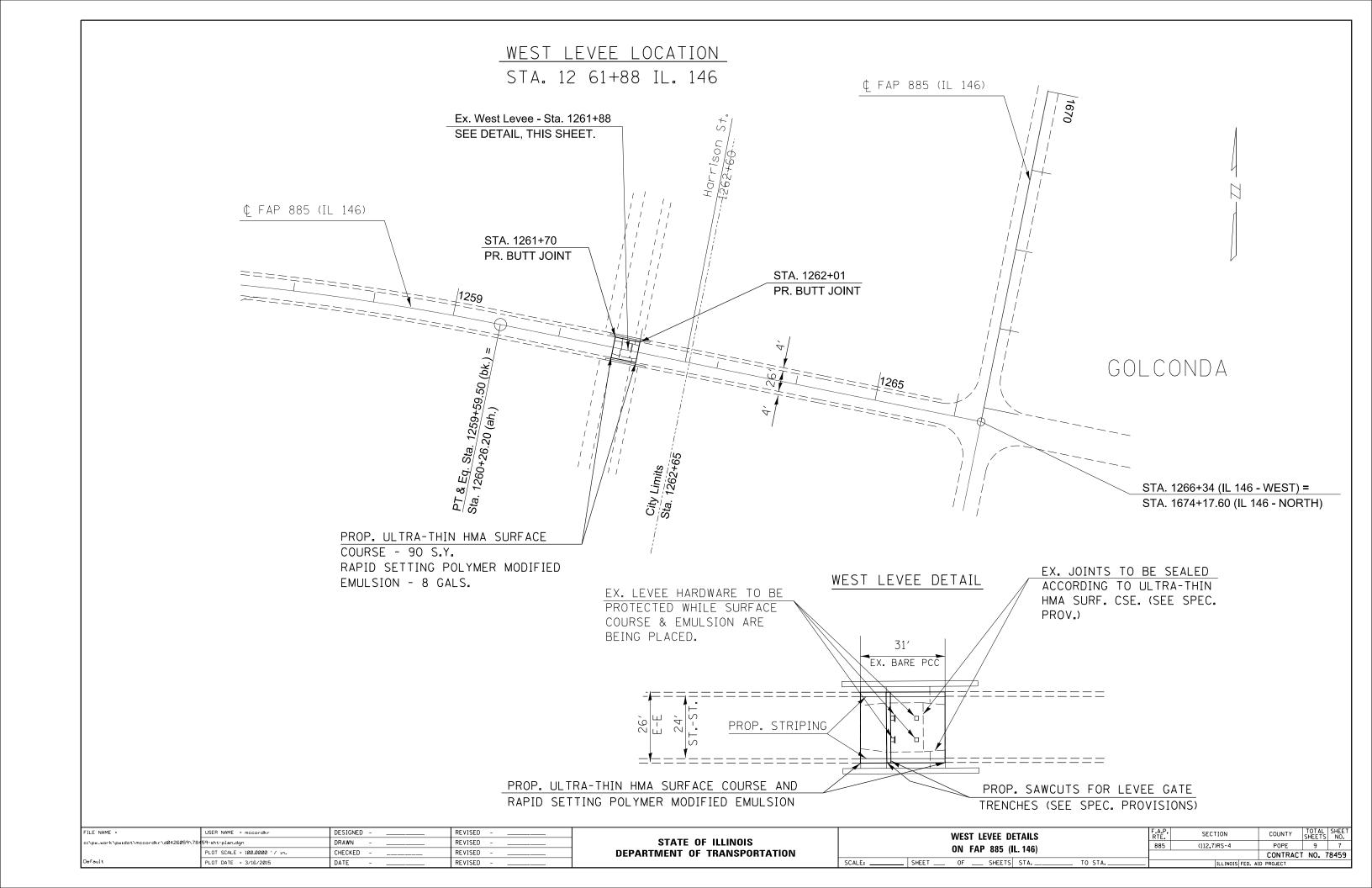
ULTRA-THIN HMA SURFACE COURSE SCHEDULE FAP 885 (IL 146)

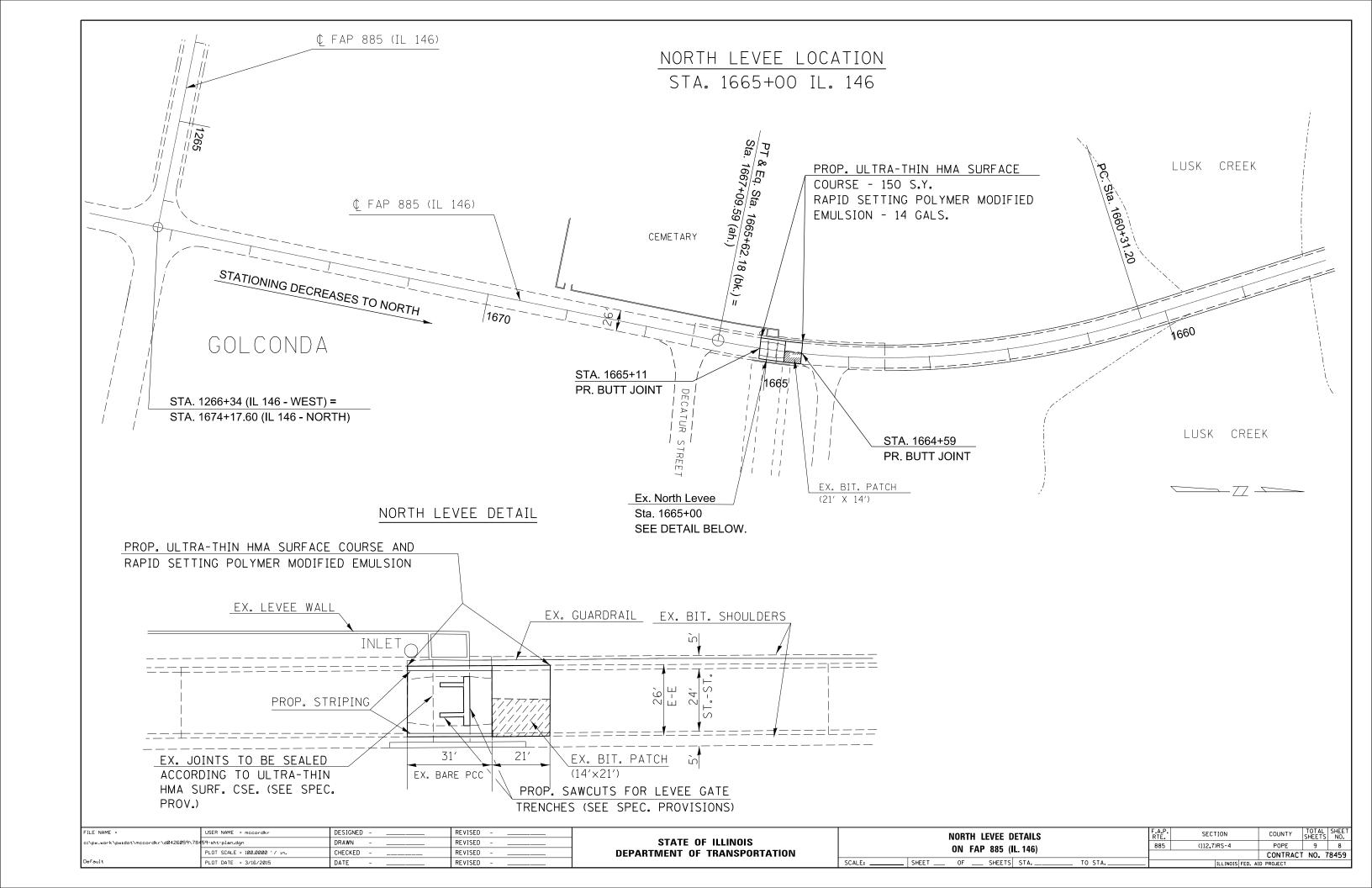
				LENGTH	PAVEMENT WIDTH	PAVEMENT AREA	RAPID SETTING	ULTRA-THIN HMA SURF.	
LOCAT	TION - S	TATION	TO STATION	FOR INFORMATIONAL PURPOSE ONLY			POLY. MOD. EMULSION	CSE.	
					(FT)	(SQ YD)	(GALS)	(SQ YD)	
CL IL 146	6 (WEST LE	VEE)							
	1261+70	TO	1262+01	31	26.0	90	8	90	
CL IL 146	S (NORTH L	EVEE)							
	1664+59	TO	1665+11	52	26.0	150	14	150	
Т	TOTAL FAP 885 (IL 146)					240	22	240	

PAVEMENT MARKING SCHEDULE FAP 885 (IL 146)

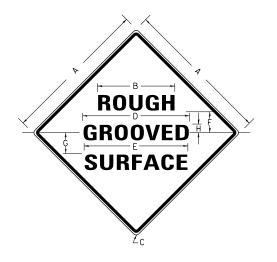
				THPL	PAVEMENT MA	RKING	TEMPORARY	
STATION TO STATION			4 INCH WHITE (EDGELINE)	WHITE YELLOW (SKIP-DASH		4 INCH	NOTES	
				FOOT	FOOT	FOOT	FOOT	
CL FA	CL FAP 885 (IL 146) - WEST LEVEE							
R†	1261+70.0	То	1262+01.0	31		8	39	
L†	1261+70.0	То	1262+01.0	31	31		62	
CL FA	P 885 (IL 1	46) - NOR	TH LEVEE					
R†	1664+59.0	То	1665+11.0	52		13	65	
L†	1664+59.0	То	1665+11.0	52	52		104	
TC	TAL FAP 8	885 (IL	146)	270			270	

FILE NAME =	USER NAME = mccordkr	DESIGNED	REVISED		PAVEMENT MARKING SCHEDULE		SECTION	COUNTY	TOTAL SHEF
c:\pw_work\pwidot\mccordkr\d0426059\78	3459-sht-plan.dgn	DRAWN	REVISED	STATE OF ILLINOIS	(CONTINUED)	885	(112,7)RS-4	POPE	298 6
	PLOT SCALE = 100.0000 ' / in.	CHECKED	REVISED	DEPARTMENT OF TRANSPORTATION				CONTRACT	T NO. 7845
Default	PLOT DATE = 3/16/2015	DATE	REVISED		SCALE: SHEET OF SHEETS STA TO STA	-	ILLINOIS FED. AI	D PROJECT	





ILLINOIS STANDARD



COLORS:

LEGEND AND BORDER-BACKGROUND- BACKGROUND-
SIGN			DI	MENS	IONS			
SIZE	Α	В	С	D	E	F	G	Н
48X48	48.0	24.1	3.0	34.0	33.0	6.0	13.0	3.5

SIGN		SERIE: LINES				BLANK
SIZE	1	2	3	GIN	DER	STD.
48X48	7C	7C	7C	0.8	1.2	B4-48D

ALL DIMENSIONS IN INCHES

NOTES:

PRIOR TO ALLOWING TRAFFIC ON ANY PORTION OF THE ROADWAY THAT HAS BEEN COLDMILLED, THE CONTRACTOR SHALL HAVE ERECTED "ROUGH GROOVED SURFACE" SIGNS THAT CONFORM TO THE ABOVE DETAILS. A MINIMUM OF ONE SIGN AT EACH END OF THE IMPROVEMENT WILL BE REQUIRED. THE CONTRACTOR SHALL MAINTAIN THE "ROUGH GROOVED SURFACE" SIGNS UNTIL THE COLDMILLED SURFACE IS COVERED WITH LEVELING BINDER OR SURFACE COURSE.

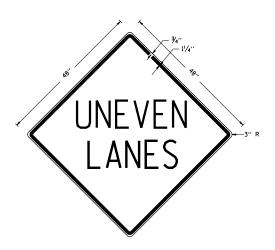
IF AT ANY TIME THE SIGNS ARE IN PLACE BUT NOT APPLICABLE, THEY SHALL BE TURNED FROM THE VIEW OF MOTORISTS OR COVERED AS DIRECTED BY THE ENGINEER.

THE COST OF FURNISHING, ERECTING, MAINTAINING, AND REMOVING THE REQUIRED SIGNS SHALL BE INCLUDED IN THE CONTRACT.

REVISIONS
REDRAWN 2-15-89
REVISED 4-6-93
REVISED 3-27-08
REVISED 5-17-13

UNEVEN LANES SIGN

W8-11 (48" × 48")



SCALE:

COLORS:

LEGEND AND BORDER - BLACK NON-REFLECTORIZED
BACKGROUND - ORANGE REFLECTORIZED

NOTE: PRIOR TO ALLOWING TRAFFIC ON ANY PORTION OF THE ROADWAY THAT HAS BEEN COLDMILLED OR BEFORE RESURFACING OPERATIONS BEGIN, THE CONTRACTOR SHALL HAVE ERECTED "UNEVEN PAVEMENT" SIGNS THAT CONFORM TO THE ABOVE DETAILS. A MINIMUM OF ONE SIGN AT EACH END OF THE IMPROVEMENT WILL BE REQUIRED. THE CONTRACTOR SHALL MAINTAIN THE "UNEVEN PAVEMENT" SIGNS UNTIL THE RESURFACING OPERATIONS ARE COMPLETED.

IF AT ANY TIME THE SIGNS ARE IN PLACE BUT NOT APPLICABLE, THEY SHALL BE TURNED FROM THE VIEW OF MOTORISTS OR COVERED AS DIRECTED BY THE ENGINEER.

THE COST OF FURNISHING, ERECTING, MAINTAINING, AND REMOVING THE REQUIRED SIGNS SHALL BE INCLUDED IN THE CONTRACT.

	REVI:	SIONS
	DRAWN	2-15-89
	REVISED	4-06-93
	REDSIGNED	7-23-04
	RESIZED	5-08-08
11	REVIEWED	5-17-13

STD. <u>9-41</u>

SID. <u>9-41</u>

LE NAME = USER NAME = mccordkr		DESIGNED	REVISED
c:\pw_work\pwidot\mccordkr\d0426059\784	59-sht-plan.dgn	DRAWN	REVISED
PLOT SCALE = 100.0000 '/ in.		CHECKED	REVISED
	PLOT DATE = 3/16/2015	DATE -	REVISED -

STATE OF ILLINOIS
DEPARTMENT OF TRANSPORTATION

DETAIL: UNEVEN LANES SIGN;	F.A.P. RTE.	SECTION	COUNTY	TOTAL SHEETS	SHEET NO.
ROUGH GROOVED SURFACE SIGN	885	(112,7)RS-4	POPE	9	9
			CONTRACT	T NO. 7	78459
SHEET NO OF SHEETS STA TO STA	TILL INDIS FED. AID PROJECT				