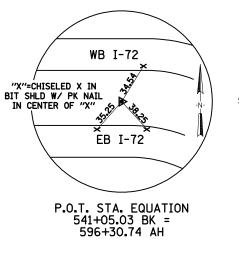
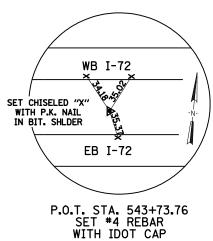
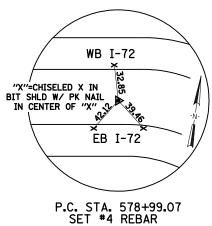
			CONTINACT TECTS			
	FAU ROUTE	SECTION	С	OUNTY	TOTAL SHEETS	SHEET NO.
	8071	*	5	SANGAMON	425	114
	STA.	TA. TO STA.				
	FED. ROAD DIST. NO. ILLIN		ILLINOIS	FED. AID	PROJEC1	•

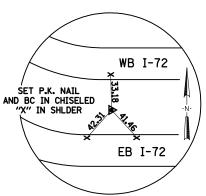






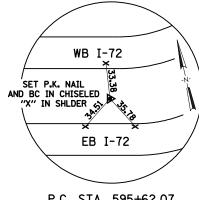


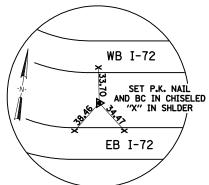
WITH IDOT CAP



P.T. STA. 589+32.96 SET #4 REBAR

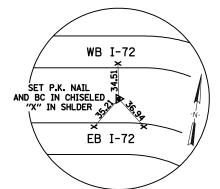
WITH IDOT CAP





P.C. STA. 595+62.07 SET #4 REBAR WITH IDOT CAP

P.T. STA. 618+12.07 SET #4 REBAR WITH IDOT CAP





THSH 57 I.P. W/ CAP-

STEAK

SHAKE

NAIL AND CAP

NAIL AND CAP

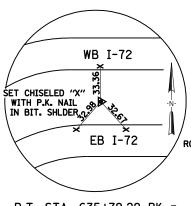
6" TREE

BIKE PATH

**59.94** 

PROJECT CONTROL POINT

THSH-57



P.T. STA. 635+79.29 BK = P.O.T. STA. 634+03.49 AH SET #4 REBAR WITH IDOT CAP

**GUARDRAIL** 

POST

EDGE OF CONC

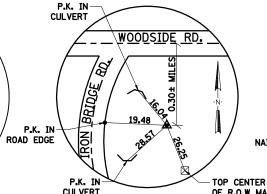
GUTTER, FLAG

- N.W. CORNER

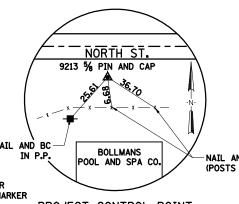
WB I-72

EB I-72

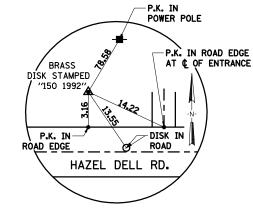
OF WING WALL



CONTROL POINT PROJECT 90202 #5 REBAR WITH IDOT CAP



## NAIL AND BO NAIL AND CAP IN POST (POSTS ARE R.R. TIES) OF R.O.W MARKER PROJECT CONTROL POINT



PROJECT CONTROL POINT 9905 (TH-5) **#5 REBAR** 

BRIDGE

PROJECT CONTROL POINT 2150 (150 CALIBRATION BASELINE) BRASS DISK IN CONCRETE VAULT

## BENCHMARKS

IDOT BM 15: CHISELED SQUARE AT THE SOUTHEAST QUADRANT OF THE INTERSECTION OF WEST GRAND AVENUE AND HAZEL DELL ROAD. BENCHMARK IS LOCATED 33 FEET SOUTH OF THE CENTERLINE OF HAZEL DELL ROAD ON A HEADWALL OF A CONCRETE PIPE CULVERT.

NORTHING 1,120,384.63 EASTING 2,437,006.15

RAMP C STA 44+40.4, 393.1' RT

IDOT BM 80: CHISELED CROSS ON THE CENTER BOLT OF THE EAST LEG OF AN IRON SIGN TRUSS OVER THE EAST BOUND LANE OF INTERSTATE 72. BENCHMARK IS LOCATED 1.62 MILES EAST OF IL ROUTE 4. NAVD88 EL. 601.28 NORTHING 1,120,179.07 EASTING 2,434,606.61

I-72 STA 586+05.0, 2.2' RT

IDOT BM 91: FOUND RAILROAD SPIKE IN WEST FACE OF POWER POLE ALONG EAST SIDE OF WEST GRAND AVENUE AT CENTRE STREET INTERSECTION. NAVD88 EL. 602.94 NORTHING 1,127,049.51 EASTING 2,436,741.98 CENTRE ST STA 10+18.8, 13.3' RT

IDOT BM 92: A RAILROAD SPIKE IN WEST FACE OF POWER POLE ON WEST SIDE OF BIKE PATH 2ND POLE SOUTH OF OLD RAILROAD BRIDGE, 1 MILE NORTH FROM HAZEL DELL ROAD AND WEST GRAND AVENUE INTERSECTION. NAVD88 EL. 607.81 NORTHING 1,125,733.20 EASTING 2,436,760.70 MAC ARTHUR STA 852+48.7, 330.3' LT

IDOT BM 93: A RAILROAD SPIKE ON EAST FACE OF POWER POLE ON WEST SIDE OF BIKE PATH ±0.9 MILES NORTH OF INTERSECTION HAZEL DELL ROAD AND WEST GRAND AVENUE. NAVD88 EL. 607.14

NORTHING 1,125,284.80 EASTING 2,436,775.20

MAC ARTHUR STA 847+78.4, 229.1' LT

IDOT BM 111: FOUND RAILROAD SPIKE IN WEST FACE OF POWER POLE ON WEST SIDE OF BIKE PATH AND EAST SIDE OF WEST GRAND AVENUE. FIRST POLE NORTH OF OLD RAILROAD BRIDGE, NAVD88 EL, 605,68

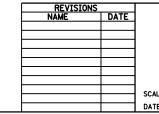
NORTHING 1,126,176.80 EASTING 2,436,752.80 MAC ARTHUR STA 857+33.2, 371.7' LT

IDOT BM 374: RAILROAD SPIKE IN POWER POLE WEST OF A BIKE PATH AND SOUTHEAST OF RECREATION DRIVE. BENCHMARK IS LOCATED 0.81 MILE SOUTH OF THE INTERSECTION OF WEST GRAND AVENUE AND HAZEL DELL ROAD. NAVD88 EL. 604.61 NORTHING 1,117,229.60 EASTING 2,435,645.80 MAC ARTHUR STA 792+02.6, 1025.0 LT

IDOT BM 0150: DISK IN MONUMENT VAULT ON SURVEY CALIBRATION BASELINE.
BENCHMARK IS LOCATED 13 FEET NORTH OF THE CENTERLINE OF HAZEL DELL ROAD AND 0.5
MILE WEST OF THE INTERSECTION HAZEL DELL ROAD AND WEST GRAND AVENUE. NAVD88 EL. 600.47

NORTHING 1,120,399.229 EASTING 2,434,248.671

RAMP D STA 54+90.4, 72.1 RT



ILLINOIS DEPARTMENT OF TRANSPORTATION SURVEY TIES & BENCHMARKS FAI-72, MACARTHUR BLVD SECTION (84-9) RS-6; (G)Z SANGAMON COUNTY, ILLINOIS

SCALE: VERT. DATE Mar-20-2008 08:26:05AM

DRAWN BY JAP CHECKED BY GCR

