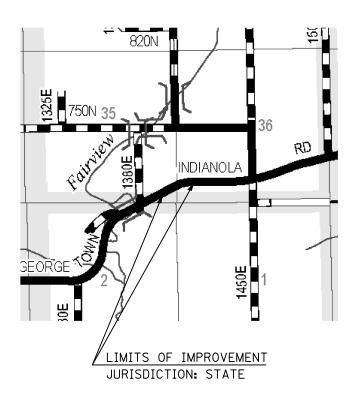
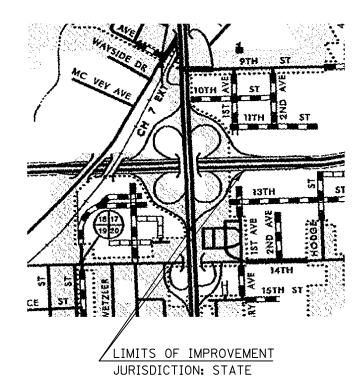
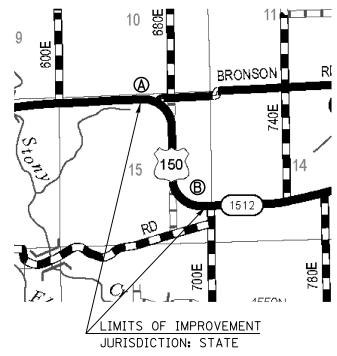
LOCATION NO. 21 FAS 509 (GEORGETOWN-INDIANOLA RD)



<u>LOCATION NO. 22</u> FAI 74 (US 150 NB TO I 74 EB RAMP)

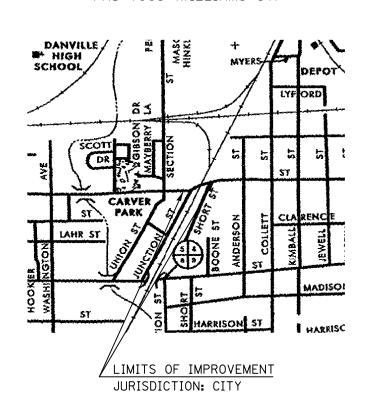


LOCATION NO. 23 FAS 1512 (US 150)

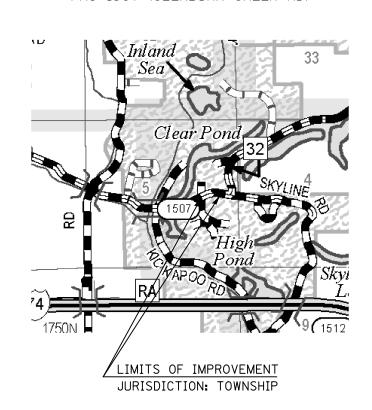


* NOTE: CUSTOM W1-2 SIGNS AND W1-1A SIGNS ARE TO REMAIN IN PLACE.

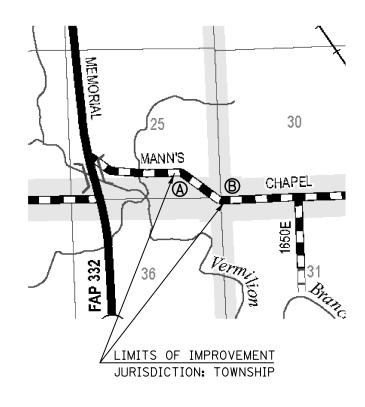
LOCATION NO. 24 FAU 7003 (WILLIAMS ST)



LOCATION NO. 25 FAS 1507 (GLENBURN CREEK RD)



LOCATION NO. 26 TR 83 (MANN'S CHAPEL RD)



FILE NAME =	USER NAME = cearlockjd	DESIGNED -	REVISED -
c:\pw_work\pwidot\cearlockjd\d0382855\D	570A62-sht-Location_Maps.dgn	DRAWN -	REVISED -
	PLOT SCALE = 40.0000 '/ in.	CHECKED -	REVISED -
\$MODELNAME\$	PLOT DATE = 3/20/2014	DATE -	REVISED -

STATE OF ILLINOIS DEPARTMENT OF TRANSPORTATION

						F.A. RTE.	SECTION		COUNTY	TOTAL SHEETS	SHEET NO.		
VERMILION COUNTY LOCATION MAP					VAR.	*		VARIOUS	22	12			
								* D	5 CURVE SIGN	ING 2014-1	CONTRACT	NO. 7	70A62
	SHEET	2	0F	3	SHEETS	STA.	TO STA.		ILLINOIS FED. AID PROJECT				