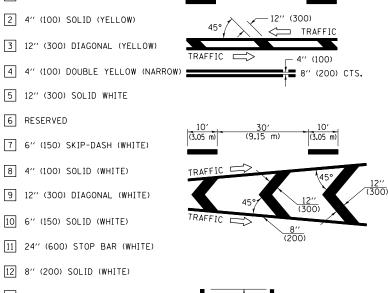



## PAVEMENT MARKING LEGEND

- 1 4" (100) SKIP-DASH (YELLOW)

- 13 4" (100) PARKING WHITE





**GENERAL NOTES** 

3. PAVEMENT MARKINGS ARE TO BE EXTENDED THROUGH OMISSIONS WHEN APPLICABLE.

THE DIAGONAL PAVEMENT MARKING SPACING:

<30 MPH (<50 km/h)

30-45 MPH (50-75 km/h >45 MPH (>75 km/h

1. RAISED AND CORRUGATED MEDIANS SHALL BE OUTLINED WITH 2 IF PRESENT.

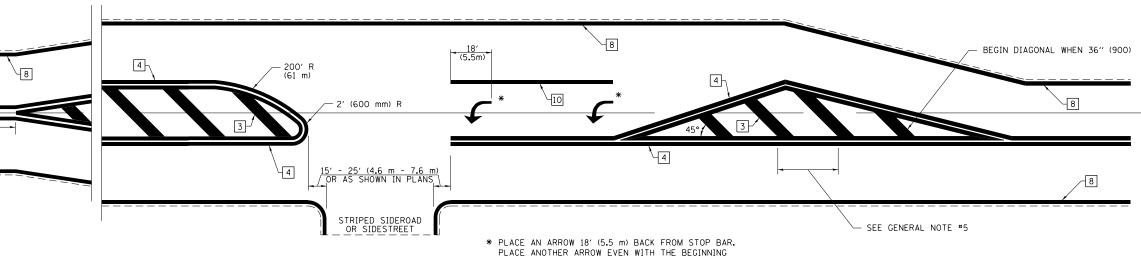
2. SOME OF THE INFORMATION INCLUDED WITH THIS DETAIL MAY NOT BE APPLICABLE TO THIS IMPROVEMENT.

4. FINAL PAVEMENT MARKINGS SHALL BE IN PLACE PRIOR TO PLACING ANY RAISED REFLECTIVE PAVEMENT MARKERS.

5. THE FOLLOWING CRITERIA SHALL BE USED FOR SELECTING

15' (4.5 m)

20' (6.0 m) 30' (9.0 m)



PLACE ANOTHER ARROW EVEN WITH THE BEGINNING OF THE SOLID WHITE LINE. SPACE ADDITIONAL ARROWS EVENLY UP TO 80' (24.4 m) MAXIMUM SPACING. USE MINIMUM OF 2 ARROWS.

NOT TO SCALE

Note: All dimensions are in INCHES (millimeters) unless otherwise shown.

FILE NAME = USER NAME = steffenmk DESIGNED REVISED c:\pw\_work\pwidot\steffenmk\d0187107\D7|4475-sht-details.dgn DRAWN REVISED CHECKED REVISED PLOT DATE = 4/4/2014 DATE REVISED

4

500' (164 m) MIN. NO PASSING ZONE 8

> STATE OF ILLINOIS **DEPARTMENT OF TRANSPORTATION**

PAVEMENT MARKING AND RAISED REFLECTIVE PAVEMENT MARKERS (RURAL & URBAN APPLICATIONS) SHEET NO. 3 OF 4 SHEETS STA.

SECTION COUNTY 128RS-4,(48K)RS-2 Macon 73 51 CONTRACT NO. 74475