## 06-14-13 LETTING ITEM 203

#### **INDEX OF SHEETS**

- COVER SHEET
- GENERAL NOTES
- SUMMARY OF QUANTITIES TYPICAL SECTION
- SCHEDULE OF QUANTITIES 5
- 6 7 DETAILS

С

С

С

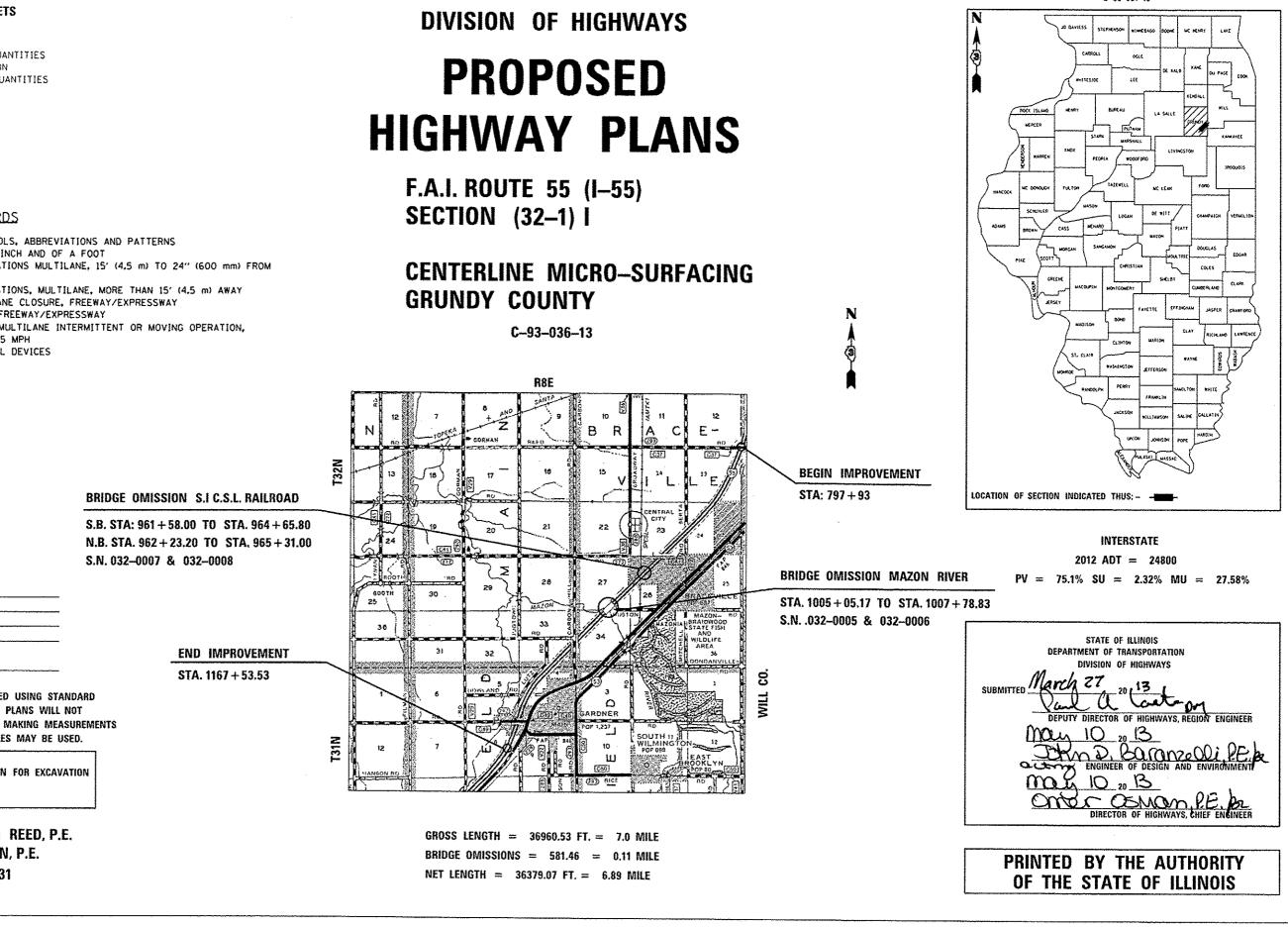
С

### **STANDARDS**

000001-06 001006	STANDARD SYMBOLS, ABBREVIATIONS AND PATTERNS DECIMAL OF AN INCH AND OF A FOOT
701101-03	OFF-ROAD OPERATIONS MULTILANE, 15' (4,5 m) TO 24" (600 mm) FROM
.01101-03	PAVEMENT EDGE
701106-02	OFF-ROAD OPERATIONS, MULTILANE, MORE THAN 15' (4.5 m) AWAY
701400-06	APPROACH TO LANE CLOSURE, FREEWAY/EXPRESSWAY
701401-07	LANE CLOSURE, FREEWAY/EXPRESSWAY
701426-05	LANE CLOSURE, MULTILANE INTERMITTENT OR MOVING OPERATION, FOR SPEEDS $\geq$ 45 MPH
701901-02	TRAFFIC CONTROL DEVICES

## STATE OF ILLINOIS **DEPARTMENT OF TRANSPORTATION**

# PROPOSED



FULL SIZE PLANS HAVE BEEN PREPARED USING STANDARD ENGINEERING SCALES. REDUCED SIZED PLANS WILL NOT CONFORM TO STANDARD SCALES, IN MAKING MEASUREMENTS ON REDUCED PLANS, THE ABOVE SCALES MAY BE USED.

MICROFILMED

REEL NUMBER.

RESIDENT ENGINEER


AS BUILT CHANGES WERE MADE

ON THE FOLLOWING SHEETS ,

AWARDED\_

J.U.L.I.E. JOINT UTILITY LOCATION INFORMATION FOR EXCAVATION 1-800-892-0123 OR 811

**PROJECT ENGINEER: CRAIG REED, P.E.** UNIT CHEIF: BRAD DUNCAN, P.E. DISTRICT NO. (815)-434-6131 CONTRACT NO. 66C73



D-93-031-13

## GENERAL NOTES

THE ENGINEER WILL BE THE SOLE JUDGE CONCERNING CURING TIME FOR THE MICROSURFACING AND WHEN ROADWAY WILL BE OPENED TO TRAFFIC.

ANY REFERENCE TO A STANDARD IN THESE PLANS SHALL BE

INTERPRETED TO MEAN THE EDITION AS INDICATED BY THE SUBNUMBER SHOWN IN THE LIST OF STANDARDS OR THE COPY INCLUDED IN THESE PLANS. THE AGGREGATES FOR THE SURFACE LIFT OF MICRO-SURFACING SHALL MEET THE FRICTION AGGREGATE REQUIREMENTS FOR MIXTURE D IN ARTICLE 1004.03 (a).

THE FOLLOWING RATES OF APPLICATION HAVE BEEN USED IN CALCULATING PLAN QUANTITIES:

SHORT TERM PAVEMENT MARKING	10	FT /100 FT OF APPLICATION
MIX FOR CRACKS, JTS & FLGWYS	0.0003	TONS / SO YD
MICROSURFACING, SINGLE PASS	20	POUNDS / SO YD

ONLY THE PASSING IS TO BE CLOSED FOR THE CENTERLINE WORK.

THE TEMPORARY PAVEMENT MARKING SHALL BE PLACED 3' OFF CENTERLINE IN DRIVING LANE PRIOR TO REMOVING EXISTING LINE.

THE CONTRACTOR SHALL CONTACT JULIE AT LEAST 48 HOURS PRIOR TO EXCAVATION TO DETERMINE WHICH UTILITIES ARE IN THE AREA.

FILE NAME : USER NAME : duncambd		DEWICED	1								
ci/pr.work/pridot/duncenbd/d8328265/0366C73-sht-cover.dgn	DRAWN -	REVISED -	STATE OF ILLINOIS			GE	NERAL NOTE		F.A.L. RTE.	SECTION	COUNTY JOTAL SHEET SHEETS NO.
PLOT SCALE = 100,0000 ' / 10.	CHECKED -	REVISED -	DEPARTMENT OF TRANSPORTATION						55	(32-1)1	GRUNDY 7 2
PLOT DATE + 3/26/2013	DATE ~	REVISED -		SCALE:	SHEET	0F	SHEETS STA.	TQ STA,		tu ixos	CONTRACT NO. 66C73

STATE OF ILLINOIS DEPARTMENT OF TRANSPORTATION DISTRICT THREE PREPARED BY: Man Ramuh
DISTRICT STUDIES & PLANS ENGINEER
DATE: <u>3-27-13</u>
EXAMINED BY: Herbert Jung (up)
DISTRICT CONSTRUCTION/ENGINEER
DUSTRICT MATERIALS ENGINEER
DISTRICT OPERATIONS ENGINEER

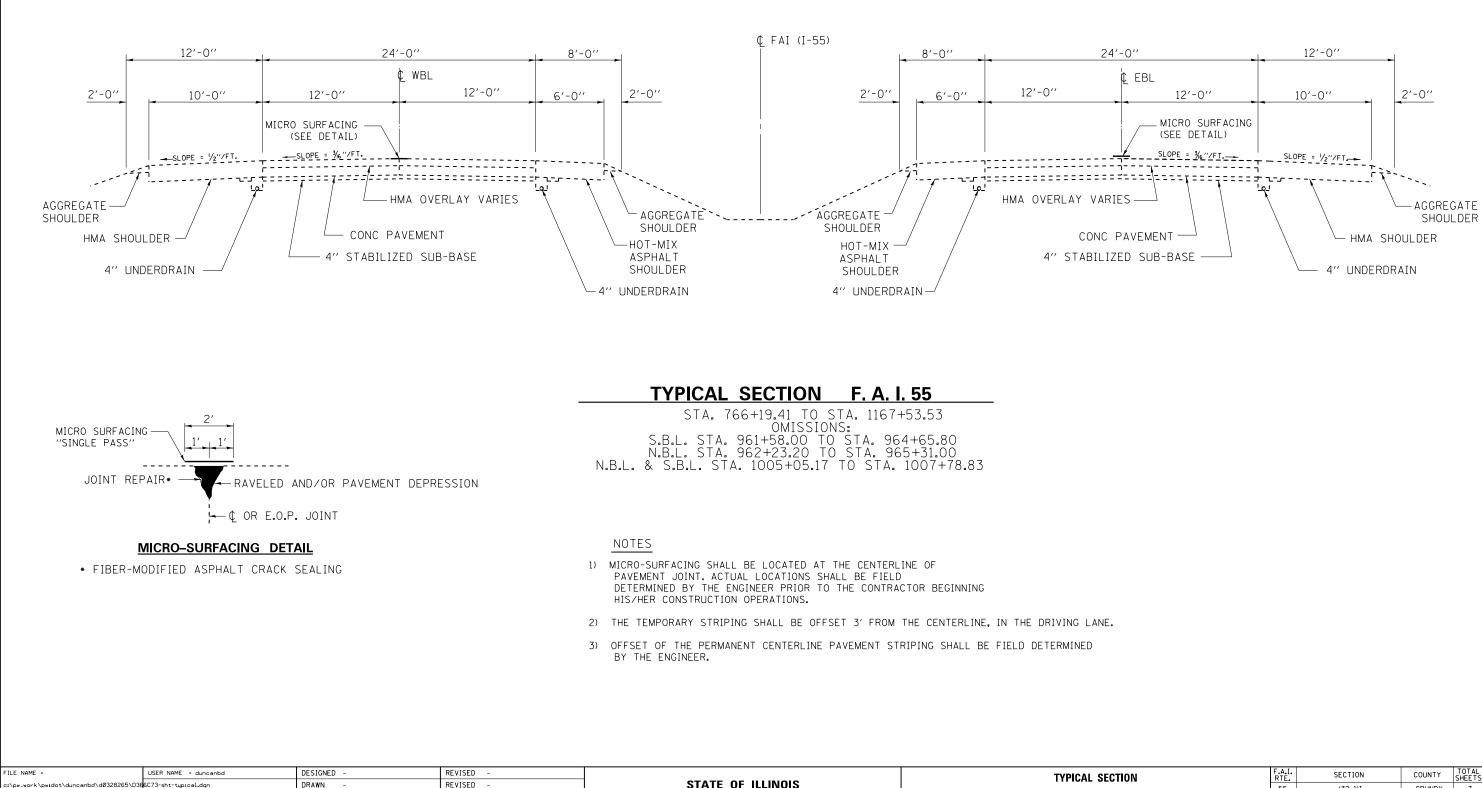
					CONSTR. CODI
					100% STATE
					ROADWAY
*****	CODE			TOTAL	0005
	N0.	ITEM	UNIT	QUANTITY	RURAL
	X4060110	BITUMINOUS MATERIALS (PRIME COAT)	POUND	7276	7276
	40600400	MIXTURE FOR CRACKS, JOINTS, AND FLANGEWAYS	TON	46	46
	67100100	MOBILIZATION	LSUM	1	1
	70106800	CHANGEABLE MESSAGE SIGN	CAL MO	2	2
-	70300240	TEMPORARY PAVEMENT MARKING - LINE 6"	FOOT	18190	18190
	70301000	WORK ZONE PAVEMENT MARKING REMOVAL	SQ FT	9095	9095
	78005130	EPOXY PAVEMENT MARKING ~ LINE 6"	FOOT	18190	18190
	78100100	RAISED REFLECTIVE PAVEMENT MARKER	EACH	1818	1818
-	78300100	PAVEMENT MARKING REMOVAL	SO FT	9090	9090
_	78300200	RAISED REFLECTIVE PAVEMENT MARKER REMOVAL	EACH	1818	1818
1	X0326218	FIBER-MODIFIED ASPHALT CRACK SEALING	FOOT	72758	72758
1	X0326867	RADAR SPEED TRAILER	CAL MO	1	Ĩ
-	X7010805	TRAFFIC CONTROL AND PROTECTION, STANDARD 701401 (SPECIAL)	L SUM	1	Ĩ
_	70063804	MICRO-SURFACING, SINGLE PASS, TYPE II, MIXTURE D	SO YD		16168

- 1										
	FILE NAME 1	USER NAME 1 duncembd	DESIGNED -	REVISED -			12	JMMARY	/ OF 0!	ILAN
	c:\p=.work\p=idot\duneon5d\d8328265\D3G	6C73-sht×500.dgn	DRAWN -	REVISED -	STATE OF ILLINOIS		50	/141107-1351	Vi 44	2141
		PLOT SCALE = 100.0000 1/ 10.	CHECKED .	REVISED -	DEPARTMENT OF TRANSPORTATION					
		PLOT DATE + 3/26/2013	DATE -	REVISED -		SÇALE:	SHEET NO.	OF SI	SHEETS	STA

•

AND BERRY

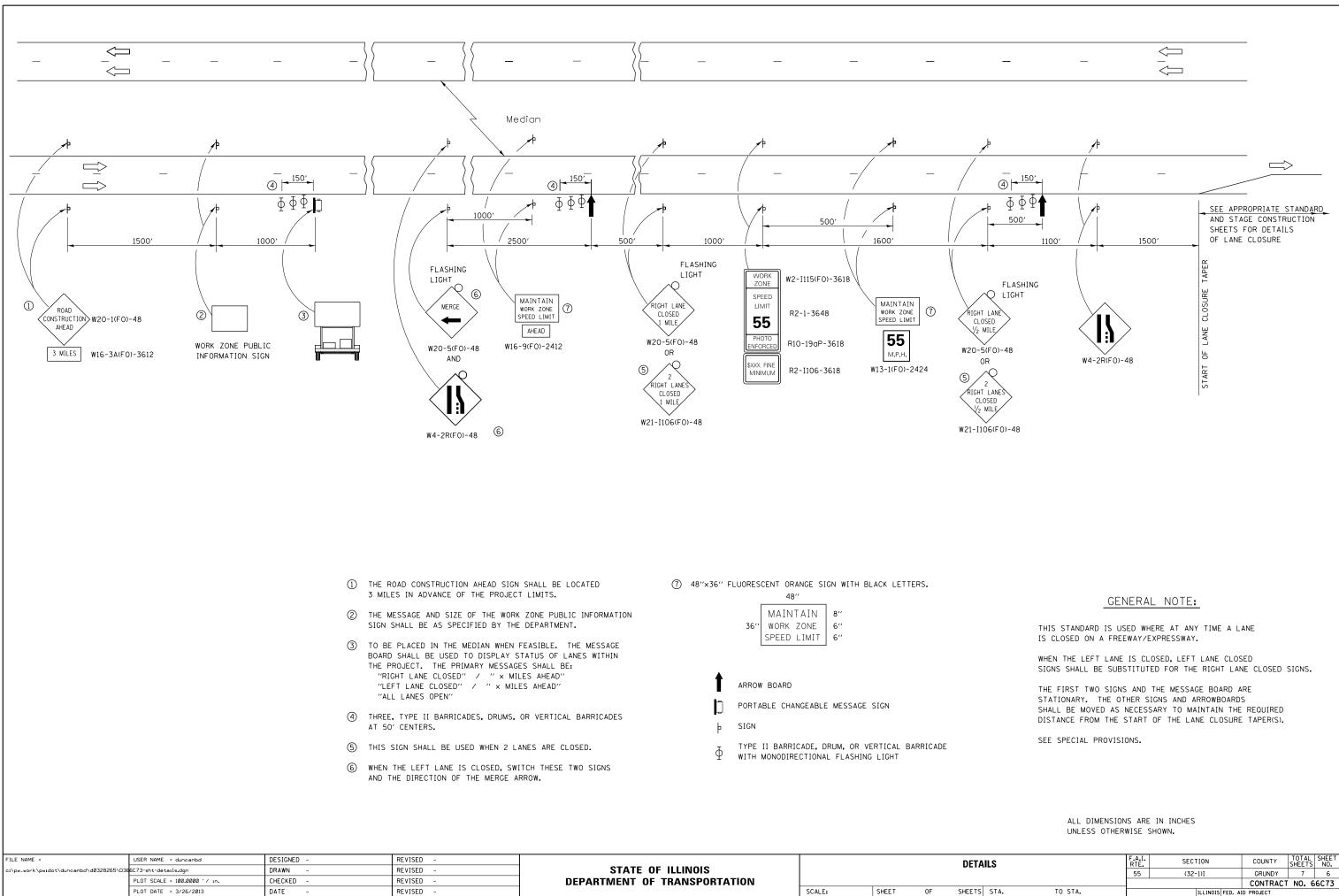
ANTITIES		F.A.L. RTE.	SECTION	COUNTY	TOTAL	SHEET NO.
		55	(32-1)]	GRUNDY	7	3
				CONTRACT	NO. 6	6073
STA.	TO STA.	[	ILLINDIS FED.	AID PROJECT		******



	USER NAME = duncanbd	DESIGNED -	REVISED -				ту	PICAL SE	CTION		F.A.I. RTE.	SECTION	COUNTY	TOTAL S	SHEET
t\duncanbd\d0328265\D366	C73-sht-typical.dgn	DRAWN -	REVISED -	STATE OF ILLINOIS					55	(32-1)]	GRUNDY	7	4		
	PLOT SCALE = 100.0000 ' / in.	CHECKED -	REVISED -	DEPARTMENT OF TRANSPORTATION							_		CONTRACT	1 NO. 66	5C73
	PLOT DATE = 3/26/2013	DATE -	REVISED -		SCALE:	SHEET	OF	SHEETS	STA.	TO STA.		ILLINOIS FED. AI	D PROJECT		

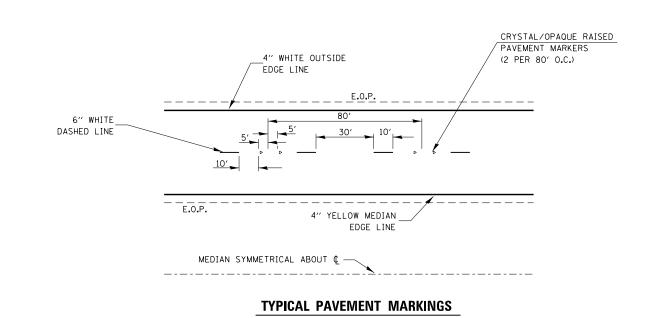
						MAINL	INE					
			TEMP.	PVMT.	RAISED	MIX FOR	FIBER MOD.	BITUMINOUS	MICRO-	EPOXY	RAISED	WORK ZONE
LOCA	TION	LENGTH	PAVMT.	MARKING	REFL PVMT	CRACKS,	ASH. CRACK	MATERIALS	SURFACING	PVMT.	REFLECTIVE	PVMT.
STA. TO	D STA.		MARKING	REMOVAL	MARKER	JOINTS, &	SEALING	(PRIME COAT)	SINGLE PASS	MARKING	PVMT.	MARKING
			LINE 6"		REMOVAL	FLANGEWAYS			TYPE II MIX D	LINE 6"	MARKER	REMOVAL
		FΤ	FΤ	SQ FT	EACH	TON	FT	POUND	SQ YD	FΤ	EACH	SQ FT
NORTHBOUN	ID											
797+93	962+23.2	16430.2	4108	2055	411	10	16430	1643	3651	4108	411	2054
962+23.2	965+31.0	BRIDGE OMISSION								77		
965+31.0	1005+05.17	3974.1	994	495	99	3	3974	397	883	994	99	497
1005+05.17	1007+78.83	BRIDGE OMISSION								68		
1007+78.83	1167+53.53	15974.7	3994	1995	399	10	15975	1597	3550	3994	399	1997
SOUTHBOUN	ID											
797+93	961+58.0	16365	4091	2045	409	10	16365	1637	3637	4091	409	2046
961+58.0	964+65.8	BRIDGE OMISSION								77		
964+65.8	1005+05.17	4039.37	1010	505	101	3	4039	404	898	1010	101	505
1005+05.17	1007+78.83	BRIDGE OMISSION								68		
1007+78.83	1167+53.53	15974.7	3994	1995	399	10	15975	1597	3550	3994	399	1997
	TOTAL	=	18190	9090	1818	46	72758	7276	16168	18480	1818	9095

FILE NAME =	USER NAME = duncanbd	DESIGNED -	REVISED -					SCHE			F.A.I. RTE	SECTION	COUNTY	TOTAL SHEET
c:\pw_work\pwidot\duncanbd\d0328265\D36	6C73-sht-schedule.dgn	DRAWN -	REVISED -	STATE OF ILLINOIS				JOIL	DOLLO		55	(32-1)]	GRUNDY	7 5
	PLOT SCALE = 100.0000 '/ in.	CHECKED -	REVISED -	DEPARTMENT OF TRANSPORTATION							_		CONTRAC	T NO. 66C73
	PLOT DATE = 3/26/2013	DATE -	REVISED -		SCALE:	SHEET NO.	OF	SHEETS	STA.	TO STA.		ILLINOIS FED.	AID PROJECT	



	48''	
	MAINTAIN 8 36" Work Zone 6 speed limit 6	,, ,, ,,
<b>↑</b>	ARROW BOARD PORTABLE CHANGEABLE M SIGN	ESSAGE SIGN

FILE NAME =	USER NAME = duncanbd	DESIGNED -	REVISED -					DETA	11 0
c:\pw_work\pwidot\duncanbd\d0328265\D36	6C73-sht-details.dgn	DRAWN -	REVISED -	STATE OF ILLINOIS	1			DLIA	LJ
	PLOT SCALE = 100.0000 '/ in.	CHECKED -	REVISED -	DEPARTMENT OF TRANSPORTATION	1				
	PLOT DATE = 3/26/2013	DATE -	REVISED -		SCALE:	SHEET	OF	SHEETS	51



FILE NAME =	USER NAME = duncanbd	DESIGNED -	REVISED -		DETAILS						F.A.I. RTF	SECTION	COUNTY	TOTAL SHEET	
c:\pw_work\pwidot\duncanbd\d0328265\D36	6C73-sht-details.dgn	DRAWN -	REVISED -	STATE OF ILLINOIS						55	(32-1)]	GRUNDY	7 7		
	PLOT SCALE = 100.0000 '/ in.	CHECKED -	REVISED -	DEPARTMENT OF TRANSPORTATION									CONTRACT NO. 66C73		
	PLOT DATE = 3/26/2013	DATE -	REVISED -		SCALE:	SHEET NO.	OF	SHEET	S ST	Α.	TO STA.	ILLINOIS FED. AID PROJECT			