06-14-13 LETTING ITEM 069

STATE OF ILLINOIS

DEPARTMENT OF TRANSPORTATION

DIVISION OF HIGHWAYS

FOR INDEX OF SHEETS, SEE SHEET NO. 2 FOR SUMMARY OF QUANTITIES, SEE SHEET NO. 4

> DESIGN DESIGNATION: MAJOR COLLECTOR

CURRENT ADT: (2012)

750

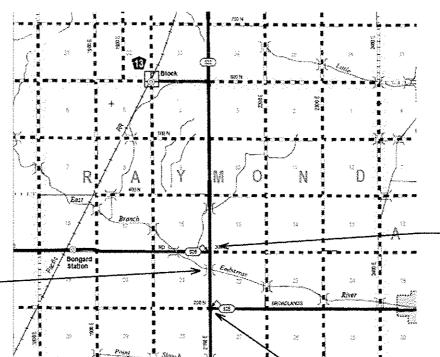
PROPOSED HIGHWAY PLANS

FAS ROUTE 522 (SIDNEY-LONGVIEW SECTION (41-15D)RS

RESURFACING CHAMPAIGN COUNTY

C-95-034-12

BONGARD RD. TO BROADLANDS RD.



PROJECT BEGINS, STA. 372+12.5

PROJECT ENDS, STA, 425 + 66.3

BRIDGE OMISSION S.N. 010-0107 STA, 389 + 85 TO STA, 390 + 31.5

FULL SIZE PLANS HAVE BEEN PREPARED USING STANDARD ENGINEERING SCALES. REDUCED SIZED PLANS WILL NOT CONFORM TO STANDARD SCALES, IN MAKING MEASUREMENTS ON REDUCED PLANS, THE ABOVE SCALES MAY BE USED.

JOINT UTILITY LOCATION INFORMATION FOR EXCAVATION 1-800-892-0123 RAYMOND TOWNSHIP OR 811

PROJECT ENGINEER: JASON STULTS (217-465-4181)

PROJECT MANAGER: RUSTIN KEYS DESIGNER : KARY DAWSON

CONTRACT NO. 70A08

GROSS LENGTH = 5,353.80 FT. = 1.014 MILES NET LENGTH = 5,307.30 FT. = 1.005 MILES

STATE OF ILLINOIS DEPARTMENT OF TRANSPORTATION SUBMITTED Toward 30 20 13 Illy D. Bartmelli P.E.

LOCATION OF SECTION INDICATED THUS: -

PRINTED BY THE AUTHORITY OF THE STATE OF ILLINOIS

Oner Swan PE la DIRECTOR OF HIGHWAYS, CHIEF ENGINEER

D95-034-12

SECTION

(41-15D)RS

Champalan II 1 ILLINOIS CONTRACT NO. 70A08

 \circ

 \circ

 \circ

INDEX OF SHEETS

SHEET NO. DESCRIPTION

1 COVER SHEET
2 INDEX OF SHEETS & LIST OF HIGHWAY STANDARDS

INDEX OF SHEETS & LIST OF HIGHWAY STAY
GENERAL NOTES
SUMMARY OF QUANTITIES
EXISTING & PROPOSED TYPICAL SECTION
SCHEDULE OF QUANTITIES
PLAN SHEETS
BUTT JOINT DETAILS
MAILBOX TURNOUT DETAILS

HIGHWAY STANDARDS

STANDARD NO

00001-06

001006

DECIMAL OF AN INCH AND OF A FOOT

701301-04

LANE CLOSURE, 2L, 2W, SHORT TIME OPERATIONS DAY ONLY, FOR SPEEDS ≥ 45 MPH
701901-02

TRAFFIC CONTROL DEVICES

		·				
FILE NAME :	USER NAME « dewsonkb	DESIGNED	REVISED		F.A.	S. SECTION COUNTY TOTAL SHEET
cr\pw.wank\pwidait\dawsonkb\d8327346\D57	3488-sht-gennate.dgn	DRAWN	REVISEO -	STATE OF ILLINOIS	INDEX OF SHEETS AND HIGHWAY STANDARDS	SACE (3) NO.
	PLOT SCALE * 49.0000 * / in.	CHECKED	REVISED	DEPARTMENT OF TRANSPORTATION	264	2 (41-150)RS Champaign 11 2
	PLOT DATE × 1/31/2813	DATE -	REVISED .		SCALE: SHEET OF SHEETS STA. TO STA.	ILLINOIS FED. AID PROJECT

GENERAL NOTES

ENGLISH UNITS OF MEASUREMENT SHALL GOVERN OVER AND SUPERSEDE ANY METRIC UNITS SHOWN IN THIS CONTRACT. WHERE INCLUDED, METRIC UNITS ARE FOR INFORMATION ONLY.

G.N.-100A ELECTRONIC FILES AND/OR ELECTRONIC SURVEY INFORMATION INCLUDING CADD FILES WILL NOT BE AVAILABLE TO THE CONTRACTOR.

ALL ELEVATIONS SHOWN IN THE PLANS ARE BASED ON NORTH AMERICAN VERTICAL DATUM OF 1988. (NAVD 88)

G.N.-107.37

UTILITY LINES WERE PLOTTED FROM INFORMATION FURNISHED BY THE VARIOUS UTILITY COMPANIES INVOLVED (QUALITY LEVEL C &/OR QUALITY LEVEL D) AND THE ACCURACY SHOULD BE CONSIDERED APPROXIMATE ONLY,

UTLILITY COMPANIES MAY BE ADJUSTING THEIR FACILITIES DURING CONSTRUCTION. THE CONTRACTOR SHALL COOPERATE WITH THESE ORGANIZATIONS WHILE THESE ADJUSTMENTS ARE BEING PERFORMED, J.U.L.I.E. - JOINT UTILITY LOCATION INFORMATION FOR EXCAVATORS SYSTEM (800)892-0123 OR 811.

G.N.-406 (SPEC)
THE QUANTITIES INCLUDED IN THE PLANS FOR COLD-MIX ASPHALT RESURFACING ARE INTENDED TO GIVE THE COVERAGE SHOWN ON THE TYPICAL SECTIONS, IT IS NOT INTENDED TO INCREASE THE THICKNESS OF THE COLD-MIX ASPHALT MIXTURE IN ORDER TO USE ALL OF THE QUANTITIES INCLUDED IN THE CONTRACT.

COARSE AGGREGATE GRADATION CA-10 MAY BE USED WHENEVER COARSE AGGREGATE CA-6 IS SPECIFIED IN THE STANDARD SPECIFICATIONS.

THERE ARE NO COMMITMENTS ASSOCIATED WITH THIS PROJECT.

-	file nome 2	USER NAME : downorks	DESIGNED	REVISEO
-	c:\pw.work\pxidot\dawsonkb\d0327346\057	3ABB-aht-garnete.dgn	DRAWN	REVISED -
-		PLOT SCALE + 40.0000 1/ 10.	CHECKED	REVISEO -
-		PLOT DATE < 1/31/2013	DATE -	REVISEO -

SCALE: __

OFFICAL SIATES	F.A.S. RTE.	SECTION
GENERAL NOTES	522	(41-15D)RS
SHEET OF SHEETS STA, TO STA.		ILLINOIS

COUNTY TOTAL SHEET NO.
Champaign 11 3

CONTRACT NO. 70A08

SUMMARY OF QUANTITIES

LOCATION OF WORK: FAS 522 (SIDNEY-LONGVIEW RD.)

CHAMPAIGN COUNTY

STA. 372+12.5 TO 425+66.3

FUNDING:

IQ0% STATE

CONSTRUCTION TYPE CODE:

0005

TOTAL

CODE NO	ITEM	UNIT		QUANTITY		
35800100	PREPARATION OF BASE	SQYD		10.0		
40600100	BITUMINOUS MATERIALS (PRIME COAT)	GALLON		1,199.0		
40600982	HOT-MIX ASPHALT SURFACE REMOVAL - BUTT JOINT	SQYD		656.0		
48102100	AGGREGATE WEDGE SHOULDER, TYPE B	TON		473.0		
67100100	MOBILIZATION	LSUM	10 10 10 10 10 10 10 10 10 10 10 10 10 1	1.0		
70100460	TRAFFIC CONTROL AND PROTECTION, STANDARD 701306	LSUM		1.0		
LR400300	BLOTTER AGGREGATE	TON	THE PERSON NAMED IN COLUMN TO THE PE	90.0		
X0326219	BUMP REMOVAL	EACH	Annual Advantage	15,0		
X4060205	COLD MIX ASPHALT MIXTURE	TON		1,212.0		
X4400196	HOT-MIX ASPHALT SURFACE REMOVAL, SPECIAL	SQYD		196.0		
.0						

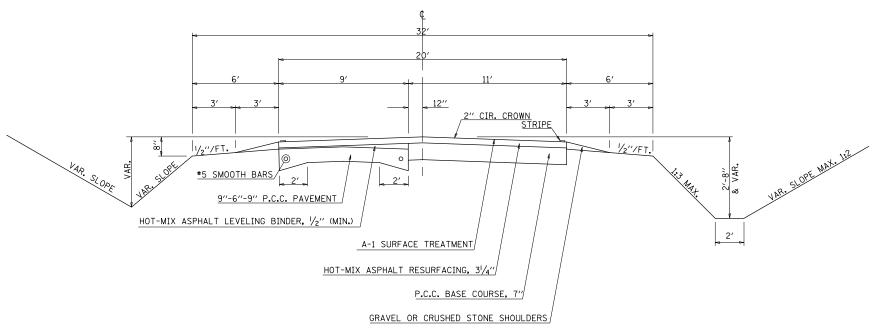
ILE NAME :	USER HAME : devsorkb	DESIGNED	REVISED -			F.A.S. SECTION	COUNTY TO	TAL SHE
t\p=_work\p+idat\deusonkb\d8327346\857	8488-sht-\$30.dgn	DRAWN	REVISED -	STATE OF ILLINOIS	SUMMARY OF QUANTITIES	522 (41-150)RS	SH	ELIS NO
	PLOT SCALE + 40.0000 17 in.	CHECKED	REVISED -	DEPARTMENT OF TRANSPORTATION		Control Contro	CONTRACT N	11 1 7
	PLOT BATE * 2/1/2013	DATE -	REVISED -		SCALE: SHEET OF SHEETS STA TO STA	IILLINOIS FEO. AI	ID PROJECT	U. TURU

EXISTING TYPICAL SECTION

STA. 372+12.5 TO STA. 389+85.0 STA. 390+31.5 TO STA. 425+66.3

BRIDGE OMISSION: S.N. 010-0107

STA. 389+85.0 TO STA. 390+31.5

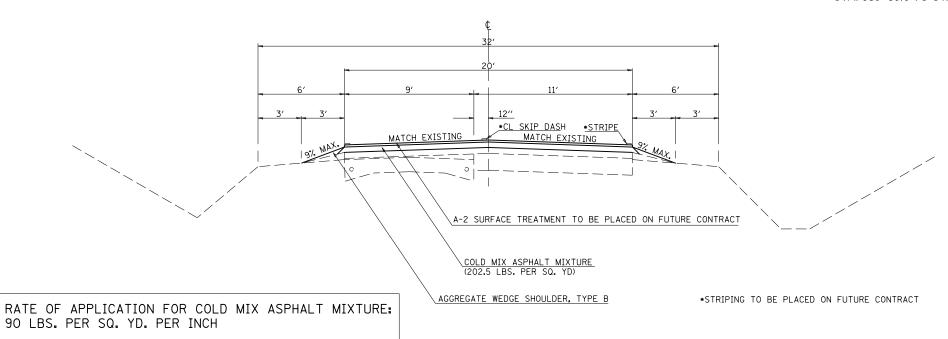


PROPOSED TYPICAL SECTION

STA 372+12.5 TO STA 389+85.0 STA 390+31.5 TO STA 425+66.3

BRIDGE OMISSION: S.N. 010-0107

STA. 389+85.0 TO STA. 390+31.5



FILE NAME =	USER NAME = dawsonkb	DESIGNED	REVISED			F.A.P.	SECTION	COUNTY	TO
c:\pw_work\pwidot\dawsonkb\d0327346\D57	0A08-sht-typical.dgn	DRAWN	REVISED	STATE OF ILLINOIS	EXISTING AND PROPOSED TYPICAL SECTION	522	(41-15D)RS	Champaigr	an one
	PLOT SCALE = 40.0000 '/ in.	CHECKED	REVISED	DEPARTMENT OF TRANSPORTATION				CONTRAC	CT N
\$MODELNAME\$	PLOT DATE = 1/31/2013	DATE	REVISED		SCALE: SHEET OF SHEETS STA TO STA	_	ILLINOIS FEI	D. AID PROJECT	

SCHEDULE OF QUANTITIES

RESURFACING QUANTITIES										
							COLD	40600100	X4060205	LR400300
							MIX	BITUMINOUS	COLD MIX	BLOTTER
							AVG.	MATERIALS	ASPHALT	AGGREGATE
				LENGTH	WIDTH	AREA	THICKNESS	PRIME COAT	MIXTURE	
LOCATION	STATION	то	STATION	(FOOT)	(FOOT)	(SQ YD)	(INCH)	(GAL)	(TON)	(TON)
PREPARATION OF BASE					, ,		,		, ,	, ,
FILL AREAS	VARIOUS SPC	T LO	CATIONS (10)			10.0	2.25		1.0	
MAINLINE QUANTITIES										
	372+12.50	ТО	389+85.00	1,772.5	20.0	3,938.9	2.25	393.9	398.8	29.5
	390+31.50	TO	425+66.30	3,534.8	20.0	7,855.1	2.25	785.5	795.3	58.9
							SUB-TOTAL =	1,179.4	1,195.1	88.5
INCIDENTAL QUANTITIES										
SIDEROAD	373+52.24	RT		10.0	VARIES	107.1	1.875	10.7	9.0	0.8
SIDEROAD	373+53.02	LT		10.0	VARIES	51.9	1.875	5.2	4.4	0.4
PE	398+51.30	RT		10.0	VARIES	36.5	1.875	3.7	3.1	0.3
							SUB-TOTAL =	19.6	16.5	1.5
							TOTAL =	1,199.0	1,211.6	89.9
							USE =	1,199.0	1,212.0	90.0

FILE NAME =	USER NAME = dawsonkb	DESIGNED	REVISED
c:\pw_work\pwidot\dawsonkb\dØ327346\D57	0A08-sht-schedule.dgn	DRAWN	REVISED - ·
	PLOT SCALE = 40.0000 '/ in.	CHECKED	REVISED - ·
	PLOT DATE = 2/1/2013	DATE	REVISED -

	F.A.S. RTE.	SECTION	COUNTY	TOTAL SHEETS	SHEET NO.
SCHEDULE OF QUANTITIES	522	(41-15D)RS	Champaign	11	6
			CONTRACT	NO. 7	0A08
SCALE: SHEET OF SHEETS STA TO STA		ILLINOIS FED. AI	D PROJECT		

40600982 HOT-MIX ASPHALT SURFACE REMOVAL - BUTT JOINT										
				WIDTH	AREA					
LOCATION	STATION	ТО	STATION	(FOOT)	(SQ YD)					
MAINLINE QUANTITIES										
BEGINNING OF SECTION	372+12.50	ТО	372+80.00	20.0	150.0					
APPROACH TO SN 010-0107	389+17.50	ТО	389+85.00	VARIES	176.0					
DEPARTURE TO SN 010-0107	390+31.50	ТО	390+99.00	VARIES	180.0					
END OF SECTION	424+98.80	ТО	425+66.30	20.0	150.0					
MAINLINE TOTAL =										

X4400196 HOT-MIX ASPHALT SURFACE REMOVAL, SPECIAL									
				WIDTH	AREA				
LOCATION	STATION	то	STATION	(FOOT)	(SQ YD)				
INCIDENTAL QUANTITIES									
SIDEROAD	373+52.24 R	Г		VAR	107.1				
SIDEROAD	373+53.02 LT	•		VAR	51.9				
PRIVATE ENTRANCE	398+51.30 R	Г		VAR	36.5				
	INCIDENTAL TOTAL =								
				USE =	196.0				

SCHEDULE OF QUANTITIES

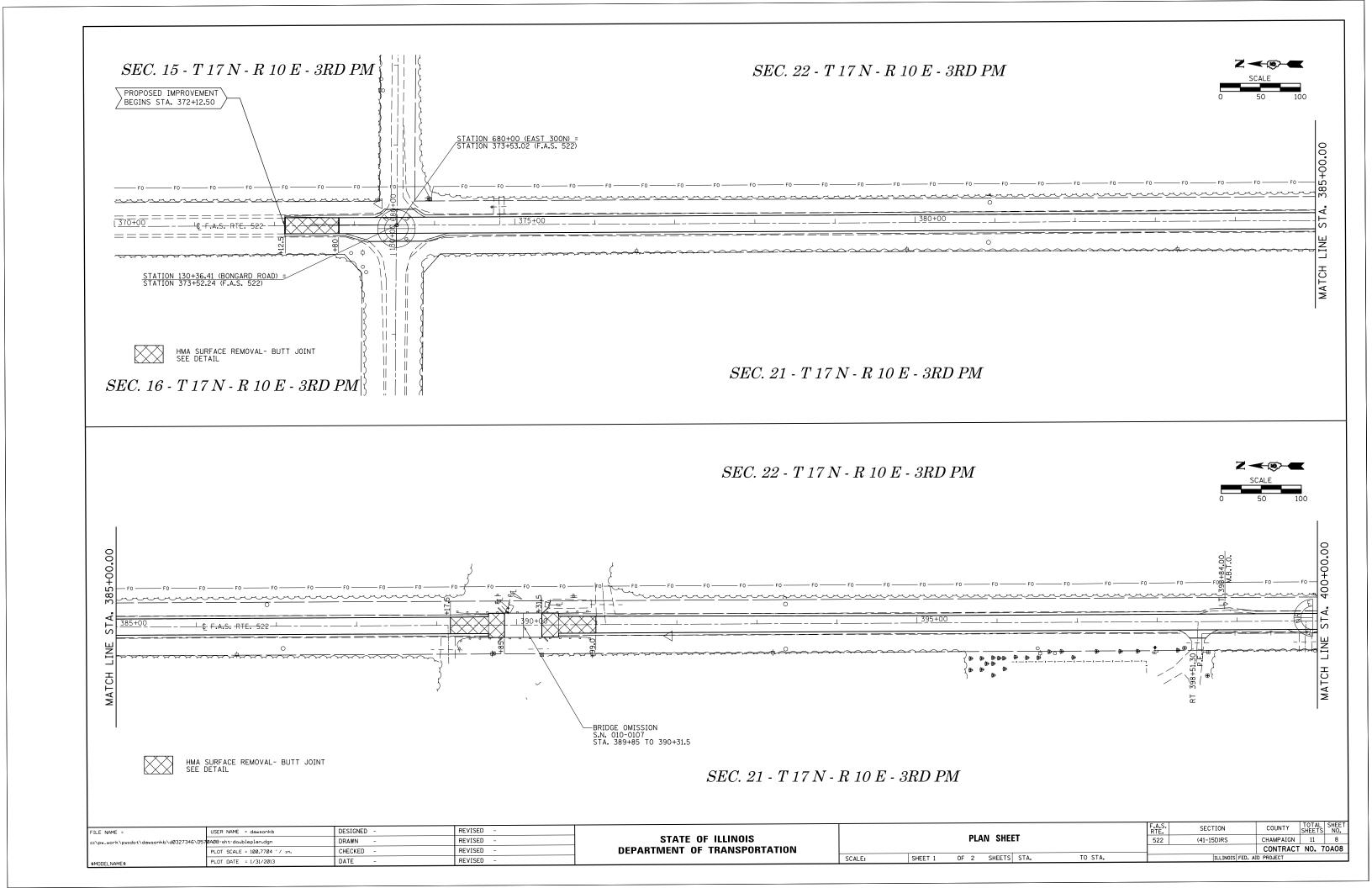
		481	021	00	AGGREGAT	E WEDGE S	SHOULDE	R, TYPE	В	
										48102100
							AVG.		AVERAGE	AGG WEDGE
						LENGTH	WIDTH	AREA	THICKNESS	SHLDR, TYPE B
LOCATION	:	STATION	то		STATION	(FOOT)	(FOOT)	(SQ YD)	(INCHES)	(TON)
MAINLINE QUANTITIES										
	RT	372+12.50	TO	RT	389+85.00	1,772.5	3.0	590.8	2.625	77.5
	LT	372+12.50	то	LT	389+85.00	1,772.5	3.0	590.8	2.625	77.5
	RT	390+31.50	то	RT	425+66.30	3,534.8	3.0	1,178.3	2.625	154.6
	LT	390+31.50	TO	LT	425+66.30	3,534.8	3.0	1,178.3	2.625	154.6
					•			MAINL	INE TOTAL =	464.4
INCIDENTAL	QUA	NTITIES								
SIDEROAD	RT	373+52.24				57.0	2.5	15.8	2.625	2.1
SIDEROAD	LT	373+53.02				32.0	2.5	8.9	2.625	1.2
P.E.	RT	398+51.30				30.0	2.5	8.3	2.625	1.1
MBTO	LT	398+84.00				VARIES	VARIES	29.2	2.625	3.8
								INCIDE	NTAL TOTAL	= 8.2
									TOTAL =	472.6
									USE =	473.0

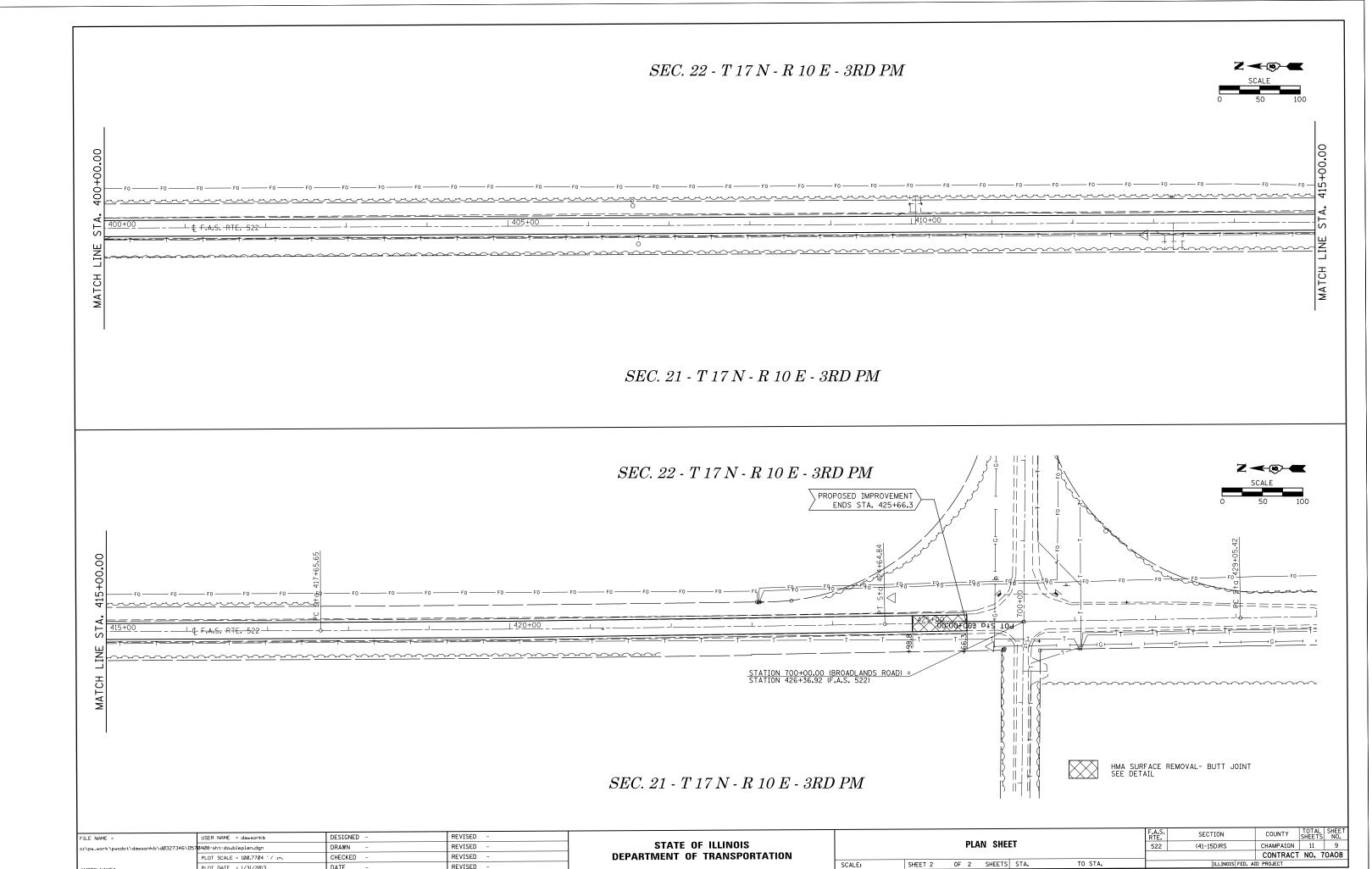
FILE NAME =	USER NAME = dawsonkb	DESIGNED	-	 REVISED	-	•	
c:\pw_work\pwidot\dawsonkb\d0327346\D57	ØAØ8-sht-schedule.dgn	DRAWN	-	 REVISED	-		
	PLOT SCALE = 40.0000 '/ in.	CHECKED	-	 REVISED	-		
	PLOT DATE = 2/1/2013	DATE	-	 REVISED	-		

STATE OF ILLINOIS DEPARTMENT OF TRANSPORTATION

SCALE: ____

						F.A.S. RTE.	SECTION	COUNTY	TOTAL SHEETS	SHEET NO.
SCHEDULE OF QUANTITIES						522	(41-15D)RS	Champaign	11	7
								CONTRACT	NO. 7	70A08
	SHEET OF SHEETS STA. TO STA.						TILITNOIS FED. A	ID PROJECT		



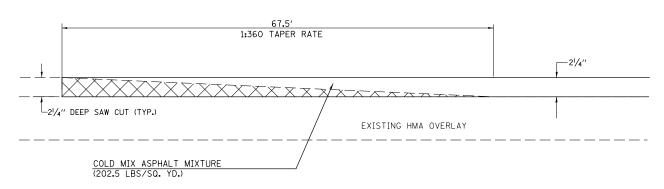


PLOT DATE = 1/31/2013

DATE

REVISED

BUTT JOINT DETAIL FOR BEGINNING OF PROJECT



<u>HMA SURFACE REMOVAL - BUTT JOINT</u>

<u>STATION</u> <u>TO STATION</u>

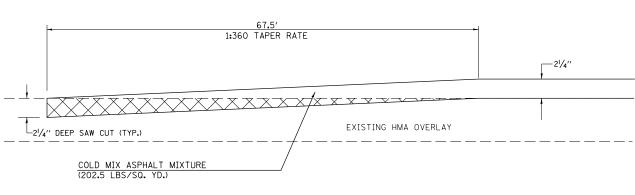
372+12-50 372+80-00

HOT-MIX ASPHALT SURFACE REMOVAL - BUTT JOINT

SAW CUT IS INCLUDED IN THE COST OF HMA SURFACE REMOVAL - BUTT JOINT

BUTT JOINT DETAIL FOR END OF PROJECT

<u>& NEAR S.N. 010–0107</u>



 HMA
 SURFACE
 REMOVAL
 BUTT
 JOINT

 STATION
 TO
 STATION

 389+17.50
 389+85.00

 390+31.50
 390+99.00

425+66.30

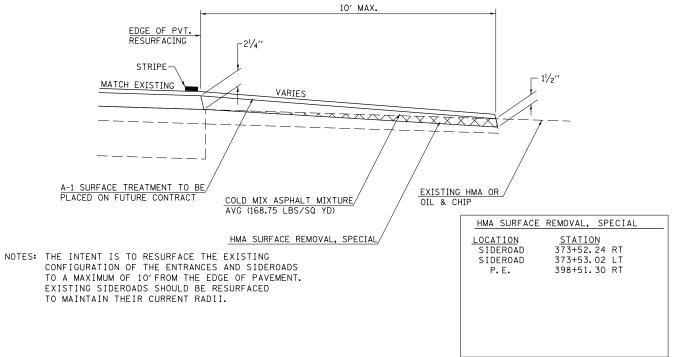
424+98.80

HOT-MIX ASPHALT SURFACE REMOVAL - BUTT JOINT

SAW CUT IS INCLUDED IN THE COST OF HMA SURFACE REMOVAL - BUTT JOINT

BUTT JOINT DETAIL FOR PRIVATE ENTRANCE OR SIDEROAD

(EXISTING HMA OR OIL & CHIP 10' OR LONGER)



GENERAL NOTES

- THE EXISTING SURFACE SHALL BE PREPARED IN ACCORDANCE WITH SECTION 408 OF THE STANDARD SPECIFICATIONS.
- 2. ANY NECESSARY WORK BEHIND THE HMA SHOULDER OR THE INCIDENTAL HMA SURFACING SHALL BE AS SHOWN IN THE PLANS AND/OR AS DIRECTED BY THE ENGINEER.
- 3. EXISTING FIELD ENTRANCES OF AGGREGATE OR EARTH WITH NO HMA APRON SHALL NOT RECEIVE A NEW HMA APRON WITHOUT PROPER APPROVAL THROUGH THE BUREAU OF OPERATIONS "POLICY ON PERMITS FOR ACCESS DRIVEWAYS TO STATE HIGHWAYS".
- 4. TO ASSURE APPROPRIATE ACCESS POLICIES ARE FOLLOWED ALL NEW ACCESS SHALL BE APPLIED FOR THROUGH THE BUREAU OF OPERATIONS PERMIT APPLICATION PROCESS. PLAN PREPARATION MEMORANDUMS 40-09 AND 40-11 ALONG WITH DISTRICT CONSTRUCTION MEMORANDUM 03/14 DISCUSS THIS PROCEDURE.
- 5. PROPOSED SIDEROAD GRADES SHALL BE AS DIRECTED BY THE ENGINEER.
- 6. AGGREGATE WEDGE SHOULDERS, TYPE B WILL BE WRAPPED AROUND THE SIDEROAD RETURNS. TAPER WIDTH FROM 3' ALONG MAINLINE TO 2' AT BACK OF RETURN.

SCALE:

FILE NAME =	USER NAME = dawsonkb	DESIGNED	-	REVISED -
c:\pw_work\pwidot\dawsonkb\d0327346\D57	0A08-sht-details.dgn	DRAWN	-	REVISED -
	PLOT SCALE = 40.0000 '/ in.	CHECKED	-	REVISED -
	PLOT DATE = 1/31/2013	DATE	-	REVISED -

STATE	: OF	ILLINOIS
DEPARTMENT	OF	TRANSPORTATION

	BUTT	JOINT DE	TAILS		F.A.S. RTE.	SECTION	COUNTY	TOTAL SHEETS	SHEET NO.	
					522	(41-15D)RS	Champaign	11	10	
							CONTRACT	NO. 7	'0A08	
SHEET	0F	SHEETS	STA.	TO STA.		TILITNOTS EED AT	D PROJECT			

MAILBOX TURNOUTS EDGE OF PVT. RESURFACING STRIPE VARIES O' TO 5' MAICH EXISTING VARIES AGGREGATE WEDGE SHOULDER, TYPE B NOTES: THE INTENT IS TO RESURFACE THE EXISTING CONFIGURATION OF THE MAIL BOX TURNOUTS, WHERE AN AGGREGATE STO BE PLACED, USE THE AGGREGATE WEDGE SHOULDER, TYPE B MATERIAL.

FILE NAME =	USER NAME = dawsonkb	DESIGNED -	REVISED -							F.A.S.	SECTION	COUNTY TOTAL SHEETS
c:\pw_work\pwidot\dawsonkb\d0327346\D5	70A08-sht-details.dgn	DRAWN -	REVISED -	STATE OF ILLINOIS	INOIS MAILBOX TURNOUT DETAILS		522	(41-15D)RS	Champaign 11			
	PLOT SCALE = 40.0000 ' / in.	CHECKED -	REVISED -	DEPARTMENT OF TRANSPORTATION						322	(11 100/110	CONTRACT NO. 7
	PLOT DATE = 1/31/2013	DATE -	REVISED -		SCALE:	SHEET	0F	SHEETS STA.	TO STA.		ILLINOIS FED.	