

DESIGNED

DRAWN

DATE

CHECKED

USER NAME = steffenmk

PLOT DATE = 3/14/2013

c:\pw\_work\pwidot\steffenmk\d0147948\D774409-sht-details.dgn

REVISED

REVISED

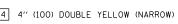
REVISED

REVISED

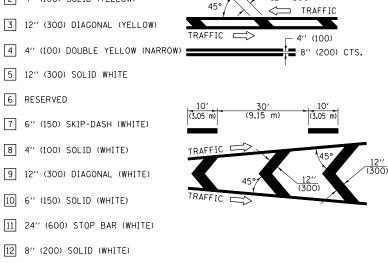
FILE NAME =

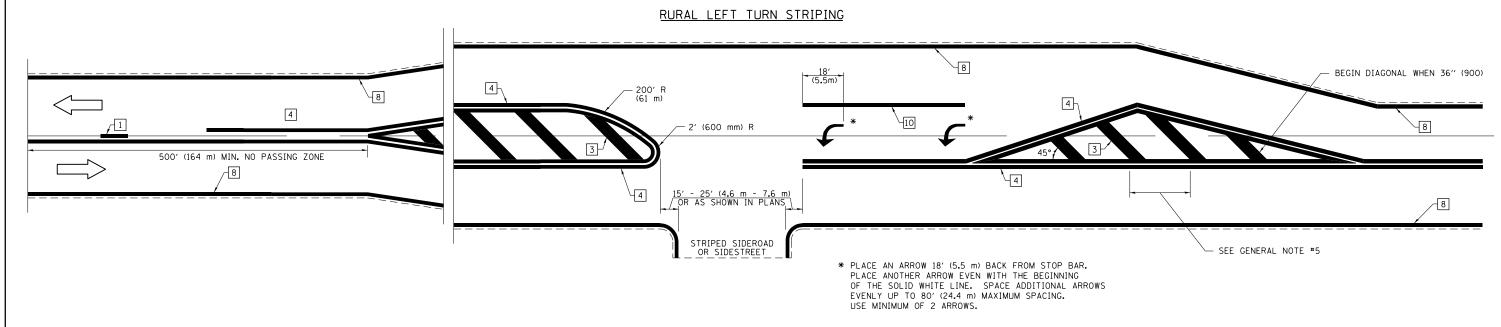
## PAVEMENT MARKING LEGEND

- 1 4" (100) SKIP-DASH (YELLOW)
- 2 4" (100) SOLID (YELLOW)



13 4" (100) PARKING WHITE





**GENERAL NOTES** 

3. PAVEMENT MARKINGS ARE TO BE EXTENDED THROUGH OMISSIONS WHEN APPLICABLE.

THE DIAGONAL PAVEMENT MARKING SPACING:

<30 MPH (<50 km/h)

30-45 MPH (50-75 km/h >45 MPH (>75 km/h

1. RAISED AND CORRUGATED MEDIANS SHALL BE OUTLINED WITH 2 IF PRESENT.

2. SOME OF THE INFORMATION INCLUDED WITH THIS DETAIL MAY NOT BE APPLICABLE TO THIS IMPROVEMENT.

4. FINAL PAVEMENT MARKINGS SHALL BE IN PLACE PRIOR TO PLACING ANY RAISED REFLECTIVE PAVEMENT MARKERS.

5. THE FOLLOWING CRITERIA SHALL BE USED FOR SELECTING

15' (4.5 m)

20' (6.0 m) 30' (9.0 m)

NOT TO SCALE

Note: All dimensions are in INCHES (millimeters) unless otherwise shown.

DI	STRICT	7 DE	TA	IL	NO. 78	30000	01
.A.P.	SECTION				COUNTY	TOTAL SHEETS	SHE
116	(124,125,126)RS-3			Т	RICHLAND	60	59
				Т	CONTRAC	T NO.	7440
		ILLINOIS	FED.	AID	PROJECT		