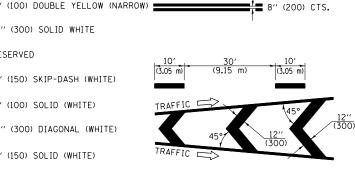


\8


PAVEMENT MARKING LEGEND

- 1 4" (100) SKIP-DASH (YELLOW)
- 2 4" (100) SOLID (YELLOW)
- 3 12" (300) DIAGONAL (YELLOW)
- 4 4" (100) DOUBLE YELLOW (NARROW)
- 5 12" (300) SOLID WHITE
- 6 RESERVED
- 7 6" (150) SKIP-DASH (WHITE)
- 8 4" (100) SOLID (WHITE)
- 9 12" (300) DIAGONAL (WHITE)
- 10 6" (150) SOLID (WHITE)
- 11 24" (600) STOP BAR (WHITE)
- 12 8" (200) SOLID (WHITE)
- 13 4" (100) PARKING WHITE



<
☐ TRAFFIC

- 4" (100)



GENERAL NOTES

3. PAVEMENT MARKINGS ARE TO BE EXTENDED THROUGH OMISSIONS WHEN APPLICABLE.

THE DIAGONAL PAVEMENT MARKING SPACING:

<30 MPH (<50 km/h)

30-45 MPH (50-75 km/h >45 MPH (>75 km/h

1. RAISED AND CORRUGATED MEDIANS SHALL BE OUTLINED WITH 2 IF PRESENT.

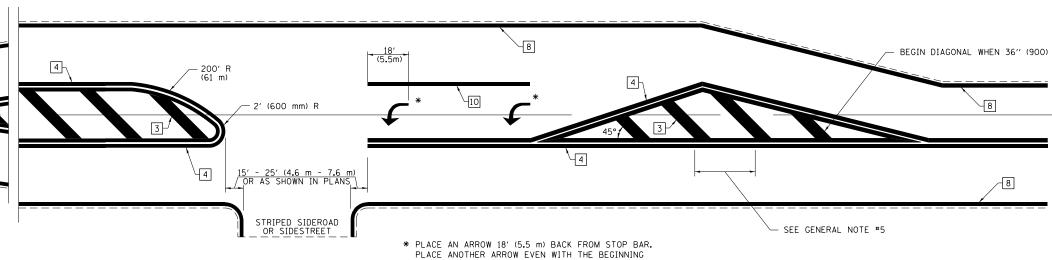
2. SOME OF THE INFORMATION INCLUDED WITH THIS DETAIL MAY NOT BE APPLICABLE TO THIS IMPROVEMENT.

4. FINAL PAVEMENT MARKINGS SHALL BE IN PLACE PRIOR TO PLACING ANY RAISED REFLECTIVE PAVEMENT MARKERS.

5. THE FOLLOWING CRITERIA SHALL BE USED FOR SELECTING

15' (4.5 m)

20' (6.0 m) 30' (9.0 m)



OF THE SOLID WHITE LINE. SPACE ADDITIONAL ARROWS EVENLY UP TO 80' (24.4 m) MAXIMUM SPACING. USE MINIMUM OF 2 ARROWS.

NOT TO SCALE

Note: All dimensions are in INCHES (millimeters) unless otherwise shown.

DISTRICT 7 DETAIL NO. 78000001

FILE NAME = DESIGNED REVISED USER NAME = steffenmk c:\pw_work\pwidot\steffenmk\d0339033\D774614-Int Signs.dgn DRAWN REVISED CHECKED REVISED PLOT DATE = 3/28/2013 DATE REVISED

4

500' (164 m) MIN. NO PASSING ZONE 8

> STATE OF ILLINOIS **DEPARTMENT OF TRANSPORTATION**

PAVEMENT MARKING AND RAISED REFLECTIVE PAVEMENT MARKERS (RURAL & URBAN APPLICATIONS) SHEET NO. 3 OF 4 SHEETS STA.

COUNTY VARIOUS 44 43 CONTRACT NO. 74614

• D7 INT RAMP SIGNAGE 2013-1