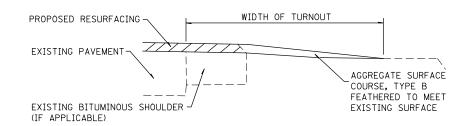
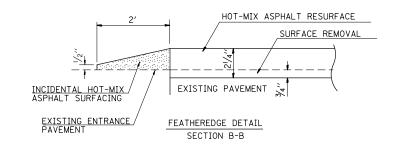
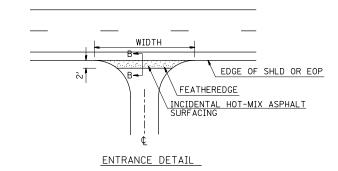


EOP/SHLD ELEVATION CHANGE	*TOTAL TRANSITION LENGTH_			
3/4" 1" 1-1/2"	3.5′ 5′ 7.5′ 10′	_		
2'' 2-1/2'' 3''	12 . 5′ 15′		A -	
3-1/2" 4"	17 . 5′ 20′	HMA SHLD		
4-1/2" 5" 5-1/2" 6"	22 . 5′ 25′ 27 . 5′ 30′	TRANSITION LENGTH		EOP
		* T		INCIDENTAL HMA SURFACING
INTO AN EXT SURFACE, A BE CONSTRU	HMA TRANSITION ISTING HMA SIDI MILLED BUTT J CTED WITHIN TH	E ROAD OINT SHALL HE LIMITS	A -	BUTT JOINT
OF THE TOTAL TRANSITION LENGTH ON THE LOCAL ROUTE.			SIDER	OAD DETAIL



TYPICAL SECTION AT MAILBOX TURNOUT NOTE: SEE STANDARD 406201 FOR MAILBOX TURNOUT DETAILS





COUNTY TOTAL SHEET NO.
ST. CLAIR 54 52

CONTRACT NO. 76E88

SECTION

(23**,**24)RS-4

103

TO STA.

	FILE NAME = c:\pw_work\pwidot\challandeske\dØl15523\	USER NAME = challandeske D876E88-sht-details.dgn	DESIGNED - DRAWN -	REVISED - REVISED -	STATE OF ILLINOIS	SIDEROAD DETAILS /ENTRANCE DETAILS /			
		PLOT SCALE = 40.0000 '/ in.	CHECKED -	REVISED -	DEPARTMENT OF TRANSPORTATION	MAILBOX TURNOUT DETAILS			
		PLOT DATE = 3/22/2013	DATE -	REVISED -		SCALE: N/A	SHEET NO. 1 OF 1 SHEETS	STA.	TO ST