06-14-2019 LETTING ITEM 161

FOR INDEX OF SHEETS, SEE SHEET NO. 2 FOR SUMMARY OF QUANTITIES, SEE SHEET NO. 3

FULL SIZE PLANS HAVE BEEN PREPARED USING STANDARD ENGINEERING SCALES. REDUCED SIZED PLANS WILL NOT CONFORM TO STANDARD SCALES. IN MAKING MEASUREMENTS ON REDUCED PLANS, THE ABOVE SCALES MAY BE USED.

J.U.L.I.E. JOINT UTILITY LOCATION INFORMATION FOR EXCAVATORS 1-800-892-0123

OR 811

TOWNSHIPS BLOUNT, NEWEL, DANVILLE, CATLIN

PROJECT ENGINEER JASON STULTS SQD. LEADER MICHAEL LEROY PH. NUM. 217-465-4181

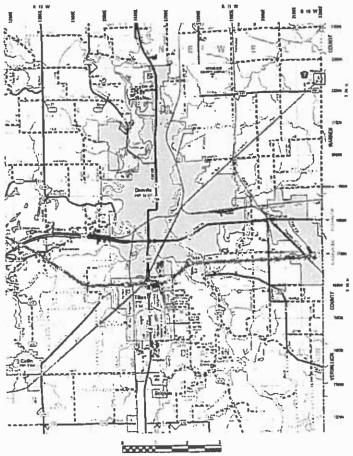
CONTRACT NO. 46515

STATE OF ILLINOIS DEPARTMENT OF TRANSPORTATION

# PROPOSED HIGHWAY PLANS

ROUTE VARIOUS SECTION D 5 HT PVMNT MRK RPR 20-06 PROJECT PAVEMENT MARKING VERMILION COUNTY

M-60-002-20




GROSS LENGTH = 203.655 FT. = 38.57 MILE NET LENGTH = 203.655 FT. = 38.57 MILE

0

0

0/





### INDEX OF SHEETS

### HIGHWAY STANDARDS

SHEET NO	DESCRIPTION
1	COVER SHEET
2	INDEX OF SHEETS / HIGHWAY STANDARDS
2	GENERAL NOTES
3-4	SUMMARY OF QUANTITIES
5-7	SCHEDULE OF QUANTITIES
8-11	DETAIL - PAVEMENT MARKINGS AND MARKERS (RURAL & URBAN APPLICATIONS)

### **GENERAL NOTES**

G.N.-100A ELECTRONIC FILES AND/OR ELECTRONIC SURVEY INFORMATION INCLUDING CADD FILES WILL NOT BE AVAILABLE TO THE CONTRACTOR.

G.N.-107.12 THE NAME, ADDRESS AND TELEPHONE NUMBER OF THE LOCAL RAILROAD CONTACT IS:

> Ms. Amanda DeCesare CSX Project Manager CSX Transportation 500 Meijer Drive Suite 305 Florence, KY 41042 (859) 372-6124

SPECIAL ATTENTION IS CALLED TO ARTICLE 107.12 REGARDING RAILROAD FLAGGERS. THE NAME, ADDRESS AND TELEPHONE NUMBER OF THE RAILROAD CONTACT PERSON FOR FLAGGERS IS:

> Mr. Ben Ewing Roadmaster CSX Transportation 564 CSX Lane Danville, IL 61834 (217) 722-7993

### NO COMMITMENTS

USER NAME = leroyma	DESIGNED -	REVISED -				IINDEX OF	SHEET	s/HIGHW	AY STAN	IDARDS	F.A.I. BTE	SECTION	COUNTY	TOTAL SHEET
	DRAWN -	REVISED -	STATE OF I	LLINOIS				RAL NO			VAR.	*	VERMILION	11 2
PLOT SCALE = 40.0000 ' / in.	CHECKED -	REVISED -	DEPARTMENT OF TR	RANSPORTATION			GENE	KAL NU	169		*D5 HT PVM	INT MRK RPR 20-06		T NO. 46515
PLOT DATE = 3/19/2019	DATE -	REVISED -			SCALE:	SHEET	OF	SHEETS	STA.	TO STA.		ILLINOIS FED. A	ID PROJECT	

STANDARD NO.	DESCRIPTION
000001-07	STANDARD SYMBOLS, ABBREVIA
001006	DECIMAL OF AN INCH AND OF A
701301-04	LANE CLOSURE, 2L, 2W, SHORT
701311-03	LANE CLOSURE, 2L, 2W, MOVING
701422-10	LANE CLOSURE, MULTILANE, FO
701426-09	LANE CLOSURE, MULTILANE, INT
701427-05	LANE CLOSURE, MULTILANE, INT
701501-06	LANE CLOSURE, URBAN, 2L, 2W,
701502-09	LANE CLOSURE, URBAN, 2L, 2W,
701601-09	LANE CLOSURE, URBAN, MULTIL
701602-10	LANE CLOSURE, URBAN, MULTIL
701701-10	URBAN LANE CLOSURE, MULTILA
701901-08	TRAFFIC CONTROL DEVICES
780001-05	TYPICAL PAVEMENT MARKINGS

- REVIATIONS, AND PATTERNS
- OF A FOOT
- HORT TIME OPERATIONS
- OVING OPERATIONS DAY ONLY
- IE, FOR SPEEDS ≥ 45 MPH TO 55 MPH
- IE, INTERMITTENT OR MOVING OPERATION, FOR SPEEDS ≥ 45 MPH
- IE, INTERMITTENT OR MOVING OPERATION, FOR SPEEDS ≤ 40 MPH
- , 2W, UNDIVIDED
- , 2W, WITH BIDIRECTIONAL LEFT TURN LANE
- ULTILANE, 1W OR 2W WITH NONTRAVERSABLE MEDIAN
- IULTILANE, 2W WITH BIDIRECTIONAL LEFT TURN LANE
- ULTILANE INTERSECTION

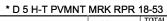
# SUMMARY OF QUANTITIES

LOCATION:

VARIOUS ROUTES VERMILION COUNTY

ONSTRUCTION CODI	E 0021		100% STATE	
PAY ITEM CODE	PAY ITEM	UNIT	TOTAL	QTY
67100100	MOBILIZATION	LSUM	1.0	1.0
78000100	THERMOPLASTIC PAVEMENT MARKING - LETTERS AND SYMBOLS	SQ FT	10,961.0	10,961.0
78000200	THERMOPLASTIC PAVEMENT MARKING - LINE 4"	FOOT	369,310.0	369,310.0
78000400	THERMOPLASTIC PAVEMENT MARKING - LINE 6"	FOOT	1,570.0	1,570.0
78000500	THERMOPLASTIC PAVEMENT MARKING - LINE 8"	FOOT	2,200.0	2,200.0
78000600	THERMOPLASTIC PAVEMENT MARKING - LINE 12"	FOOT	3,070.0	3,070.0
78000650	THERMOPLASTIC PAVEMENT MARKING - LINE 24"	FOOT	4,330.0	4,330.0
78008200	POLYUREA PAVEMENT MARKING TYPE I - LETTERS AND SYMBOLS	SQ FT	1,353.0	1,353.0
78008210	POLYUREA PAVEMENT MARKING TYPE I - LINE 4"	FOOT	38,000.0	38,000.0
78008230	POLYUREA PAVEMENT MARKING TYPE I - LINE 6"	FOOT	250.0	250.0
78008240	POLYUREA PAVEMENT MARKING TYPE I - LINE 8"	FOOT	1,000.0	1,000.0
78008250	POLYUREA PAVEMENT MARKING TYPE I - LINE 12"	FOOT	1,315.0	1,315.0
78008270	POLYUREA PAVEMENT MARKING TYPE I - LINE 24"	FOOT	1,085.0	1,085.0
X7830060	GROOVING FOR RECESSED PAVEMENT MARKING, LETTERS AND SYMBOLS	SQ FT	12,314.0	12,314.0

USER NAME = leroyma	DESIGNED -	REVISED -								F.A.I. BTE	SECTION	COUNTY	TOTAL	SHEET
	DRAWN -	REVISED -	STATE OF ILLINOIS		SI	UMMARY		ANTITIES		VAR.	D5 H-T PVMNT MRK RPR 20-06	VERMILION	11	3
PLOT SCALE = 40.0000 ' / in.	CHECKED -	REVISED -	DEPARTMENT OF TRANSPORTATION							<u> </u>		CONTRAC	T NO. 4	6515
PLOT DATE = 3/19/2019	DATE -	REVISED -		SCALE:	SHEET	OF	SHEETS	STA.	TO STA.		ILLINOIS FED. AI	D PROJECT		



REV. 5/1/19

# SUMMARY OF QUANTITIES


LOCATION:

VARIOUS ROUTES

CONSTRUCTION COD	E 00	21	100% STATE	
X7830070	GROOVING FOR RECESSED PAVEMENT MARKING 5"	FOOT	407,310.0	407,310
X7830074	GROOVING FOR RECESSED PAVEMENT MARKING 7"	FOOT	1,820.0	1,820.
X7830076	GROOVING FOR RECESSED PAVEMENT MARKING 9"	FOOT	3,200.0	3,200.
X7830078	GROOVING FOR RECESSED PAVEMENT MARKING 13"	FOOT	4,385.0	4,385.
X7830090	GROOVING FOR RECESSED PAVEMENT MARKING 25"	FOOT	5,415.0	5,415.
Z0048665	RAILROAD PROTECTIVE LIABILITY INSURANCE	LSUM	1.0	1.0

USER NAME = leroyma	DESIGNED -	REVISED -								F.A.I.	SECTION	COUNTY	TOTAL SHEET
	DRAWN -	REVISED -	STATE OF ILLINOIS		S	UMMAR	y of Qu	ANTITIES		VAR.	D5 H-T PVMNT RPR 20-06	VERMILION	11 4
PLOT SCALE = 40.0000 ' / in.	CHECKED -	REVISED -	DEPARTMENT OF TRANSPORTATION							<u> </u>		CONTRACT	T NO. 46515
PLOT DATE = 3/19/2019	DATE -	REVISED -		SCALE:	SHEET	OF	SHEETS	STA.	TO STA.		ILLINOIS FED. A	D PROJECT	

VERMILION COUNTY



# THERMOPLASTIC PAVEMENT MARKINGS

PAY ITEM	780	00200	78000400	78000500		0600	78000650	
DESCRIPTION	4" THERMO PAVEMENT MARKING LINE	4" THERMO PAVEMENT MARKING LINE	6" THERMO PAVEMENT MARKING LINE	8" THERMO PAVEMENT MARKING LINE	12" THERMO PAVEMENT MARKING DIAGONALS	12" THERMO PAVEMENT MARKING DIAGONALS		15.6 THE PVT I TU ARR
	WHITE	YELLOW	WHITE	WHITE	WHITE	YELLOW	WHITE	WH
	(FT)	(FT)	(FT)	(FT)	(FT)	(FT)	(FT)	(SQ
US-136/IL RTE 1 (FAP 332) NORTH - DANVILLE NORTH OF W. NEWELL RD, to 0.2 MILES NORTH OF SHADY LN.	7300.0	31380.0	200.0			895.0	404.0	1435
ON NORTH OF W. NEWELL RD. 10 0.2 MILES NORTH OF SHADT LN.	7300.0	31300.0	200.0			095.0	404.0	1450
0.2 MILES NORTH OF SHADY LN. TO NORTH OF WINTER AVE. ON NORTH VERMILION ST.	4030.0	13410.0					375.0	358
NORTH OF WINTER AVE. TO NORTH OF VOORHEES ST. ON NORTH VERMILION ST.	2080.0	7820.0				45.0	116.0	124
NORTH OF VOORHEES ST. TO SOUTH OF TOWNSEND ST. ON NORTH VERMILION ST.	1310.0	5150.0				50.0	250.0	343
SOUTH OF TOWNSEND ST. ON VERMILION ST., ACROSS FAIRCHILD ST., TO NORTH OF WOODBURY ST. ON GILBERT ST.	2645.0	4550.0				75.0	330.0	686
NORTH OF WOODBURY ST. TO NORTH OF MADISON ST. ON GILBERT ST.	1690.0	6950.0			200.0		310.0	561
NORTH OF MADISON ST. TO NORTH OF NORTH ST. ON GILBERT ST.	890.0	2340.0					145.0	280
NORTH OF NORTH ST. TO MEMORIAL BRIDGE ON GILBERT ST.	3120.0	3200.0	650.0		200.0	60.0	250.0	249
US-150/IL RTE 1 (FAP 332) SOUTH - DANVILLE								
ACROSS MEMORIAL BRIDGE	0.0	0.0						
ON SOUTH GILBERT ST. MEMORIAL BRIDGE TO THIRD ST.	1080.0	4390.0						374
ON SOUTH GILBERT ST.	1060.0	4390.0						374
THIRD ST. TO FIFTH ST.	720.0	1880.0					85.0	109
ON SOUTH GILBERT ST.						1		
FIFTH ST. TO I-74 - CONCRETE SECTION ON SOUTH GILBERT ST.	0.0	0.0						
I-74 TO NORTH OF SOUTHGATE DR.	3750.0	3000.0		1500.0	250.0	40.0		15
ON GEORGETOWN RD. (Skip new section)								
NORTH OF SOUTHGATE DR. TO NORTH OF ROSS LN. ON GEORGETOWN ROAD	8500.0	11000.0					120.0	436
NORTH OF ROSS LN. TO NORTH OF HEGELER LN.	3580.0	8570.0					95.0	530
ON GEORGETOWN ROAD NORTH OF HEGELER LN. TO NORTH OF LYONS ST.	14900.0	8350.0					175.0	468
ON GEORGETOWN ROAD	14000.0	0000.0				1	170.0	
NORTH OF LYONS ST. TO SOUTH OF CLINGAN LN.	9800.0	33100.0	300.0		130.0	280.0	375.0	842
ON STATE ST. THRU BELGIUM & WESTVILLE	16660.0	1000.0			65.0	195.0	100.0	000
NORTH CITY LIMITS TO SOUTH CITY LIMITS ON MAIN ST. <b>THRU GEORGETOWN</b>	16660.0	1000.0			65.0	185.0	180.0	998
US-150 (FAP 729) WEST - MLK DR DANVILLE			I	1	I		1	1
BATESTOWN RD. TO WEST OF I-74	3420.0	2580.0				150.0		
ON MARTIN LUTHER KING DR. WEST OF I-74 TO EAST OF HENNING RD.	15860.0	12630.0		700.0			170.0	187
ON MARTIN LUTHER KING DR.								
EAST OF HENNING RD. TO EAST OF ELSWORTH BRIDGE	44070.0	32850.0				45.0		
ON MARTIN LUTHER KING DR.	4005.0	1000.0	070.0		40.0	00.0	400.0	
EAST OF ELSWORTH BRIDGE TO EAST OF LOGAN AVE.	1395.0	1880.0	270.0		40.0	60.0	120.0	78
ON MARTIN LUTHER KING DR. US-136 (FAP 729) EAST MAIN ST DANVILLE			1		1			1
EAST OF PINE ST. TO STONEY CREEK BRIDGE ON EAST MAIN ST.								
STONEY CREEK BRIDGE TO NATIONAL AVE.	4630.0	12750.0	50.0				680.0	920
ON EAST MAIN ST.								
BOWMAN AVE. OVER I-74	4000.0	4000.0	400.0		2000.0	400.0	450.0	450
PERRYSVILLE RD. TO SOUTH OF BART ST. ON BOWMAN AVE.	4300.0	4800.0	100.0		200.0	100.0	150.0	156
TOTALS	155,730.0	213,580.0	1,570.0	2,200.0	1,085.0	1,985.0	4,330.0	9,1
	369,	310.0	1,570.0	2,200.0	3,0	70.0	4,330.0	

USER NAME = leroyma	DESIGNED -	REVISED -						
	DRAWN -	REVISED -	STATE OF ILLINOIS			IEDULE	OF QUA	ANTITIES
PLOT SCALE = 40.0000 / in.	CHECKED -	REVISED -	DEPARTMENT OF TRANSPORTATION					
PLOT DATE = 3/19/2019	DATE -	REVISED -		SCALE:	SHEET 1	OF 4	SHEETS	STA.

	7000044	20			
6 SQFT IERMO I MRKG I URN ROWS	7800010 26.0 SQFT THERMO PVT MRKG COMBINATION ARROWS	11.5 S THEF PVT M THRC ARR(	RMO IRKG DUGH DWS	61.2 SQFT THERMO PVT MRKG RAILROAD SYMBOLS	i )
		WH (SO		WHITE (ROFT)	
SQ FT)	(SQ FT)	(SQ	<u>FI)</u>	(SQFT)	
35.2					
58.8	1357.0				
24.8					
43.2					
86.4	156.0				
	-				
61.6				244.8	
80.8					
49.6					
43.0					
74.4					
09.2					
		[		1	
15.6					
36.8					
30.4					
68.0					
00.0					
42.4					
98.4					
87.2					
78.0					
20.4		46.	.0		
				I	
56.0					
50.0					
,157.2	1,513.0	46	.0	244.8	
	10,961.	0			
		F.A.I. RTE		SECTION	
JANTITIES		VAR.	-	*	
STA.	TO STA.	- 10 5	HI PVMN	IT MRK RPR 20-06 ILLINOIS FEE	. A

## POLYUREA PAVEMENT MARKINGS

				· `								
PAY ITEM		7800 4"	<u>8210</u> 4"	78008230	78008240	7800 12"	<u>8250</u> 12"	78008270	45.00007	780082		64 0 0057
			-	6" POLYUREA	8" POLYUREA	POLYUREA		24" POLYUREA	15.6 SQFT POLYUREA	26.0 SQFT POLYUREA	11.5 SQFT POLYUREA	61.2 SQFT
DESCRIPTION		PM	PM	PM	PM	PM	PM	PM	PM T1	PM T1	PM T1	PM T1
DESCRIPTION		T1	T1	T1	T1	T1	T1	T1	TURN	COMBINATION	THROUGH	RAILROAD
		LINE	LINE	LINE	LINE	DIAGONALS			ARROWS	ARROWS	ARROWS	
		WHITE	YELLOW	WHITE	WHITE	WHITE	YELLOW	WHITE	WHITE	WHITE	WHITE	WHITE
UNIT OF MEASUREMENT		<u>(FT)</u>	<u>(FT)</u>	(FT)	(FT)	(FT)	<u>(FT)</u>	(FT)	(SQ FT)	(SQ FT)	(SQ FT)	(SQFT)
US-136/IL RTE 1 (FAP 332) NORTH - DANV												
NORTH OF W. NEWELL RD. to 0.2 MILES NORTH O ON NORTH VERMILION ST.	F SHADY LN.											
0.2 MILES NORTH OF SHADY LN. TO NORTH OF W												
ON NORTH VERMILION ST.												
NORTH OF WINTER AVE. TO NORTH OF VOOR	HEES ST.											
ON NORTH VERMILION ST.												т
NORTH OF VOORHEES ST. TO SOUTH OF TOW	NSEND ST.											
ON NORTH VERMILION ST.												
SOUTH OF TOWNSEND ST. ON VERMILION ST., ACROS TO NORTH OF WOODBURY ST. ON GILBER	,											
NORTH OF WOODBURY ST. TO NORTH OF MAD	DISON ST.											
NORTH OF MADISON ST. TO NORTH OF NOF	KIHSI.	l										
ON GILBERT ST. NORTH OF NORTH ST. TO MEMORIAL BRI	DGE											
ON GILBERT ST.		<u> </u>				1					1	L
US-150/IL RTE 1 (FAP 332) SOUTH - DANV	ILLE			·		·		·	·			
ACROSS MEMORIAL BRIDGE		1050.0	2840.0	100.0		100.0	415.0	40.0	62.4			
ON SOUTH GILBERT ST.												
MEMORIAL BRIDGE TO THIRD ST.												
ON SOUTH GILBERT ST.												
THIRD ST. TO FIFTH ST. ON SOUTH GILBERT ST.												
FIFTH ST. TO I-74 - CONCRETE SECTIO	N	6000.0	5000.0		1000.0	300.0	100.0		46.8			
ON SOUTH GILBERT ST.			0000.0		1000.0		100.0		-10.0		I	L
I-74 TO NORTH OF SOUTHGATE DR.		1650.0	1100.0						46.8			
ON GEORGETOWN RD. (Skip new section											. <u> </u>	
NORTH OF SOUTHGATE DR. TO NORTH OF R	OSS LN.											
NORTH OF ROSS LN. TO NORTH OF HEGEL	ER LN.											
ON GEORGETOWN ROAD NORTH OF HEGELER LN. TO NORTH OF LYC	TZ 2NG											
ON GEORGETOWN ROAD	NO 01.											
NORTH OF LYONS ST. TO SOUTH OF CLING	AN LN.											
ON STATE ST. THRU BELGIUM & WESTV											. <u> </u>	
NORTH CITY LIMITS TO SOUTH CITY LIM	IITS											
ON MAIN ST. THRU GEORGETOWN												
US-150 (FAP 729) WEST - MLK DR DANV	<u>ILLE</u>					1						
BATESTOWN RD. TO WEST OF I-74 ON MARTIN LUTHER KING DR.												
WEST OF I-74 TO EAST OF HENNING R	D.											
ON MARTIN LUTHER KING DR.											·	
EAST OF HENNING RD. TO EAST OF ELSWORT	H BRIDGE	1480.0	1200.0									
ON MARTIN LUTHER KING DR.												
EAST OF ELSWORTH BRIDGE TO EAST OF LOG	GAN AVE.	ļ										
ON MARTIN LUTHER KING DR.												
US-136 (FAP 729) EAST MAIN ST DANVI		2350.0	10050.0			30.0	200.0	1000.0	717.6			044.0
EAST OF PINE ST. TO STONEY CREEK BRI ON EAST MAIN ST.	DGE	2330.0	10030.0			30.0	200.0	1000.0	0.111			244.8
STONEY CREEK BRIDGE TO NATIONAL A	VE.	880.0	4400.0	150.0		120.0	50.0	45.0	234.0			
ON EAST MAIN ST.						.20.0					1	1
BOWMAN AVE. OVER I-74												
PERRYSVILLE RD. TO SOUTH OF BART	ST.											
ON BOWMAN AVE.			04 500 0		4 000 0		705 0	4 005 0	4 4 97 9	~ ~ ~		044.5
TOTALS		13,410.0	<u>24,590.0</u>	250.0	1,000.0	550.0	765.0	1,085.0	1,107.6	0.0	<u>0.0</u> ר	244.8
		38,0	00.0	250.0	1,000.0	1,31	5.0	1,085.0		1333.0	,	
USER NAME = leroyma DESIGNED -	REVISED -											F.A.I. SEC
DRAWN -	REVISED -		_		F ILLINOIS			S	CHEDULE OF QU	ANTITIES		VAR.
PLOT SCALE = 40.0000 / in. CHECKED -	REVISED -		DEPA	BIMENT OF	TRANSPORT	ΓΑΤΙΟΝ						

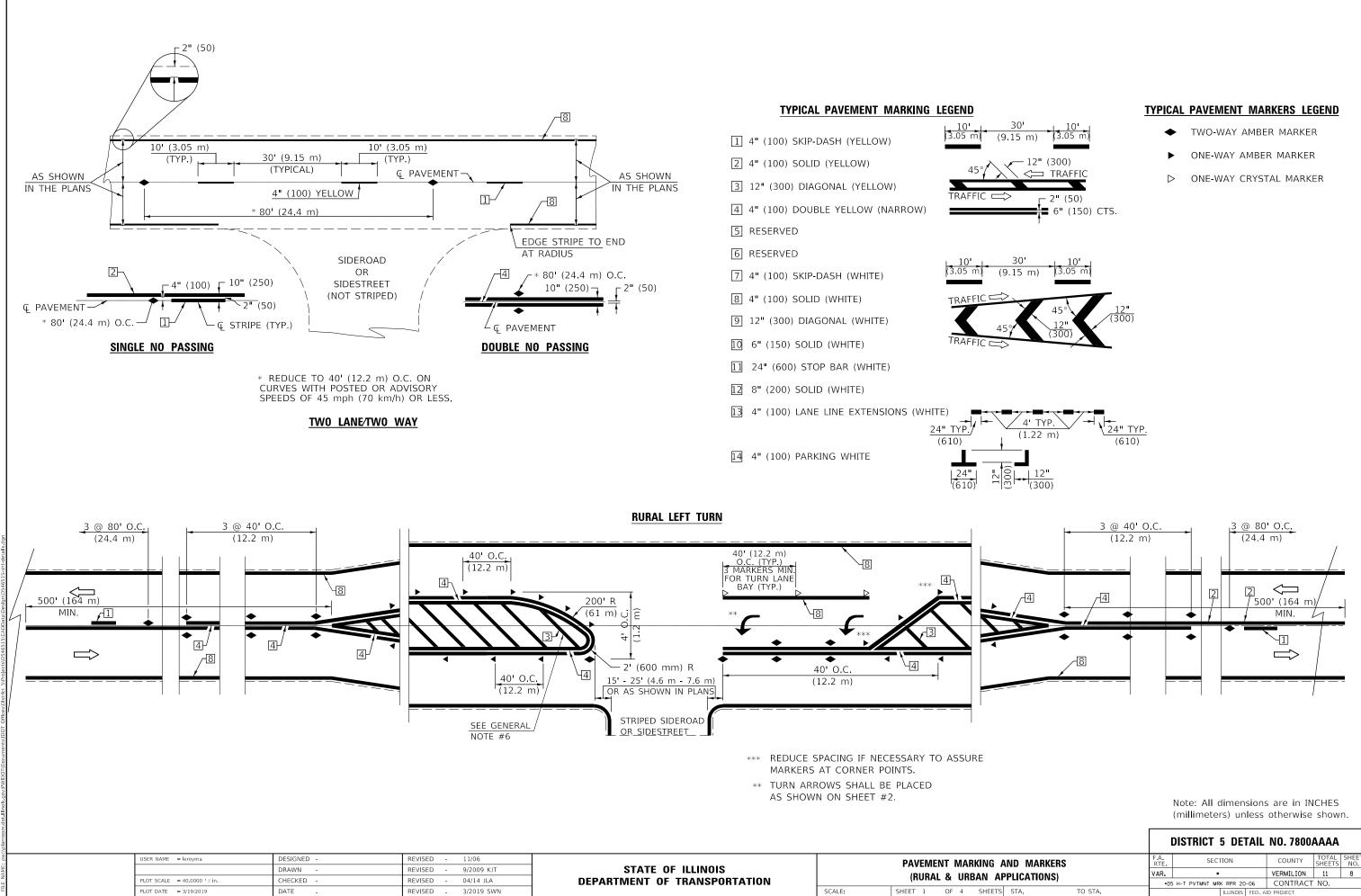
USER NAME = leroyma	DESIGNED -	REVISED -						
	DRAWN -	REVISED -	STATE OF ILLINOIS		SC	CHEDULE	OF QU	Α
PLOT SCALE = 40.0000 / in.	CHECKED -	REVISED -	DEPARTMENT OF TRANSPORTATION					
PLOT DATE = 3/19/2019	DATE -	REVISED -		SCALE:	SHEET	OF 4	SHEETS	

	JANTITIES	RTE.	TE. SECTION			COUNTY	SHEETS	NO.	
U/	ANTHES	VAR.	*			VERMILION	11	6	
		*D 5	HT PVMNT MRK	RPR 20	-06	CONTRACT NO. 46			
S	STA. TO STA.			ILLINOIS	FED. A	ID PROJECT			

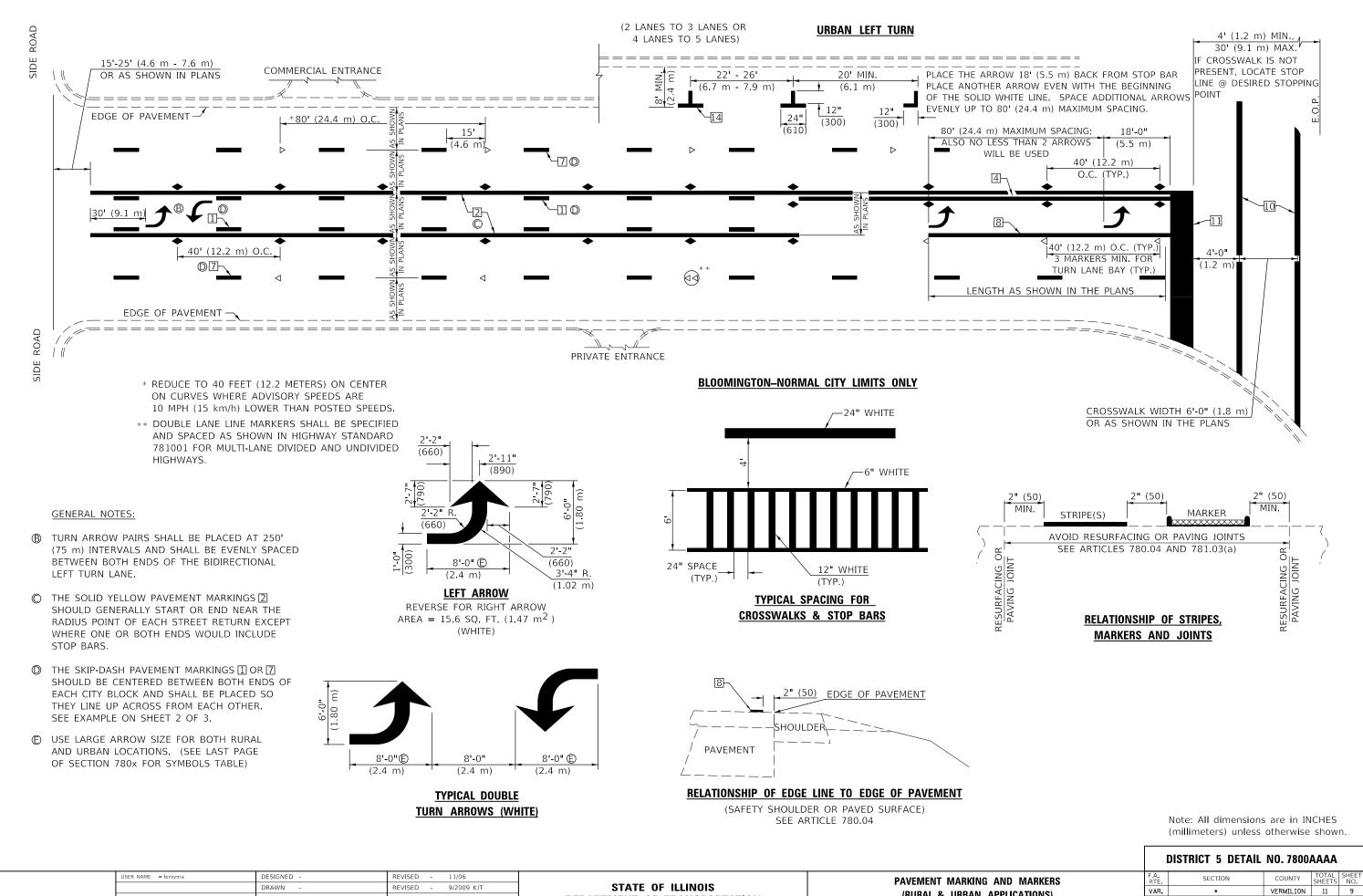
## GROOVING FOR RECESSED PAVEMENT MARKINGS

DESCRIPTION	X7830060 GROOVING FOR RECESSED PAVEMENT MARKING	X7830070 GROOVING FOR RECESSED PAVEMENT MARKING	X7830074 GROOVING FOR RECESSED PAVEMENT MARKING	FOR RECESSED	X7830078 GROOVING FOR RECESSED PAVEMENT MARKING	X7830090 GROOVING FOR RECESSEI PAVEMEN MARKING
	LTR & SYM	5"	7"	9"	13"	25"
UNIT OF MEASUREMENT	(SQ FT)	(FT)	(FT)	(FT)	(FT)	(FT)
US-136/IL RTE 1 (FAP 332) NORTH - DANVILLE						
NORTH OF W. NEWELL RD. to 0.2 MILES NORTH OF SHADY LN. ON NORTH VERMILION ST.	1435.2	38680.0	200.0		895.0	404.0
0.2 MILES NORTH OF SHADY LN. TO NORTH OF WINTER AVE. ON NORTH VERMILION ST.	1715.8	17440.0				375.0
NORTH OF WINTER AVE. TO NORTH OF VOORHEES ST. ON NORTH VERMILION ST.	124.8	9900.0			45.0	116.0
NORTH OF VOORHEES ST. TO SOUTH OF TOWNSEND ST. ON NORTH VERMILION ST.	343.2	6460.0			50.0	250.0
SOUTH OF TOWNSEND ST. ON VERMILION ST., ACROSS FAIRCHILD ST., TO NORTH OF WOODBURY ST. ON GILBERT ST.	842.4	7195.0			75.0	330.0
NORTH OF WOODBURY ST. TO NORTH OF MADISON ST. ON GILBERT ST.	806.4	8640.0			200.0	310.0
NORTH OF MADISON ST. TO NORTH OF NORTH ST. ON GILBERT ST.	280.8	3230.0				145.0
NORTH OF NORTH ST. TO MEMORIAL BRIDGE ON GILBERT ST.	249.6	6320.0	650.0		260.0	250.0
US-150/IL RTE 1 (FAP 332) SOUTH - DANVILLE			•		•	
ACROSS MEMORIAL BRIDGE ON SOUTH GILBERT ST.	62.4	3890.0	100.0		515.0	40.0
MEMORIAL BRIDGE TO THIRD ST. ON SOUTH GILBERT ST.	374.4	5470.0				
THIRD ST. TO FIFTH ST. ON SOUTH GILBERT ST.	109.2	2600.0				85.0
FIFTH ST. TO I-74 - CONCRETE SECTION ON SOUTH GILBERT ST.	46.8	11000.0		1000.0	400.0	
I-74 TO NORTH OF SOUTHGATE DR. ON GEORGETOWN RD. (Skip new section)	62.4	9500.0		1500.0	290.0	
NORTH OF SOUTHGATE DR. TO NORTH OF ROSS LN. ON GEORGETOWN ROAD	436.8	19500.0				120.0
NORTH OF ROSS LN. TO NORTH OF HEGELER LN. ON GEORGETOWN ROAD	530.4	12150.0				95.0
NORTH OF HEGELER LN. TO NORTH OF LYONS ST. ON GEORGETOWN ROAD	468.0	23250.0			110.0	175.0
NORTH OF LYONS ST. TO SOUTH OF CLINGAN LN. ON STATE ST. <b>THRU BELGIUM &amp; WESTVILLE</b>	842.4	42900.0	300.0		410.0	375.0
NORTH CITY LIMITS TO SOUTH CITY LIMITS ON MAIN ST. THRU GEORGETOWN	998.4	17660.0			250.0	180.0
US-150 (FAP 729) WEST - MLK DR DANVILLE						
BATESTOWN RD. TO WEST OF I-74 ON MARTIN LUTHER KING DR.		6000 <u>.</u> 0			150.0	
WEST OF I-74 TO EAST OF HENNING RD. ON MARTIN LUTHER KING DR.	187.2	28490.0		700.0		170.0
EAST OF HENNING RD. TO EAST OF ELSWORTH BRIDGE ON MARTIN LUTHER KING DR.	0.0	79600.0			45.0	
EAST OF ELSWORTH BRIDGE TO EAST OF LOGAN AVE. ON MARTIN LUTHER KING DR.	78.0	3275.0	270.0		100.0	120.0
US-136 (FAP 729) EAST MAIN ST DANVILLE						
EAST OF PINE ST. TO STONEY CREEK BRIDGE ON EAST MAIN ST.	962.4	12400.0			230.0	1000.0
STONEY CREEK BRIDGE TO NATIONAL AVE. ON EAST MAIN ST.	1200.4	22660.0	200.0		170.0	725.0
BOWMAN AVE. OVER I-74 PERRYSVILLE RD. TO SOUTH OF BART ST.	156.0	9100.0	100.0		300.0	150.0
ON BOWMAN AVE. TOTALS	<u>12,313.4</u> 12,313.4	407,310.0 407,310.0	1,820.0 1,820.0	<u>3,200.0</u> 3,200.0	4,385.0 4,385.0	5,415.0 5,415.0

USER NAME = leroyma	DESIGNED -	REVISED -					F.A.I. BTE	SECTION	COUNTY	TOTAL	SHEET			
	DRAWN -	REVISED -	STATE OF ILLINOIS	SCHEDULE OF QUANTITIES		VAR.	*	VERMILION	11	7				
PLOT SCALE = 40.0000 / in.	CHECKED -	REVISED -	DEPARTMENT OF TRANSPORTATION						*D 5 HT PVMNT MRK RPR 20-06		CONTRACT NO. 465		515	
PLOT DATE = 3/19/2019	DATE -	REVISED -		SCALE:	SHEET	OF 4	SHEE	ETS STA.	TO STA.	ILLINOIS FED. AID PROJECT		AID PROJECT		



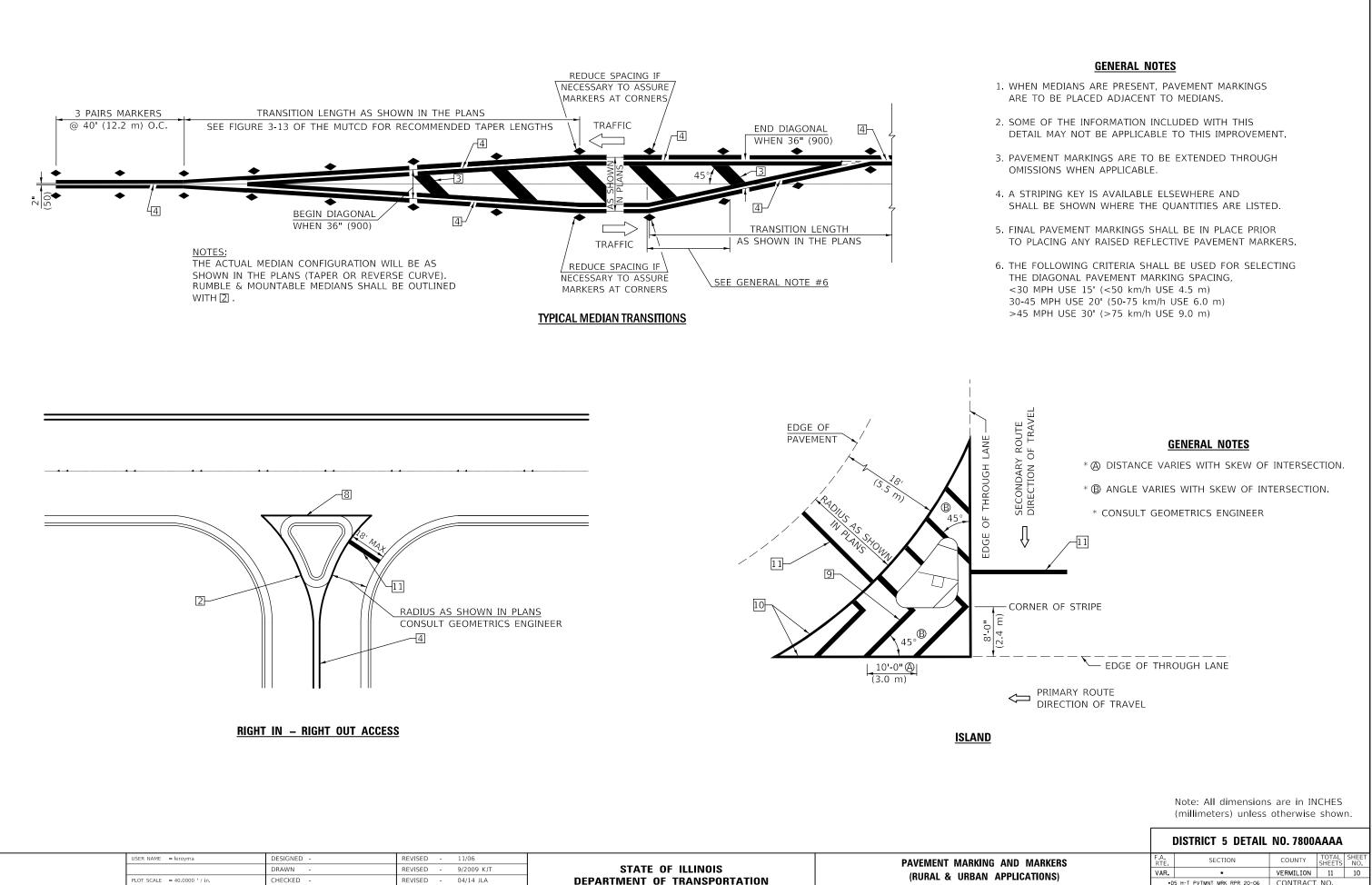
		DISTRICT 5 DETAIL NO. 7800AAAA							
AND MARKERS			F.A. RTE	SECTION	N		COUNTY	TOTAL SHEETS	SHEET NO.
ΔP	PLICATIONS)		VAR.	•			VERMILION	11	8
AITLICATIONS			•D5 H-T PVTMNT MRK RPR 20-06 CONTRA			CONTRACT	CT NO.		
TS	STA.	TO STA.	ILLINOIS FED. AID PROJECT						



	USER NAME = leroyma	DESIGNED - DRAWN -	REVISED - 11/06 REVISED - 9/2009 KJT	STATE OF ILLINOIS DEPARTMENT OF TRANSPORTATION	PAVEMENT MARK (RURAL & URB)				
	PLOT SCALE = 40.0000 ' / in. PLOT DATE = 3/19/2019	CHECKED - DATE -	REVISED - 04/14 JLA REVISED - 3/2019 SWN		SCALE:	SHEET 2 OF 4 SHE			

AN APPLICATIONS) •D5 H-T PVTMNT MRK RPR 20-06 CONTRACT NO. SHEETS STA. TO STA.

ILLINOIS FED

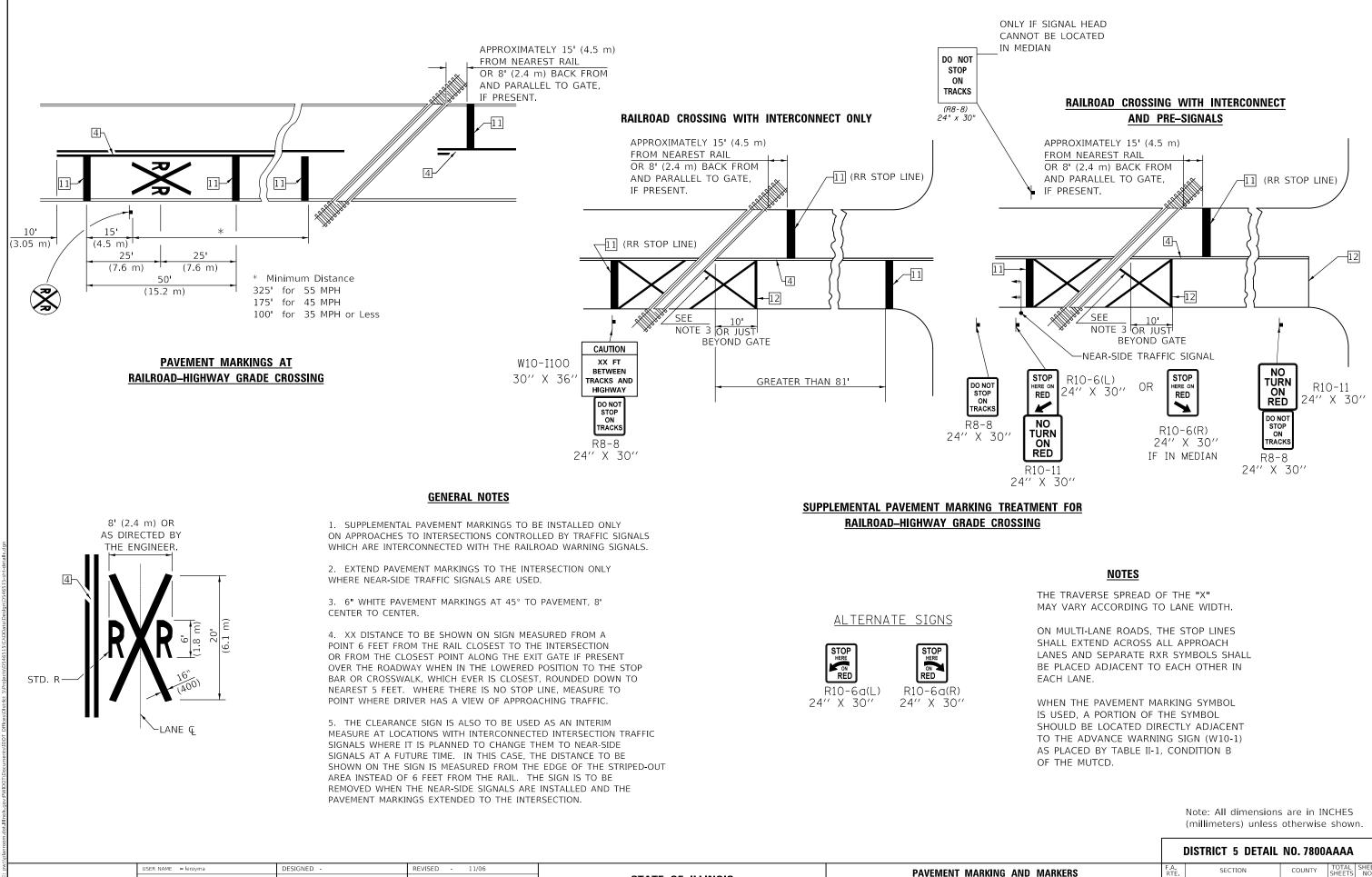


-	REVISED - 9/2009 KJT	STATE OF ILLINOIS				
-	REVISED - 04/14 JLA	DEPARTMENT OF TRANSPORTATION		(RURAL &	URBAN A	\PPL
-	REVISED - 3/2019 SWN		SCALE:	SHEET 3 OI	F 4 SHEET	S ST

PLOT DATE = 3/19/2019

DATE

			I	DISTRICT	5 DE	FAIL	NO. 7800/	<b>4</b> AAA	
		F.A. RTE	SECT	FION		COUNTY	TOTAL SHEETS	SHEET NO.	
		VAR.	*			VERMILION	11	10	
LICATION	3/		•D	5 H-T PVTMNT MP	K RPR 20	0-06	CONTRACT	NO.	
STA.	TC	D STA.			ILLINOIS	FED. AI	D PROJECT		



USER NAME = leroyma	DESIGNED -	REVISED - 11/06			PAVEMENT MARKING AN			
	DRAWN -	REVISED - 9/2009 KJT	STATE OF ILLINOIS DEPARTMENT OF TRANSPORTATION					
PLOT SCALE = 40.0000 / in.	CHECKED -	REVISED - 04/14 JLA			(RURAL & URBAN APF			
PLOT DATE = 3/19/2019	DATE -	REVISED - 3/2019 SWN		SCALE:	SHEET 4 OF 4 SHEETS			

DISTRICT 5 DETAIL NO. 7800AAAA						
AND MARKERS		SECTION	COUNTY	TOTAL SHEETS	SHEET NO.	
APPLICATIONS)	VAR.	*	VERMILION	11	11	
	•D	5 H-T PVTMNT MRK RPR 20-06	CONTRACT NO.			
TS STA. TO STA.	ILLINOIS FED. AID PROJECT					