### **VOLUME II**

FOR INDEX OF SHEETS, SEE SHEET NO.230

SUBSURFACE UTILITY ENGINEERING (S.U.E.) UTILIZED ON THIS PROJECT

PROJECT LOCATED IN THE VILLAGE OF ALGONQUIN

#### **DESIGN DESIGNATION**

34,000(30) OTHER PRINCIPAL ARTERIAL 6.03 (PCC-20)

### **TRAFFIC DATA**

	ADT (2030)	DESIGN SPEED	POSTED SPEED
IL ROUTE 31 (EDGEWOOD DRIVE TO HUNTINGTON DRIVE)	26,000	40 MPH	35 MPH
IL ROUTE 31 (HUNTINGTON DRIVE TO IL ROUTE 62)	16,000	40 MPH	40 MPH
IL ROUTE 31 (IL ROUTE 62 TO CARY-ALGONQUIN ROAD)	34,000	50 MPH	45 MPH
IL ROUTE 31 (CARY-ALGONQUIN ROAD TO KLASEN ROAD)	43,000	50 MPH	45 MPH
EDGEWOOD DRIVE	9,000	35 MPH	30 MPH
HUNTINGTON DRIVE	7,000	35 MPH	30 MPH
IL ROUTE 62 (EAST OF PROPOSED IL ROUTE 31)	48,000	35 MPH	30 MPH
IL ROUTE 62 (WEST OF PROPOSED IL ROUTE 31)	32,000	35 MPH	30 MPH



# PROPOSED **HIGHWAY PLANS**

STATE OF ILLINOIS

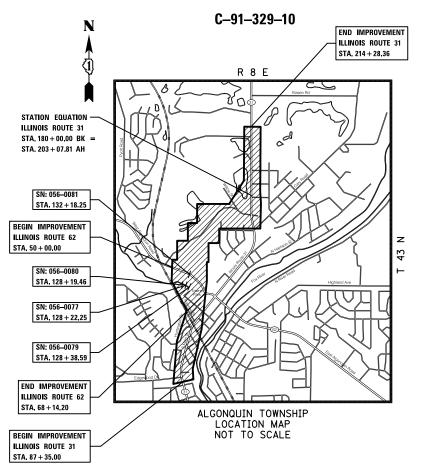
**DEPARTMENT OF TRANSPORTATION** 

**DIVISION OF HIGHWAYS** 

**O.R. ROUTE 0003 (ALGONQUIN BYPASS)** SECTION 18A-2

ILLINOIS ROUTE 31 (N. JCT) TO ILLINOIS ROUTE 31 (S. JCT) **PROJECT NO.:** 

**NEW CONSTRUCTION, BRIDGE (NEW), RETAINING WALL McHENRY COUNTY** 



GROSS LENGTH = 11,153.55 FT. = 2.112 MILES NET LENGTH = 11,153.55 FT. = 2.112 MILES





450 E. Devon Ave. Suite 300 - Itasca. Illinois 60143 Tel: 630.773.3900 - Fax: 630.773.3975

FULL SIZE PLANS HAVE BEEN PREPARED USING STANDARD ENGINEERING SCALES. REDUCED SIZED PLANS WILL NOT CONFORM TO STANDARD SCALES. IN MAKING MEASUREMENTS ON REDUCED PLANS, THE ABOVE SCALES MAY BE USED.

J.U.L.I.E. JOINT UTILITY LOCATION INFORMATION FOR EXCAVATION 1-800-892-0123 OR 811

**DISTRICT ONE – DESIGN** PROJECT MANAGER: ISAAC KWARTENG (847) 705-4230 PROJECT ENGINEER: ALIX BRICE (847) 705–4552

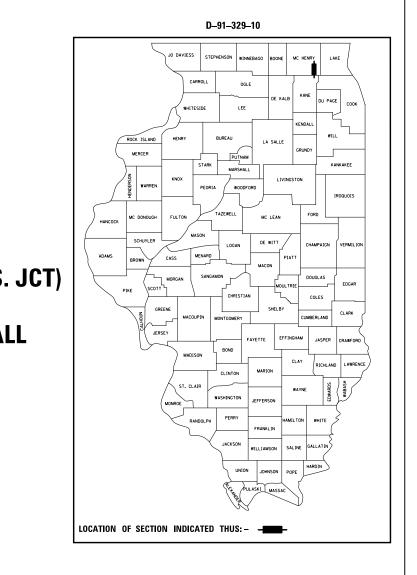
CONTRACT NO. 60F72


 $\bigcirc$ 

 $\bigcirc$ 

0

		· · · · ·			
FED. ROAD DIST, NO. 1 ILLINOIS		CONTRACT NO. 60F72			
0003	18A-2		MCHENRY	825	229
O.R. RTE.	SECTION		COUNTY	TOTAL SHEETS	SHEET NO.





## **PRINTED BY THE AUTHORITY** OF THE STATE OF ILLINOIS