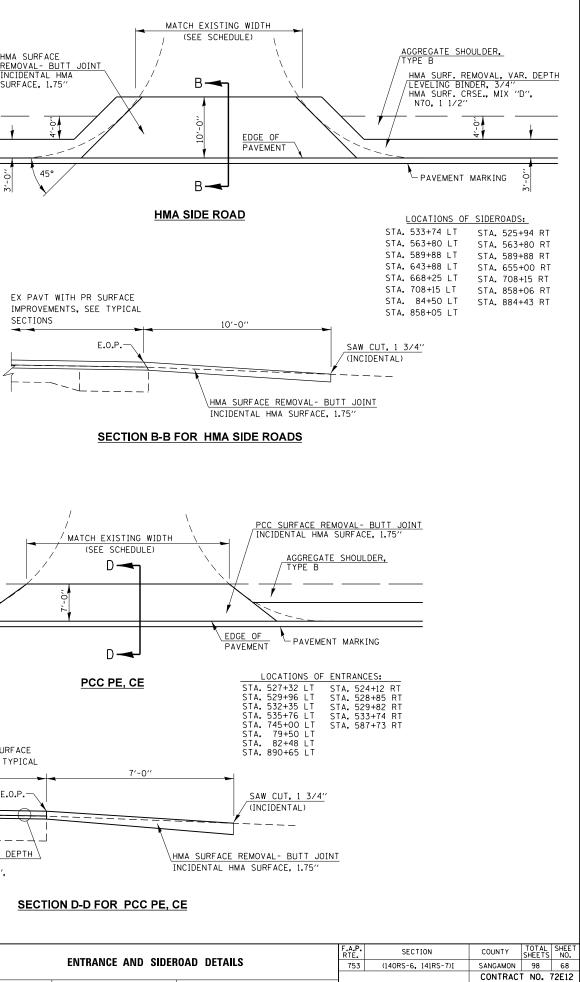


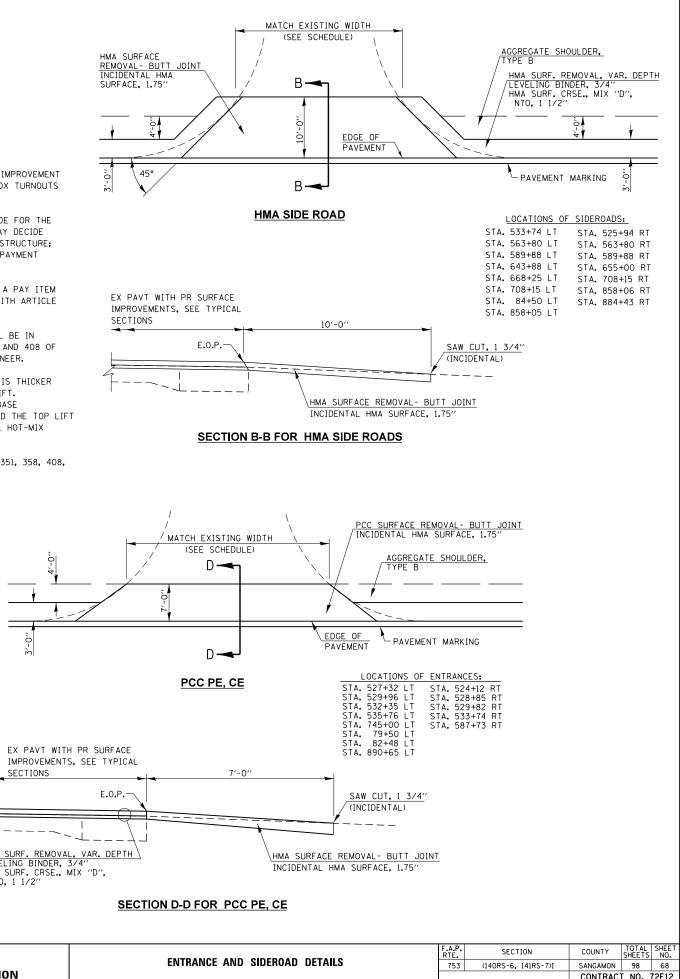
SURFACE, 1.75' . . 45°

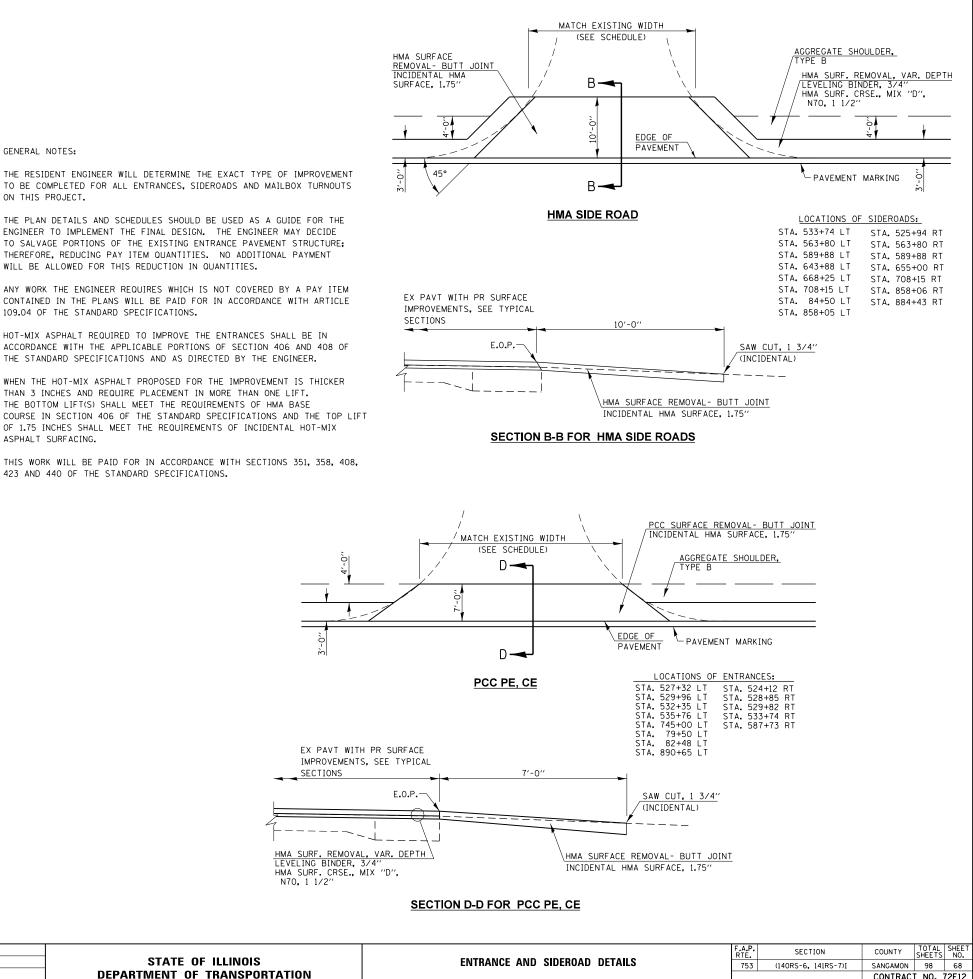
EX PAVT WITH PR SURFACE IMPROVEMENTS, SEE TYPICAL SECTIONS



TO STA.

ILLINOIS FED. AID PROJECT





FILE NAME =	USER NAME = sparksgw	DESIGNED - RTS	REVISED -						
c:\pw_work\pwidot\sparksgw\d0245433\D672E12-sht-details.dgn		DRAWN - RTS	REVISED -	STATE OF ILLINOIS	ENTRANCE AND SIDEROAD DI				
	PLOT SCALE = 200.0000 '/ in.	CHECKED -	REVISED -	DEPARTMENT OF TRANSPORTATION					
	PLOT DATE = Apr-09-2012 03:36:56PM	DATE - 3/26/12	REVISED -		SCALE:	SHEET 1	0F 1	SHEETS	STA.

WILL BE ALLOWED FOR THIS REDUCTION IN QUANTITIES.

109.04 OF THE STANDARD SPECIFICATIONS.

ASPHALT SURFACING.

