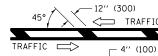


## PAVEMENT MARKING LEGEND

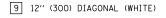
- 1 4" (100) SKIP-DASH (YELLOW)
- 2 4" (100) SOLID (YELLOW)



**=** 8" (200) CTS.

- 3 12" (300) DIAGONAL (YELLOW) 4 4" (100) DOUBLE YELLOW (NARROW)
- 5 12" (300) SOLID WHITE
- 6 RESERVED
- 7 6" (150) SKIP-DASH (WHITE)



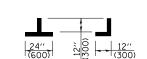


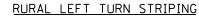
10 6" (150) SOLID (WHITE)

11 24" (600) STOP BAR (WHITE)

12 8" (200) SOLID (WHITE)

13 4" (100) PARKING WHITE





**GENERAL NOTES** 

3. PAVEMENT MARKINGS ARE TO BE EXTENDED THROUGH OMISSIONS WHEN APPLICABLE.

THE DIAGONAL PAVEMENT MARKING SPACING:

<30 MPH (<50 km/h)

30-45 MPH (50-75 km/h >45 MPH (>75 km/h

1. RAISED AND CORRUGATED MEDIANS SHALL BE OUTLINED WITH 2 IF PRESENT.

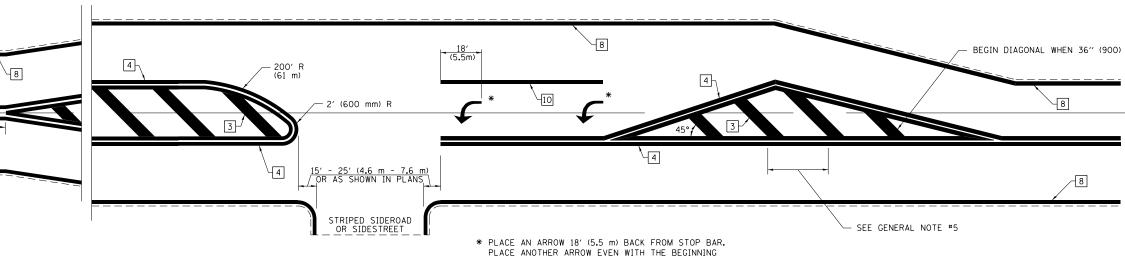
2. SOME OF THE INFORMATION INCLUDED WITH THIS DETAIL MAY NOT BE APPLICABLE TO THIS IMPROVEMENT.

4. FINAL PAVEMENT MARKINGS SHALL BE IN PLACE PRIOR TO PLACING ANY RAISED REFLECTIVE PAVEMENT MARKERS.

5. THE FOLLOWING CRITERIA SHALL BE USED FOR SELECTING

15' (4.5 m)

20' (6.0 m) 30' (9.0 m)



PLACE ANOTHER ARROW EVEN WITH THE BEGINNING OF THE SOLID WHITE LINE. SPACE ADDITIONAL ARROWS EVENLY UP TO 80' (24.4 m) MAXIMUM SPACING. USE MINIMUM OF 2 ARROWS.

> NOT TO SCALE Note: All dimensions are in INCHES (millimeters) unless otherwise shown.

DISTRICT	7	DETAIL	MΩ	78000001
וטוחוטוע	•	DEIAIL	IVU.	/0000001

	FILE NAME =	USER NAME = steffenmk	DESIGNED -	REVISED -
c:\pw_work\pwidot\steffenmk\dms52759\d7		74247-sht-details.dgn	DRAWN -	REVISED -
		PLOT SCALE = 100.0000 ' / in.	CHECKED -	REVISED -
		DI OT DATE - 2/22/2012	DATE -	DEVISED -

4

500' (164 m) MIN. NO PASSING ZONE 8

> STATE OF ILLINOIS **DEPARTMENT OF TRANSPORTATION**

PAVEMENT MARKING AND RAISED REFLECTIVE PAVEMENT MARKERS (RURAL & URBAN APPLICATIONS) SHEET NO. 5 OF 6 SHEETS STA.

SECTION COUNTY 116 (126,127)RS-5 EDWARDS 51 50 CONTRACT NO. 74247